CITY OF ONTARIO PLANNING COMMISSION/ HISTORIC PRESERVATION MEETING AGENDA

July 26, 2016

Ontario City Hall 303 East "B" Street, Ontario, California 91764

6:30 PM

WELCOME to a meeting of the Ontario Planning/Historic Preservation Commission.

All documents for public review are on file in the Planning Department located at 303 E. B Street, Ontario, CA 91764.

- Anyone wishing to speak during public comment or on a particular item should fill out a green slip and submit it to the Secretary.
- Comments will be limited to 5 minutes. Speakers will be alerted when their time is up. Speakers are then to return to their seats and no further comments will be permitted.
- In accordance with State Law, remarks during public comment are to be limited to subjects within the Commission's jurisdiction. Remarks on other agenda items will be limited to those items.
- Remarks from those seated or standing in the back of the chambers will not be permitted. All
 those wishing to speak including Commissioners and Staff need to be recognized by the Chair
 before speaking.
- The City of Ontario will gladly accommodate disabled persons wishing to communicate at a public meeting. Should you need any type of special equipment or assistance in order to communicate at a public meeting, please inform the Planning Department at (909) 395-2036, a minimum of 72 hours prior to the scheduled meeting.
- Please turn off <u>all</u> communication devices (phones and beepers) or put them on non-audible mode (vibrate) so as not to cause a disruption in the Commission proceedings.

ROLL CALL					
DeDiemar Delman	Downs	Gage	Gregorek	Ricci	Willoughby
PLEDGE OF ALLEGIANCE TO THE FLAG					

ANNOUNCEMENTS

- 1) Agenda Items
- 2) Commissioner Items

PUBLIC COMMENTS

Citizens wishing to address the Planning/Historic Preservation Commission on any matter that is not on the agenda may do so at this time. Please state your name and address clearly for the record and limit your remarks to five minutes.

Please note that while the Planning/Historic Preservation Commission values your comments, the Commission cannot respond nor take action until such time as the matter may appear on the forthcoming agenda.

CONSENT CALENDAR ITEMS

All matters listed under CONSENT CALENDAR will be enacted by one summary motion in the order listed below. There will be no separate discussion on these items prior to the time the Commission votes on them, unless a member of the Commission or public requests a specific item be removed from the Consent Calendar for a separate vote. In that case, the balance of the items on the Consent Calendar will be voted on in summary motion and then those items removed for separate vote will be heard.

A-01. MINUTES APPROVAL

Planning/Historic Preservation Commission Minutes of June 28, 2016, approved as written.

- **A-02.** ENVIRONMENTAL ASSESSMENT AND DEVELOPMENT PLAN REVIEW FOR FILE NO. PDEV16-018: A Development Plan (File No. PDEV16-018) to construct a 65,000 square foot addition to an existing 171,406 square foot industrial building on 10.77 acres of land within the Industrial land use designation of the California Commerce Center Specific Plan, located at 2151 South Proforma Avenue. Staff has determined that the project is categorically exempt from the requirements of the California Environmental Quality Act (CEQA) pursuant to Section 15332 (Class 32, In-Fill Development Projects) of the CEQA Guidelines. The proposed project is located within the Airport Influence Area of Ontario International Airport (ONT), and was evaluated and found to be consistent with the policies and criteria of the ONT Airport Land Use Compatibility Plan (ALUCP). (APNs: 211-242-62); submitted by Panattoni Development Company, Inc.
- A-03. ENVIRONMENTAL ASSESSMENT AND DEVELOPMENT PLAN REVIEW FOR FILE NO. PDEV16-013: A Development Plan (File No. PDEV16-013) to construct a 91-unit multi-family townhome project consisting of 8 two-story complexes (five 14-unit complexes and three 7-unit complexes) on 5.04 acres of land located within the Medium Density Residential (MDR) district of Planning Area 10A of The Avenue Specific Plan, generally located north of Ontario Ranch Road, east of Turner Avenue and west of Haven Avenue. The environmental impacts of this project were previously analyzed in an addendum to The Avenue Specific Plan EIR (SCH# 2005071109) that was

adopted by the City Council on June 17, 2014. All adopted mitigation measures of the addendum shall be a condition of approval for the project and are incorporated herein by reference. The proposed project is located within the Airport Influence Area of Ontario International Airport (ONT) and was evaluated and found to be consistent with the policies and criteria of the Airport Land Use Compatibility Plans (ALUCP) for ONT Airport. (APNs: 0218-462-80 and 0218-513-24); **submitted by Brookfield Residential.** Continued to August 23, 2016 meeting.

PLANNING COMMISSION PUBLIC HEARING ITEMS

For each of the items listed under PUBLIC HEARING ITEMS, the public will be provided an opportunity to speak. After a staff report is provided, the chairperson will open the public hearing. At that time the applicant will be allowed five (5) minutes to make a presentation on the case. Members of the public will then be allowed five (5) minutes each to speak. The Planning Commission may ask the speakers questions relative to the case and the testimony provided. The question period will not count against your time limit. After all persons have spoken, the applicant will be allowed three minutes to summarize or rebut any public testimony. The chairperson will then close the public hearing portion of the hearing and deliberate the matter.

TENTATIVE В. ENVIRONMENTAL ASSESSMENT, MAP, **PARCEL** DEVELOPMENT PLAN AND A CERTIFICATE OF APPROPRIATENESS **REVIEW FOR FILE NO'S PMTT16-009 (PM19737), PDEV16-015 AND PHP16-**008: A Tentative Parcel Map (File No. PMTT16-009; PM19737) to subdivide 4.8 acres of land into two parcels, in conjunction with a Development Plan (File No. PDEV16-015) to construct 2 industrial buildings totaling 107,750 square feet and a Certificate of Appropriateness (File No. PHP16-008) to facilitate the demolition of an existing Tier III historic eligible structure (a 1936 Mediterranean Revival Single-Family Residence) to accommodate the proposed industrial development, within the IG (General Industrial) zoning district, located at 530 South Magnolia Avenue. Pursuant to the California Environmental Quality Act, staff is recommending the adoption of a Mitigated Negative Declaration of environmental effects for the project. The proposed project is located within the Airport Influence Area of Ontario International Airport (ONT), and was evaluated and found to be consistent with the policies and criteria of the ONT Airport Land Use Compatibility Plan (ALUCP). (APNs: 1011-201-10 and 1011-201-11); submitted by Shaw Development Company, LLC.

1. CEQA Determination

Motion to Approve/Deny a Mitigated Negative Declaration

2. File No. PHP16-008 (Certificate of Appropriateness)

Motion to Approve/Deny

3. File No. PMTT16-009 (Tentative Parcel Map)

Motion to Approve/Deny

4. <u>File No. PDEV16-015</u> (Development Plan)

Motion to Approve/Deny

MATTERS FROM THE PLANNING/HISTORIC PRESERVATION COMMISSION

- 1) Old Business
 - Reports From Subcommittees
 - Historic Preservation (Standing):
- 2) New Business
- 3) Nominations for Special Recognition

DIRECTOR'S REPORT

1) Monthly Activity Report

If you wish to appeal any decision of the Planning/Historic Preservation Commission, you must do so within ten (10) days of the Commission action. Please contact the Planning Department for information regarding the appeal process.

If you challenge any action of the Planning/Historic Preservation Commission in court, you may be limited to raising only those issues you or someone else raised at the public hearing described in this notice, or in written correspondence delivered to the Planning/Historic Preservation Commission at, or prior to, the public hearing.

I, Marci Callejo, Administrative Assistant, of the City of Ontario, or my designee, hereby certify that a true, accurate copy of the foregoing agenda was posted on **July 22, 2016**, at least 72 hours prior to the meeting per Government Code Section 54954.2 at 303 East "B" Street, Ontario.

Marci Callejo, Secretary Pro Tempore

Scott Murphy/Planning Director Planning/Historic Preservation Commission Secretary

-4-

CITY OF ONTARIO PLANNING COMMISSION/ HISTORIC PRESERVATION MEETING

MINUTES

June 28, 2016

CON T	TENTS	PAGE
PLED	GE OF ALLEGIANCE	. 2
ANNO	DUNCEMENTS	. 2
PUBL	IC COMMENTS	. 2
CONS	ENT CALENDAR	
A-01.	Minutes of May 24, 2016	. 2
PUBL	IC HEARINGS	
B.	File Nos. PDEV15-033 & PVAR16-002	. 3
C.	File Nos. PDEV15-037 & PMTT15-044	. 4
D.	File Nos. PMTT16-004	. 5
E.	File Nos. PHP16-007 & PCUP16-007	. 7
MATT	TERS FROM THE PLANNING COMMISSION	. 13
DIREC	CTOR'S REPORT	. 13
ADJO	URNMENT	. 13

CITY OF ONTARIO PLANNING COMMISSION/ HISTORIC PRESERVATION MEETING

MINUTES

June 28, 2016

REGULAR MEETING: City Hall, 303 East B Street

Called to order by Chairman Willoughby at 6:30 PM

COMMISSIONERS

Present: Chairman Willoughby, Vice-Chairman Downs, DeDiemar,

Delman, Gage, and Ricci

Absent: None

Late: Gregorek

OTHERS PRESENT: Planning Director Murphy, City Attorney Rice, Senior Planner D.

Ayala, Senior Planner Noh, Associate Planner Chen, Assistant Planner Aguilo, Assistant Planner Antuna, Assistant City Engineer

Lee, and Planning Secretary Callejo

PLEDGE OF ALLEGIANCE TO THE FLAG

The Pledge of Allegiance was led by Commissioner Gage.

ANNOUNCEMENTS

Mr. Murphy stated the May 24, 2016 Planning/Historic Preservation Minutes were reprinted showing two typing errors and were requested to be approved with the corrections made.

PUBLIC COMMENTS

No one responded from the audience.

CONSENT CALENDAR ITEMS

A-01. MINUTES APPROVAL

Planning/Historic Preservation Commission Minutes of May 24, 2016, approved as written.

It was moved by Downs, seconded by Ricci, to approve the Planning Commission Minutes of May 24, 2016, as amended. The motion was carried 5 to 0. Gage abstained and Gregorek was absent.

PUBLIC HEARING ITEMS

B. ENVIRONMENTAL ASSESSMENT, DEVELOPMENT PLAN, AND VARIANCE REVIEW FOR FILE NO(S). PDEV15-033 & PVAR16-002: A Development Plan to construct and operate a 74-foot monopine telecommunication facility with a 107 square foot equipment enclosure for Verizon Wireless (File No. PDEV15-033), on 2.1 acres of developed land, and a Variance (PVAR16-002) request to allow the telecommunication facility to exceed the height limit of 65 feet to 74 feet, for property within the IG (Industrial General) zoning district located at 4711 E. Guasti Road. The proposed project is located within the Airport Influence Area of Ontario International Airport (ONT), and was evaluated and found to be consistent with the policies and criteria of the ONT Airport Land Use Compatibility Plan (ALUCP). Pursuant to the California Environmental Quality Act, staff is recommending the adoption of a Mitigated Negative Declaration of environmental effects for the project. (APN: 0238-042-23); submitted by Verizon Wireless.

Associate Planner, Denny Chen, presented the staff report. He stated the applicant is planning to be on the south east end of Guasti Road. Mr. Chen noted there are two existing carriers and, unfortunately, the applicant, Verizon, was not able to co-locate on either sites because of the location they are targeting and due to the topography. The planned location by the applicant is predominately surrounded by industrial buildings. Mr. Chen stated the applicant proceeded with the Variance request for an increase in height due to the process of approval of the Development Code Amendment, which goes before the City Council in July of 2016. He stated that staff is recommending the Planning Commission approve File Nos. PVAR16-002 and PDEV15-033, pursuant to the facts and reasons contained in the staff report and attached resolution, and subject to the conditions of approval.

PUBLIC TESTIMONY

James Rogers, the representative from Smartlink, LLC who are agents for Verizon Wireless appeared and spoke. He stated they have worked with staff for the past months and agreed with all the requirements and conditions of approval.

As there was no one else wishing to speak, Chairman Willoughby closed the public testimony

Mr. Gage stated that the increase of 19 feet in an industrial area seemed logical. He said he had no problem approving that; especially in this area with the interchange.

Mr. Willoughby stated it was also consistent in what they approved a couple of months ago to 75 feet.

PLANNING COMMISSION ACTION

It was moved by Delman, seconded by Ricci, to adopt the CEQA Determination of Mitigated Negative Declaration, Roll call vote: AYES, DeDiemar, Delman, Downs, Gage, Ricci, and Willoughby; NOES, none; RECUSE, none; ABSENT, Gregorek. The motion was carried 6 to 0.

It was moved by Gage, seconded by Delman, to adopt a resolution to approve the Variance, File No. PVAR16-002 and Development Plan, File No. PDEV15-003 subject to conditions of approval. Roll call vote: AYES, DeDiemar, Delman, Downs, Gage, Ricci, and Willoughby; NOES, none; RECUSE, none; ABSENT, Gregorek. The motion was carried 6 to 0.

C. ENVIRONMENTAL ASSESSMENT, DEVELOPMENT PLAN AND TENTATIVE PARCEL MAP REVIEW FOR FILE NOS. PDEV15-037 & PMTT15-004 (PM 19706): A Tentative Parcel Map (File No. PMTT15-004/PM 19706) to subdivide 3.96 acres of land into 3 lots, and a Development Plan (File No. PDEV15-037) to construct a 6,816-square foot retail building (AutoZone) and a 28,432 square foot industrial warehouse building, and establish a building pad for a future 3,825-square foot retail/restaurant pad on the project site, located at the southeast corner of Holt Boulevard and Pleasant Avenue, within the Commercial and Light Industrial land use districts of the Melrose Plaza Planned Unit Development. Staff has determined that the project is categorically exempt from the requirements of the California Environmental Quality Act (CEQA) pursuant to Section 15332 (Class 32, In-Fill Development Projects) of the CEQA Guidelines. The proposed project is located within the Airport Influence Area of Ontario International Airport (ONT), and was evaluated and found to be consistent with the policies and criteria of the ONT Airport Land Use Compatibility Plan (APNs: 1049-092-01, 1049-092-02, 1049-092-11, 1049-092-12, and 1049-092-13); submitted by Holt Melrose, LLC.

Assistant Planner, Jeanie Aguilo, presented the staff report. Ms. Aguilo gave general background of the project and presented street views of the proposed property. She explained the lot is to be subdivided into three parcels which are proposed as follows: Parcel No. 1 an AutoZone store; Parcel No. 2 a building pad for restaurant with proposed drive-thru; and Parcel No. 3 an industrial warehouse building. Ms. Aguilo also stated there will be a yard for trailer parking and unloading and will be screened with a wall which will match the architecture of the building. She also shared information regarding the materials and architecture for each of the proposed buildings on the site. She stated that staff is recommending the Planning Commission approve File Nos. PDEV15-037 and PMTT15-004, pursuant to the facts and reasons contained in the staff report and attached resolution, and subject to the conditions of approval.

Mr. Willoughby asked that the Secretary note that Commissioner Gregorek had arrived at 6:50 PM.

PUBLIC TESTIMONY

Brent Ogden from Holt Melrose, LLC appeared and spoke. He stated that they have had a working a relationship with the City for about fifteen years and this is their third shopping center. They are very excited to have another project. Mr. Ogden wanted to comment and said he appreciated the staff with Ms. Aguilo, Mr. Murphy, as well as Mr. Andrews and Ms. Hernandez from Economic Development for all their help. He stated they have read all the conditions and accept them all and are ready to get going around September. He said he'd answer any questions and hoped to get the Commission's approval to move forward.

Mr. Gregorek questioned the second parcel and wanted to know how quickly that would be built out.

Mr. Ogden said they are in negotiations with a national tenant and they hope to introduce the tenant in about two weeks. He stated they are on their pre-approved list with national users by City Council. Mr. Ogden also noted that all the infrastructure and improvements will be done at the beginning of construction for all the parcels. He said at the time of the meeting, there is no tenant for the industrial building, but they hope to have one soon.

Mr. Willoughby asked about the east side of the industrial building; he wanted to know if staff had addressed the stack stoned in the truck parking area. He was concerned the stone would get damaged quickly in the truck bay area.

Mr. Murphy stated it would be his recommendation to remove the stacked stone from within the truck court since it is not high visibility. He said that Mr. Willoughby is right that as trucks back in and out of the area, it has a high chance of getting knocked off and just to continue the concrete. He asked Mr. Ogden if he was okay with removing the stone.

Mr. Ogden stated he would agree to that.

As there was no one else wishing to speak, Chairman Willoughby closed the public testimony

Mr. Gage stated this was a good project and would be voting for it. He made reference to the Starbucks on 6th Street, which was another Holt Melrose project. He said that it's the busiest Starbucks in the region, not including Disneyland.

PLANNING COMMISSION ACTION

It was moved by DeDiemar, seconded by Ricci, to adopt a resolution to approve the Development Plan, File No. PDEV15-037 and Tentative Parcel Map, File No. PMTT15-004 subject to conditions of approval and the provision that the developer remove the stacked stone base in the yard area for the industrial warehouse building. Roll call vote: AYES, DeDiemar, Delman, Downs, Gage, Gregorek, Ricci, and Willoughby; NOES, none; RECUSE, none; ABSENT, none. The motion was carried 7 to 0.

D. ENVIRONMENTAL ASSESSMENT AND TENTATIVE TRACT MAP REVIEW FOR FILE NO. PMTT16-008: A Tentative Tract Map (TT 18996) for Condominium Purposes to subdivide 5.04 acres of land into 2 numbered lots and 7 lettered lots within the Medium Density Residential (MDR) district of Planning Area 10A of The Avenue Specific Plan, generally located north of Ontario Ranch Road, east of Turner Avenue and west of Haven Avenue. The environmental impacts of this project were previously analyzed in an addendum to The Avenue Specific Plan EIR (SCH# 2005071109) that was adopted by the City Council on June 17, 2014. All adopted mitigation measures of the addendum shall be a condition of approval for the project and are incorporated herein by reference. The proposed project is located within the Airport Influence Area of Ontario International Airport (ONT) and was evaluated and found to be consistent with the

policies and criteria of the Airport Land Use Compatibility Plans (ALUCP) for ONT Airport. (APNs: 0218-462-80 and 0218-513-24); **submitted by Brookfield Residential.**

Senior Planner, Henry Noh, presented the staff report. Mr. Noh stated that Brookfield is requesting approval for a Tentative Tract Map to subdivide approximately five acres into two multifamily lots and seven lettered lots within the Avenue Specific Plan. The project is generally located north of Ontario Ranch Rd., east of Turner Ave., and west of Haven Ave., in the New Haven community. Mr. Noh stated the applicant originally planned for attached rowtowns, but they now want to replace the rowtown product due to high demand for the condominium products. Mr. Noh said that staff is working with the developer on the development plan to finalize the site plan and architecture to show a variety from what was previously approved and this will be brought to the Planning Commission at a future date. He also stated the project is consistent with The Avenue Specific Plan and The Ontario Plan. He stated that staff is recommending the Planning Commission approve File No. PMTT16-008, pursuant to the facts and reasons contained in the staff report and attached resolution, and subject to the conditions of approval.

PUBLIC TESTIMONY

Susan McDowell from Brookfield Residential appeared and spoke. She began by thanking Mr. Noh and staff for working with them on the map. She stated the development package will come forth in July and accepted all conditions of approval. She said she would answer any questions the Commission might have.

As there was no one else wishing to speak, Chairman Willoughby closed the public testimony

Mr. Gage questioned the higher density then what was originally approved and how does it comply with The Specific Plan.

Mr. Noh stated that in Plan Area 10-A; Brookfield is adjusting the numbers so the density is consistent with the Specific Plan. He stated they are reducing the number in some areas and then increasing it in others to make the density consistent with The Specific Plan.

Mr. Murphy stated that the area which they were talking about within The Specific Plan is designated as Medium Density Residential and it was originally envisioned to be the rowtowns which Henry referred to previously. He said there are provisions in The Specific Plan that allow for them to transfer units around within 15%. So, everyone is complying with the overall Specific Plan. He said Brookfield can pick those units up on the south side or somewhere else; it's unknown at this point.

PLANNING COMMISSION ACTION

It was moved by Downs, seconded by Gregorek, to adopt a resolution to approve the Tentative Tract Map, File No. PMTT16-008, subject to conditions of approval. Roll call vote: AYES, DeDiemar, Delman, Downs, Gage, Gregorek, Ricci, and Willoughby; NOES, none; RECUSE, none; ABSENT, none. The motion was carried 7 to 0.

Ε. ENVIRONMENTAL ASSESSMENT, CERTIFICATE OF APPROPRIATENESS AND CONDITIONAL USE PERMIT REVIEW FOR FILE NOS. PHP16-007 AND **PCUP16-007:** A request; 1) To modify a previously approved Conditional Use Permit (File No. PCUP09-001), which established a restaurant, banquet hall facility, and live entertainment with a Type 47 ABC license (On-Sale General Eating Place), to reconfigure the floor plan of the restaurant, patio area, and banquet facility and adjust hours of operation (File No. PCUP16-007); and 2) For a Certificate of Appropriateness (File No. PHP16-007) to construct exterior modifications to an existing commercial building, designated Local Landmark No. 6 (the Ontario Laundry Co. Building) on 0.38 acres of land at 401 North Euclid Avenue, within the MU-1 (Downtown Mixed-Use) and EA (Euclid Avenue Overlay) zoning districts. The project is categorically exempt from environmental review pursuant to State CEQA Guidelines Sections 15301 (Existing Facilities) and 15331 (Historical Resource Restoration/Rehabilitation). The proposed project is located within the Airport Influence Area of Ontario International Airport (ONT), and was evaluated and found to be consistent with the policies and criteria of the ONT Airport Land Use Compatibility Plan (ALUCP). (APNs: 1048-354-11); submitted by Gloria Campuzano.

Assistant Planner, Elly Antuna, presented the staff report. Ms. Antuna began with stating the project was located at 401 North Euclid Avenue at the historic Ontario Laundry Company building, also known as the Blue Seal Building. She stated is has historic architecture in Moderne/Art Deco style and was named Local Landmark No. 6 in 1995. She said the Ontario Laundry building has been used as a restaurant for several years and now the current applicant, Gloria's Cocina is requesting the Conditional Use Permit (CUP) modification and Certificate of Appropriateness. Ms. Antuna gave the specifics for the modified CUP which included expansion of hours, live entertainment, outdoor patio area and change in floor plan. Ms. Antuna explained that the previous CUP included a condition by the Police Department that stated a five-foot plexi-glass fence be placed anywhere there would be alcohol served in the outdoor area. She said the applicant is proposing a decorative fence to be made from rod iron or tubular steel with an Art Deco design. She explained that to accommodate this design the Police have requested that the space be small enough to eliminate the passing of alcohol. The Certificate of Appropriateness will include exterior light fixtures, mural on the adjacent building and wooden doors. Ms. Antuna stated the applicant has reached out to the owners of the building and they are excited about the mural. She said Planning Staff has placed a condition that they provide a notarized agreement from the property owner that allows for the installation of the mural. She also stated the applicant will also be replacing the original blue tiles which were removed with something very similar since the original tile is no longer available. She said that public notices went out for this project and as a result, staff had received one inquiry regarding the nature of the project from a neighboring residential property owner. Ms. Antuna stated staff explained the project and the property owner did not object. She said the Historic Preservation Subcommittee (HPSC) recommended approval on June 9, 2016 for the Certificate of Appropriateness to the Historic Preservation Commission along with the conditions of approval contained within the report. She stated that staff is recommending the Planning Commission approve File Nos. PCUP16-007 and PHP16-007, pursuant to the facts and reasons contained in the staff report and attached resolutions, and subject to the conditions of approval.

Mr. Gregorek questioned if there was another slide or image of the wrought iron fence. He asked what the spacing on the fence would be.

Ms. Antuna stated she did not have another image to share.

Mr. Murphy stated it would be about 2 inches; something narrow enough to prevent a glass or beer bottle to go through.

Mr. Delman also questioned the wrought iron fence. He stated that other surrounding cities like Claremont and Upland have short pony walls. He said it seemed like an un-do requirement. He wondered why the Police see it as necessary.

Mr. Murphy stated that when other applications have come in and serve alcohol, the Police Department has been consistent to their height requirement of having a barrier. He said that whether it's in the form of plexi-glass, tube steel or wrought iron. He gave the example of the Ontario City Library's Page One Café where there's a fence and then a sheet metal attachment to prevent the passing of alcohol through. Mr. Murphy stated that one of the Ontario Police Department Officers was in attendance and asked if he would like to come forward.

Mr. Delman stated he would appreciate it.

Officer Eric Quinones from the Ontario Police Department stated he and Corporal Munoz oversee the ABC licensing for the City and it has been past practice and he believes it's mentioned in the Development Code that a solid five-foot barrier be put up. He said that there have been alterations either through decorative fencing or plexi-glass to prevent that look of being enclosed. He said it's something they've been trying to work with Planning on. He explained that there are ideas of creating a five-foot barrier either height or width using plant materials or shrubbery to create a barrier so people cannot hand alcohol to people walking by.

Ms. DeDiemar asked how pervasive is the problem within the City and what are the ramifications and implications if someone passes alcohol out.

Officer Quinones stated that it affects the licensee most of the time because they are responsible for the location. He said it probably isn't as much of an issue now as it was in the past due to Fred Alvarez reducing the problem and the condition is something from past practice. He stated he would hate for the problem to become an issue again. He said to ABC, handing alcohol to minors is one of the biggest issues that they have and it's an issue that they [Police] have been working with the City to take care of.

Mr. Downs questioned if there was a way to refrain from serving alcohol outside. He stated the design may look like a prison.

Officer Quinones stated that it is something that can always be conditioned and that they leave the outdoor portion to the developer. They do not restrict them from doing that; if it's something they want to do, by all means they can.

Ms. DeDiemar questioned if any type of option of shrubbery was offered by the Police Department to the applicant.

Officer Quinones stated no, the Police Department did not give that option. He said he does not know of any locations which have that.

Mr. Murphy stated that there are not too many locations where there are planters which are wide enough to handle those kinds of shrubs. He said they are working with the Starbucks out by the Ontario Mills about the possibility, but usually in a more urban setting, like there is Downtown, there just isn't the planter space to put in a shrub and the options are somewhat limited to tube steel or plexi-glass.

Mr. Willoughby stated that with the wrought iron they can make it decorative and it can fit in. He said they don't want to go back to where they were in the past and it's been working that way.

PUBLIC TESTIMONY

Chad Kenner, acting Construction Manager for the owners of Gloria's Cocina, appeared and spoke. He stated he has pretty much been hands-on with the project since conception and the owners have invested in a very high-profile design team to develop the project. He said they are making a big investment on the project and going all out by spending a lot of money on the interior, but they couldn't spend as much on the exterior because it's historic. He stated one of their biggest issues would be the fence as well. He said they don't prefer it either and the image presented does look like a jail cell, but the current design has progressed and its more detail orientated. He shared it will not be just bars spaced two-inches apart, but there are many other pieces which are twisted and turned within the design. He said aside from that, he would take any questions.

Ms. DeDiemar questioned the mural and how it will be protected from rain and environmental damage and also from graffiti.

Mr. Kenner stated it is proposed to have an anti-graffiti coating on the mural itself and it will have some sort of clear coat over the painting. He said he wasn't sure exactly what the process would be in regards to being oil-based. He said it would have some sort of sealant to preserve it and UV protection so it doesn't fade.

Ms. DeDiemar questioned if the artist is experienced in outdoor murals.

Mr. Kenner stated absolutely and that he had worked with him personally on other restaurants. He shared he worked with him on a Redevelopment project in the City of Anaheim. He said he is well-known in a small niche.

Ms. DeDiemar asked about his being well-known for murals on buildings.

Mr. Kenner stated not specifically, but he's more mural, signage and hand-painted everything. He said he's the custom "go-to-guy".

Mr. Gregorek questioned if there were security requirements with there being live entertainment and karaoke.

Mr. Kenner stated that normal business on regular days, there will be no typical security at the door. However, when there are events they will be providing security and when there are large banquets and there's 100-200 people in that area, he said they will be there to help observe and protect. He stated he thought that was listed in their conditions of approval or the current CUP.

Mr. Willoughby stated he thought with live entertainment and with certain hours security is required.

Officer Quinones stated that whenever there is live entertainment and dancing the City requires security.

Mr. Gregorek questioned if this was their own hired security or a City Police Officer.

Officer Quinones stated, no City Police Officer was required. He stated they have certain security companies which have to be approved by the City.

Mr. Downs wanted to confirm that there will be written and notarized approval from neighboring owner for the mural on building.

Mr. Kenner stated yes, and the owners just met with Mr. Rogers, the owner of the neighboring building [Roger's Flowers], recently and they are excited. He shared he has a more-or-less preapproved letter for the public hearing that he is accepting the mural and they are very proactive about the process.

Mr. Ricci stated he had a question for Officer Quinones. He asked if any studies had been done in regards to outdoor seating. He shared that in Old Town Pasadena, a location on Colorado Blvd. only has pillars with cords separating the tables from the sidewalk. He asked if there has been any type of study done with that type of seating in regards to problems with alcohol.

Officer Quinones stated that there are none that he's aware of but it's something they can always look into. He said, again, their condition is following past practice because of the past issue which they don't have any more but attribute to the fact that they raised the fence.

Mr. Ricci stated that he's from Pasadena and it seemed successful in what they've done and maybe it could be a model which could be learned from. He stated that he didn't know if that was something which could be considered in the future, especially projects like this, which could have more of a curb appeal.

Mr. Murphy stated that we will not be able to resolve all of this for the applicant tonight, but if it is the Commission's concern or direction, Planning Staff can meet with the Police Department and the Chief and start looking at those types of things to come back with some information on what we've found and what other cities are dealing with and how prevalent the problem is in those other cities. He stated we see things, but we don't really

know what the stats are so this would give us the opportunity to do that.

Mr. Willoughby stated yes, it would be a great idea. As was mentioned, we've corrected a problem in our City in the past and we don't want to backtrack on that but there are a lot of cities, like Mr. Delman mentioned, Upland, and other established in Pasadena and Palm Springs which are the same way. He said if Planning Staff could look into that and get back to the Commission, they could go from there.

Ms. DeDiemar questioned how Ontario and the building came to the attention of the owners for the restaurant since Downey is a long ways away.

Mr. Kenner said he wished he had a clear answer; but he thought it was opportunity and location. He said they have some sort of attachment to the Downtown Ontario area.

Ms. DeDiemar asked if they were familiar with it.

Mr. Kenner said absolutely and that's the reason they want to come in and give the City what they deserve and not just slap another sign on the outside.

Ms. DeDiemar stated the building is a favorite to many on the Commission and they have been hoping a business who cared enough to honor the building and be successful would move in.

Mr. Kenner stated they have definitely done their due diligence just by hiring an experienced design team and they have everything going for them.

Mr. Gregorek returned to the topic of the mural and questioned if there should be a new owner to the adjacent building and want the mural removed, does that request have to be honored.

Mr. Kenner stated they are writing their letter to hopefully have a provision to keep it, even with a new owner. He shared he wasn't sure how that would hold up in court, but they are putting that provision in.

City Attorney Ferguson stated he would have to review the information, but it is possible for a mural like that to run with the land, so that if the building was sold, the mural would remain.

Mr. Gage questioned the fence and the design. He asked if the five-foot design goes with the restaurant architecturally.

Mr. Kenner stated they would prefer not to have anything to invite the customers in, but their options are limited. He shared they can have plexi-glass which yellows and is vandalized easily and is not easy to repair, so the wrought iron idea just stuck. He said they went with an extravagant design so it went with the building.

Mr. Gage asked if they had a choice to go with a three-foot or four-foot fence, would they choose that instead.

Mr. Kenner stated one-hundred percent.

Lorri Masonis questioned if the exterior would be historic but the interior would be up to date.

Mr. Willoughby stated that was correct.

As there was no one else wishing to speak, Chairman Willoughby closed the public testimony

Mr. Downs questioned the parking situation and how many spaces are in the lot out back.

Ms. Antuna stated the lot in the rear is city owned. She stated there are 130 spaces in Lot 29 which includes spaces in the lot and street parking.

Mr. Gage questioned if the Commission could recommend staff to work with the Applicant to make a shorter fence than five feet. He stated he doesn't know anyone who would pay those types of prices at a restaurant and then hand it to a child on the street when they can go a local Seven-Eleven and get a lot cheaper booze for children. He continued by saying that all the downtowns with sidewalk patio seating don't have this type of barrier. He said that alcohol can be handed over a five-foot wall. He asked again if the Commission can ask staff to work with the Applicant and not abide by this rule.

Mr. Murphy stated they can recommended but he would be a little reluctant without the ability to consult with the Chief and see what other cities are doing. He said they could put some language in the conditions about putting in some flexibility about having the overall height approved by himself or the Chief of Police.

Mr. Willoughby asked that a condition of approval for the fence will be with Planning Director and Police Chief and have a sign off on the condition of fence.

Ms. DeDiemar asked if the Commission made this request, if that would hold them up from taking action on the request tonight.

Mr. Murphy stated they could modify one of the conditions which states the final height of the fence will be approved by Planning Director and Police Chief. That way it gives staff the ability to do research and it gives the applicant the ability to move forward. He said if the applicant wants to move forward they can, but we can put that flexibility in there.

PLANNING COMMISSION ACTION

It was moved by Downs, seconded by Gregorek, to adopt a resolution to approve the Conditional Use Permit, File No. PCUP16-007 subject to conditions of approval with the request to have the Planning Director and Police Chief review the five-foot fence requirement for the exterior eating area. Roll call vote: AYES, DeDiemar, Delman, Downs, Gage, Gregorek, Ricci, and Willoughby; NOES, none; RECUSE, none; ABSENT, none. The motion was carried 7 to 0.

PLANNING COMMISSION/HISTORIC PRESERVATION COMMITTEE ACTION

It was moved by Gage, seconded by Downs, to adopt a resolution to approve the Certificate of Appropriateness, File No. PHP16-007 subject to conditions of approval with the request to have the Planning Director and Police Chief review the five-foot fence requirement for the exterior eating area. Roll call vote: AYES, DeDiemar, Delman, Downs, Gage, Gregorek, Ricci, and Willoughby; NOES, none; RECUSE, none; ABSENT, none. The motion was carried 7 to 0.

MATTERS FROM THE PLANNING COMMISSION

Old Business Reports From Subcommittees

Historic Preservation (Standing): This subcommittee met on Thursday, June 9, 2016.

- They reviewed and recommended approval for the Certificate of Appropriateness (PHP16-007)
- They reviewed and approved a request to rescind and remove two, tier three historic resources (PHP16-009)

Development Code Review (Ad-hoc): This subcommittee did not meet.

Zoning General Plan Consistency (Ad-hoc): This subcommittee did not meet.

New Business

Mr. Murphy shared with the Commission that they should swing by the new Stratham multi-family project at Philadelphia and Cucamonga. He stated they have done a really nice job with the leasing offices.

NOMINATIONS FOR SPECIAL RECOGNITION

None at this time.

DIRECTOR'S REPORT

Mr. Murphy stated both the April and May Monthly Activity Reports are in their packets.

ADJOURNMENT

Gage motioned to adjourn, seconded by Delman.	The meeting was adjourned at 8:02 PM.
	Secretary Pro Tempore
	Chairman, Planning Commission



SUBJECT: A Development Plan (File No. PDEV16-018) to construct a 65,000 square foot addition to an existing 171,406 square foot industrial building on 10.77 acres of land within the Industrial land use designation of the California Commerce Center South Specific Plan, located at 2151 South Proforma Avenue. (APN: 211-242-62); **submitted by Panattoni Development Company, Inc.**

PROPERTY OWNER: Pancal Proforma 256 LLC

RECOMMENDED ACTION: That the Planning Commission approve File No. PDEV16-018, pursuant to the facts and reasons contained in the staff report and attached resolution, and subject to the conditions of approval contained in the attached departmental reports.

PROJECT SETTING: The project site is comprised of 10.77 acres of land located at 2151 South Proforma Avenue, within the Industrial land use designation of the California Commerce Center South Specific Plan, and is depicted in 1: Project Location, to the right. Approximately 70% of the parcel is developed with a 171,406 square foot industrial warehouse building with an enclosed tractor-trailer yard that was built in 1999. The southern portion of the parcel is undeveloped and 3.11 acres in size. There is a 50-foot non-buildable easement located along the southern property line that is improved with a 24-foot wide paved drive-aisle that provides access to the project site and southern parcel. Along the eastern property line, there is also a drive aisle with perimeter parking that is approximately 50-feet wide. The areas of the parcel adjacent to Proforma Avenue are landscaped with the required right-of-way improvements in place. The area surrounding the project site is characterized by industrial manufacturing and warehouse uses to the north.



Figure 1: Project Location

Case Planner:	Lorena Mejia
Planning Director Approval:	Affin State of the
Submittal Date:	4/26/16
Hearing Deadline:	11/26/2016

Hearing Body	Date	Decision	Action
DAB	7/18/16	Approve	Recommend
ZA			
PC	7/26/16		Final
CC			

July 26, 2016

south, east and west that are all located within the California Commerce Center South Specific Plan.

PROJECT ANALYSIS:

[1] <u>Background</u> — The Applicant is requesting approval of a Development Plan to develop the southern portion of the parcel with a 65,000 square foot building addition. The proposed addition would allow the existing user to expand their current operations or lease the building to a separate tenant to operate a warehouse/logistics distribution business.

The application also includes a 10% Administrative Exception for reducing the landscape requirement from 15% to 13.5%. The Administrative Exception was necessary for the applicant to comprehensively develop the remaining portion of the site with the proposed building square footage, provide sufficient parking and provide the adequate amount of maneuverability within the trailer truck parking yard. The Applicant could meet the landscape standard but would be required to remove existing parking spaces to do so. Generally, the parking removed would be along the eastern edge of the site and the resultant landscaping would not be visible from the public street. The approval of the Administrative Exception will not adversely affect the overall quality of development on the project site and will not adversely affect neighboring properties, as all street frontages are fully improved, and is consistent with the goals and policies Policy Plan (General Plan). IF the Planning Commission finds the building layout and design acceptable, the Zoning Administrator will approve the Administrative Exception following Commission approval of the Development Plan.

The proposed project's pertinent site and development statistics are listed in the Technical Appendix of this report.

- [2] <u>Site Design/Building Layout</u> The configuration of the proposed building addition will nearly mirror the existing building. The existing building's main office entry is located on the northwest corner of the building and is surrounded by visitor/office parking. The addition will provide a secondary/smaller office entry on the southwest corner of the building that will also be surrounded by visitor/office parking. The existing tractor-trailer yard is located along Proforma Avenue and screened by a 14-foot high concrete tilt-up wall (**See Exhibit A: Site Plan**). The addition includes the expansion of the tractor-trailer yard area to the south by approximately 100 feet, which will accommodate an additional five dock-high doors. The addition will raise the existing FAR from 0.36 to 0.50 for the project site, below the 0.55 maximum established in The Ontario Plan (Policy Plan).
- [3] <u>Site Access/Circulation</u> The project site currently provides automobile access from three separate entries, two entries are along Cedar Street and one entry from Proforma Avenue that will remain in place. There is currently one access point to the tractor-trailer yard area from Proforma Avenue, located at the northwest area of the trailer

File No.: PDEV16-018

July 26, 2016

yard. The addition includes a secondary access point to the tractor-trailer yard area that will be accessed from the existing driveway adjacent to the southern property line that is currently used for automobile access. To accommodate tractor-trailer vehicles, a 40-foot drive aisle has been provided south of the screen wall.

[4] <u>Parking</u> — The building has been parked in accordance with the "warehouse/distribution facility" parking standards. The minimum parking requirements for the entire project site, including the existing and proposed addition, is 128 spaces. The minimum parking requirement for the project site has been exceeded by providing 205 parking stalls. The parking calculations are contained in the Technical Appendix of this report.

In addition to the automobile parking spaces, a minimum of one trailer parking space must be provided for each four dock-high loading spaces. The proposed addition introduces an additional five dock-high loading spaces that will require a minimum of one trailer space and an additional two spaces has been provided, meeting the minimum trailer parking standard.

- [5] <u>Architecture</u> The proposed addition will match the existing buildings concrete tilt-up construction and utilize the same color scheme, vertical and horizontal reveal patterns, sandblast finish on columns, and clear anodized aluminum window mullions with blue glazing. The mechanical equipment will be roof-mounted and concealed from public view by the parapet walls. However, if necessary, equipment screens, which will incorporate design features consistent with the building architecture, will be provided. The proposed screen wall will match the existing wall by continuing the 14-foot high concrete tilt-up panels with the same column patterns, horizontal/vertical reveal lines and color scheme (*Exhibit B: Elevations*).
- [6] <u>Landscaping</u> The perimeter landscaping along Proforma Avenue and Cedar Street will remain in place and any landscaping that is damaged during construction will be restored. The perimeter landscaping along Proforma Avenue is 16-feet wide and is planted with a combination of Jacaranda and Eucalyptus trees, lawn and shrubs. Although the applicant is requesting an Administrative Exception to reduce the landscape area to 13.5%, landscaping is being provided along the perimeter of the building addition and throughout the general parking areas. The conceptual landscape plan incorporates a variety of accent and shade trees in 24-inch box sizes that include Crape Myrtles, Fern Pines and Canary Pines (**Exhibit C: Landscape Plan**).
- [7] <u>Utilities (drainage, sewer)</u> Public utilities (water and sewer) are available to serve the project. Furthermore, the Applicant has submitted a Preliminary Water Quality Management Plan (PWQMP), which establishes the project's compliance with storm water discharge/water quality requirements. The PWQMP includes site design measures that capture runoff and pollutant transport by minimizing impervious surfaces and maximizes low impact development (LID) best management practices (BMPs), such as

File No.: PDEV16-018

July 26, 2016

retention and infiltration, biotreatment, and evapotranspiration. To accommodate the 3.11 acre area that is being developed, the PWQMP proposes an underground stormwater infiltration system within the southeast corner parking lot. Any overflow drainage will be conveyed to Proforma Avenue by way of parkway culverts.

COMPLIANCE WITH THE ONTARIO PLAN: The proposed project is consistent with the principles, goals and policies contained within the Vision, Governance, Policy Plan (General Plan), and City Council Priorities components of The Ontario Plan (TOP). More specifically, the goals and policies of TOP that are furthered by the proposed project are as follows:

[1] City Council Priorities

Primary Goal: Regain Local Control of Ontario International Airport

Supporting Goals:

- Invest in the Growth and Evolution of the City's Economy
- Maintain the Current High Level of Public Safety
- Operate in a Businesslike Manner
- Invest in the City's Infrastructure (Water, Streets, Sewers, Parks, Storm Drains and Public Facilities)

[2] Policy Plan (General Plan)

<u>Land Use Element — Compatibility</u>

- Goal LU2: Compatibility between a wide range of uses.
- ➤ <u>LU2-6</u>: <u>Infrastructure Compatibility</u>. We require infrastructure to be aesthetically pleasing and in context with the community character.

<u>Community Economics Element — Place Making</u>

- Goal CE2: A City of distinctive neighborhoods, districts, and corridors, where people choose to be.
- ➤ <u>CE2-1 Development Projects</u>. We require new development and redevelopment to create unique, high-quality places that add value to the community.
- ➤ <u>CE2-2 Development Review</u>. We require those proposing new development and redevelopment to demonstrate how their projects will create appropriately unique, functional and sustainable places that will compete well with their competition within the region.

File No.: PDEV16-018

July 26, 2016

➤ <u>CE2-4 Protection of Investment</u>. We require that new development and redevelopment protect existing investment by providing architecture and urban design of equal or greater quality.

➤ <u>CE2-5 Private Maintenance</u>. We require adequate maintenance, upkeep, and investment in private property because proper maintenance on private property protects property values.

Safety Element — Seismic & Geologic Hazards

- Goal S1: Minimized risk of injury, loss of life, property damage and economic and social disruption caused by earthquake-induced and other geologic hazards.
- ➤ <u>S1-1 Implementation of Regulations and Standards</u>. We require that all new habitable structures be designed in accordance with the most recent California Building Code adopted by the City, including provisions regarding lateral forces and grading.

Community Design Element — Image & Identity

- <u>Goal CD1</u>: A dynamic, progressive city containing distinct neighborhoods and commercial districts that foster a positive sense of identity and belonging among residents, visitors, and businesses.
- ➤ <u>CD1-1 City Identity</u>. We take actions that are consistent with the City being a leading urban center in Southern California while recognizing the diverse character of our existing viable neighborhoods.
- ➤ <u>CD1-3 Neighborhood Improvement</u>. We require viable existing residential and non-residential neighborhoods to be preserved, protected, and enhanced in accordance with our land use policies.

Community Design Element — Design Quality

- <u>Goal CD2</u>: A high level of design quality resulting in public spaces, streetscapes, and developments that are attractive, safe, functional and distinct.
- ➤ <u>CD2-1 Quality Architecture</u>. We encourage all development projects to convey visual interest and character through:
- Building volume, massing, and height to provide appropriate scale and proportion;
- A true architectural style which is carried out in plan, section and elevation through all aspects of the building and site design and appropriate for its setting; and

File No.: PDEV16-018

July 26, 2016

- Exterior building materials that are visually interesting, high quality, durable, and appropriate for the architectural style.
- ➤ <u>CD2-7 Sustainability</u>. We collaborate with the development community to design and build neighborhoods, streetscapes, sites, outdoor spaces, landscaping and buildings to reduce energy demand through solar orientation, maximum use of natural daylight, passive solar and natural ventilation, building form, mechanical and structural systems, building materials and construction techniques.
- ➤ <u>CD2-8 Safe Design</u>. We incorporate defensible space design into new and existing developments to ensure the maximum safe travel and visibility on pathways, corridors, and open space and at building entrances and parking areas by avoiding physically and visually isolated spaces, maintenance of visibility and accessibility, and use of lighting.
- ➤ <u>CD2-9 Landscape Design</u>. We encourage durable landscaping materials and designs that enhance the aesthetics of structures, create and define public and private spaces, and provide shade and environmental benefits.
- ➤ <u>CD2-10 Surface Parking Areas</u>. We require parking areas visible to or used by the public to be landscaped in an aesthetically pleasing, safe and environmentally sensitive manner. Examples include shade trees, pervious surfaces, urban run-off capture and infiltration, and pedestrian paths to guide users through the parking field.
- ➤ <u>CD2-11 Entry Statements</u>. We encourage the inclusion of amenities, signage and landscaping at the entry to neighborhoods, commercial centers, mixed use areas, industrial developments, and public places that reinforce them as uniquely identifiable places.
- ➤ <u>CD2-12 Site and Building Signage</u>. We encourage the use of sign programs that utilize complementary materials, colors, and themes. Project signage should be designed to effectively communicate and direct users to various aspects of the development and complement the character of the structures.
- ➤ <u>CD2-13 Entitlement Process</u>. We work collaboratively with all stakeholders to ensure a high degree of certainty in the efficient review and timely processing of all development plans and permits.

<u>Community Design — Pedestrian & Transit Environments</u>

• Goal CD3 Vibrant urban environments that are organized around intense buildings, pedestrian and transit areas, public plazas, and linkages between and within developments that are conveniently located, visually appealing and safe during all hours.

File No.: PDEV16-018

July 26, 2016

➤ CD3-2 Connectivity Between Streets, Sidewalks, Walkways and Plazas. We require landscaping and paving be used to optimize visual connectivity between streets, sidewalks, walkways and plazas for pedestrians.

- ➤ <u>CD3-3 Building Entrances</u>. We require all building entrances to be accessible and visible from adjacent streets, sidewalks or public open spaces.
- ➤ <u>CD3-5 Paving</u>. We require sidewalks and road surfaces to be of a type and quality that contributes to the appearance and utility of streets and public spaces.
- ➤ <u>CD3-6 Landscaping</u>. We utilize landscaping to enhance the aesthetics, functionality and sustainability of streetscapes, outdoor spaces and buildings.

Community Design — Protection of Investment

- <u>Goal CD5</u> A sustained level of maintenance and improvement of properties, buildings and infrastructure that protects the property values and encourages additional public and private investments.
- ➤ <u>CD5-1 Maintenance of Buildings and Property</u>. We require all public and privately owned buildings and property (including trails and easements) to be properly and consistently maintained.
- ➤ <u>CD5-2 Maintenance of Infrastructure</u>. We require the continual maintenance of infrastructure.

HOUSING ELEMENT COMPLIANCE: The project is consistent with the Housing Element of the Policy Plan (General Plan) component of The Ontario Plan, as the project site is not one of the properties in the Available Land Inventory contained in Table A-3 (Available Land by Planning Area) of the Housing Element Technical Report Appendix.

AIRPORT LAND USE COMPATIBILITY PLAN COMPLIANCE: The project site is located within the Airport Influence Area of LA/Ontario International Airport and has been found to be consistent with the policies and criteria set forth within the LA/Ontario International Airport Land Use Compatibility Plan (ALUCP).

ENVIRONMENTAL REVIEW:

The project is categorically exempt from the requirements of the California Environmental Quality Act (CEQA) pursuant to Section 15332 (In-Fill Development Projects) of the CEQA Guidelines, which consists of Class 32. The proposed project is consistent with the applicable general plan designation and all applicable general plan policies as well as with applicable zoning designation and regulations. The proposed development occurs within city limits and area being developed is 3.11 acres less than five acre threshold and is substantially surrounded by urban uses. The project site has no value as habitat for endangered, rare or threatened species. Approval of the project would not result in any

File No.: PDEV16-018

July 26, 2016

significant effects relating to traffic, noise, air quality, or water quality. Also, the site is adequately served by all required utilities and public services.

CONDITIONS OF APPROVAL: See attached department reports.

TECHNICAL APPENDIX:

Surrounding Zoning and Land Use:

	Existing Land Use	General Plan Designation	Zoning Designation	Specific Plan Land Use
Site	Vacant/Industrial Warehouse	IND – Industrial	California Commerce Center South Specific Plan	Industrial
North	Industrial Manufacturing	IND – Industrial	California Commerce Center South Specific Plan	Industrial Business Park
South	Industrial Warehouse	IND – Industrial	California Commerce Center South Specific Plan	Industrial
East	Industrial Warehouse	IND – Industrial	California Commerce Center South Specific Plan	Business Park
West	Industrial Warehouse	IND – Industrial	California Commerce Center South Specific Plan	Industrial Business Park

General Site & Building Statistics

Item	Proposed	Min./Max. Standard	Meets Y/N
Project Area:	3.11 acres	N/A	N/A
Lot/Parcel Size:	10.76 acres	1 acre (Min.)	Y
Building Area (Overall Site):	469,151 SF	N/A	N/A
Floor Area Ratio (Overall Site):	0.50	0.55 (Max.)	Y
Building Height:	38 FT	50 FT (Max.)	Y

Planning Commission Staff Report File No.: PDEV16-018

July 26, 2016

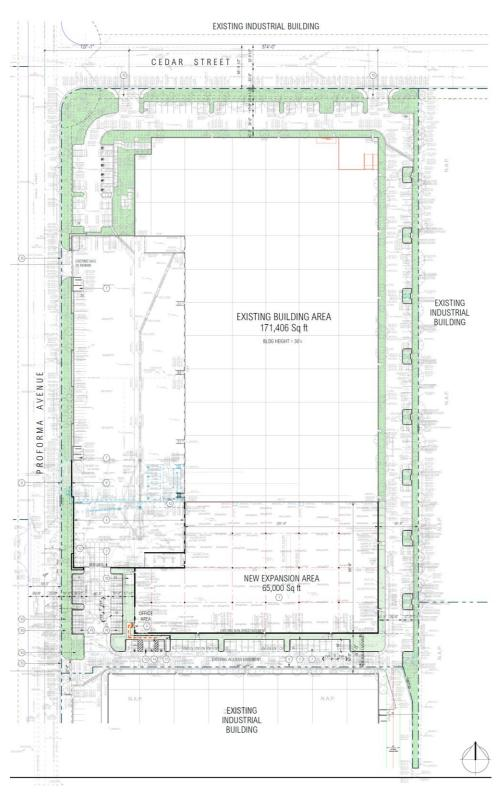
Off-Street Parking:

Type of Use	Building Area	Parking Ratio	Spaces Required	Spaces Provided
Warehouse / Distribution	469,151 SF	One space per 1,000 SF (0.001/SF) for portion of GFA <20,000 SF, plus 0.5 space per 1,000 SF (0.0005/SF) for GFA > 20,000 SF; One tractor-trailer parking space per 4 dockhigh loading doors (2 tractor-trailer parking spaces provided);	128 auto & 1 trailer	205 auto & 2 trailer
Office	15,000 SF	Parking required when "general business offices" and other associated uses, exceed 10 percent of the building GFA (46,915 SF of office allowed)		0
TOTAL	469,151 SF		128	205

File No.: PDEV16-018

July 26, 2016

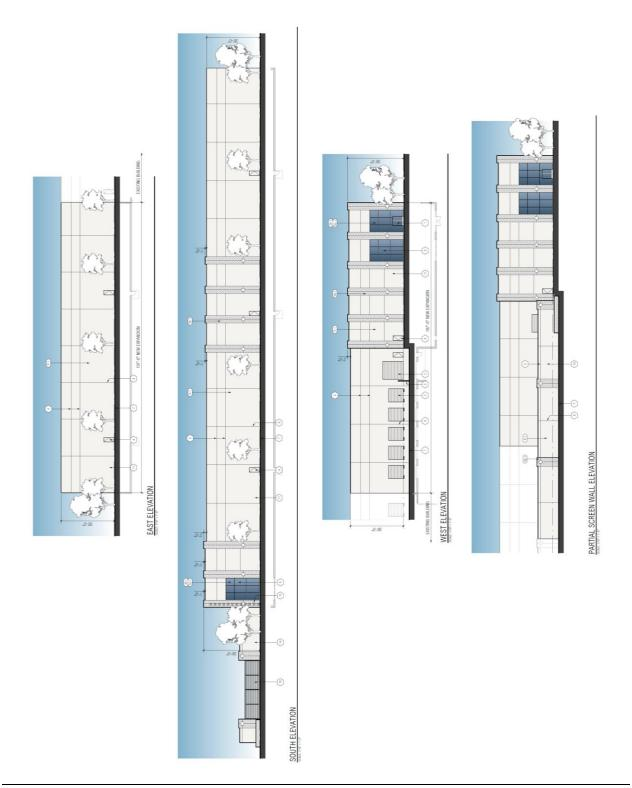
Exhibit A: Site Plan



Page 10 of 12

July 26, 2016

Exhibit B: Elevations




Page 11 of 12

File No.: PDEV16-018

July 26, 2016

Exhibit C: Landscape Plan



Page 12 of 12

RESOLUTION NO.

A RESOLUTION OF THE PLANNING COMMISSION OF THE CITY OF ONTARIO, CALIFORNIA, APPROVING FILE NO. PDEV16-018, A DEVELOPMENT PLAN TO CONSTRUCT A 65,000 SQUARE FOOT ADDITION TO AN EXISTING 171,406 SQUARE FOOT INDUSTRIAL BUILDING ON 10.77 ACRES OF LAND WITHIN THE INDUSTRIAL AND USE DESIGNATION OF THE CALIFORNIA COMMERCE CENTER SOUTH SPECIFIC PLAN, LOCATED AT 2151 SOUTH PROFORMA AVENUE, AND MAKING FINDINGS IN SUPPORT THEREOF—APN: 211-242-62.

WHEREAS, Panattoni Development Company, Inc. ("Applicant") has filed an Application for the approval of a Development Plan, File No. PDEV16-018, as described in the title of this Resolution (hereinafter referred to as "Application" or "Project"); and

WHEREAS, the Application applies to 10.77 acres of land generally located on the southeast corner of Proforma Avenue and Cedar Street, at 2151 South Proforma Avenue, within the Industrial land use designation of the California Commerce Center South (CCCS) Specific Plan. Approximately 70% of the 10.77 acre parcel is developed with a 171,406 square foot industrial warehouse building with an enclosed tractor-trailer yard. The southern portion of the parcel proposed for development is undeveloped and 3.11 acres in size; and

WHEREAS, the property to the north of the Project site is within the Industrial Business Park district of the CCCS Specific Plan, and is developed with industrial manufacturing uses. The property to the east is within the Business Park district of the CCCS Specific Plan, and is developed with Industrial warehouses. The property to the south is within the Industrial district of the CCCS Specific Plan, and is developed with industrial warehouses. The property to the west is within the Industrial Business Park district of the CCCS Specific Plan, and is developed with industrial warehouses; and

WHEREAS, the Applicant is requesting Development Plan approval to develop the southern portion of the parcel with a 65,000 square foot building addition. The proposed addition would allow the existing user to expand their current operations or serve a separate tenant with a similar warehouse/logistics distribution use; and

WHEREAS, the application also includes a 10% Administrative Exception request for reducing the landscape requirement from 15% to 13.5%. The Administrative Exception was necessary for the applicant to comprehensively develop the remaining portion of the site with the proposed building square footage, provide sufficient parking and provide the adequate amount of maneuverability within the trailer truck parking yard. The Applicant could meet the landscape standard but would be required to remove existing parking spaces to do so. Generally, the parking removed would be along the eastern edge of the

site and the resultant landscaping would not be visible from the public street. The approval of the Administrative Exception will not adversely affect the overall quality of development on the project site and will not adversely affect neighboring properties as the street frontages are fully improved and is consistent with the goals and policies Policy Plan (General Plan); and

WHEREAS, the project site is located on the southeast corner of Proforma Avenue and Cedar Street. The configuration of the proposed building addition will nearly mirror the existing building. The addition will provide a secondary/smaller office entry on the southwest corner of the building that will also be surrounded by visitor/office parking. The addition includes the expansion of the tractor-trailer yard area to the south by approximately 100 feet, which will accommodate an additional five dock-high doors; and

WHEREAS, the addition will raise the existing FAR from 0.36 to 0.50 for the project site, below the 0.55 maximum established in The Ontario Plan (Policy Plan).; and

WHEREAS, the building has been parked in accordance with the "warehouse/distribution facility" parking standards. The minimum parking requirements for the entire project site including the existing and proposed addition is 128 spaces. The minimum parking requirement for the project site has been exceeded by providing 205 parking stalls; and

WHEREAS, the proposed addition will match the existing buildings concrete tilt-up construction and utilize the same color scheme, vertical and horizontal reveal patterns, sandblast finish on columns, and clear anodized aluminum window mullions with blue glazing; and

WHEREAS, the perimeter landscaping along Proforma Avenue and Cedar Street will remain in place and any landscaping that is damaged during construction will be restored. The perimeter landscaping along Proforma Avenue is 16-feet wide and is planted with a combination of Jacaranda and Eucalyptus trees, lawn and shrubs. Although the applicant is requesting an Administrative Exception to reduce the landscape area to 13.5%, landscaping is being provided along the perimeter of the building addition and throughout the general parking areas; and

WHEREAS, the project is consistent with the Housing Element of the Policy Plan (General Plan) component of The Ontario Plan, as the project site is not one of the properties in the Available Land Inventory contained in Table A-3 (Available Land by Planning Area) of the Housing Element Technical Report Appendix.

WHEREAS, the proposed project is located within the Airport Influence Area of Ontario International Airport, and was evaluated and found to be consistent with the policies and criteria of the Ontario International Airport Land Use Compatibility Plan (ALUCP); and

WHEREAS, the Application is a project pursuant to the California Environmental Quality Act (Public Resources Code Section 21000 et seq.) ("CEQA"); and

WHEREAS, the Project is exempt from CEQA pursuant to a categorical exemption (listed in CEQA Guidelines Article 19, commencing with Section 15300) and the application of that categorical exemption is not barred by one of the exceptions set forth in CEQA Guidelines Section 15300.2; and

WHEREAS, on July 18, 2016, the Development Advisory Board of the City of Ontario conducted a hearing and issued Decision No. DAB16-028, recommending the Planning Commission approve the Application; and

WHEREAS, on July 26, 2016, the Planning Commission of the City of Ontario conducted a hearing to consider the Project, and concluded said hearing on that date; and

WHEREAS, all legal prerequisites to the adoption of this Resolution have occurred.

NOW, THEREFORE, IT IS HEREBY FOUND, DETERMINED, AND RESOLVED by the Planning Commission of the City of Ontario, as follows:

SECTION 1. As the decision-making body for the Project, the Planning Commission has reviewed and considered the information contained in the administrative record for the Project. Based upon the facts and information contained in the administrative record, including all written and oral evidence presented to the Planning Commission, the Planning Commission finds as follows:

- a. The administrative record have been completed in compliance with CEQA, the State CEQA Guidelines, and the City of Ontario Local CEQA Guidelines; and
- b. The project is categorically exempt from the requirements of the California Environmental Quality Act (CEQA) pursuant to Section 15332 (In-Fill Development Projects) of the CEQA Guidelines, which consists of Class 32. The proposed project is consistent with the applicable general plan designation and all applicable general plan policies as well as with applicable zoning designation and regulations. The proposed development occurs within city limits and area being developed is 3.11 acres less than five acre threshold and is substantially surrounded by urban uses. The project site has no value as habitat for endangered, rare or threatened species. Approval of the project would not result in any significant effects relating to traffic, noise, air quality, or water quality. Also, the site is adequately served by all required utilities and public services.

- c. The application of the categorical exemption is not barred by one of the exceptions set forth in CEQA Guidelines Section 15300.2; and
- d. The determination of CEQA exemption reflects the independent judgment of the Planning Commission.
- SECTION 2. Based upon the substantial evidence presented to the Planning Commission during the above-referenced hearing and upon the specific findings set forth in Section 1 above, the Planning Commission hereby concludes as follows:
- a. The proposed development at the proposed location is consistent with the goals, policies, plans and exhibits of the Vision, Policy Plan (General Plan), and City Council Priorities components of The Ontario Plan. The Project is compatible with adjoining sites in relation to location of buildings and surrounding industrial land uses. Developing the southern portion of the site with the proposed 65,000 square foot addition would further the Vision of The Ontario Plan and California Commerce Center South Specific Plan in the immediate area.
- b. The proposed development is compatible with those on adjoining sites in relation to location of buildings, with particular attention to privacy, views, any physical constraint identified on the site and the characteristics of the area in which the site is located. The Project is compatible with adjoining sites in relation to location of buildings and surrounding industrial land uses. The existing site is developed 171,406 square foot industrial warehouse building with an enclosed tractor-trailer yard and the proposed 65,000 square foot addition will expand upon the existing use and maintain the characteristics of the surrounding area.
- c. The proposed development will complement and/or improve upon the quality of existing development in the vicinity of the project and the minimum safeguards necessary to protect the public health, safety and general welfare have been required of the proposed project. The Project is compatible with adjoining sites in relation to location of buildings, with particular attention to privacy, views, any physical constraint identified on the site and the characteristics of the area in which the site is located. The proposed industrial development addition will contribute towards improving upon the quality of existing surrounding development.
- d. The proposed development is consistent with the development standards and design guidelines set forth in the Development Code, or applicable specific plan or planned unit development. The Development Plan complies with all applicable provisions of Development Code and the California Commerce Center South Specific Plan.

SECTION 3. Based upon the findings and conclusions set forth in Sections 1 and 2 above, the Planning Commission hereby APPROVES the herein described Application,

subject to each and every condition set forth in the Department reports, attached hereto and incorporated herein by this reference.

SECTION 4. The Applicant shall agree to defend, indemnify and hold harmless, the City of Ontario or its agents, officers, and employees from any claim, action or proceeding against the City of Ontario or its agents, officers or employees to attack, set aside, void or annul this approval. The City of Ontario shall promptly notify the applicant of any such claim, action or proceeding, and the City of Ontario shall cooperate fully in the defense.

SECTION 5. The documents and materials that constitute the record of proceedings on which these findings have been based are located at the City of Ontario City Hall, 303 East "B" Street, Ontario, California 91764. The custodian for these records is the City Clerk of the City of Ontario.

SECTION 6. The Secretary shall certify to the adoption of the Resolution.

The Secretary Pro Tempore for the Planning Commission of the City of Ontario shall certify as to the adoption of this Resolution.

I hereby certify that the foregoing Resolution was duly and regularly introduced, passed and adopted by the Planning Commission of the City of Ontario at a regular meeting thereof held on the 26th day of July 2016, and the foregoing is a full, true and correct copy of said Resolution, and has not been amended or repealed.

Jim Willoughby Planning Commission Chairman

ATTEST:

Scott Murphy
Planning Director/Secretary of Planning
Commission

Planning Commission Resolution File No. PDEV16-018 July 26, 2016 Page 6	
STATE OF CALIFORNIA) COUNTY OF SAN BERNARDINO) CITY OF ONTARIO)	
I, Marci Callejo, Secretary Pro Tempore of the Ontario, DO HEREBY CERTIFY that foregoing passed and adopted by the Planning Commission meeting held on July 26, 2016, by the following	Resolution No. PC16-[insert #] was duly sion of the City of Ontario at their regular
AYES:	
NOES:	
ABSENT:	
ABSTAIN:	
	Marai Callaia
	Marci Callejo Secretary Pro Tempore



Planning Department; Land Development Section Conditions of Approval

Prepared: July 18, 2016

File No: PDEV16-018

Related Files: n/a

Project Description: A Development Plan (File No. PDEV16-018) to construct a 65,000 square foot addition to an existing 171,406 square foot industrial building on 10.77 acres of land within the Industrial land use designation of the California Commerce Center South Specific Plan, located at 2151 South Proforma Avenue. (APNs: 211-242-62); **submitted by Panattoni Development Company, Inc.**

Prepared By: Lorena Mejia, Associate Planner

<u>Phone</u>: 909.395.2036 (direct) <u>Email</u>: Imejia@ontarioca.gov

The Planning Department, Land Development Section, conditions of approval applicable to the above-described Project, are listed below. The Project shall comply with each condition of approval listed below:

- **1.0 Standard Conditions of Approval.** The project shall comply with the *Standard Conditions for New Development*, adopted by City Council Resolution No. 2010-021 on March 16, 2010. A copy of the *Standard Conditions for New Development* may be obtained from the Planning Department or City Clerk/Records Management Department.
- **2.0 Special Conditions of Approval.** In addition to the *Standard Conditions for New Development* identified in condition no. 1.0, above, the project shall comply with the following special conditions of approval:

2.1 Time Limits.

- (a) Development Plan approval shall become null and void 2 years following the effective date of application approval, unless a building permit is issued and construction is commenced, and diligently pursued toward completion, or a time extension has been approved by the Planning Director. This condition does not supersede any individual time limits specified herein, or any other departmental conditions of approval applicable to the Project, for the performance of specific conditions or improvements.
 - **2.2** General Requirements. The Project shall comply with the following general requirements:
- (a) All construction documentation shall be coordinated for consistency, including, but not limited to, architectural, structural, mechanical, electrical, plumbing, landscape and irrigation, grading, utility and street improvement plans. All such plans shall be consistent with the approved entitlement plans on file with the Planning Department.
- **(b)** The project site shall be developed in conformance with the approved plans on file with the City. Any variation from the approved plans must be reviewed and approved by the Planning Department prior to building permit issuance.

File No.: PDEV16-018

Page 2 of 5

(c) The herein-listed conditions of approval from all Coty departments shall be included in the construction plan set for project, which shall be maintained on site during project construction.

2.3 Landscaping.

- (a) The Project shall provide and continuously maintain landscaping and irrigation systems in compliance with the provisions of Ontario Development Code Division 6.05 (Landscaping).
- **(b)** Comply with the conditions of approval of the Planning Department; Landscape Planning Section.
- **(c)** Landscaping shall not be installed until the Landscape and Irrigation Construction Documentation Plans required by Ontario Development Code Division 6.05 (Landscaping) have been approved by the Landscape Planning Section.
- **(d)** Changes to approved Landscape and Irrigation Construction Documentation Plans, which affect the character or quantity of the plant material or irrigation system design, shall be resubmitted for approval of the revision by the Landscape Planning Section, prior to the commencement of the changes.
- **2.4** <u>Walls and Fences</u>. All Project walls and fences shall comply with the requirements of Ontario Development Code Division 6.02 (Walls, Fences and Obstructions).

2.5 Parking, Circulation and Access.

- (a) The Project shall comply with the applicable off-street parking, loading and lighting requirements of City of Ontario Development Code Division 6.03 (Off-Street Parking and Loading).
- **(b)** All drive approaches shall be provided with an enhanced pavement treatment. The enhanced paving shall extend from the back of the approach apron, into the site, to the first intersecting drive aisle or parking space.
- **(c)** Areas provided to meet the City's parking requirements, including off-street parking and loading spaces, access drives, and maneuvering areas, shall not be used for the outdoor storage of materials and equipment, nor shall it be used for any other purpose than parking.
- **(d)** The required number of off-street parking spaces and/or loading spaces shall be provided at the time of site and/or building occupancy. All parking and loading spaces shall be maintained in good condition for the duration of the building or use.
- **(e)** Parking spaces specifically designated and conveniently located for use by the physically disabled shall be provided pursuant to current accessibility regulations contained in State law (CCR Title 24, Part 2, Chapters 2B71, and CVC Section 22507.8).
- **(f)** Bicycle parking facilities, including bicycle racks, lockers, and other secure facilities, shall be provided in conjunction with development projects pursuant to current regulations contained in CALGreen (CAC Title 24, Part 11).

2.6 Outdoor Loading and Storage Areas.

(a) Loading facilities shall be designed and constructed pursuant to Development Code Division 6.03 (Off-Street Parking and Loading).

File No.: PDEV16-018

Page 3 of 5

- **(b)** Areas designated for off-street parking, loading, and vehicular circulation and maneuvering, shall not be used for the outdoor storage of materials or equipment.
- **(c)** Outdoor loading and storage areas, and loading doors, shall be screened from public view pursuant to the requirements of Development Code Paragraph 6.02.025.A.2 (Screening of Outdoor Loading and Storage Areas, and Loading Doors) Et Seq.
- **(d)** Outdoor loading and storage areas shall be provided with gates that are view-obstructing by one of the following methods:
- (i) Construct gates with a perforated metal sheet affixed to the inside of the gate surface (50 percent screen); or
- (ii) Construct gates with minimum one-inch square tube steel pickets spaced at maximum 2-inches apart.
- **(e)** The minimum gate height for screen wall openings shall be established based upon the corresponding wall height, as follows:

Screen Wall Height	Minimum Gate Height
14 feet:	10 feet
12 feet:	9 feet
10 feet:	8 feet
8 feet:	8 feet
6 feet:	6 feet

2.7 Site Lighting.

- (a) All off-street parking facilities shall be provided with nighttime security lighting pursuant to Ontario Municipal Code Section 4-11.08 (Special Residential Building Provisions) and Section 4-11.09 (Special Commercial/Industrial Building Provisions), designed to confine emitted light to the parking areas. Parking facilities shall be lighted from sunset until sunrise, daily, and shall be operated by a photocell switch.
- **(b)** Unless intended as part of a master lighting program, no operation, activity, or lighting fixture shall create illumination on any adjacent property.

2.8 Mechanical and Rooftop Equipment.

- (a) All exterior roof-mounted mechanical, heating and air conditioning equipment, and all appurtenances thereto, shall be completely screened from public view by parapet walls or roof screens that are architecturally treated so as to be consistent with the building architecture.
- **(b)** All ground-mounted utility equipment and structures, such as tanks, transformers, HVAC equipment, and backflow prevention devices, shall be located out of view from a public street, or adequately screened through the use of landscaping and/or decorative low garden walls.
- **2.9** <u>Security Standards</u>. The Project shall comply with all applicable requirements of Ontario Municipal Code Title 4 (Public Safety), Chapter 11 (Security Standards for Buildings).

File No.: PDEV16-018

Page 4 of 5

2.10 Signs. All Project signage shall comply with the requirements of Ontario Development Code Division 8.1 (Sign Regulations).

2.11 Sound Attenuation. The Project shall be constructed and operated in a manner so as not to exceed the maximum interior and exterior noised levels set forth in Ontario Municipal Code Title 5 (Public Welfare, Morals, and Conduct), Chapter 29 (Noise).

2.12 Environmental Review.

- (a) The proposed project is categorically exempt from the requirements of the California Environmental Quality Act of 1970 (CEQA), as amended, and the Guidelines promulgated thereunder, pursuant to Section 15332 (Class 32, In-Fill Development Projects) of the CEQA Guidelines.
- **(b)** The proposed project is categorically exempt from the requirements of the California Environmental Quality Act of 1970 (CEQA), as amended, and the Guidelines promulgated thereunder, pursuant to Section 15332 (Class 33, In-Fill Development Projects) of the CEQA Guidelines, meeting the following conditions:
- (i) The Project is consistent with the applicable general plan designation and all applicable general plan policies, as well as the applicable zoning designation and regulations;
- (ii) The proposed development occurs within city limits, on a project site of no more than five acres, and is substantially surrounded by urban uses;
- (iii) The project site has no value as habitat for endangered, rare, or threatened species:
- (iv) Approval of the Project will not result in any significant effects relating to traffic, noise, air quality, or water quality; and
- (v) The Project site can be adequately served by all required utilities and public services.
- **(c)** If human remains are found during project grading/excavation/construction activities, the area shall not be disturbed until any required investigation is completed by the County Coroner and Native American consultation has been completed (if deemed applicable).
- **(d)** If any archeological or paleontological resources are found during project grading/excavation/construction, the area shall not be disturbed until the significance of the resource is determined. If determined to be significant, the resource shall be recovered by a qualified archeologist or paleontologist consistent with current standards and guidelines, or other appropriate measures implemented.
- **2.13** Indemnification. The applicant shall agree to defend, indemnify and hold harmless, the City of Ontario or its agents, officers, and employees from any claim, action or proceeding against the City of Ontario or its agents, officers or employees to attack, set aside, void or annul any approval of the City of Ontario, whether by its City Council, Planning Commission or other authorized board or officer. The City of Ontario shall promptly notify the applicant of any such claim, action or proceeding, and the City of Ontario shall cooperate fully in the defense.

2.14 Additional Fees.

(a) Within 5 days following final application approval, the Notice of Determination (NOD) filing fee shall be provided to the Planning Department. The fee shall be paid by check, made payable to the "Clerk of the Board of Supervisors", which shall be forwarded to the San Bernardino County Clerk of the Board of Supervisors, along with all applicable environmental forms/notices, pursuant to the requirements of the California Environmental Quality Act (CEQA). Failure to provide said fee within the time specified may result in a 180-day extension to the statute of limitations for the filing of a CEQA lawsuit.

File No.: PDEV16-018

Page 5 of 5

(b) After the Project's entitlement approval, and prior to issuance of final building permits, the Planning Department's <u>Plan Check</u> and <u>Inspection</u> fees shall be paid at the rate established by resolution of the City Council.

2.15 Additional Requirements.

(a) The Ontario Climate Action Plan (CAP) requires new development to be 25% more efficient. The applicant has elected to utilize the Screening Tables provided in the CAP instead of preparing separate emissions calculations. By electing to utilize the Screening Tables the applicant shall be required to garner a minimum of 100 points to be consistent with the reduction quantities outlined in the CAP. The applicant shall identify on the construction drawings the items identified in the attached industrial Screening Tables.

Table 2: Screening Table for Implementation of GHG Reduction Measures for Commercial/Industrial Development

Feature	Description	Assigned Point Values	Project Points
Reduction	Measure PS E3: Commercial/Industrial Energy Efficiency Dev	elopment	
Building Er	velope		
Insulation	2008 baseline (walls R-13; roof/attic R-30)	0 points	
	Modestly Enhanced Insulation (walls R-13, roof/attic R-38))	15 points	
	Enhanced Insulation (rigid wall insulation R-13, roof/attic R-38)	18 points	
	Greatly Enhanced Insulation (spray foam insulated walls R-15 or higher, roof/attic R-38 or higher)	20 points	
	(Applies to the conditioned space, defined as those areas within the building that have air conditioning and heating.)		
Windows	2008 Baseline Windows (0.57 U-factor, 0.4 solar heat gain coefficient [SHGC])	0 points	
	Modestly Enhanced Window Insulation (0.4 U-factor, 0.32 SHGC)	7 points	12 Points
	Enhanced Window Insulation (0.32 U-factor, 0.25 SHGC)	8 points	
	Greatly Enhanced Window Insulation (0.28 or less U-factor, 0.22 or less SHGC)	12 points	
	(Applies to the conditioned space, defined as those areas within the building that have air conditioning and heating.)		
Cool Roof			
	Modest Cool Roof (CRRC Rated 0.15 aged solar reflectance, 0.75 thermal emittance)	12 points	14 Points
	Enhanced Cool Roof (CRRC Rated 0.2 aged solar reflectance, 0.75 thermal emittance)	14 points	
	Greatly Enhanced Cool Roof (CRRC Rated 0.35 aged solar reflectance, 0.75 thermal emittance)	16 points	
Air Infiltration	Minimizing leaks in the building envelope is as important as the insulation properties of the building. Insulation does not work effectively if there is excess air leakage.		22 Points
	Air barrier applied to exterior walls, calking, and visual inspection such as the HERS Verified Quality Insulation Installation (QII or equivalent)	12 points	
	Blower Door HERS Verified Envelope Leakage or equivalent (Applies to the conditioned space, defined as those areas within the building that have air conditioning and heating.)	10 points	
Thermal Storage of Building	Thermal storage is a design characteristic that helps keep a constant temperature in the building. Common thermal storage devices include strategically placed water filled columns, water storage tanks, and thick masonry walls.		

Feature	Description	Assigned Point Values	Project Points
	Modest Thermal Mass (10% of floor or 10% of walls 12" or more thick exposed concrete or masonry with no permanently installed floor covering such as carpet, linoleum, wood or other insulating materials)	4 points	4 Points
	Enhanced Thermal Mass (20% of floor or 20% of walls 12" or more thick exposed concrete or masonry with no permanently installed floor covering such as carpet, linoleum, wood or other insulating materials)	6 points	
	Enhanced Thermal Mass (80% of floor or 80% of walls 12" or more thick exposed concrete or masonry with no permanently installed floor covering such as carpet, linoleum, wood or other insulating materials)	24 points	
Indoor Spac	e Efficiencies		
Heating/	Minimum Duct Insulation (R-4.2 required)	0 points	
Cooling Distribution	Modest Duct insulation (R-6)	8 points	24 Points
System	Enhanced Duct Insulation (R-8)	10 points	24 1011113
	Distribution loss reduction with inspection (HERS Verified Duct Leakage or equivalent)	14 points	
	(Applies to the conditioned space, defined as those areas within the building that have air conditioning and heating.)		
Space Heating/	2008 Minimum HVAC Efficiency (EER 13/60% AFUE or 7.7 HSPF)	0 points	
Cooling Equipment	Improved Efficiency HVAC (EER 14/65% AFUE or 8 HSPF)	7 points	
-4-6.000	High Efficiency HVAC (EER 15/72% AFUE or 8.5 HSPF)	8 points	
	Very High Efficiency HVAC (EER 16/80% AFUE or 9 HSPF)	12 points	
	(Applies to the conditioned space, defined as those areas within the building that have air conditioning and heating.)		
Commercial Heat Recovery Systems	Heat recovery strategies employed with commercial laundry, cooking equipment, and other commercial heat sources for reuse in HVAC air intake or other appropriate heat recovery technology. Point values for these types of systems will be determined based upon design and engineering data documenting the energy savings.	TBD	
Water Heaters	2008 Minimum Efficiency (0.57 Energy Factor)	0 points	
	Improved Efficiency Water Heater (0.675 Energy Factor)	14 points	
	High Efficiency Water Heater (0.72 Energy Factor)	16 points	
	Very High Efficiency Water Heater (0.92 Energy Factor)	19 points	
	Solar Pre-heat System (0.2 Net Solar Fraction)	4 points	
	Enhanced Solar Pre-heat System (0.35 Net Solar Fraction)	8 points	
Daylighting	Daylighting is the ability of each room within the building to provide outside light during the day reducing the need for artificial lighting during daylight hours.		

GREENHOUSE GAS EMISSIONS

November 2014

Feature	Description	Assigned Point Values	Project Points
	All peripheral rooms within building have at least one window or skylight	1 points	
	All rooms within building have daylight (through use of windows, solar tubes, skylights, etc.)	5 points	1 Point
	All rooms daylighted	7 points	
Artificial	2008 Minimum (required)	0 points	
Lighting	Efficient Lights (25% of in-unit fixtures considered high efficacy. High efficacy is defined as 40 lumens/watt for 15 watt or less fixtures; 50 lumens/watt for 15-40 watt fixtures, 60 lumens/watt for fixtures >40 watt)	9 points	
	High Efficiency Lights (50% of in-unit fixtures are high efficacy)	12 points	
	Very High Efficiency Lights (100% of in-unit fixtures are high efficacy)	14 points	
Appliances	Energy Star Commercial Refrigerator (new)	4 points	4 Points
	Energy Star Commercial Dish Washer (new)	4 points	4 i oliits
	Energy Star Commercial Cloths Washing	4 points	
Miscellane	ous Commercial/Industrial Building Efficiencies		
Building Placement	North/South alignment of building or other building placement such that the orientation of the buildings optimizes conditions for natural heating, cooling, and lighting.	6 point	
Shading	At least 90% of south-facing glazing will be shaded by vegetation or overhangs at noon on June 21st.	6 Points	
Other	This allows innovation by the applicant to provide design features that increases the energy efficiency of the project not provided in the table. Note that engineering data will be required documenting the energy efficiency of innovative designs and point values given based upon the proven efficiency beyond Title 24 Energy Efficiency Standards.	TBD	
Existing Commercial building Retrofits	The applicant may wish to provide energy efficiency retrofit projects to existing commercial buildings to further the point value of their project. Retrofitting existing commercial buildings within the City is a key reduction measure that is needed to reach the reduction goal. The potential for an applicant to take advantage of this program will be decided on a case by case basis and must have the approval of the Ontario Planning Department. The decision to allow applicants the ability to participate in this program will be evaluated based upon, but not limited to the following:	TBD	

GREENHOUSE GAS EMISSIONS

November 2014

Feature	Description	Assigned Point Values	Project Points
	Will the energy efficiency retrofit project benefit low income or disadvantaged communities?		
	Does the energy efficiency retrofit project fit within the overall assumptions in the reduction measure associated with commercial building energy efficiency retrofits?		
	Does the energy efficiency retrofit project provide co-benefits important to the City?		
	Point value will be determined based upon engineering and design criteria of the energy efficiency retrofit project.		
Reduction I	Measure PS E4: Commercial/Industrial Renewable Energy		
Photovoltaic	Solar Photovoltaic panels installed on commercial buildings or in collective arrangements within a commercial development such that the total power provided augments:		
	Solar Ready Roofs (sturdy roof and electric hookups)	2 points	
	10 percent of the power needs of the project	8 points	
	20 percent of the power needs of the project	14 points	
	30 percent of the power needs of the project	20 points	
	40 percent of the power needs of the project	26 points	
	50 percent of the power needs of the project	32 points	
	60 percent of the power needs of the project	38 points	
	70 percent of the power needs of the project	44 points	
	80 percent of the power needs of the project	50 points	
	90 percent of the power needs of the project	56 points	
200	100 percent of the power needs of the project	60 points	
Wind turbines	Some areas of the City lend themselves to wind turbine applications. Analysis of the areas capability to support wind turbines should be evaluated prior to choosing this feature.		
	Wind turbines as part of the commercial development such that the total power provided augments:		25
	10 percent of the power needs of the project	8 points	
	20 percent of the power needs of the project	14 points	
	30 percent of the power needs of the project	20 points	
	40 percent of the power needs of the project	26 points	
	50 percent of the power needs of the project	32 points	
	60 percent of the power needs of the project	38 points	
	70 percent of the power needs of the project	44 points	

Feature	Description	Assigned Point Values	Project Points
	80 percent of the power needs of the project	50 points	
	90 percent of the power needs of the project	56 points	
	100 percent of the power needs of the project	60 points	Latin S
Off-site renewable energy project	The applicant may submit a proposal to supply an off-site renewable energy project such as renewable energy retrofits of existing commercial/industrial that will help implement reduction measures associated with existing buildings. These off-site renewable energy retrofit project proposals will be determined on a case by case basis accompanied by a detailed plan documenting the quantity of renewable energy the proposal will generate. Point values will be based upon the energy generated by the proposal.	TBD	
Other Renewable Energy Generation	The applicant may have innovative designs or unique site circumstances (such as geothermal) that allow the project to generate electricity from renewable energy not provided in the table. The ability to supply other renewable energy and the point values allowed will be decided based upon engineering data documenting the ability to generate electricity.	TBD	
4 4 4 4 4 4 4 4 4 4 4 4 4 4 4 4 4 4 4 4	Measure PS W2: Commercial/Industrial Water Conservation and Landscaping		
Water Efficient	Eliminate conventional turf from landscaping	0 points	
Landscaping	Only moderate water using plants	3 points	3 Points
	Only low water using plants	4 points	
	Only California Native landscape that requires no or only supplemental irrigation	8 points	
Trees	Increase tree planting in parking areas 50% beyond City Code requirements	TBD	
Water Efficient	Low precipitation spray heads< .75"/hr or drip irrigation	1 point	5 Points
rrigation systems	Weather based irrigation control systems combined with drip irrigation (demonstrate 20 reduced water use)	5 points	5 Points
Recycled Water	Recycled water connection (purple pipe)to irrigation system on site	5 points	5 Points
Storm water Reuse Systems	Innovative on-site stormwater collection, filtration and reuse systems are being developed that provide supplemental irrigation water and provide vector control. These systems can greatly reduce the irrigation needs of a project. Point values for these types of systems will be determined based upon design and engineering data documenting the water savings.	TBD	

Feature	Description	Assigned Point Values	Project Points
Potable Wat	ter		
Showers	Water Efficient Showerheads (2.0 gpm)	3 points	3 Points
Toilets	Water Efficient Toilets/Urinals (1.5gpm)	3 points	3 Points
	Waterless Urinals (note that commercial buildings having both waterless urinals and high efficiency toilets will have a combined point value of 6 points)	4 points	
Faucets	Water Efficient faucets (1.28gpm)	3 points	3 Points
Commercial Dishwashers	Water Efficient dishwashers (20% water savings)	4 points	
Commercial	Water Efficient laundry (15% water savings)	3 points	
Laundry Washers	High Efficiency laundry Equipment that captures and reuses rinse water (30% water savings)	6 points	
Commercial Water Operations Program	Establish an operational program to reduce water loss from pools, water features, etc., by covering pools, adjusting fountain operational hours, and using water treatment to reduce draw down and replacement of water. Point values for these types of plans will be determined based upon design and engineering data documenting the water savings.	TBD	
Reduction M	leasure PS T1: Land Use Based Trips and VMT Reduction		
Mixed Use	Mixes of land uses that complement one another in a way that reduces the need for vehicle trips can greatly reduce GHG emissions. The point value of mixed use projects will be determined based upon traffic studies that demonstrate trip reductions and/or reductions in vehicle miles traveled	TBD	
Local Retail Near Residential	Having residential developments within walking and biking distance of local retail helps to reduce vehicle trips and/or vehicle miles traveled.	TBD	
(Commercial only Projects)	The point value of residential projects in close proximity to local retail will be determined based upon traffic studies that demonstrate trip reductions and/or reductions in vehicle miles traveled		
Reduction M	easure PS T2: Bicycle Master Plan		
Bicycle Infrastructure	Ontario's Bicycle Master Plan is extensive and describes the construction on 11.5 miles of Class I bike paths and 23 miles of Class II and Class III bikeways to build upon the current 8 miles of bikeways.	TBD	
	Provide bicycle paths within project boundaries.	TBD	
	Provide bicycle path linkages between project site and other land uses.	2 points	
	Provide bicycle path linkages between project site and transit.	5 points	

Feature	Description	Assigned Point Values	Project Point
Reduction M	leasure PS T3: Electric Vehicle Infrastructure		
Electric Vehicles	Provide public charging station for use by an electric vehicle. (ten points for each charging station within the facility)	10 points	
Reduction M	easure PS T4: Employee Based Trip &VMT Reduction Policy		
Compressed Work Week	Reduce the number of days per week that employees need to be on site will reduce the number of vehicle trips associated with commercial/industrial development. Compressed work week such that full time employees are on site: 5 days per week 4 days per week on site	TBD	
	3 days per week on site		
Car/Vanpools	Car/vanpool program Car/vanpool program with preferred parking Car/vanpool with guaranteed ride home program Subsidized employee incentive car/vanpool program Combination of all the above	TBD	
Employee Bicycle/ Pedestrian Programs	Complete sidewalk to residential within ½ mile Complete bike path to residential within 3 miles Bike lockers and secure racks Showers and changing facilities Subsidized employee walk/bike program (Note combine all applicable points for total value)	TBD	TBD bike racks provided
Shuttle/Transit Programs	Local transit within ½ mile Light rail transit within ½ mile Shuttle service to light rail transit station Guaranteed ride home program Subsidized Transit passes Note combine all applicable points for total value	TBD	
CRT	Employer based Commute Trip Reduction (CRT). CRTs apply to commercial, offices, or industrial projects that include a reduction of vehicle trip or VMT goal using a variety of employee commutes trip reduction methods. The point value will be determined based upon a TIA that demonstrates the trip/VMT reductions. Suggested point ranges: Incentive based CRT Programs (1-8 points)	TBD	
Other Trip Reductions	Other trip or VMT reduction measures not listed above with TIA and/or other traffic data supporting the trip and/or VMT for the project.	TBD	
	Commercial/Industrial Project:		103 Points+ TI

GREENHOUSE GAS EMISSIONS

20

November 2014

CITY OF ONTARIO LANDSCAPE PLANNING DIVISION

303 East "B" Street, Ontario, CA 91764

CONDITIONS OF APPROVAL			
Sign Off			
Carolyn Bell, Sr. Landscape Planner	6/15/16		
Carolyn Bell, St. Landscape Planner	Date		

	Reviewer's Name: Phone: Carolyn Bell, Sr. Landscape Planner (909) 395-2237				
	D.A.B. File No.: PDEV16-018 Case Planner: Lorena Mejia				
Project Na	me and Location:	·			
2151 Pro	ni Building Expansion oforma Ave				
RGA Arc 15231 Al	Applicant/Representative: RGA Architect, Mike Gill 15231 Alton Parkway suite 100				
Newport	Beach, CA 92660				
Dev	Preliminary Landscape Plan (dated 4/6/16) meets the Standard (velopment and has been approved with the consideration that low be met upon submittal of the landscape construction docu	the following conditions			
A Preliminary Landscape Plan (dated) has not been approved. Corrections noted below are required prior to Preliminary Landscape Plan approval.					
CORRECTIONS REQUIRED					

- 1. Provide a tree inventory for existing trees include genus, species, trunk diameter, canopy width and condition (all construction areas including west PL). Show and note existing trees in good condition to remain and note trees proposed to be removed. Include existing trees within 10' of adjacent property that would be affected by new walls, footing or on-site tree planting. Add tree protection notes on construction and demo plans.
- 2. Coordinate the Landscape plan with the civil plans to show utilities. Design spaces so utilities such as backflows and transformers are screened with 5' of landscape. Show proposed locations on plans.
- 3. Design spaces so light standards, fire hydrants, water and sewer lines do not conflict with required tree locations. Show utilities on landscape plans.
- 4. Revise site plan to show 10% of the site with landscaping not including right of way or paving areas. Increase planter areas where possible or upsize trees beyond min. tree sizes mix per the Landscape Development Standards.
- 5. Add 25% native California Tree such as Quercus agrifolia , Quercus wislizenii, Quercus douglasii, Sambucus mexicana
- 6. Show parkway landscape and street trees spaces 30' apart.
- 7. Dimension all planters to have a minimum 5' wide <u>inside</u> dimension with 6" curbs and 12" wide curbs where parking spaces are adjacent to planters.
- 8. Call out type of proposed irrigation system and include preliminary MAWA calculation.

- 9. Note existing landscape areas must meet calculation for existing landscapes.
- 10. Show landscape hydrozones to separate low water from moderate water landscape.
- 11. Replace turf grass with low water using groundcover at new building.
- 12. Note to replace any street trees missing or dead. Add tree where missing along streets and driveways min. 30' oc
- 13. Agronomical soil testing is required; include report on landscape construction plans.
- 14. Show concrete mowstrips to identify property lines along open areas or to separate ownership or between maintenance areas.
- 15. Note on grading plans: for compaction to be no greater than 85% at landscape areas. All finished grades at 1 ½" below finished surfaces. Slopes to be 3:1 with jute matting or if necessary, 2:1 slopes may be stabilized with erosion control blanket with a 2 year durability.
- 16. Show slopes and erosion control materials on landscape plans.
- 17. Add large accent trees at entry by office such a Quercus agrifolia.
- 18. Consider a narrow tree in the planter adjacent to the building such as Eucalyptus torquata, Melaleuca linariifolia or similar.
- 19. Note groundcovers to have a min. 3' radius clear with mulch only at trees.
- 20. After a project's entitlement approval, the applicant shall pay all applicable fees at a rate established by resolution of the City Council. Typical fees are:

	\$2,326.00
	\$1,301.00
3 inspections	\$) \$278.00
·	\$83.00
	3 inspections



ENGINEERING DEPARTMENT CONDITIONS OF APPROVAL

(Engineering Services Division [Land Development and Environmental], Traffic/Transportation Division, Ontario Municipal Utilities Company and Management Services Department conditions incorporated herein)

☑ DEVELOPMENTPLAN☐ OTHER	☐ PARCE	L MAP TRA	OSES	
PROJECT FILE NO. PDEV16-018				
	RELATED F	ILE NO(S).		
⊠ OF	RIGINAL 🗌 F	REVISED:/_/_		
CITY PROJECT ENGINEER & PHONE NO: Antonio Alejos, Engineering Assistant, (909) 395-2384 CITY PROJECT PLANNER & PHONE NO: Lorena Mejia, Associate Planner, (909) 395-2276				
DAB MEETING DATE:		June 27, 2016		
PROJECT NAME / DESCRIPTION:		A Development Plan to addition to an existing be 65,000 square feet.		
LOCATION:		2151 S Proforma Avenue		
APPLICANT:		Panattoni Development Company, Inc.		
REVIEWED BY:		Naiim Khoury Associate Engineer	6.27.16 Date	
APPROVED BY:		Khoi Do, P.E. Assistant City Engineer	<u>طارحالہ</u> Date Page 1 of 1:	



THIS PROJECT SHALL COMPLY WITH THE REQUIREMENTS SET FORTH IN THE GENERAL STANDARD CONDITIONS OF APPROVAL ADOPTED BY THE CITY COUNCIL (RESOLUTION NO. 2010-021) AND THE PROJECT SPECIFIC CONDITIONS OF APPROVAL SPECIFIED IN HEREIN. ONLY APPLICABLE CONDITIONS OF APPROVAL ARE CHECKED. THE APPLICANT SHALL BE RESPONSIBLE FOR THE COMPLETION OF ALL APPLICABLE CONDITIONS OF APPROVAL PRIOR TO FINAL MAP OR PARCEL MAP APPROVAL, ISSUANCE OF PERMITS AND/OR OCCUPANCY CLEARANCE, AS SPECIFIED IN THIS REPORT.

1.	PRIO	R TO FINAL MAP OR PARCEL MAP APPROVAL, APPLICANT SHALL:	Check Whe Complete	n
	1.01	Dedicate to the City of Ontario, the right-of-way, described below:feet on		
		Property line corner 'cut-back' required at the intersection ofand	2 11	
	1.02	Dedicate to the City of Ontario, the following easement(s):		
	1.03	Restrict vehicular access to the site as follows:		
	1.04	Vacate the following street(s) and/or easement(s):		
	1.05	Submit a copy of a recorded private reciprocal use agreement or easement. The agreement shall ensure, at a minimum, common ingress and egress and joint mainter common access areas and drive aisles.	reement or nance of all	
	1.06	Provide (original document) Covenants, Conditions and Restrictions (CC&Rs) as application project and as approved by the City Attorney and the Engineering and Planning Department recordation with the County of San Bernardino. The CC&Rs shall provide for, but not be common ingress and egress, joint maintenance responsibility for all common access improvement facilities, parking areas, utilities, median and landscaping improvements approaches, in addition to maintenance requirements established in the Water Quality Melan (WQMP), as applicable to the project. The CC&Rs shall also address the maintenance responsibility for public improvements/utilities (sewer, water, storm drain, recycled water, within open space/easements. In the event of any maintenance or repair of these facilities shall only restore disturbed areas to current City Standards.	ts, ready for e limited to, provements, and drive lanagement e and repair etc.) located	
	1.07	File an application for Reapportionment of Assessment, together with payment of a reap processing fee, for each existing assessment district listed below. Contact the Manageme Department at (909) 395-2124 regarding this requirement.	portionment ent Services	
		(1)		
		(2)		
	1.08	File a Consent and Waiver to Annexation agreement, together with an annexation process annex the subject property to a Street Lighting Maintenance Assessment District (Stagreement and fee shall be submitted a minimum of three (3) months prior to, and the annex be completed, prior to final subdivision map approval or issuance of building permits, which first. An annual special assessment shall be levied in the SLMD and will be collected along property taxes. The special assessment will provide funding for costs associated with operation and maintenance of the street lighting facilities and appurtenances that serve the Contact Management Services at (909) 395-2124 regarding this requirement.	LMD). The exation shall ever occurs with annual the annual	



	1.09	File an application, together with an initial deposit (if required), to establish a Community Facilities District (CFD) pursuant to the Mello-Roos Community Facilities District Act of 1982. The application and fee shall be submitted a minimum of three (3) months prior to final subdivision map approval, and the CFD shall be established prior to final subdivision map approval or issuance of building permits, whichever occurs first. The CFD shall be established upon the subject property to provide funding for various City services. An annual special tax shall be levied upon each parcel or lot in an amount to be determined. The special tax will be collected along with annual property taxes. The City shall be the sole lead agency in the formation of any CFD. Contact Management Services at (909) 395-2353 to initiate the CFD application process.	
	1.10	New Model Colony (NMC) Developments:	
		☐ 1) Provide evidence of final cancellation of Williamson Act contracts associated with this tract, prior to approval of any final subdivision map. Cancellation of contracts shall have been approved by the City Council.	
		 2) Provide evidence of sufficient storm water capacity availability equivalents (Certificate of Storm Water Treatment Equivalents). 	
		☐ 3) Provide evidence of sufficient water availability equivalents (Certificate of Net MDD Availability).	
	1.11	Other conditions:	
2360			
2.	PRIOF	R TO ISSUANCE OF ANY PERMITS, APPLICANT SHALL:	
	A. GEN	APPAR TO THE PARTY OF THE PARTY	
		ts includes Grading, Building, Demolition and Encroachment)	
	(Permi	ts includes Grading, Building, Demolition and Encroachment) Record Parcel Map/Tract Map No. pursuant to the Subdivision Map Act and in accordance	
	(Permi 2.01	Record Parcel Map/Tract Map No pursuant to the Subdivision Map Act and in accordance with the City of Ontario Municipal Code.	
	(Permi 2.01 2.02	Record Parcel Map/Tract Map No pursuant to the Subdivision Map Act and in accordance with the City of Ontario Municipal Code. Submit a duplicate photo mylar of the recorded map to the City Engineer's office. Note that the subject parcel is a recognized parcel in the City of Ontario	
	(Permi 2.01 2.02 2.03	Record Parcel Map/Tract Map No pursuant to the Subdivision Map Act and in accordance with the City of Ontario Municipal Code. Submit a duplicate photo mylar of the recorded map to the City Engineer's office. Note that the subject parcel is a recognized parcel in the City of Ontario per Parcel Map 14918. Note that the subject parcel is an 'unrecognized' parcel in the City of Ontario and shall require a Certificate of Compliance to be processed unless a deed is provided confirming the existence of the	
	(Permi 2.01 2.02 2.03 2.04	Record Parcel Map/Tract Map No pursuant to the Subdivision Map Act and in accordance with the City of Ontario Municipal Code. Submit a duplicate photo mylar of the recorded map to the City Engineer's office. Note that the subject parcel is a recognized parcel in the City of Ontario per Parcel Map 14918. Note that the subject parcel is an 'unrecognized' parcel in the City of Ontario and shall require a Certificate of Compliance to be processed unless a deed is provided confirming the existence of the parcel prior to the date of Apply for a: Certificate of Compliance with a Record of Survey; Lot Line Adjustment to move the	



	2.08	Other Agency Permit/Approval: Submit a copy of the approved permit and/or other form of approval of the project from the following agency or agencies:	
		State of California Department of Transportation (Caltrans) San Bernardino County Road Department (SBCRD) San Bernardino County Flood Control District (SBCFCD) Federal Emergency Management Agency (FEMA) Cucamonga Valley Water District (CVWD) for sewer/water service United States Army Corps of Engineers (USACE) California Department of Fish & Game Inland Empire Utilities Agency (IEUA) Other:	
\boxtimes	2.09	Dedicate to the City of Ontario the right-of-way described below:	
		Property line corner 'cut-back' required at the intersection of Proforma Avenue and Cedar Street	
	2.10	Dedicate to the City of Ontario the following easement(s):	
	2.11	New Model Colony (NMC) Developments:	
		☐ 1) Submit a copy of the permit from the San Bernardino County Health Department to the Engineering Department and the Ontario Municipal Utilities Company (OMUC) for the destruction/abandonment of the on-site water well. The well shall be destroyed/abandoned in accordance with the San Bernardino County Health Department guidelines.	
		☐ 2) Make a formal request to the City of Ontario Engineering Department for the proposed temporary use of an existing agricultural water well for purposes other than agriculture, such as grading, dust control, etc. Upon approval, the Applicant shall enter into an agreement with the City of Ontario and pay any applicable fees as set forth by said agreement.	
		☐ 3) Design proposed retaining walls to retain up to a maximum of three (3) feet of earth. In no case shall a wall exceed an overall height of nine (9) feet (i.e. maximum 6-foot high wall on top of a maximum 3-foot high retaining wall.	
\boxtimes	2.12	Submit a security deposit to the Engineering Department to guarantee construction of the public improvements required herein. Security deposit shall be in accordance with the City of Ontario Municipal Code. Security deposit will be eligible for release, in accordance with City procedure, upon completion and acceptance of said public improvements.	
	2.13	Other conditions:	П



B. PUBLIC IMPROVEMENTS (See attached Exhibit 'A' for plan check submittal requirements.)

Improvement	Proforma Avenue	Cedar Street	Street 3	Street
Curb and Gutter (per City Standard #1201)	New Curb & Gutter at Driveway Closure Replace damaged	New; ft. from C/L Replace damaged Remove and replace	New; ft. from C/L Replace damaged Remove and replace	New; from C/ Replace damage Remove and rep
AC Pavement	Replacement Widen additional feet along frontage, including pavm't transitions	Replacement Widen additional feet along frontage, including pavm't transitions	Replacement Widen additional feet along frontage, including pavm't transitions	Replace Widen additional fe along fronta including pa transitions
PCC Pavement (Truck Route Only)	New Modify existing	New Modify existing	New Modify existing	New Modify existing
Drive Approach	New Close Existing Driveway with New Curb, Gutter & Parkway Landscaping	New Remove and replace	New Remove and replace	New Remove and rep
Sidewalk	New Remove and replace	New Remove and replace	New Remove and replace	New Remove
ADA Access Path	New (at driveway approaches) Remove and replace	New Remove and replace	New Remove and replace	New Remove
Parkway	Trees Parkway Landscaping	Trees Landscaping (w/irrigation)	Trees Landscaping (w/irrigation)	Trees Landsca (w/irrigation)
Raised Landscaped Median	New Remove and replace	New Remove and replace	New Remove and replace	New Remove and repl
Fire Hydrant	New Relocation	New Relocation	New Relocation	New Relocati

2.15

2.16



lain lew ce(s) lew lodify xisting ew lodify pgrade to	Main New rvice(s) Main Service New Modify existing New Modify	Main Service Main Service New Modify existing New Modify	Main Service Main Service New Modify existing New
lew ce(s) lew lodify xisting ew lodify pgrade to	Service New Modify existing New	Service New Modify existing New	Service New Modify existing
ew lodify xisting ew lodify pgrade to	Modify existing	Modify existing	Modify existing
pgrade to			New
		existing	Modify existing
Fixtures LE elocation	Upgrade to D Fixtures Relocation	New Relocation	New Relocation
odify	New Modify existing	New Modify existing	New Modify existing
	Main Lateral	Main Lateral	Main Lateral
	Underground Relocate	Underground Relocate	Underground Relocate
vay no			
conduit Opt	ic conduit	☐ New Fiber Optic conduit system ☐ Relocate	
	conduit m sys elocate nts listed in item n	lodify xisting	Modify existing



	2.17	Make arrangements with the Cucamonga Valley Water District (CVWD) to provide water service sewer service to the site. This property is within the area served by the CVWD and Applicant shall provide documentation to the City verifying that all required CVWD fees have been paid.	
	2.18	Other conditions:	
	C. SEV	VER THE REPORT OF THE PROPERTY	
\boxtimes	2.19	An 8 inch sewer main is available for connection by this project in Proforma Avenue. (Ref: Sewer Drawing Number S11190)	
	2.20	Design and construct a sewer main extension. A sewer main is not available for direct connection. The closest main is approximately feet away.	
	2.21	Submit documentation that shows expected peak loading values for modeling the impact of the subject project to the existing sewer system. The project site is within a deficient public sewer system area. Applicant shall be responsible for all costs associated with the preparation of the model. Based on the results of the analysis, Applicant may be required to mitigate the project impact to the deficient public sewer system, including, but not limited to, upgrading of existing sewer main(s), construction of new sewer main(s) or diversion of sewer discharge to another sewer.	
	2.22	Other conditions: a) The applicant/developer shall add monitoring manhole(s) per City standard and confirm that process wastewater does not confluence with bathroom wastewater upstream of the monitoring manhole.	
		b) The applicant/developer shall apply for a Wastewater Discharge Permit for their Establishment, and shall comply will all the requirements of their Wastewater Discharge Permit. Requirements of Wastewater Discharge Permit may include, but not to limited to the following: installation of wastewater pretreatment equipment, such as clarifiers. For wastewater permit application, please contact: Virginia Lopez Environmental Technician w/ Utilities Department at (909) 395-2671.	
		c) The applicant/developer shall construct a new trash enclosure for two (2) trash bins (4 CY each bin) per the Solid Waste Manual.	
	D. WAT		
\boxtimes	2.23	A 12 inch domestic water main is available for connection by this project in Proforma Avenue. (Ref: Water Drawing Number W10177)	
	2.24	Design and construct a water main extension. A water main is not available for direct connection. The closest main is approximately feet away.	
	2.25	Submit documentation that shows expected peak demand water flows for modeling the impact of the subject project to the existing water system. The project site is within a deficient public water system area. Applicant shall be responsible for all costs associated with the preparation of the model. Based on the results of the analysis, Applicant may be required to mitigate the project impacts to the deficient public water system, including, but not limited to upgrading of the existing water main(s) and/or construction of a new main(s).	
\boxtimes	2.26	Design and construct appropriate cross-connection protection for new potable water and fire service connections. Appropriate protection shall be based upon the degree of hazard per Title 17 of the California Code of Regulations. The minimum requirement is the installation of a backflow prevention device per current City standards. All existing potable water and fire services that do not meet the current minimum level of protection shall be upgraded (retrofitted) with the appropriate backflow protection assembly per current City standards.	



	2.27	Request a water flow test to be conducted, to determine if a water main upgrade is necessary to achieve required fire flow for the project. The application is available on the City website (www.ontarioca.gov) or Applicant can contact the City of Ontario Fire Department at (909) 395-2029 to coordinate scheduling of this test. Applicant shall design and construct a water main upgrade if the water flow test concludes that an upgrade is warranted.	
	2.28	Other conditions:	
	E. REC	CYCLED WATER	
	0.00	A River and the second	
\boxtimes	2.29	An 8 inch recycled water main is available for connection by this project in Proforma Avenue. (Ref: Recycled Water Number P10298)	
\boxtimes	2.30	Design and construct an on-site recycled water system for this project. A recycled water main does exist in the vicinity of this project.	
	2.31	Design and construct an on-site recycled water ready system for this project. A recycled water main does not currently exist in the vicinity of this project, but is planned for the near future. Applicant shall be responsible for construction of a connection to the recycled water main for approved uses, when the main becomes available. The cost for connection to the main shall be borne solely by Applicant.	
\boxtimes	2.32	Submit two (2) hard copies and one (1) electronic copy, in PDF format, of the Engineering Report (ER), for the use of recycled water, to the OMUC for review and subsequent submittal to the California Department of Public Health (CDPH) for final approval.	
		Note: The OMUC and the CDPH review and approval process will be approximately three (3) months. Contact the Ontario Municipal Utilities Company at (909) 395-2647 regarding this requirement.	
	2.33	Other conditions:	
	F. TRA	FFIC / TRANSPORTATION	
	2.34	Submit a focused traffic impact study, prepared and signed by a Traffic/Civil Engineer registered in the State of California. The study shall address, but not be limited to, the following issues as required by the City Engineer: 1. On-site and off-site circulation 2. Traffic level of service (LOS) at 'build-out' and future years 3. Impact at specific intersections as selected by the City Engineer	
\boxtimes	2.35	Other conditions: a) The applicant/developer shall install fiber optics on Proforma Avenue and Cedar Street per the Fiber Optic Master Plan and the attached Fiber Optic Exhibit.	
		b) The applicant/developer shall replace all existing public street light fixtures with the current City approved LED equivalent fixtures along the project frontage facing Proforma Avenue and Cedar Street. Street Lights shall be installed in accordance with Traffic and Transportation Design Guidelines Section 1.4 Street Light Plans.	
		c) All gates shall remain open during business hours.	
	G. DRA	INAGE / HYDROLOGY	
\boxtimes	2.36	Submit a hydrology study and drainage analysis, prepared and signed by a Civil Engineer registered in the State of California. The study shall be prepared in accordance with the San Bernardino County Hydrology Manual and City of Ontario standards and guidelines. Additional drainage facilities, including, but not limited to, improvements beyond the project frontage, may be required to be designed and constructed, by Applicant, as a result of the findings of this study.	



	2.37	Design and construct a storm water detention facility on the project site. An adequate drainage facility to accept additional runoff from the site does not currently exist downstream of the project. Post-development flows from the site shall not exceed 80% of pre-development flows, in accordance with the approved hydrology study and improvement plans.	
	2.38	Submit a copy of a recorded private drainage easement or drainage acceptance agreement to the Engineering Department for the acceptance of any increase to volume and/or concentration of historical drainage flows onto adjacent property, prior to approval of the grading plan for the project.	
	2.39	Comply with the City of Ontario Flood Damage Prevention Ordinance (Ordinance No. 2409). The project site or a portion of the project site is within the Special Flood Hazard Area (SFHA) as indicated on the Flood Insurance Rate Map (FIRM) and is subject to flooding during a 100 year frequency storm. The site plan shall be subject to the provisions of the National Flood Insurance Program.	
\boxtimes	2.40	Pay Storm Drain Impact Fees.	
	2.41	Other conditions:	
	H. ST	ORM WATER QUALITY / NATIONAL POLLUTANT DISCHARGE AND ELIMINATION SYSTEM	
	(NPDE		
	2.42	401 Water Quality Certification/404 Permit – Submit a copy of any applicable 401 Certification or 404 Permit for the subject project to the City project engineer. Development that will affect any body of surface water (i.e. lake, creek, open drainage channel, etc.) may require a 401 Water Quality Certification from the California Regional Water Quality Control Board, Santa Ana Region (RWQCB) and a 404 Permit from the United States Army Corps of Engineers (USACE). The groups of water bodies classified in these requirements are perennial (flow year round) and ephemeral (flow during rain conditions, only) and include, but are not limited to, direct connections into San Bernardino County Flood Control District (SBCFCD) channels. If a 401 Certification and/or a 404 Permit are not required, a letter confirming this from Applicant's engineer shall be submitted. Contact information: USACE (Los Angeles District) (213) 452-3414; RWQCB (951) 782-4130.	
	2.43	Submit a Water Quality Management Plan (WQMP). This plan shall be approved by the Engineering Department prior to approval of any grading plan. The WQMP shall be submitted, utilizing the current San Bernardino County Stormwater Program template, available at: http://www.sbcounty.gov/dpw/land/npdes.asp .	
	2.44	Other conditions:	
	J. SPE	ECIAL DISTRICTS	
	2.45	File an application, together with an initial payment deposit (if required), to establish a Community Facilities District (CFD) pursuant to the Mello-Roos Community facilities District Act of 1982. The application and fee shall be submitted a minimum three (3) months prior to final subdivision map approval, and the CFD shall be established prior to final subdivision map approval or issuance of building permits, whichever occurs first. The CFD shall be established upon the subject property to provide funding for various City services. An annual special tax shall be levied upon each parcel or lot in an amount to be determined. The special tax will be collected along with annual property taxes. The City shall be the sole lead agency in the formation of any CFD. Contact the Management Services Department at (909) 395-2353 to initiate the CFD application process.	



	2.46	File a Consent and Waiver to Annexation agreement, together with an annexation processing fee, to annex the subject property to a Street Lighting Maintenance Assessment District (SLMD). The agreement and fee shall be submitted three (3) months prior to, and the annexation shall be completed prior to, final subdivision map approval or issuance of building permits, whichever occurs first. An annual special assessment shall be levied in the SLMD and will be collected along with annual property taxes. The special assessment will provide funding for costs associated with the annual operation and maintenance of the street lighting facilities and appurtenances that serve the property. Contact the Management Services Department at (909) 395-2124, regarding this requirement.	
	2.47	Other conditions:	
3.	PRIO	R TO ISSUANCE OF A CERTIFICATE OF OCCUPANCY, APPLICANT SHALL:	
	3.01	Set new monuments in place of any monuments that have been damaged or destroyed as a result of construction of the subject project. Monuments shall be set in accordance with City of Ontario standards and to the satisfaction of the City Engineer.	
\boxtimes	3.02	Complete all requirements for recycled water usage.	
		☑ 1) Procure from the OMUC a copy of the letter of confirmation from the California Department of Public Health (CDPH) that the Engineering Report (ER) has been reviewed and the subject site is approved for the use of recycled water.	
		□ 2) Obtain clearance from the OMUC confirming completion of recycled water improvements and passing of shutdown tests and cross connection inspection, upon availability/usage of recycled water.	
\boxtimes	3.03	Confirm payment of all Development Impact Fees (DIF) to Building Department.	
\boxtimes	3.04	Submit electronic copies of all approved studies/reports (i.e. hydrology, traffic, WQMP, etc.).	
\boxtimes	3.05	Submit electronic copies on .pdf format of all approved/accepted improvement plans.	



EXHIBIT 'A'

ENGINEERING DEPARTMENT First Plan Check Submittal Checklist

Project Number: PDEV16-018

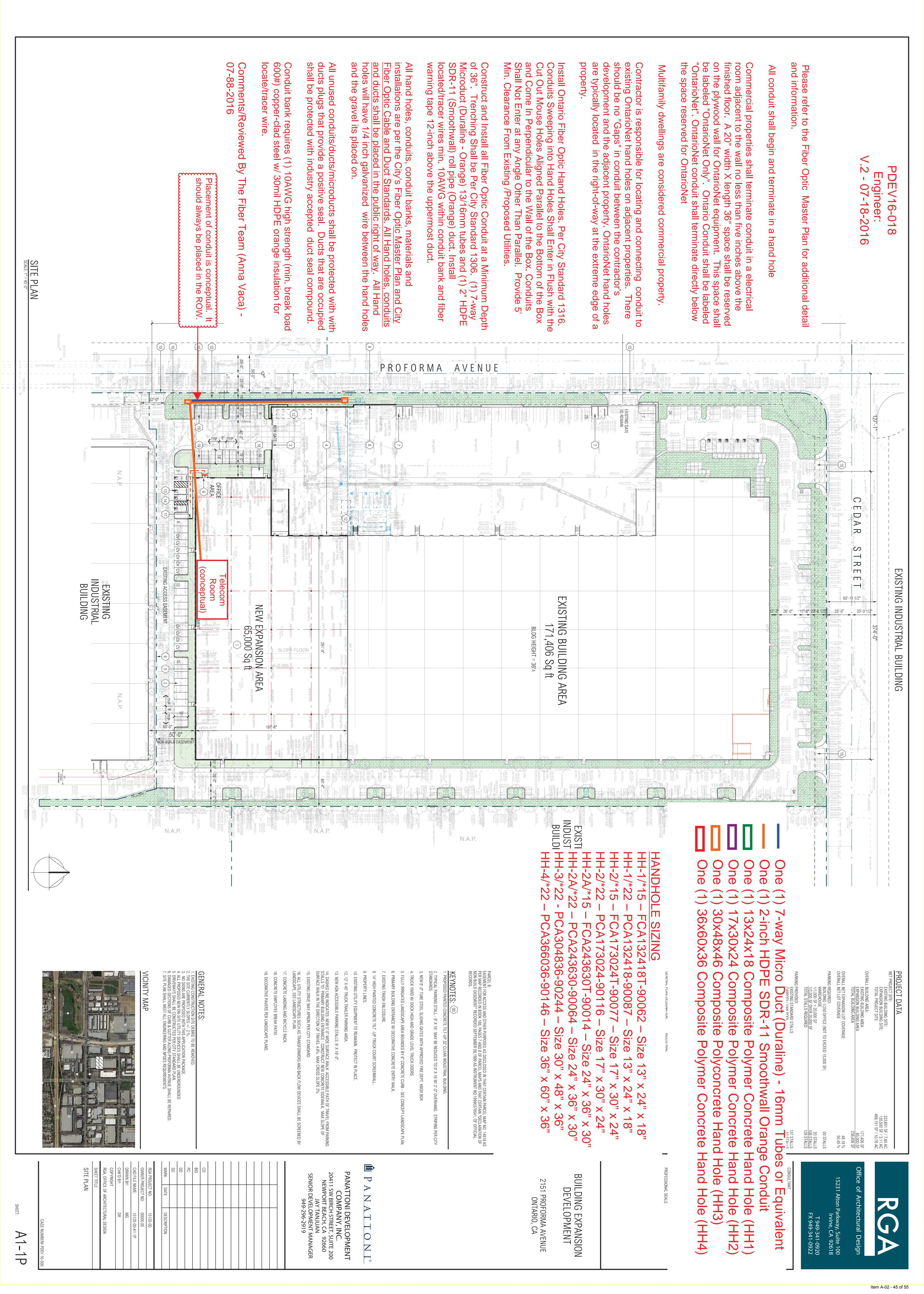
1.	□ A copy of this check list
2.	□ Payment of fee for Plan Checking
3.	☑ One (1) copy of Engineering Cost Estimate (on City form) with engineer's wet signature and stamp.
4.	☑ One (1) copy of project Conditions of Approval
5.	☑ Two (2) sets of Potable and Recycled Water demand calculations (include water demand calculations showing low, average and peak water demand in GPM for the proposed development and proposed water meter size).
6.	☐ Three (3) sets of Public Street improvement plan with street cross-sections
7.	☐ Three (3) sets of Private Street improvement plan with street cross-sections
8.	Four (4) sets of Public Water improvement plan (include water demand calculations showing low, average and peak water demand in GPM for the proposed development and proposed water meter size)
9.	Four (4) sets of Recycled Water improvement plan (include recycled water demand calculations showing low, average and peak water demand in GPM for the proposed development and proposed water meter size and an exhibit showing the limits of areas being irrigated by each recycled water meter)
10.	☐ Four (4) sets of Public Sewer improvement plan
11.	☐ Five (5) sets of Public Storm Drain improvement plan
12.	☑ Three (3) sets of Public Street Light improvement plan
13.	☐ Three (3) sets of Signing and Striping improvement plan
14.	☐ Three (3) sets of Traffic Signal improvement plan and One (1) copy of Traffic Signal Specifications with modified Special Provisions. Specifications available at http://www.ci.ca.us/index.aspx?page=278 .
15.	☑ Two (2) copies of Water Quality Management Plan (WQMP)
16.	□ One (1) copy of Hydrology/Drainage study
17.	
18.	☐ Payment for Final Map/Parcel Map processing fee
19.	☐ Three (3) copies of Final Map/Parcel Map
20.	☐ One (1) copy of approved Tentative Map
21.	□ One (1) copy of Preliminary Title Report (current within 30 days)
22	◯ One (1) conv of Traverse Closure Calculations

Date: June 27, 2016



- 23.
 One (1) set of supporting documents and maps (legible copies): referenced improvement plans (full size), referenced record final maps/parcel maps (full size, 18"x26"), Assessor's Parcel map (full size, 11"x17"), recorded documents such as deeds, lot line adjustments, easements, etc.
- 24.

 Two (2) copies of Engineering Report and an electronic file (PDF format on a compact disc) for recycled water use
- 25. Other:
 - a) Two (2) copies of Right-of-Way Dedication document for Property Line Corner 'Cut-Back'
 b) Three (3) sets of Fiber Optic improvement plan





CITY OF ONTARIO

MEMORANDUM

TO:	Otto Kroutil, Development Director Scott Murphy, Planning Director Cathy Wahlstrom, Principal Planner (Copy of memo only) Charity Hernandez, Economic Development Kevin Shear, Building Official Raymond Lee, Assistant City Engineer Carolyn Bell, Landscape Planning Division Sheldon Yu, Municipal Utility Company Doug Sorel, Police Department Art Andres, Deputy Fire Chief/Fire Marshal Tom Danna, T. E., Traffic/Transportation Manager Lorena Mejia, Associate Planner, Airport Planning (Copy of memo only) Steve Wilson, Engineering/NPDES Bob Gluck, Code Enforcement Director				
FROM:	Lorena Mejia,				
DATE:	April 28, 2016				
SUBJECT:	FILE #: PDEV16-018 Fin	nance Acct#:			
	ng project has been submitted for review. Please seport to the Planning Department by Thursday, Ma				
Note:	Only DAB action is required				
U	Both DAB and Planning Commission actions are	required			
	Only Planning Commission action is required				
	DAB, Planning Commission and City Council ac	tions are required			
	Only Zoning Administrator action is required				
construct an acres of land Proforma Av	PROJECT DESCRIPTION: A request for Development Plan and Planning Director Review approval to construct an addition to an existing industrial building totaling 65,000 square feet on approximately 10.77 acres of land located at the southeast corner of Cedar Street and Proforma Avenue at 2151 South Proforma Avenue, within the Business Park land use district of the California Commerce Center South Specific Plan.				
Code standa conjunction acres of land	Related: A request for a Planning Director Review approval to deviate from the minimum Development Code standard for landscape coverage, to a reduction of 10% of the 15% required for corner lots, in conjunction with the construction of an addition to an existing industrial building on approximately 10.77 acres of land located at southeast corner of Cedar Street and Proforma Avenue at 2151 South Proforma Avenue, within the Business Park land use district of the California Commerce Center South Specific Plan.				
The pla	an does adequately address the departmental cond	cerns at this time.			
	No comments				
V	Report attached (1 copy and email 1 copy)				
	Standard Conditions of Approval apply				
The pla	an does not adequately address the departmental	concerns.			
	The conditions contained in the attached report must be met prior to scheduling for Development Advisory Board.				

TO

Otto Kroutil, Development Director

Scott Murphy, Planning Director

Cathy Wahlstrom, Principal Planner (Copy of memo only)

Charity Hernandez, Economic Development

Kevin Shear, Building Official

Raymond Lee, Assistant City Engineer Carolyn Bell, Landscape Planning Division Sheldon Yu, Municipal Utility Company

Doug Sorel, Police Department

Art Andres, Deputy Fire Chief/Fire Marshal Tom Danna, T. E., Traffic/Transportation Manager

Lorena Mejia, Associate Planner, Airport Planning (Copy of memo only)

Steve Wilson, Engineering/NPDES Bob Gluck, Code Enforcement Director

FROM

Lorena Mejia,

DATE

April 28, 2016

SUBJECT:

FILE #: PDEV16-018

Finance Acct#:

Engineering (hand)

Signature

ng. Assistant

5/25/16

Date

AIRPORT LAND USE COMPATIBILITY PLANNING CONSISTENCY DETERMINATION REPORT



Project File No.:	PDEV16-018			Reviewed By:		
Address:	2151 S Proforma Ave			Lorena Mejia		
APN:	211-242-62			Contact Info:		
Existing Land Use:	Industrial building with southern half of the parcel undeveloped			909-395-2276		
Drangadland	65 000 SE Addition	n		Project Planner:		
Use:	roposed Land 65,000 SF Addition se:			Lorena Mejia		
Site Acreage:	10.77 Proposed Structure Height: 38 ft			Date: 6/9/16		
ONT-IAC Projec	t Review: N/A	<u> </u>		CD No.: 2016-031		
Airport Influence	Area: ON	T		PALU No.: n/a		
The project is impacted by the following ONT ALUCP Compatibility Zones:						
Safe		Noise Impact	Airspace Protection	Overflight Notification		
Zone 1	(75+ dB CNEL	High Terrain Zone	Avigation Easement		
Zone 1A		70 - 75 dB CNEL		Dedication		
	(70 - 73 GB CIVEL	FAA Notification Surfaces	Recorded Overflight Notification		
Zone 2	(65 - 70 dB CNEL	Airspace Obstruction Surfaces	Real Estate Transaction		
Zone 3		60 - 65 dB CNEL	Airspace Avigation	Disclosure		
Zone 4			Easement Area			
Zone 5			Allowable Height: 200 +			
The project is impacted by the following Chino ALUCP Safety Zones:						
Zone 1	Zone	z Zone 3	Zone 4 Zone	Zone 6		
Allowable Heig	ıht:					
CONSISTENCY DETERMINATION						
This proposed Pr	oject is: Exem	npt from the ALUCP • Cons	sistent Consistent with Cor	nditions Inconsistent		
			Area of Ontario International A teria of the Airport Land Use C			
Airport Planner Signature:						



CITY OF ONTARIO MEMORANDUM

TO:	Lorena Mejia, Associate Planner		
	Planning Department		

FROM: Adam A. Panos, Fire Protection Analyst

Fire Department

DATE: May 16, 2016

SUBJECT: PDEV16-018 / A request for Development Plan and Planning Director

Review approval to construct an addition to an existing industrial building totaling 65,000 square feet on approximately 10.77 acres of land located at the southeast corner of Cedar Street and Proforma Avenue at 2151 South Proforma Avenue, within the Business Park land use district of the

California Commerce Center South Specific Plan.

The plan <u>does</u> adequately address Fire Department requirements at this time.
☐ No comments.
The plan <u>does NOT</u> adequately address Fire Department requirements.
☐ The comments contained in the attached report must be met prior to scheduling for Development Advisory Board.

SITE AND BUILDING FEATURES:

A. 2013 CBC Type of Construction: III B Concrete tilt-up

B. Type of Roof Materials: Wood non-rated

C. Ground Floor Area(s): 65,000 sq. ft.

D. Number of Stories: 1 story

E. Total Square Footage: 65,000 sq ft.

F. 2013 CBC Occupancy Classification(s): B. F-1, S-1

CONDITIONS OF APPROVAL:

1.0 GENERAL

- ☑ 1.1 The following are the Ontario Fire Department ("Fire Department") requirements for this development project, based on the current edition of the California Fire Code (CFC), and the current versions of the Fire Prevention Standards ("Standards.") It is recommended that the applicant or developer transmit a copy of these requirements to the on-site contractor(s) and that all questions or concerns be directed to the Bureau of Fire Prevention, at (909) 395-2029. For copies of Ontario Fire Department Standards please access the City of Ontario web site at www.ontarioca.gov, click on "Fire Department" and then on "Standards and Forms."

2.0 FIRE DEPARTMENT ACCESS

- ∑ 2.1 Fire Department vehicle access roadways shall be provided to within 150 ft. of all portions of the exterior walls of the first story of any building, unless specifically approved. Roadways shall be paved with an all-weather surface and shall be a minimum of twenty (20) ft. wide. See Standard #B-004.
- ≥ 2.3 Fire Department access roadways that exceed one hundred and fifty feet (150') in length shall have an approved turn-around per <u>Standard #B-002</u>.
- ≥ 2.5 "No Parking-Fire Lane" signs and /or red painted curbs with lettering are required to be installed in interior access roadways, in locations where vehicle parking would obstruct the minimum clear width requirement. Installation shall be per Standard #B-001.

3.0 WATER SUPPLY

- ⊠ 3.3 Buildings that exceed 100,000 square feet in floor area shall provide an onsite looped fire protection water line around the building(s.) The loops shall be required to have two or more points of connection from a public circulating water main.

4.0 FIRE PROTECTION SYSTEMS

- ☑ 4.2 Underground fire mains which cross property lines shall be provided with CC & R, easements, or reciprocating agreements, and shall be recorded on the titles of affected properties, and copies of same shall be provided at the time of fire department plan check. The shared use of private fire mains or fire pumps is allowable only between immediately adjacent properties and shall not cross any public street.

- ☐ 4.5 A fire alarm system is required. The system design shall be in accordance with National Fire Protection Association (NFPA) Standard 72. An application along with detailed plans shall be submitted, and a construction permit shall be issued by the Fire Department, prior to any work being done.
- ☐ 4.7 A fixed fire extinguishing system is required for the protection of hood, duct, plenum and cooking surfaces. This system must comply with National Fire Protection Association (NFPA)

	Standards 17A and 96. An application with detailed plans shall be submitted, and a construction permit shall be issued by the Fire Department, prior to any work being done.
□ 4.8	Hose valves with two and one half inch (2 ½") connections will be required on the roof, in locations acceptable to the Fire Department. These hose valves shall be take their water supply from the automatic fire sprinkler systems, and shall be included in the design submitted for these systems. Identification shall be provided for all hose valves per Standard #D-004.
□ 4.9	Due to inaccessible rail spur areas, two and one half inch 2-1/2" fire hose connections shall be provided in these areas. These hose valves shall be take their water supply from the automatic fire sprinkler systems, and shall be included in the design submitted for these systems. Identification shall be provided for all hose valves per <u>Standard #D-004</u> .
5.0	BUILDING CONSTRUCTION FEATURES
⊠ 5.1	The developer/general contractor is to be responsible for reasonable periodic cleanup of the development during construction to avoid hazardous accumulations of combustible trash and debris both on and off the site.
⊠ 5.2	Approved numbers or addresses shall be placed on all new and existing buildings in such a position as to be plainly visible and legible from the street or road fronting the property. Multitenant or building projects shall have addresses and/or suite numbers provided on the rear of the building. Address numbers shall contrast with their background. See Section 9-1.3280 of the Ontario Municipal Code and Standards #H-003 and #H-002.
□ 5.3	Single station smoke alarms and carbon monoxide alarms are required to be installed per the California Building Code and the California Fire Code.
□ 5.4	Multiple unit building complexes shall have building directories provided at the main entrances. The directories shall be designed to the requirements of the Fire Department, see Section 9-1.3280 of the Ontario Municipal Code and <u>Standard #H-003</u> .
□ 5.5	All residential chimneys shall be equipped with an approved spark arrester meeting the requirements of the California Building Code.
⊠ 5.6	Knox $\textcircled{8}$ brand key-box(es) shall be installed in location(s) acceptable to the Fire Department. All Knox boxes shall be monitored for tamper by the building fire alarm system. See <u>Standard #H-001</u> for specific requirements.
⊠ 5.7	Placards shall be installed in acceptable locations on buildings that store, use or handle hazardous materials in excess of the quantities specified in the CFC. Placards shall meet the requirements of National Fire Protection Association (NFPA) Standard 704.
□ 5.8	The building shall be provided with a Public Safety 800 MHZ radio amplification system per the Ontario Municipal Code Section 4-11.09 (n) and the CFC. The design and installation shall be approved by the Fire Department.

6.0 OTHER SPECIAL USES

- ☐ 6.3 Underground fuel tanks, their associated piping and dispensers shall be reviewed, approved, and permitted by Ontario Building Department, Ontario Fire Department, and San Bernardino County Fire Department Hazardous Materials Division. In fueling facilities, an exterior emergency pump shut-off switch shall be provided.

<END.>



CITY OF ONTARIO MEMORANDUM

TO: LORENA MEJIA, PLANNING DEPARTMENT

FROM: DOUGLAS SOREL, POLICE DEPARTMENT

DATE: MAY 10, 2016

SUBJECT: PDEV16-018 – A DEVELOPMENT PLAN TO CONSTRUCT A EXPAND

AN EXISTING INDUSTRIAL BUILDING AT 2151 S. PROFORMA

AVENUE

The "Standard Conditions of Approval" contained in Resolution No. 2010-021 apply. The applicant shall read and be thoroughly familiar with these conditions, including, but not limited to, the requirements below.

 Required lighting for walkways, driveways, doorways and other areas used by the public shall be provided and shall operate on photosensor. Revised photometrics for the project area shall be provided and include the types of fixtures proposed and demonstrate that such fixtures meet the vandal-resistant requirement. Planned landscaping shall not obstruct lighting.

The Applicant is invited to call Douglas Sorel at (909) 395-2873 regarding any questions or concerns.

CITY OF ONTARIO MEMORANDUM

TO: PLANNING DEPARTMENT, Denny Chen

FROM: BUILDING DEPARTMENT, Kevin Shear

DATE: May 2, 2016

SUBJECT: PDEV16-018

 \boxtimes 1. The plan **does** adequately address the departmental concerns at this time. No comments.

KS:Im



CITY OF ONTARIO MEMORANDUM

TO:

Chairman and Members of the Planning Commission

FROM:

Scott Murphy, Planning Director

DATE:

July 26, 2016

SUBJECT:

ENVIRONMENTAL ASSESSMENT AND DEVELOPMENT PLAN REVIEW FOR FILE NO. PDEV16-013: A Development Plan (File No. PDEV16-013) to construct a 91-unit multi-family townhome project consisting of 8 two-story complexes (five 14-unit complexes and three 7-unit complexes) on 5.04 acres of land located within the Medium Density Residential (MDR) district of Planning Area 10A of The Avenue Specific Plan, generally located north of Ontario Ranch Road, east of Turner Avenue and west of Haven Avenue. The environmental impacts of this project were previously analyzed in an addendum to The Avenue Specific Plan EIR (SCH# 2005071109) that was adopted by the City Council on June 17, 2014. All adopted mitigation measures of the addendum shall be a condition of approval for the project and are incorporated herein by reference. The proposed project is located within the Airport Influence Area of Ontario International Airport (ONT) and was evaluated and found to be consistent with the policies and criteria of the Airport Land Use Compatibility Plans (ALUCP) for ONT Airport. (APNs: 0218-462-80 and 0218-513-24); submitted by Brookfield Residential.

The applicant has requested to continue the project to allow for additional time to work with staff on the architecture building design. As a result, staff recommends the application be continued to the Planning Commission Hearing on August 23, 2016.



SUBJECT: A Tentative Parcel Map (**File No. PMTT16-009**; **PM19737**) to subdivide 4.8 acres of land into two parcels, in conjunction with a Development Plan (**File No. PDEV16-015**) to construct 2 industrial buildings totaling 107,750 square feet and a Certificate of Appropriateness (**File No. PHP16-008**) to facilitate the demolition of an existing Tier III historic eligible structure (a 1936 Mediterranean Revival Single-Family Residence) to accommodate the proposed industrial development, within the IG (General Industrial) zoning district, located at 530 South Magnolia Avenue. APNs: 1011-201-10 and 1011-201-11; **submitted by Shaw Development Company, LLC.**

PROPERTY OWNER: Pertusati Trust

RECOMMENDED ACTION: That the Planning Commission adopt a Mitigated Negative Declaration and approve File No's. PMTT16-009 (PM19737), PDEV16-015 & PHP16-008, pursuant to the facts and reasons contained in the staff report and attached resolution(s), and subject to the conditions of approval contained in the attached departmental reports.

PROJECT SETTING: The project site is comprised of two rectangular parcels totaling 4.8 acres of land located on the southwest corner of Magnolia Avenue and State Street, at 530 South Magnolia Avenue, within the IG (General Industrial) zoning district, and is depicted in Figure 1: Project Location. The southern portion of the project site was developed in 1936 with a single family residence and approximately 70 percent of the remaining site was utilized for farming strawberries and other tuber crops. The portion of the property utilized for farming is bounded by a chain-link fence and contains a privy located on the southwest of the farming area. corner residential area was developed with a



Figure 1: Project Location

Case Planner:	Lorena Mejia
Planning Director Approval:	
Submittal Date:	4/13/2016
Hearing Deadline:	11/13/2016
	7

Hearing Body	Date	Decision	Action
DAB	7/18/16	Approve	Recommend
ZA			
PC	7/26/16		Final
CC			

1,300 square foot, single-story Spanish Colonial/Mediterranean Revival style single-family home, a detached garage, and chicken coop (Exhibit A – Aerial: Existing Residential Section & Exhibit B – Site Photos).

PROJECT ANALYSIS:

- [1] <u>Background</u> To accommodate the proposed industrial development the existing structures must be removed/demolished from the site. The existing single-family residence was built in 1936 and was deemed an Eligible Historic Resource by the City. The removal/demolition of the historic resource from the project site necessitates a Certificate of Appropriateness and approval by the Historic Preservation Commission. Below is a description of the applications the applicant is requesting approval of:
 - A Tentative Parcel Map (File No. PMTT16-009 (PM 19737)) to subdivide the 4.8acre project site into 2 parcels, Parcel 1 will consist 2.6 acres and Parcel 2 will consist 2.1 acres (Exhibit C: Tentative Tract Map);
 - A Development Plan (File No. PDEV16-015) to construct a 60,330 square foot industrial warehouse building on Parcel 1 and a 47,420 square foot industrial warehouse building Parcel 2 (Exhibit D: Site Plan). Each building also includes a 2,500 square foot mezzanine and, if constructed, would increase the overall gross floor area to 62,830 square feet for Building 1 and 49,920 square feet for Building 2; and
 - A Certificate of Appropriateness (File No. PHP16-008) to allow for the removal/demolition of the existing building from the project site to accommodate the proposed industrial buildings.

The proposed project's pertinent site and development statistics are listed in the Technical Appendix of this report.

[2] <u>Site Design/Building Layout</u> — The project site is proposed to be subdivided into two parcels, 2.6 acres (Parcel No. 1) and 2.1 acres (Parcel No. 2) in size. Both parcels exceed the minimum lot size requirement of 10,000 square foot (0.23 acre) for the IG (General Industrial) zoning district. Along both State Street and Magnolia Avenue, a 3-foot street dedication is required to accommodate right-of way improvements that include street widening, curb, gutter, sidewalk, landscaping and lighting.

Parcel No. 1 is located on the southwest corner of State Street and Magnolia Avenue and the proposed industrial warehouse building totals 60,330 square feet (62,830 square feet with the mezzanine). The front of the building is oriented to the east, toward Magnolia Avenue. A 32-foot landscaped building setback has been provided along the Magnolia Avenue property frontage. Along State Street frontage a 25 ½-foot building setback has been provided that will be fully landscaped. A yard area, designed for tractor-trailer truck

maneuvering, loading activities, and outdoor staging, is oriented to the south of the proposed building, toward Parcel 2. The yard area will be screened from view of public streets by a 12-foot high screen wall with view-obstructing gates. In addition, the south facing portion of the building was designed in an L-shaped configuration to screen the tractor-trailer loading areas (**See Figure 2: Building 1 Aerial Perspective**). The front face of the dock-high doors are recessed approximately 60 feet behind the main entry of the building, minimizing any loading activities views from the public street, since a typical tractor-trailer is 45 feet in length.



Figure 2: Building 1 Aerial Perspective

Parcel 2 will be an interior lot, located directly south of Parcel 1, to be developed with an industrial warehouse building totaling 47,420 square feet (49,920 square feet with the mezzanine). The front of the building is oriented to the east, toward Magnolia Avenue, with a 30-foot building setback. The building is configured in the same manner as Building 1 with a recessed tractor-trailer courtyard to screen loading activities located on the south side of the building. The yard area will also be screened from view of public streets by a 12-foot high screen wall with view-obstructing gates.

[3] <u>Site Access/Circulation</u> — Each building will have separate and direct access from a 30-foot driveway off of Magnolia Avenue. Each driveway leads towards a public parking area intended to be used for office and visitor parking (**See Figure 3: Project Aerial Perspective**). For both buildings, trucks will utilize the same driveway to access the tractor-trailer courtyard west of the public parking area behind the screen wall. Additional parking intended for employees is also provided within the tractor-trailer courtyard area. The Development Code requires a minimum of 120-foot maneuvering area from the dockhigh loading doors to any required parking, landscape areas or property line/fence.

Building 1 provides a 130-foot distance to the parking stalls and Building 2 provides 125-foot distance to the parking stalls, exceeding minimum requirements.



Figure 3: Project Aerial Perspective

[4] <u>Parking</u> — The Project has provided off-street parking pursuant to the "Warehouse and Distribution" parking standards specified in the Development Code. The off-street parking calculations for the Project are as follows:

Type of Use	Building Area	Parking Ratio	Spaces Required	Spaces Provided
Building 1 - Warehouse / Distribution	60,330 SF	One space per 1,000 SF (0.001/SF) for portion of GFA <20,000 SF, plus 0.5 space per 1,000 SF (0.0005/SF) for GFA > 20,000 SF; One tractor-trailer parking space per 4 dockhigh loading doors (2 tractor-trailer parking spaces provided);	40	43
Building 1 - Office	2,500 SF + 2,500 SF Mezzanine 2,500 SF H 2,500 SF Mezzanine 2,500 SF H 2,500 SF Mezzanine Parking required when "general business offices" and other associated uses, exceed 10 percent of the building GFA (6,033 SF of office allowed)			0
TOTAL	62,830 SF		40	43

Planning Commission Staff Report

File No.: PMTT16-009, PDEV16-015 & PHP16-008

July 26, 2016

Type of Use	Building Area	Parking Ratio	Spaces Required	Spaces Provided
Building 2 - Warehouse / Distribution	44,290 SF	One space per 1,000 SF (0.001/SF) for portion of GFA <20,000 SF, plus 0.5 space per 1,000 SF (0.0005/SF) for GFA > 20,000 SF; One tractor-trailer parking space per 4 dockhigh loading doors (2 tractor-trailer parking spaces provided);	32	41
Building 2 - Office	2,500 SF + 2,500 SF Mezzanine	Parking required when "general business offices" and other associated uses, exceed 10 percent of the building GFA (4,420 of office allowed)	2	2
TOTAL	49,920 SF		34	43

The number of off-street parking spaces provided for the Project exceeds the minimum number of parking spaces required by the Development Code for warehouse/distribution facilities.

In addition to the off-street parking spaces required for each building, the City's off-street parking and loading standards require that the Project provide a minimum of one tractor trailer parking space for every four dock-high loading spaces. The number of tractor trailer parking spaces provided for the building exceeds the minimum number required — one tractor trailer parking space is required for each building and two have been provided for each building.

- [5] <u>Architecture</u> The proposed buildings are concrete tilt-up construction. Both buildings have the same architectural design with enhanced elements and treatments located at office entries and along street facing elevations (**See Figure 4: Project Aerial Perspective**). Architectural elements for both buildings include smooth-painted concrete in grey and blue tones, with horizontal and vertical reveals, windows with clear anodized aluminum mullions and blue glazing, clear anodized canopies at the main office entries, and recessed panel sections with contrasting colors. The mechanical equipment will be roof-mounted and obscured from public view by the parapet walls. Staff believes that the proposed project illustrates the type of high-quality architecture promoted by the Development Code (**Exhibit E: Elevations**). This is exemplified through the use of:
 - Articulation in the building footprint, incorporating a combination of recessed and popped-out wall areas;
 - Articulation in the building parapet/roof line, which serves to accentuate the building's entries and breaks up large expanses of building wall;
 - Variations in building massing;
 - A mix of exterior materials, finishes and fixtures;



Figure 4: Building 1 Office Entry

 Incorporation of base and top treatments defined by changes in color and horizontal/vertical reveals.

[6] Landscaping — The Project provides substantial landscaping for the length of each street frontage, at each office element, throughout the guest parking areas, and in front of the screened loading and tractor-trailer yard areas. Building one meets the 15% minimum landscape requirement for a corner lot and Building two meets the 10% landscape requirement for interior lot. The project site is currently lacking right-of-way improvements (curb, gutter, sidewalk and parkway) or street trees. The proposed on-site and off-site landscape improvements will assist towards creating a walkable safe area for pedestrians to access the project site. The landscape plan incorporates 24-inch box shade trees in the right-of-way, Weeping Bottle Brush trees along Magnolia Avenue and Tulip Poplar trees along State Street. The project site incorporates a combination of 15 gallon and 24-inch box accent and shade trees on the project site that include vertical evergreens (Australian Willow), small flowering accent trees (Western Redbud), trees for screening (California Sycamore) and a variety of shrubs and groundcovers that are low water usage and drought tolerant.

[7] <u>Utilities (drainage, sewer)</u> — Public utilities (water and sewer) are available to serve the project. Furthermore, the Applicant has submitted a Preliminary Water Quality Management Plan (PWQMP) which establishes the project's compliance with storm water discharge/water quality requirements. The PWQMP includes site design measures that capture runoff and pollutant transport by minimizing impervious surfaces and maximizes

low impact development (LID) best management practices (BMPs), such as retention and infiltration. The proposed development will not substantially alter the existing drainage pattern. The onsite drainage will be conveyed by local gutters and pipes to an underground infiltration system for each parcel. The on-site underground storm and water infiltration system will be located within the truck-trailer courtyard areas and will be designed to retain and infiltrate stormwater. Any overflow drainage will be conveyed to the curb and gutter along Magnolia Avenue.

[8] Certificate of Appropriateness — The Applicant is proposing to demolish a single-family home, detached garage, chicken coop, and privy to allow for the construction of the two industrial warehouse buildings. The single-family home was constructed in 1936 for Margarita (Rita) and Guisseppe Pertusati, who emigrated from Italy during the early 1900s. The family farmed the property for home use, using the land to supplement the household income. In 1955, their son, Joseph, Jr., took over the property and moved in with his wife Frances, who resides in the home today. Over the years, various crops were planted including potatoes and strawberries. The property is located in an area known as the Monte Vista Tract, a 990-acre subdivision that was recorded in 1906. The tract is bound by State Street to the north, Philips Boulevard to the south, Cypress Avenue to the east, and Monte Vista Avenue to the west in the City of Montclair. Lots were divided and sold as small single family lots with 5 to 10 acre farm plots. Advertisements for the lots boasted close proximity to railroad lines and a packing house, with an abundance of water supply for farming. Today, the area is predominately developed with industrial buildings which support general industrial business operations.

The single-family residence was built in the Mediterranean Revival/Spanish Colonial style of architecture and possesses character defining features such as a low pitched, crossgabled roof covered in red clay barrel tile, multi-paned steel framed casement, fixed and bay windows, an attached porte cochere, arcade along the front facade, stucco wall finish, s-shaped buttresses, and a square tower over the main entrance. Minimal changes or alterations have occurred over the years, which include a window enclosure on the north elevation to accommodate a small air conditioner. The home retains a level of high integrity and represents the small family farm and is one of the few remaining of its kind within the local area. However, the overall historic value of property has diminished since the shift in development from agriculture to industrial.

The single-family residence and property was assessed for national, state, and local landmark eligibility. The results of the survey concluded that the single-family residence did not meet National or California Registers, but did meet local landmark criteria. On January 8, 2008, the Historic Preservation Subcommittee reviewed the single-family residence against the local landmark designation criteria and determined that the single-family residence was a Tier III historic resource eligible for local landmark designation.

There are several policies in the Ontario Plan (TOP) and regulations in the Ontario Development Code which support and encourage preservation of historic resources.

More specifically, TOP contains policies for the management of the City's cultural resources through the updating and maintenance of the City's historic sites and buildings inventory complied in the Ontario Register. In order to support the preservation goals and address development goals also identified in the TOP, the Ontario City Council adopted a tier system with standard criteria and procedures for evaluating the significance of historic or potentially historic resources threatened by major modifications or demolition through a regulatory process. The Ontario Development Code establishes criteria for Tier I, Tier II or Tier III historic resources, with Tier I and II being the most historically significant. The tier system identifies those historic resources that have the highest preservation value in terms of their architectural and/or historical contribution to the City and establishes a method to evaluate the impacts of their loss in the case of major modification or demolition. Major modification or demolition should not occur to Tier I or Tier II historic resources and preservation and/or avoidance of such historical resources in order to prevent demolition is strongly encouraged. Whereas, Tier III historic resources may be modified or demolished under certain circumstances with appropriate mitigation measures in place.

On January 27, 2010, environmental impacts were analyzed in an Environmental Impact Report (State Clearinghouse No. 2008101140) in conjunction with File No. PGPA06-001 adopted by City Council, whereas a statement of overriding considerations for demolition of Tier III historic resources was also adopted. Prior to demolition of the Tier III historic resource, those mitigation measures listed in the EIR and in Section 4.02.050, Certificate of Appropriateness of the Ontario Development Code, will be implemented. As such, the project has incorporated these required mitigation measures into the project.

On July 14, 2016, the Historic Preservation Subcommittee (HPSC) reviewed the project and recommended approval to the Planning/Historic Preservation Commission, subject to conditions of approval and are attached to this report.

The Planning Commission, serving as the Historic Preservation Commission, must consider and clearly establish certain findings of facts for all Certificate of Appropriateness applications. The demolition of the Tier III historic resource is appropriate because:

- [a] The proposed demolition is necessary because all efforts to restore, rehabilitate, and/or relocate the resources have been exhausted. Neither restoration nor rehabilitation for adaptive reuse of the residential historic resource is feasible at site due to the proposed development and location within the IG (General Industrial) zoning district. Such preservation treatments would result in an incompatibility of land uses and building types. However, relocation of historic resource may be possible under certain conditions. Prior to demolition, the project requires advertisements be placed offering the home at no cost for those whom have the ability to relocate the home off site; and
- [b] The proposed demolition is necessary because restoration/rehabilitation is not practical because the extensive alterations required would

Planning Commission Staff Report

File No.: PMTT16-009, PDEV16-015 & PHP16-008

July 26, 2016

render the resources not worthy of preservation. The proposed demolition is necessary because failure to demolish the resource would adversely affect or detract from the character of the District. The project site is not located in a potential, proposed or designated historic district. The surrounding properties are developed with industrial buildings and are not worthy of preservation; and

- [c] The proposed demolition is necessary because failure to demolish the resource would adversely affect or detract from the character of the District. The project site is not located in a potential, proposed, or designated historic district. The surrounding properties are developed with industrial buildings and are not worthy of preservation; and
- [d] The resource proposed to be demolished has been assigned a Tier III determination. The resource proposed for demolition has been assigned a Tier III designation. The Historic Preservation Subcommittee designated the single family home a Tier III historic resource on January 8, 2008, as included in Attachment "A" of the Resolution. A cultural assessment and evaluation of the project site was prepared on February 29, 2016, and included in Attachment "B" of the Resolution. The survey found that the property was not eligible for listing on the National and California Registers

COMPLIANCE WITH THE ONTARIO PLAN: The proposed project is consistent with the principles, goals and policies contained within the Vision, Governance, Policy Plan (General Plan), and City Council Priorities components of The Ontario Plan (TOP). More specifically, the goals and policies of TOP that are furthered by the proposed project are as follows:

[1] City Council Priorities

Primary Goal: Regain Local Control of Ontario International Airport

Supporting Goals:

- Invest in the Growth and Evolution of the City's Economy
- Maintain the Current High Level of Public Safety
- Operate in a Businesslike Manner
- Invest in the City's Infrastructure (Water, Streets, Sewers, Parks, Storm Drains and Public Facilities)

[2] Policy Plan (General Plan)

Land Use Element — Compatibility

Goal LU2: Compatibility between a wide range of uses.

➤ <u>LU2-6</u>: <u>Infrastructure Compatibility</u>. We require infrastructure to be aesthetically pleasing and in context with the community character.

Community Economics Element — Place Making

- Goal CE2: A City of distinctive neighborhoods, districts, and corridors, where people choose to be.
- ➤ <u>CE2-1 Development Projects</u>. We require new development and redevelopment to create unique, high-quality places that add value to the community.
- ➤ <u>CE2-2 Development Review</u>. We require those proposing new development and redevelopment to demonstrate how their projects will create appropriately unique, functional and sustainable places that will compete well with their competition within the region.
- ➤ <u>CE2-4 Protection of Investment</u>. We require that new development and redevelopment protect existing investment by providing architecture and urban design of equal or greater quality.
- ➤ <u>CE2-5 Private Maintenance</u>. We require adequate maintenance, upkeep, and investment in private property because proper maintenance on private property protects property values.

Safety Element — Seismic & Geologic Hazards

- Goal S1: Minimized risk of injury, loss of life, property damage and economic and social disruption caused by earthquake-induced and other geologic hazards.
- ➤ <u>S1-1 Implementation of Regulations and Standards</u>. We require that all new habitable structures be designed in accordance with the most recent California Building Code adopted by the City, including provisions regarding lateral forces and grading.

Community Design Element — Image & Identity

- <u>Goal CD1</u>: A dynamic, progressive city containing distinct neighborhoods and commercial districts that foster a positive sense of identity and belonging among residents, visitors, and businesses.
- ➤ <u>CD1-1 City Identity</u>. We take actions that are consistent with the City being a leading urban center in Southern California while recognizing the diverse character of our existing viable neighborhoods.

➤ <u>CD1-3 Neighborhood Improvement</u>. We require viable existing residential and non-residential neighborhoods to be preserved, protected, and enhanced in accordance with our land use policies.

Community Design Element — Design Quality

- Goal CD2: A high level of design quality resulting in public spaces, streetscapes, and developments that are attractive, safe, functional and distinct.
- ➤ <u>CD2-1 Quality Architecture</u>. We encourage all development projects to convey visual interest and character through:
- Building volume, massing, and height to provide appropriate scale and proportion;
- A true architectural style which is carried out in plan, section and elevation through all aspects of the building and site design and appropriate for its setting; and
- Exterior building materials that are visually interesting, high quality, durable, and appropriate for the architectural style.
- ➤ <u>CD2-7 Sustainability</u>. We collaborate with the development community to design and build neighborhoods, streetscapes, sites, outdoor spaces, landscaping and buildings to reduce energy demand through solar orientation, maximum use of natural daylight, passive solar and natural ventilation, building form, mechanical and structural systems, building materials and construction techniques.
- ➤ <u>CD2-8 Safe Design</u>. We incorporate defensible space design into new and existing developments to ensure the maximum safe travel and visibility on pathways, corridors, and open space and at building entrances and parking areas by avoiding physically and visually isolated spaces, maintenance of visibility and accessibility, and use of lighting.
- ➤ <u>CD2-9 Landscape Design</u>. We encourage durable landscaping materials and designs that enhance the aesthetics of structures, create and define public and private spaces, and provide shade and environmental benefits.
- ➤ <u>CD2-10 Surface Parking Areas</u>. We require parking areas visible to or used by the public to be landscaped in an aesthetically pleasing, safe and environmentally sensitive manner. Examples include shade trees, pervious surfaces, urban run-off capture and infiltration, and pedestrian paths to guide users through the parking field.
- ➤ <u>CD2-11 Entry Statements</u>. We encourage the inclusion of amenities, signage and landscaping at the entry to neighborhoods, commercial centers, mixed use

Planning Commission Staff Report

File No.: PMTT16-009, PDEV16-015 & PHP16-008

July 26, 2016

areas, industrial developments, and public places that reinforce them as uniquely identifiable places.

- ➤ <u>CD2-12 Site and Building Signage</u>. We encourage the use of sign programs that utilize complementary materials, colors, and themes. Project signage should be designed to effectively communicate and direct users to various aspects of the development and complement the character of the structures.
- ➤ <u>CD2-13 Entitlement Process</u>. We work collaboratively with all stakeholders to ensure a high degree of certainty in the efficient review and timely processing of all development plans and permits.

Community Design — Pedestrian & Transit Environments

- Goal CD3: Vibrant urban environments that are organized around intense buildings, pedestrian and transit areas, public plazas, and linkages between and within developments that are conveniently located, visually appealing and safe during all hours.
- ➤ CD3-2 Connectivity Between Streets, Sidewalks, Walkways and Plazas. We require landscaping and paving be used to optimize visual connectivity between streets, sidewalks, walkways and plazas for pedestrians.
- ➤ <u>CD3-3 Building Entrances</u>. We require all building entrances to be accessible and visible from adjacent streets, sidewalks or public open spaces.
- ➤ <u>CD3-5 Paving</u>. We require sidewalks and road surfaces to be of a type and quality that contributes to the appearance and utility of streets and public spaces.
- ➤ <u>CD3-6 Landscaping</u>. We utilize landscaping to enhance the aesthetics, functionality and sustainability of streetscapes, outdoor spaces and buildings.

<u>Community Design — Protection of Investment</u>

- <u>Goal CD5</u>: A sustained level of maintenance and improvement of properties, buildings and infrastructure that protects the property values and encourages additional public and private investments.
- ➤ <u>CD5-1 Maintenance of Buildings and Property</u>. We require all public and privately owned buildings and property (including trails and easements) to be properly and consistently maintained.
- ➤ <u>CD5-2 Maintenance of Infrastructure</u>. We require the continual maintenance of infrastructure.

HOUSING ELEMENT COMPLIANCE: The project is consistent with the Housing Element of the Policy Plan (General Plan) component of The Ontario Plan, as the project site is not one of the properties in the Available Land Inventory contained in Table A-3 (Available Land by Planning Area) of the Housing Element Technical Report Appendix.

AIRPORT LAND USE COMPATIBILITY PLAN COMPLIANCE: The project site is located within the Airport Influence Area of LA/Ontario International Airport and has been found to be consistent with the policies and criteria set forth within the LA/Ontario International Airport Land Use Compatibility Plan (ALUCP).

ENVIRONMENTAL REVIEW: The application is a project pursuant to the California Environmental Quality Act (Public Resources Code Section 21000 et seq.) ("CEQA") and an initial study has been prepared to determine possible environmental impacts. On the basis of the initial study, which indicated that all potential environmental impacts from the Project were less than significant or could be mitigated to a level of insignificance, a Mitigated Negative Declaration was prepared pursuant to CEQA, the State CEQA Guidelines and the City of Ontario Local CEQA Guidelines. Furthermore, to ensure that the mitigation measures are implemented, a Mitigation Monitoring and Reporting Program has been prepared for the Project pursuant to CEQA Guidelines Section 15097, which specifies responsible agencies/departments, monitoring frequency, timing and method of verification and possible sanctions for non-compliance with mitigation measures. The environmental documentation for this project is available for review at the Planning Department public counter.

CONDITIONS OF APPROVAL: See attached department reports.

TECHNICAL APPENDIX:

Surrounding Zoning and Land Use:

	Existing Land Use	General Plan Designation	Zoning Designation	Specific Plan Land Use
Site	Single Family Residence & Agricultural	IND – Industrial	IG – General Industrial	n/a
North	Union Pacific Railroad	Rail	RC – Rail Corridor	n/a
South	Industrial Business Park – Warehouse/ Manufacturing Uses	IND – Industrial	IG – General Industrial	n/a
East	Industrial/ Manufacturing/ Warehouse Uses	BP – Business Park	IL – Light Industrial	n/a
West	Industrial/Warehouse/ Wholesale Uses	IND – Industrial	IG – General Industrial	n/a

General Site & Building Statistics

Item	Proposed	Min./Max. Standard	Meets Y/N
Lot/Parcel Size:	Parcel 1 – 2.6 Acres Parcel 2 – 2.1 Acres	10,000 SF (Min.)	Y
Floor Area Ratio:	Parcel 1 – .55 Parcel 2 – .54	.55 (Max.)	Y
Building Height:	41 FT	55 FT (Max.)	Y
Landscape Coverage	Parcel 1- 17,170 SF (15%) Parcel 2- 9,500 SF (10%)	Parcel 1- 17,116 SF (15%) Parcel 2- 9,168 SF (10%)	Y

Off-Street Parking:

Type of Use	Building Area	Parking Ratio	Spaces Required	Spaces Provided
Building 1 - Warehouse / Distribution	60,330 SF	One space per 1,000 SF (0.001/SF) for portion of GFA <20,000 SF, plus 0.5 space per 1,000 SF (0.0005/SF) for GFA > 20,000 SF; One tractor-trailer parking space per 4 dockhigh loading doors (2 tractor-trailer parking spaces provided);	40	43
Building 1 - Office	2,500 SF	Parking required when "general business offices" and other associated uses, exceed 10 percent of the building GFA (6,033 SF of office allowed)	0	0

Planning Commission Staff Report File No.: PMTT16-009, PDEV16-015 & PHP16-008 July 26, 2016

Type of Use	Building Area	Parking Ratio	Spaces Required	Spaces Provided
TOTAL	60,330 SF		40	43
Building 2 - Warehouse / Distribution	44,290 SF	One space per 1,000 SF (0.001/SF) for portion of GFA <20,000 SF, plus 0.5 space per 1,000 SF (0.0005/SF) for GFA > 20,000 SF; One tractor-trailer parking space per 4 dockhigh loading doors (2 tractor-trailer parking spaces provided);	32	43
Building 2 - Office	2,500 SF	Parking required when "general business offices" and other associated uses, exceed 10 percent of the building GFA (4,420 of office allowed)	0	0
TOTAL	47,420 SF		32	43





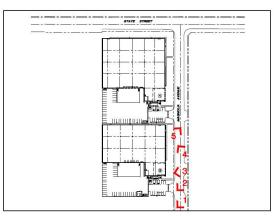
Exhibit B - Site Photos







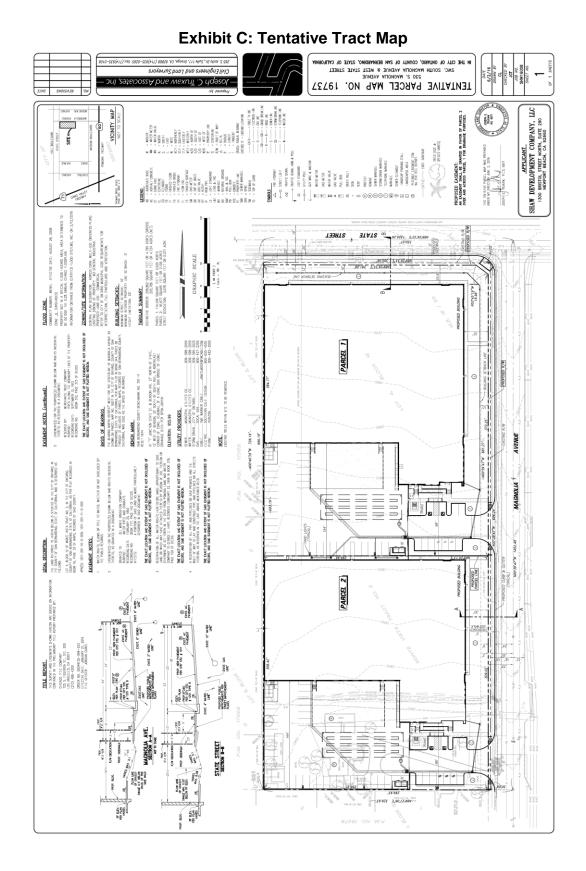




EXISTING SITE PHOTO EXHIBIT

PROJECT NO.: SPOT,OII SATE: 3/4/2016 | 1949-64/1775 some control of the control of



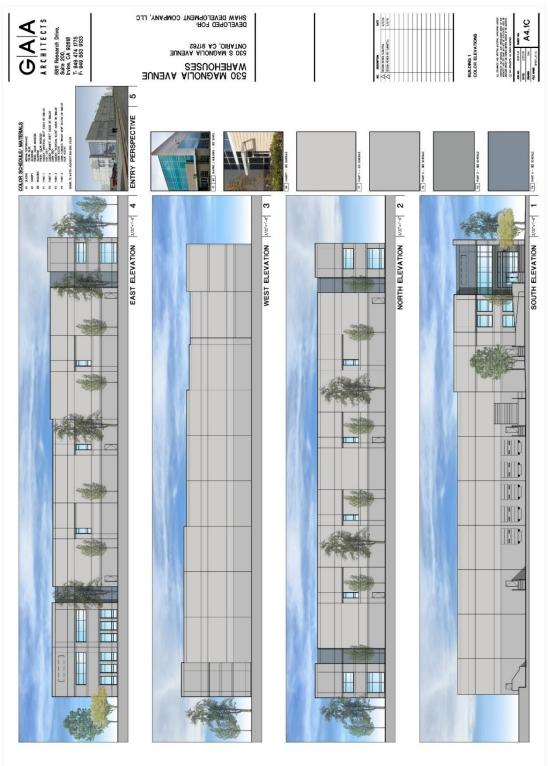


Page 19 of 22






Exhibit E: Elevations



Building 1 Elevations



Building 2 Elevations

California Environmental Quality Act Environmental Checklist Form

Project Title/File No.: PDEV16-015, PMTT16-009 & PHP16-008

Lead Agency: City of Ontario, 303 East "B" Street, Ontario, California 91764, (909) 395-2036

Contact Person: Lorena Mejia, (909) 395-2276

Project Sponsor: Shaw Development Company, LLC, 1300 Bristol Street North, Suite 290, Newport

Beach, California 92660

Project Location: The project site is located in southwestern San Bernardino County, within the City of Ontario. The City of Ontario is located approximately 40 miles from downtown Los Angeles, 20 miles from downtown San Bernardino, and 30 miles from Orange County. As illustrated on Figures 1 through 3, below, the project site is located at 530 South Magnolia Avenue, Ontario, California 91762.

Figure 1—REGIONAL LOCATION MAP



Figure 2—VICINITY MAP



Figure 3—AERIAL PHOTOGRAPH



CEQA Environmental Checklist Form File No(s).: PDEV16-015, PMTT16-009 & PHP16-008

General Plan Designation: Industrial

Zoning: IG – General Industrial

Description of Project: A Tentative Parcel Map (File No. PMTT16-009 (PM19737)) to subdivide 4.8 acres of land into two parcels, in conjunction with a Development Plan (File No. PDEV16-015) to construct 2 industrial buildings totaling 107,750 square feet **(Exhibit A – Proposed Site Plan & Elevations)** and a Certificate of Appropriateness (File No. PHP16-008) to facilitate the relocation or demolition of an existing Tier III historic eligible structure (a 1936 Mediterranean Revival Single-Family Residence) to accommodate the proposed industrial development (APNs: 1011-201-10 and 1011-201-11).

Project Setting: The project site is comprised of two rectangular parcels totaling 4.8 acres and the existing land uses include agricultural and residential that are divided into two sections (**Figure 3**). The agricultural northern section measures approximately 570 feet north/south by 300 feet east/west is bounded by a chain-link fence and has been continuously farmed since 1936 with strawberries and other tuber crops (**Exhibit C – Site Photos**). There is one structure within the agricultural section, a privy that is located on the southwest corner displayed in **Exhibit B**. The residential southern section measures approximately 120 feet north/south by 300 feet east/west is developed with a historic (Tier III) single-story Spanish Colonial/Mediterranean Revival style single-family home with a detached garage, chicken coop and privy (**Exhibit B – Aerial: Existing Residential Section & Exhibit C – Site Photos**). The project site currently slopes from north to south with an approximate 10-foot differential in grade with a 1.4 slope percentage. Since the site has been developed and continuously utilized for farming the site lacks any native flora and fauna.

Surrounding Land Uses:

		<u>Zoning</u>	Current Land Use
•	North—	RC – Rail Corridor	Union Pacific Railroad
•	South—	IG – General Industrial	Industrial Business Park – Warehouse/Manufacturing Uses
•	East—	IL – Light Industrial	Industrial/Manufacturing/Warehouse Uses
•	West—	IG – General Industrial	Industrial/Warehouse/Wholesale Uses
EN	VIRONMENTAI	L FACTORS POTENTIALLY AFFECTED:	

The environmental factors checked below would be potentially affected by this project, involving at least one impact that is a "Potentially Significant Impact" as indicated by the checklist on the following pages.

Aesthetics	Agriculture Resources
Air Quality	Biological Resources
Cultural Resources	Geology / Soils
Greenhouse Gas Emissions	Hazards & Hazardous Materials
Hydrology / Water Quality	Land Use / Planning
Population / Housing	Mineral Resources
Noise	Public Services
Recreation	Transportation / Traffic
Utilities / Service Systems	Mandatory Findings of Significance

DETERMINATION (To be completed by the Lead Agency):

CEQA Environmental Checklist Form File No(s).: PDEV16-015, PMTT16-009 & PHP16-008 On the basis of this initial evaluation: I find that the proposed project COULD NOT have a significant effect on the environment, and a NEGATIVE DECLARATION will be prepared. \boxtimes I find that although the proposed project could have a significant effect on the environment, there will not be a significant effect in this case because revisions in the project have been made by or agreed to by the project proponent. A MITIGATED NEGATIVE DECLARATION will be prepared. I find that the proposed project MAY have a significant effect on the environment, and an ENVIRONMENTAL IMPACT REPORT is required. I find that the proposed project MAY have a "potentially significant" or "potentially significant unless mitigated" impact on the environment, but at least one effect 1) has been adequately analyzed in an earlier document pursuant to applicable legal standards, and 2) has been addressed by mitigation measures based on the earlier analysis as described on attached sheets. An ENVIRONMENTAL IMPACT REPORT is required, but it must analyze only the effects that remain to be addressed. I find that although the proposed project could have a significant effect on the environment, because all potentially significant effects (a) have been analyzed adequately in an earlier EIR or NEGATIVE DECLARATION pursuant to applicable standards, and (b) have been avoided or mitigated pursuant to that earlier EIR or NEGATIVE DECLARATION, including revisions or mitigation measures that are imposed upon the proposed project, nothing further is required.

EVALUATION OF ENVIRONMENTAL IMPACTS:

Lorena Mejia, Associate Planner

Signature

Printed Name and Title

1) A brief explanation is required for all answers except "No Impact" answers that are adequately supported by the information sources a lead agency cites in the parentheses following each question. A "No Impact" answer is adequately supported if the referenced information sources show that the impact simply does not apply to projects like the one involved (e.g. the project falls outside a fault rupture zone). A "No Impact" answer should be explained where it is based on project-specific factors as well as general standards (e.g. the project will not expose sensitive receptors to pollutants, based on a project-specific screening analysis).

7/5/2016

City of Ontario Planning Department

Date

- All answers must take account of the whole action involved, including off-site as well as on-site, cumulative as well as project-level, indirect as well as direct, and construction as well as operational impacts.
- 3) Once the lead agency has determined that a particular physical impact may occur, then the checklist answers must indicate whether the impact is potentially significant, less than significant with mitigation, or less than significant. "Potentially Significant Impact" is appropriate if there is substantial evidence that an effect is significant. If there are one or more "Potentially Significant Impact" entries when the determination is made, an EIR is required.
- 4) "Negative Declaration: Less Than Significant With Mitigation Incorporated" applies where the incorporation of mitigation measures has reduced an effect from "Potentially Significant Impact" to a "Less than Significant Impact." The lead agency must describe the mitigation measures, and briefly explain how they reduce the effect to a less than significant level (mitigation measures from the "Earlier Analyses" Section may be cross-referenced).
- 5) Earlier analyses may be used where, pursuant to the tiering, program EIR, or other CEQA process, an

effect has been adequately analyzed in an earlier EIR or negative declaration. Section 15063(c)(3)(D). In this case, a brief discussion should identify the following:

- a) Earlier Analyses Used. Identify and state where they are available for review.
- b) Impacts Adequately Addressed. Identify which effects from the above checklist were within the scope of and adequately analyzed in an earlier document pursuant to applicable legal standards, and state whether such effects were addressed by mitigation measures based on the earlier analysis.
- c) Mitigation Measures. For effects that are "Less than Significant with Mitigation Measures Incorporated," describe the mitigation measures which were incorporated or refined from the earlier document and the extent to which they address site-specific conditions for the project.
- 6) Lead agencies are encouraged to incorporate into the checklist references to information sources for potential impacts (e.g. general plans, zoning ordinances). Reference to a previously prepared or outside document should, where appropriate, include a reference to the page or pages where the statement is substantiated.
- 7) Supporting Information Sources. A source list should be attached, and other sources used or individuals contacted should be cited in the discussion.
- 8) This is only a suggested form, and lead agencies are free to use different formats; however, lead agencies should normally address the questions from this checklist that are relevant to a project's environmental effects in whatever format is selected.
- 9) The explanation of each issue should identify:
 - a) The significance criteria or threshold, if any, used to evaluate each question; and
 - b) The mitigation measure identified, if any, to reduce the impact to less than significance.

		Issues	Potentially Significant Impact	Less Than Significant With Mitigation	Less Than Significant Impact	No Impact
1)	AES	STHETICS. Would the project:				
	a)	Have a substantial adverse effect on a scenic vista?				\boxtimes
	b)	Substantially damage scenic resources, including, but not limited to, trees, rock outcroppings, and historic buildings within a state scenic highway?				
	c)	Substantially degrade the existing visual character or quality of the site and its surroundings?				\boxtimes
	d)	Create a new source of substantial light or glare which would adversely affect day or nighttime views in the area?				\boxtimes
2)	whee env Cali Moo Cor on a to env com Pro incli For mea ado	RICULTURE AND FOREST RESOURCES. In determining of their impacts to agricultural resources are significant ironmental effects, lead agencies may refer to the ifornia Agricultural Land Evaluation and Site Assessment del (1997) prepared by the California Department of inservation as an optional model to use in assessing impacts agriculture and farmland. In determining whether impacts forest resources, including timberland, are significant ironmental effects, lead agencies may refer to information inpiled by the California Department of Forestry and Fire tection regarding the state's inventory of forest land, uding the Forest and Range Assessment Project and the lest Legacy Assessment project; and forest carbon assurement methodology provided in Forest protocols in protects.				

		Issues	Potentially Significant Impact	Less Than Significant With Mitigation	Less Than Significant Impact	No Impact
	a)	Convert Prime Farmland, Unique Farmland, or Farmland of Statewide Importance (Farmland), as shown on the maps prepared pursuant to the Farmland Mapping and Monitoring Program of the California Resources Agency, to non-agricultural use?				
	b)	Conflict with existing zoning for agricultural use, or a Williamson Act contract?				\boxtimes
	c)	Conflict with existing zoning for, or cause rezoning of, forest land (as defined in Public Resources Code section 12220(g)), timberland (as defined by Public Resources Code section 4526), or timberland zoned Timberland Production (as defined by Government Code section 51104(g))?				
	d)	Result in the loss of forest land or conversion of forest land to non-forest use?				\boxtimes
	e)	Involve other changes in the existing environment which, due to their location or nature, could result in conversion of Farmland, to non-agricultural use or conversion of forest land to non-forest use?				
3)	esta polli	QUALITY . Where available, the significance criteria ablished by the applicable air quality management or air aution control district may be relied upon to make the wing determinations. Would the project:				
	a)	Conflict with or obstruct implementation of the applicable air quality plan?			\boxtimes	
	b)	Violate any air quality standard or contribute substantially to an existing or projected air quality violation?		\boxtimes		
	c)	Result in a cumulatively considerable net increase of any criteria pollutant for which the project region is nonattainment under an applicable federal or state ambient air quality standard (including releasing emissions which exceed quantitative thresholds for ozone precursors)?				
	d)	Expose sensitive receptors to substantial pollutant concentrations?				
	e)	Create objectionable odors affecting a substantial number of people?				
4)	ВІО	LOGICAL RESOURCES. Would the project:				
	a)	Have a substantial adverse effect, either directly or through habitat modifications, on any species identified as a candidate, sensitive, or special status species in local or regional plans, policies, or regulations, or by the California Department of Fish and Game or U.S. Fish and Wildlife Service?				
	b)	Have a substantial adverse effect on any riparian habitat or other sensitive natural community identified in local or regional plans, policies, regulations or by the California Department of Fish and Game or U.S. Fish and Wildlife Service?				\boxtimes
	c)	Have a substantial adverse effect on federally protected wetlands as defined by Section 404 of the Clean Water Act (including, but not limited to, marsh, vernal pool, coastal, etc.) through direct removal, filling, hydrological interruption, or other means?				

		Issues	Potentially Significant Impact	Less Than Significant With Mitigation	Less Than Significant Impact	No Impact
	d)	Interfere substantially with the movement of any native resident or migratory fish or wildlife species or with established native resident or migratory wildlife corridors, or impede the use of native wildlife nursery sites?				
	e)	Conflict with any local policies or ordinances protecting biological resources, such as a tree preservation policy or ordinance?				
	f)	Conflict with the provisions of an adopted Habitat Conservation Plan, Natural Community Conservation Plan, or other approved local, regional, or state habitat conservation plan?				
5)	CU	LTURAL RESOURCES. Would the project:				
	a)	Cause a substantial adverse change in the significance of a historical resource as defined in California Code of Regulations Section 15064.5?				
	b)	Cause a substantial adverse change in the significance of an archaeological resource pursuant to California Code of Regulations Section 15064.5?				
	c)	Directly or indirectly destroy a unique paleontological resource or site or unique geologic feature?			\boxtimes	
	d)	Disturb any human remains, including those interred outside of formal cemeteries?			\boxtimes	
	e)	Cause a substantial adverse change in the significance of a Tribal Cultural Resource as defined in Public Resources Code Section 21074?				
6)	GE	OLOGY AND SOILS. Would the project:				
	a)	Expose people or structures to potential substantial adverse effects, including the risk of loss, injury or death involving:				
		i) Rupture of a known earthquake fault, as delineated on the most recent Alquist-Priolo Earthquake Fault Zoning Map issued by the State Geologist for the area or based on other substantial evidence of a known fault? Refer to Division of Mines and Geology Special Publication 42.				\boxtimes
		ii) Strong seismic ground shaking?				\boxtimes
		iii) Seismic-related ground failure, including liquefaction?			\boxtimes	
		iv) Landslides?			\boxtimes	
	b)	Result in substantial soil erosion or the loss of topsoil?		\boxtimes		
	c)	Be located on a geologic unit or soil that is unstable, or that would become unstable as a result of the project, and potentially result in on- or off-site landslide, lateral spreading, subsidence, liquefaction or collapse?				
	d)	Be located on expansive soil, as defined in Table 18 1 B of the Uniform Building Code (1994), creating substantial risks to life or property?				
	e)	Have soils incapable of adequately supporting the use of septic tanks or alternative waste water disposal systems where sewers are not available for the disposal of waste water?				
7)	GR	EENHOUSE GAS EMISSIONS. Would the project:				

		Issues	Potentially Significant Impact	Less Than Significant With Mitigation	Less Than Significant Impact	No Impact
	a)	Generate greenhouse gas emissions, either directly or indirectly, that may have a significant impact on the environment?				
	b)	Conflict with an applicable plan, policy or regulation adopted for the purpose of reducing the emission of greenhouse gases?				\boxtimes
8)		ZARDS AND HAZARDOUS MATERIALS. Would the ect:				
	a)	Create a significant hazard to the public or the environment through the routine transport, use, or disposal of hazardous materials?				
	b)	Create a significant hazard to the public or the environment through reasonably foreseeable upset and accident conditions involving the release of hazardous materials into the environment?				
	c)	Emit hazardous emissions or handle hazardous or acutely hazardous materials, substances, or waste within one-quarter mile of an existing or proposed school?				
	d)	Be located on a site which is included on a list of hazardous materials sites compiled pursuant to Government Code section 65962.5 and, as a result, would it create a significant hazard to the public or the environment?				\boxtimes
	e)	For a project located within the safety zone of the airport land use compatibility plan for ONT or Chino Airports, would the project result in a safety hazard for people residing or working in the project area?				
	f)	For a project within the vicinity of a private airstrip, would the project result in a safety hazard for people residing or working in the project area?				\boxtimes
	g)	Impair implementation of or physically interfere with an adopted emergency response plan or emergency evacuation plan?				
	h)	Expose people or structures to a significant risk of loss, injury or death involving wildland fires, including where wildlands are adjacent to urbanized areas or where residences are intermixed with wildlands?				
9)	HYI	DROLOGY AND WATER QUALITY. Would the project:				
	a)	Violate any other water quality standards or waste discharge requirements or potential for discharge of storm water pollutants from areas of material storage, vehicle or equipment fueling, vehicle or equipment maintenance (including washing), waste handling, hazardous materials handling or storage, delivery areas or loading docks, or other outdoor work areas?				\boxtimes
	b)	Substantially deplete groundwater supplies or interfere substantially with groundwater recharge such that there would be a net deficit in aquifer volume or a lowering of the local groundwater table level (e.g., the production rate of pre-existing nearby wells would drop to a level which would not support existing land uses or planned uses for which permits have been granted)?				

		Issues	Potentially Significant Impact	Less Than Significant With Mitigation	Less Than Significant Impact	No Impact
	c)	Substantially alter the existing drainage pattern of the site or area, including through the alteration of the course of a stream or river, in a manner which would result in substantial erosion or siltation on- or off-site or volume of storm water runoff to cause environmental harm or potential for significant increase in erosion of the project site or surrounding areas?				
	d)	Substantially alter the existing drainage pattern of the site or area, including through the alteration of the course of a stream or river, or substantially increase the rate or amount of surface runoff in a manner which would result in flooding on- or off-site or potential for significant changes in the flow velocity or volume of storm water runoff to cause environmental harm?				
	e)	Create or contribute runoff water which would exceed the capacity of existing or planned storm water drainage systems or provide substantial additional sources of polluted runoff during construction and/or post-construction activity?				
	f)	Otherwise substantially degrade water quality or potential for discharge of storm water to affect the beneficial uses of receiving water?				\boxtimes
	g)	Place housing within a 100-year flood hazard area as mapped on a federal Flood Hazard Boundary or Flood Insurance Rate Map or other flood hazard delineation map?				\boxtimes
	h)	Place within a 100-year flood hazard area structures which would impede or redirect flood flows?				\boxtimes
	i)	Expose people or structures to a significant risk of loss, injury or death involving flooding, including flooding as a result of the failure of a levee or dam?				\boxtimes
	j)	Expose people or structures to inundation by seiche, tsunami, or mudflow?				\boxtimes
10)	LA	ND USE AND PLANNING. Would the project:				
	a)	Physically divide an established community?				\boxtimes
	b)	Conflict with any applicable land use plan, policy, or regulation of an agency with jurisdiction over the project (including, but not limited to the general plan, airport land use compatibility plan, specific plan, local coastal program, or zoning ordinance) adopted for the purpose of avoiding or mitigating an environmental effect?				
	c)	Conflict with any applicable habitat conservation plan or natural community conservation plan?				\boxtimes
11)	MIN	IERAL RESOURCES. Would the project:				
	a)	Result in the loss of availability of a known mineral resource that would be of value to the region and the residents of the state?				
	b)	Result in the loss of availability of a locally-important mineral resource recovery site delineated on a local general plan, specific plan or other land use plan?				\boxtimes
12)	NO	ISE. Would the project result in:				

		Issues	Potentially Significant Impact	Less Than Significant With Mitigation	Less Than Significant Impact	No Impact
	a)	Exposure of persons to or generation of noise levels in excess of standards established in the local general plan or noise ordinance, or applicable standards of other agencies?				
	b)	Exposure of persons to or generation of excessive groundborne vibration or groundborne noise levels?				\boxtimes
	c)	A substantial permanent increase in ambient noise levels in the project vicinity above levels existing without the project?				
	d)	A substantial temporary or periodic increase in ambient noise levels in the project vicinity above levels existing without the project?				
	e)	For a project located within the noise impact zones of the airport land use compatibility plan for ONT and Chino Airports, would the project expose people residing or working in the project area to excessive noise levels?				
	f)	For a project within the vicinity of a private airstrip, would the project expose people residing or working in the project area to excessive noise levels?				
13)	РО	PULATION AND HOUSING. Would the project:				
	a)	Induce substantial population growth in an area, either directly (for example, by proposing new homes and businesses) or indirectly (for example, through extension of road or other infrastructure)?				
	b)	Displace substantial numbers of existing housing, necessitating the construction of replacement housing elsewhere?				
	c)	Displace substantial numbers of people, necessitating the construction of replacement housing elsewhere?				\boxtimes
14)	PU	BLIC SERVICES. Would the project:				
	a)	Result in substantial adverse physical impacts associated with the provision of new or physically altered governmental facilities, need for new or physically altered governmental facilities, the construction of which could cause significant environmental impacts, in order to maintain acceptable service ratios, response times or other performance objectives for any of the public services:				
		i) Fire protection?				\boxtimes
		ii) Police protection?				\boxtimes
		iii) Schools?				\boxtimes
		iv) Parks?				\boxtimes
		v) Other public facilities?				\boxtimes
15)	RE	CREATION. Would the project:				
	a)	Increase the use of existing neighborhood and regional parks or other recreational facilities such that substantial physical deterioration of the facility would occur or be accelerated?				\boxtimes

		Issues	Potentially Significant Impact	Less Than Significant With Mitigation	Less Than Significant Impact	No Impact
	b)	Does the project include recreational facilities or require the construction or expansion of recreational facilities which have an adverse physical effect on the environment?				\boxtimes
16)	TRA	ANSPORTATION/TRAFFIC. Would the project:				
	a)	Conflict with an applicable plan, ordinance or policy establishing measures of effectiveness for the performance of the circulation system, taking into account all modes of transportation including mass transit and non-motorized travel and relevant components of the circulation system, including but not limited to intersections, streets, highways and freeways, pedestrian and bicycle paths, and mass transit?				
	b)	Conflict with an applicable congestion management program, including, but not limited to, level of service standards and travel demand measures, or other standards established by the county congestion management agency for designated roads or highways?				
	c)	Result in a change in air traffic patterns, including either an increase in traffic levels or a change in location that results in substantial safety risks?				
	d)	Substantially increase hazards due to a design feature (e.g., sharp curves or dangerous intersections) or incompatible uses (e.g., farm equipment)?				\boxtimes
	e)	Result in inadequate emergency access?				\boxtimes
	f)	Result in inadequate parking capacity?				\boxtimes
	g)	Conflict with adopted policies, plans, or programs regarding public transit, bicycle, or pedestrian facilities, or otherwise decrease the performance or safety of such facilities?				\boxtimes
17)	UTI	LITIES AND SERVICE SYSTEMS. Would the project:				
	a)	Exceed wastewater treatment requirements of the applicable Regional Water Quality Control Board?				
	b)	Require or result in the construction of new water or wastewater treatment facilities or expansion of existing facilities, the construction of which could cause significant environmental effects?				
	c)	Require or result in the construction of new storm water drainage facilities or expansion of existing facilities, the construction of which could cause significant environmental effects?				
	d)	Have sufficient water supplies available to serve the project from existing entitlements and resources, or are new or expanded entitlements needed? In making this determination, the City shall consider whether the project is subject to the water supply assessment requirements of Water Code Section 10910, et seq. (SB 610), and the requirements of Government Code Section 664737 (SB 221).				
	e)	Result in a determination by the wastewater treatment provider which serves or may serve the project that it has adequate capacity to serve the project's projected demand in addition to the provider's existing commitments?				\boxtimes

		Issues	Potentially Significant Impact	Less Than Significant With Mitigation	Less Than Significant Impact	No Impact
	f)	Be served by a landfill with sufficient permitted capacity to accommodate the project's solid waste disposal needs?				
	g)	Comply with federal, state, and local statutes and regulations related to solid waste?				\boxtimes
18)	MA	NDATORY FINDINGS OF SIGNIFICANCE				
	a)	Does the project have the potential to degrade the quality of the environment, substantially reduce the habitat of a fish or wildlife species, cause a fish or wildlife population to drop below self-sustaining levels, threaten to eliminate a plant or animal community, substantially reduce the number or restrict the range of a rare or endangered plant or animal or eliminate important examples of the major periods of California history or prehistory?				\boxtimes
	b)	Does the project have the potential to achieve short-term environmental goals to the disadvantage of long-term environmental goals?				\boxtimes
	c)	Does the project have impacts that are individually limited, but cumulatively considerable? ("Cumulatively considerable" means that the incremental effects of a project are considerable when viewed in connection with the effects of past projects, the effects of other current project, and the effects of probable future projects.)				
	d)	Does the project have environmental effects which will cause substantial adverse effects on human beings, either directly or indirectly?			\boxtimes	

Note: Authority cited: Sections 21083, 21083.05, Public Resources Code. Reference: Section 65088.4, Gov. Code; Sections 21080, 21083.05, 21095, Pub. Resources Code; Eureka Citizens for Responsible Govt. v. City of Eureka (2007) 147 Cal.App.4th 357; Protect the Historic Amador Waterways v. Amador Water Agency (2004) 116 Cal.App.4th at 1109; San Franciscans Upholding the Downtown Plan v. City and County of San Francisco (2002) 102 Cal.App.4th 656.

EXPLANATION OF ISSUES

- 1) **AESTHETICS.** Would the project:
 - a) Have a substantial adverse effect on a scenic vista?

<u>Discussion of Effects</u>: The Policy Plan (General Plan) does not identify scenic vistas within the City. However, the Policy Plan (Policy CD1-5) requires all major require north-south streets be designed and redeveloped to feature views of the San Gabriel Mountain. The project site is not located on a major north-south street as identified in the Functional Roadway Classification Plan (Figure M-2) of the Mobility Element within the Policy Plan. Therefore, no adverse impacts are anticipated in relation to the project.

Mitigation: None required.

b) Substantially damage scenic resources, including, but not limited to, tress, rock outcroppings and historic buildings within a state scenic highway?

<u>Discussion of Effects</u>: The City of Ontario is served by three freeways: I-10, I-15, and SR-60. I-10 and SR-60 traverse the northern and central portion of the City, respectively, in an east—west direction. I-15 traverses the northeastern portion of the City in a north—south direction. These segments of I-10, I-15, and SR-60 have not been officially designated as scenic highways by the California Department of Transportation. In addition, the project site is not visible or adjacent to any highway. Therefore, it will not result in adverse environmental impacts.

Mitigation: None required.

c) Substantially degrade the existing visual character or quality of the site and its surroundings?

<u>Discussion of Effects</u>: The project would not degrade the existing visual character or quality of the site or its surroundings. The project site is located in an area that is characterized by industrial development and is surrounded by urban land uses.

The proposed project will substantially improve the visual quality of the area through development of the site with the two industrial buildings, landscaping and right-of-way improvements which will be consistent with the policies of the Community Design Element of the Policy Plan (General Plan) and zoning designations on the property, as well as with the industrial development in the surrounding area. Therefore, no adverse impacts are anticipated.

Mitigation: None required.

d) Create a new source of substantial light or glare that would adversely affect day or nighttime views in the area?

<u>Discussion of Effects</u>: New lighting will be introduced to the site with the development of the project. Pursuant to the requirements of the City's Development Code, project on-site lighting will be shielded, diffused or indirect, to avoid glare to pedestrians or motorists. In addition, lighting fixtures will be selected and located to confine the area of illumination to within the project site and minimize light spillage.

Site lighting plans will be subject to review by the Planning Department and Police Department prior to issuance of building permits (pursuant to the City's Building Security Ordinance). Therefore, no adverse impacts are anticipated.

Mitigation: None required.

- 2) AGRICULTURE AND FOREST RESOURCES. In determining whether impacts to agricultural resources are significant environmental effects, lead agencies may refer to the California Agricultural Land Evaluation and Site Assessment Model prepared by the California Department of Conservation as an optional model to use in assessing impacts on agriculture and farmland. In determining whether impacts to forest resources, including timberland, are significant environmental effects, lead agencies may refer to information compiled by the California Department of Forestry and Fire Protection regarding the state's inventory of forest land, including the Forest and Range Assessment Project and the Forest Legacy Assessment project; and forest carbon measurement methodology provided in Forest Protocols adopted by the California Air Resources Board. Would the project:
 - a) Convert Prime Farmland, Unique Farmland, or Farmland of Statewide Importance (Farmland), as shown on the maps prepared pursuant to the Farmland Mapping and Monitoring Program of the California Resources Agency, to non-agricultural use?

<u>Discussion of Effects</u>: The site is presently developed with a single-family residential home and 75 percent of the site has been used to farm strawberries and other tuber crops since 1936. The project site represents some of the remnant legal non-conforming properties in the immediate area that are zoned industrial with larger lots that are developed with single family homes with a portion of the site utilized for farming small crops. Although, a portion of the project site has been utilized for farming the site is identified as Developed Land on the map prepared by the California Resources Agency, pursuant to the Farmland Mapping and Monitoring Program. This property is not considered farmland of statewide importance and as a result, no adverse environmental impacts are anticipated.

Mitigation: None required.

b) Conflict with existing zoning for agricultural use, or a Williamson Act contract?

<u>Discussion of Effects</u>: The project site is not zoned for agricultural use. The project site zoned is (IG) General Industrial. The proposed project is consistent with the development standards and allowed land uses of the proposed zone. Furthermore, there is no Williamson Act contract in effect on the subject site. Therefore, no impacts to agricultural uses are anticipated, nor will there be any conflict with existing or Williamson Act contracts.

Mitigation: None required.

c) Conflict with existing zoning for, or cause rezoning of, forest land (as defined in Public Resources Code section 12220(g)), timberland (as defined by Public Resources Code section 4526), or timberland zoned Timberland Production (as defined by Government Code section 51104(g)?

<u>Discussion of Effects</u>: The project is zoned (IG) General Industrial. The proposed project is consistent with the Land Use Element (Figure LU-1) of the Policy Plan (General Plan) and the development standards and allowed land uses of the (IG) General Industrial zone. Therefore, no adverse impacts are anticipated.

Mitigation: None required.

d) Result in the loss of forest land or conversion of forest land to non-forest use?

<u>Discussion of Effects</u>: There is currently no land in the City of Ontario that qualifies as forest land as defined in Public Resources Code section 12220(g). Neither The Ontario Plan nor the City's Zoning Code provide designations for forest land. Consequently, the proposed project would not result in the loss or conversion of forest land.

Mitigation: None required.

e) Involve other changes in the existing environment, which, due to their location or nature, could individually or cumulatively result in loss of Farmland to non-agricultural use or conversion of forest land to non-forest use?

<u>Discussion of Effects</u>: The project site is currently zoned (IG) General Industrial and is not designated as Farmland. The site is presently developed with a single-family residential home and 75 percent of the site has been used to farm strawberries and other tuber crops since 1936. The project site represents some of the remnant legal non-conforming properties in the immediate area that are zoned industrial with larger lots that are developed with single family homes with a portion of the site utilized for farming small crops. Although, a portion of the project site has been utilized for farming the project site is not zoned for agricultural land uses and would therefore not result in the loss of significant Farmland to non-agricultural use.

Additionally, there is currently no land in the City of Ontario that qualifies as forest land as defined in Public Resources Code Section 12220(g). Neither The Ontario Plan nor the City's Zoning Code provide designations for forest land. Consequently, to the extent that the proposed project would result in changes to the existing environment, those changes would not impact forest land.

Mitigation Required: None required.

- 3) AIR QUALITY. Where available, the significance criteria established by the applicable air quality management or air pollution control district may be relied upon to make the following determinations. Would the project:
 - a) Conflict with or obstruct implementation of the applicable air quality plan?

<u>Discussion of Effects</u>: The project will not conflict with or obstruct implementation of any air quality plan. As noted in The Ontario Plan FEIR (Section 5.3), pollutant levels in the Ontario area already exceed Federal and State standards. To reduce pollutant levels, the City of Ontario is actively participating in efforts to enhance air quality by implementing Control Measures in the Air Quality Management Plan for local jurisdictions within the South Coast Air Basin.

The proposed project is consistent with The Ontario Plan, for which the EIR was prepared and impacts evaluated. Furthermore, the project is consistent with the City's participation in the Air Quality Management Plan and, because of the project's limited size and scope, will not conflict with or obstruct implementation of the plan. However, out of an abundance of caution, the project will use low emission fuel, use low VOC architectural coatings and implement an alternative transportation program (which may include incentives to participate in carpool or vanpool) as recommended by the South Coast Air Quality Management District's Air Quality modeling program.

Mitigation: None required.

b) Violate any air quality standard or contribute substantially to an existing or projected air quality violation?

<u>Discussion of Effects</u>: Short term air quality impacts will result from construction related activities associated with construction activity, such as excavation and grading, machinery and equipment emissions, vehicle emissions from construction employees, etc. The daily emissions of nitrogen oxides and particulates from resulting grading and vehicular emissions may exceed threshold levels of the South Coast Air Quality Management District (SCAQMD).

Mitigation: The following fugitive dust mitigation measures shall be required:

- i) Use of dust control during clearing, grading and construction. Fugitive dust generated during cleaning, grading, earth moving or excavation shall be controlled by regular watering, paving of construction roads, or other dust-preventative measures. If freshwater resources are too precious to waste on dust control, availability of brackish or reclaimed water sources shall be investigated. Soil disturbance shall be terminated when high winds (25 mph or greater) make dust control extremely difficult.
- ii) Minimization of construction interference with regional non-project traffic movement. Impacts shall be reduced to below a level of significance by the following mitigation measures:
 - (1) Scheduling receipt of construction materials to non-peak travel periods.
 - (2) Routing construction traffic through areas of least impact sensitivity.
 - (3) Limiting lane closures and detours to off-peak travel periods.
 - (4) Providing rideshare incentives for contractor and subcontractor personnel.
- iii) After clearing, grading or earth moving:
 - (1) Seed and water until plant cover is established;
 - (2) Spread soil binders;
 - (3) Form and maintain a crust on the surface through repeated soaking that will prevent dust pickup by wind; and
 - (4) Reduce "spill-over" effects by washing vehicles entering public roadways from dirt off road project areas, and washing/sweeping project access to public roadways on an adequate schedule.
- iv) Emissions control from on-site equipment through a routine, mandatory program of lowemission tune-ups.
- c) Result in a cumulatively considerable net increase of any criteria pollutant for which the project region is non-attainment under an applicable federal or state ambient air quality standard (including releasing emissions that exceed quantitative thresholds for ozone precursors)?

<u>Discussion of Effects</u>: The project will not result in a cumulatively considerable net increase of any criteria pollutant for which the region is in non-attainment under an applicable federal or state ambient air quality because of the limited size and scope of the project. Although no impacts are anticipated, the project will still comply with the air quality standards of the TOP FEIR and the SCAQMD resulting in impacts that are less than significant [please refer to Sections 3(a) and 3(b)].

Mitigation: None required.

d) Expose sensitive receptors to substantial pollutant concentrations?

<u>Discussion of Effects</u>: Sensitive receptors are defined as populations that are more susceptible to the effects of pollution than the population at large. The SCAQMD identifies the following as sensitive receptors: long-term health care facilities, rehabilitation centers, convalescent centers, retirement homes, residences, schools, playgrounds, child care centers, and athletic facilities. According to the SCAQMD, projects have the potential to create significant impacts if they are located within one-quarter mile of sensitive receptors and would emit toxic air contaminants identified in SCAQMD Rule 1401.

The project will not expose sensitive receptors to any increase in pollutant concentrations because there are no sensitive receptors located within close proximity of the project site. Further, there is limited potential for sensitive receptors to be located within close proximity of the site because the project site will be zoned (IG) General Industrial at the time of project approval. The types of uses that would potentially impact sensitive receptors would not be supported on the property pursuant to the Land Use Element (Figure LU-1) of the Policy Plan (General Plan) and zoning designations on the property. Therefore, no adverse impacts are anticipated.

Mitigation: None required.

e) Create objectionable odors affecting a substantial number of people?

<u>Discussion of Effects</u>: The uses proposed on the subject site, as well as those permitted within the (IG) General Industrial zoning district, do not create objectionable odors. Further, the project shall comply with the policies of the Ontario Municipal Code and the Policy Plan (General Plan). Therefore, no adverse impacts are anticipated.

Mitigation: None required.

- 4) **BIOLOGICAL RESOURCES.** Would the project:
 - a) Have a substantial adverse effect, either directly or through habitat modifications, on any species identified as a candidate, sensitive, or special status species in local or regional plans, policies, or regulations, or by the California Department of Fish and Game or U.S. Fish and Wildlife Service?

<u>Discussion of Effects</u>: The project site is located within an area that has not been identified as containing species identified as a candidate, sensitive, or special status species in local or regional plans, policies or regulations or by the California Department of Fish and Game or the U.S. Fish and Wildlife Service. Therefore, no adverse impacts are anticipated.

Mitigation: None required.

b) Have a substantial adverse effect on any riparian habitat or other sensitive natural community identified in local or regional plans, policies, regulations or by the California Department of Fish and Game or U.S. Fish and Wildlife Service?

<u>Discussion of Effects</u>: The site does not contain any riparian habitat or other sensitive natural community identified by the Department of Fish & Game or Fish & Wildlife Service. Therefore, no adverse environmental impacts are anticipated.

Mitigation: None required.

c) Have a substantial adverse effect on federally protected wetlands as defined by Section 404 of the Clean Water Act (including, but not limited to, marsh, vernal pool, coastal, etc.) through direct removal, filling, hydrological interruption, or other means?

<u>Discussion of Effects</u>: No wetland habitat is present on site. Therefore, project implementation would have no impact on these resources.

Mitigation: None required.

d) Interfere substantially with the movement of any native resident or migratory fish or wildlife species or with established native resident or migratory wildlife corridors, or impede the use of native wildlife nursery sites?

<u>Discussion of Effects</u>: The site is is bounded on all four sides by development. As a result, there are no wildlife corridors connecting this site to other areas. Therefore, no adverse environmental impacts are anticipated.

Mitigation: None required.

e) Conflict with any local policies or ordinances protecting biological resources, such as a tree preservation policy or ordinance?

<u>Discussion of Effects</u>: The City of Ontario does not have any ordinances protecting biological resources. Further, the site does not contain any mature trees necessitating the need for preservation. As a result, no adverse environmental impacts are anticipated.

Mitigation: None required.

f) Conflict with the provisions of an adopted Habitat Conservation Plan (HCP), Natural Community Conservation Plan (NCCP), or other approved local, regional, or state habitat conservation plan?

<u>Discussion of Effects</u>: The site is not part of an adopted HCP, NCCP or other approved habitat conservation plan. As a result, no adverse environmental impacts are anticipated.

Mitigation: None required.

- 5) **CULTURAL RESOURCES.** Would the project:
 - a) Cause a substantial adverse change in the significance of a historical resource as defined in Section 15064.5?

Discussion of Effects:

To facilitate the construction of 2 industrial warehouse buildings on site, the project proposes to demolish a one-story, single-family, 1,280 square foot residence built in 1936 in the Spanish Colonial/ Mediterranean Revival style. The demolition will also include a detached chicken coop, garage, and privy. The residence was identified as "eligible" for local landmark listing and was added to the local register of historic resources in 2003. On January 8, 2008, the Historic Preservation Subcommittee confirmed the historic status of "eligible" for local landmark listing and determined that the single-family residence met Tier III historic resource criteria as contained in the Ontario Development Code. However, the project site had not been evaluated for the National or California Registers.

On February 16-19, 2016, MIG's senior Archaeologist (Mr. Christopher W. Purtell, M.A., RPA) conducted a cultural resources assessment and MIG's architectural consultant Rincon Consultants, Inc. (Ms. Shannon Carmack) conducted a historic site evaluation of the Project Area to determine the potential impacts to cultural resources (including archaeological and historical resources) for the purpose of complying with the California Environmental Quality Act (CEQA) and the City of Ontario's cultural resource regulations and is attached to the report (Attachment A). The assessment included a cultural resources records search through the California Historical Resources Information System-South Central Costal Information Center at California State University, Fullerton (CHRIS-SCCIC), a land use history research, a site survey, historic site evaluation(s) that included the preparation of State of California Department of Parks and Recreation (DPR) 523 series Site Forms for the historic resource (residential house) identified within the Project Area and impact analyses.

The results of the historic site evaluation determined that the existing single-family residential building was not eligible for listing in the National or California Registers under any of the significance criteria. However, as previously mentioned, the single-family home has been determined to meet Tier III historic resource criteria as the resource possess a high level of integrity and embodies distinguishing architectural characteristics of the Spanish Colonial/ Mediterranean Revival style of architecture.

There are several policies in the Ontario Plan (TOP) and regulations in the Ontario Development Code which support and encourage preservation of historic resources. More specifically, TOP contains policies for the management of the City's Cultural Resources through the updating and maintenance of the City's historic sites and buildings inventory complied in the Ontario Register. In order to support the preservation goals and address development goals also identified in the TOP, the Ontario City Council adopted a tier system with standard criteria and procedures for evaluating the significance of historic or potentially historic resources threatened by major modifications or demolition through a regulatory process. The Ontario Development Code establishes criteria for Tier I, Tier II or Tier III historic resources, with Tier I and II being the most historically significant.

The tier system identifies those historic resources that have the highest preservation value in terms of their architectural and/or historical contribution to the City and establishes a method to evaluate the impacts of their loss in the case of major modification or demolition. Major modification or demolition should not occur for Tier I or Tier II historic resources and preservation and/or avoidance of such historical resources in order to prevent demolition is strongly encouraged. Whereas Tier III historic resources may be modified or demolished under certain circumstances with appropriate mitigation measures in place.

On January 27, 2010, environmental impacts were analyzed in an Environmental Impact Report (State Clearinghouse No. 2008101140) in conjunction with File No. PGPA06-001 adopted by City Council, whereas a statement of overriding considerations for demolition of Tier III historic resources was also adopted. Prior to demolition of the Tier III historic resource, those mitigation measures listed in said EIR and in Section 4.02.050, Certificate of Appropriateness the Ontario Development Code will be implemented. As such, the project has incorporated these required mitigation measures.

Mitigation: None required.

b) Cause a substantial adverse change in the significance of an archaeological resource pursuant to Section 15064.5?

<u>Discussion of Effects</u>: The Ontario Plan FEIR (Section 5.5) indicates no archeological sites or resources have been recorded in the City with the Archeological Information Center at San Bernardino County Museum. However, only about 10 percent of the City of Ontario has been adequately surveyed for prehistoric or historic archaeology. The single-family residence and accessory structures are located on the southern portion of the project site and measures approximately 310-feet east/west by 104-feet north/south. The remainder of the site is developed with non-prime farmland that has been used to grow strawberries and other tuber crops since 1936.

The 2016 MIG/Rincon Cultural Resource Assessment Report, as previously mentioned, surveyed and evaluated the project site for evidence of potential archaeological resources. The results of the cultural investigations indicated that there were no archaeological resources located within the Project Area and none were identified during the site survey. Therefore, the proposed project would result in no adverse change in the significance of an archaeological resource as defined in §15064.5. However, standard conditions have been imposed on the project that in the event of unanticipated archeological discoveries, construction activities will not continue or will moved to other parts of the project site and a qualified archaeologist shall be contacted to determine significance of these resources. If the find is discovered to be historical or unique archaeological resources, as defined in Section 15064.5 of the CEQA Guidelines, avoidance or other appropriate measures shall be implemented.

Mitigation: None required.

c) Directly or indirectly destroy a unique paleontological resource or site or unique geologic feature?

<u>Discussion of Effects</u>: The City of Ontario is underlain by deposits of Quaternary and Upper-Pleistocene sediments deposited during the Pliocene and early Pleistocene time, Quaternary Older Alluvial sediments may contain significant, nonrenewable, paleontological resources and are, therefore, considered to have high sensitivity at depths of 10 feet or more below ground surface. In addition, the Ontario Plan FEIR (Section 5.5) indicates that one paleontological resource has been discovered in the City. However, the project proposes excavation depths to be less than 10 feet. While no adverse impacts are anticipated, standard conditions have been imposed on the project that in the event of unanticipated paleontological resources are identified during excavation, construction activities will not continue or will moved to other parts of the project site and a qualified paleontologist shall be contacted to determine significance of these resources. If the find is determined to be significant, avoidance or other appropriate measures shall be implemented.

Mitigation: None required.

d) Disturb any human remains, including those interred outside of formal cemeteries?

<u>Discussion of Effects</u>: The proposed project is in an area that has been previously disturbed by development. No known religious or sacred sites exist within the project area. Thus, human remains are not expected to be encountered during any construction activities. However, in the unlikely event that human remains are discovered, existing regulations, including the California Public Resources Code Section 5097.98, would afford protection for human remains discovered during development activities. Furthermore, standard conditions have been imposed on the project that in the event of unanticipated discoveries of human remains are identified during excavation, construction activities, the area shall not be disturbed until any required investigation is completed by the County Coroner and/or Native American consultation has been completed, if deemed applicable.

Mitigation: None required.

e) Cause a substantial adverse change in the significance of a Tribal Cultural Resource as defined in Public Resources Code Section 21074?

<u>Discussion of Effects</u>: The proposed project is in an area that has been previously disturbed by development. Although, no known Tribal Cultural Resources exist within the project area, the Gabrieleno Band of Mission Indians-Kizh Nation through the AB52 Tribal Consultation process have requested the presence of a tribal monitor on-site during grading activities.

<u>Mitigation</u>: Prior to the issuance of a grading permit, the project applicant shall contact the Gabrieleno Band of Mission Indians-Kizh Nation and provide the tribe with written notification of the project's ground disturbing activities and provide the tribe an opportunity to have a tribal monitor on-site during these activities. A copy of the written notification shall be provided to the Planning Department prior to the issuance of the first grading permit.

6) **GEOLOGY & SOILS**. Would the project:

- a) Expose people or structures to potential substantial adverse effects, including the risk of loss, injury or death involving:
 - i) Rupture of a known earthquake fault, as delineated on the most recent Alquist-Priolo Earthquake Fault Zoning Map issued by the State Geologist for the area or based on other substantial evidence of a known fault? Refer to Division of Mines and Geology Special Publication 42.

<u>Discussion of Effects</u>: There are no active faults known on the site and the project site is located outside the Fault Rapture Hazard Zone (formerly Alquist-Priolo Zone). The Ontario Plan FEIR (Section 5.7/Figure 5.7-2) identifies eight active or potentially active fault zones near the City. Given that the closest fault zone is located more than ten miles from the project site, fault rupture within the project area is not likely. All development will comply with the Uniform Building Code seismic design standards to reduce geologic hazard susceptibility. Therefore, no adverse impacts are anticipated.

Mitigation: None required.

ii) Strong seismic ground shaking?

<u>Discussion of Effects</u>: There are no active faults known on the site and the project site is located outside the Fault Rapture Hazard Zone (formerly Alquist-Priolo Zone). The Land Use Plan (Figure LU-1) of the Policy Plan (General Plan) FEIR (Section 5.7/Figure 5.7-2) identifies eight active or potentially active fault zones near the City. The closest fault zone is located more than ten miles from the project site. The proximity of the site to the active faults will result in ground shaking during moderate to severe seismic events. All construction will be in compliance with the California Building Code, the Ontario Municipal Code, The Ontario Plan and all other ordinances adopted by the City related to construction and safety. Therefore, no adverse impacts are anticipated.

Mitigation: None required.

iii) Seismic-related ground failure, including liquefaction?

<u>Discussion of Effects</u>: As identified in the TOP FEIR (Section 5.7), groundwater saturation of sediments is required for earthquake induced liquefaction. In general, groundwater depths shallower than 10 feet to the surface can cause the highest liquefaction susceptibility. Depth to ground water at the project site during the winter months is estimated to be between 250 to 450 feet below ground surface. Therefore, the liquefaction potential within the project area is minimal. Implementation of The Ontario Plan strategies, Uniform Building Code and Ontario Municipal code would reduce impacts to a less than significant level.

Mitigation: None required.

iv) Landslides?

<u>Discussion of Effects</u>: The project would not expose people or structures to potential adverse effects, including the risk of loss, injury, or death involving landslides because the relatively flat topography of the project site (less than 2 percent slope across the City) makes the chance of landslides remote. Implementation of The Ontario Plan strategies, Uniform Building Code and Ontario Municipal Code would reduce impacts to a less than significant level.

Mitigation: None required.

b) Result in substantial soil erosion or the loss of topsoil?

<u>Discussion of Effects</u>: The project will not result in significant soil erosion or loss of topsoil because of the previously disturbed and developed nature of the project site and the limited size and scope of the project. Grading increases the potential for erosion by removing protective vegetation, changing natural drainage patterns, and constructing slopes. However, compliance with the California Building Code and review of grading plans by the City Engineer will ensure no significant impacts will occur. In addition, the City requires an erosion/dust control plan for projects located within this area. Implementation of a NPDES program, the Environmental Resource Element of the Policy Plan (General Plan) strategies, Uniform Building Code and Ontario Municipal code would reduce impacts to a less than significant level.

Mitigation: The following mitigation measures shall be implemented:

- Prior to issuance of grading permits, the applicant shall submit an erosion control plan to reduce wind erosion impacts.
- ii) Fugitive dust generated during cleaning, grading, earth moving or excavation should be controlled by regular watering, paving of construction roads, or other dust-preventative measures.
- iii) After clearing, grading, or earth moving:
 - (1) Seed and water until plant cover is established;
 - (2) Spread soil binders;
 - (3) Form and maintain a crust on the surface through repeated soaking that will prevent dust pickup by wind; and
 - (4) Sweep streets if silt is carried to adjacent public thoroughfares.
- iv) Obtain authorization to discharge storm water under an NPDES construction storm water permit and pay appropriate fees.
- c) Be located on a geologic unit or soil that is unstable, or that would become unstable as a result of the project, and potentially result in on- or off-site landslide, lateral spreading, subsidence, liquefaction or collapse?

<u>Discussion of Effects</u>: The project would not result in the location of development on a geologic unit or soil that is unstable, or that would become unstable because as previously discussed, the potential for liquefaction and landslides associated with the project is less than significant. The Ontario Plan FEIR (Section 5.7) indicates that subsidence is generally associated with large decreases or withdrawals of water from the aquifer. The project would not withdraw water from the existing aquifer. Further, implementation of The Ontario Plan strategies, Uniform Building Code and Ontario Municipal code would reduce impacts to a less than significant level.

Mitigation: None required.

d) Be located on expansive soil, as defined in Table 18-1-B of the Uniform Building Code (1994), creating substantial risks to life or property?

<u>Discussion of Effects</u>: The majority of Ontario, including the project site, is located on alluvial soil deposits. These types of soils are not considered to be expansive. Therefore, no adverse impacts are anticipated.

Mitigation: None required.

e) Have soils incapable of adequately supporting the use of septic tanks or alternative wastewater disposal systems where sewers are not available for the disposal of wastewater?

<u>Discussion of Effects</u>: The area is served by the local sewer system and the use of alternative systems is not necessary. There will be no impact to the sewage system.

Mitigation: None required.

- 7) **GREENHOUSE GAS EMISSIONS.** Would the project:
 - a) Generate greenhouse gas emissions, either directly or indirectly, that may have a significant impact on the environment?

Discussion of Effects: The impact of buildout of The Ontario Plan on the environment due to the emission of greenhouse gases ("GHGs") was analyzed in the Environmental Impact Report ("EIR") for the Policy Plan (General Plan). According to the EIR, this impact would be significant and unavoidable. (Re-circulated Portions of the Ontario Plan Draft Environmental Impact Report, p. 2-118.) This EIR was certified by the City on January 27, 2010, at which time a statement of overriding considerations was also adopted for The Ontario Plan's significant and unavoidable impacts, including that concerning the emission of greenhouse gases.

Pursuant to Public Resources Code section 21083.3, this impact need not be analyzed further, because (1) the proposed project would result in an impact that was previously analyzed in The Ontario Plan EIR, which was certified by the City; (2) the proposed project would not result in any greenhouse gas impacts that were not addressed in The Ontario Plan EIR; (3) the proposed project is consistent with The Ontario Plan.

As part of the City's certification of The Ontario Plan EIR and its adoption of The Ontario Plan, the City adopted mitigation measures 6-1 through 6-6 with regard to the significant and unavoidable impact relating to GHG emissions. These mitigation measures, in summary, required:

- MM 6-1. The City is required to prepare a Climate Action Plan (CAP).
- MM 6-2. The City is required to consider for inclusion in the CAP a list of emission reduction measures.
- MM 6-3. The City is required to amend its Municipal Code to incorporate a list of emission reduction concepts.
- MM 6-4. The City is required to consider the emission reduction measures and concepts contained in MMs 6-2 and 6-3 when reviewing new development prior to adoption of the CAP.
- MM 6-5. The City is required to evaluate new development for consistency with the Sustainable Communities Strategy, upon adoption by the Southern California Association of Governments.
- MM 6-6. The City is required to participate in San Bernardino County's Green Valley Initiative.

While Public Resources Code section 21083.3 requires that relevant mitigation measures from a General Plan EIR be imposed on a project that is invoking that section's limited exemption from CEQA, these mitigation measures impose obligations on the City, not applicants, and hence are not directly relevant. However, the mitigation proposed below carries out, on a project-level, the

intent of The Ontario Plan's mitigation on this subject.

The City of Ontario adopted a Climate Action Plan (CAP) and associated Greenhouse Gas Emissions CEQA Thresholds and Screening Tables on December 16, 2014. The CAP establishes a method for Projects within the City, which require a discretionary action, to determine the potential significance of GHG emissions associated with the discretionary approvals.

The City of Ontario has adopted a threshold of significance for GHG emissions. A screening threshold of 3,000 MTC02e per year for small land uses was established, and is used to determine whether a project requires additional analysis.

In determining this level of emissions, the City used the database of projects kept by the Governor's Office of Planning and Research (OPR). The analysis of the 728 projects within the sample population combined commercial, residential, and mixed use projects. Emissions from each of these projects were calculated by SCAQMD to provide a consistent method of emissions calculations across the sample population, further reducing potential errors in the statistical analysis. In calculating the emissions from projects within the sample population, construction period GHG emissions were amortized over 30-years (the assumed average economic life of a development project).

- Energy efficiency of at least 5 percent greater than 2010 Title 24 requirements, and
- Water conservation measures that matches the California Green Building Code in effect as of January 2011.

As such, if a project would emit GHGs less than 3,000 MTC02e per year, the project is not considered a substantial GHG emitter, and the GHG impact is less than significant, requiring no additional analysis and no mitigation. On the other hand, if a project would emit GHGs in excess of 3,000 MTC02e per year, then the project could be considered a substantial GHG emitter, requiring additional analysis and potential mitigation.

A GHG Analysis (prepared by Rincon Consultants, Inc., dated June 6, 2016) was prepared for the proposed project, and is available for review in the Planning Department's project file. The GHG Analysis utilized the latest version of the California Emissions Estimator Model (CalEEMod) v2013.2.2. The January to September CalEEMod was employed to quantify GHG emissions for this Project. The CalEEMod model includes GHG emissions from construction, area, energy, mobile, waste, and water source categories.

The annual GHG emissions associated with the operation of the proposed Project are estimated to be 948 MT of C02e per year, as summarized in the GHG Analysis. Direct and indirect operational emissions associated with the Project are compared with the City's threshold of significance (3,000 MTC02e per year). As shown in the GHG Analysis, the proposed Project would result in a less than significant impact with respect to GHG emissions.

The City has reviewed the emission reduction measures and concepts in The Ontario Plan EIR's MM 6-2 and 6-3, and the results of the GHG Analysis submitted with the Project, and has determined that the following actions apply and shall be undertaken by the applicant in connection with the project:

Mitigation Required: The following mitigation measures shall be required:

- Evaluate existing landscaping and options to convert reflective and impervious surfaces to landscaping, and install or replace vegetation with drought-tolerant, low-maintenance native species or edible landscaping that can also provide shade and reduce heat-island effects;
- ii) Require all new landscaping irrigation systems installed to be automated, high-efficient irrigation systems to reduce water use and require use of bubbler irrigation; low-angle, low-flow spray heads; or moisture sensors;
- iii) Reduce heat gain from pavement and other similar hardscaping;
- iv) Pursuant to the City's CAP, the project will be required to implement the following design features:
 - (1) Energy efficiency of at least 5 percent greater than 2010 Title 24 requirements, and

- (2) Water conservation measures that matches the California Green Building Code in effect as of January 2011.
- b) Conflict with an applicable plan, policy or regulation adopted for the purpose of reducing the emissions of greenhouse gases?

Discussion of Effects: The proposed project is consistent with The Ontario Plan Goal ER 4 of improving air quality by, among other things, implementation of Policy ER4-3, regarding the reduction of greenhouse gas emissions in accordance with regional, state and federal regulations. In addition, the proposed project is consistent with the policies outlined in Section 5.6.4 of the Environmental Impact Report for The Ontario Plan, which aims to reduce the City's contribution of greenhouse gas emissions at build-out by fifteen (15%), because the project is upholding the applicable City's adopted mitigation measures as represented in 6-1 through 6-6. Therefore, the proposed project does not conflict with an applicable plan, policy or regulation adopted for the purpose of reducing emissions of greenhouse gases.

Mitigation Required: None required.

- 8) HAZARDS & HAZARDOUS MATERIALS. Would the project:
 - a) Create a significant hazard to the public or the environment through the routine transport, use or disposal of hazardous materials?

<u>Discussion of Effects</u>: The project is not anticipated to involve the transport, use or disposal of hazardous materials during either construction or project implementation. Therefore, no adverse impacts are anticipated. However, in the unlikely event of an accident, implementation of the strategies included in The Ontario Plan will decrease the potential for health and safety risks from hazardous materials to a less than significant impact.

Mitigation: None required.

b) Create a significant hazard to the public or the environment through reasonably foreseeable upset and accident conditions involving the release of hazardous materials into the environment?

<u>Discussion of Effects</u>: The proposed project does not include the use of hazardous materials or volatile fuels. In addition, there are no known stationary commercial or industrial land uses within close proximity to the subject site, which use/store hazardous materials to the extent that they would pose a significant hazard to visitors/occupants to the subject site, in the event of an upset condition resulting in the release of a hazardous material.

Mitigation: None required

c) Emit hazardous emissions or handle hazardous or acutely hazardous materials, substances or waste within one-quarter mile of an existing or proposed school?

<u>Discussion of Effects</u>: The proposed project does not include the use, emissions or handling of hazardous or acutely hazardous materials, substances or waste. Therefore, no impacts are anticipated.

Mitigation: None required.

d) Be located on a site which is included on a list of hazardous materials sites compiled pursuant to Government Code Section 65962.5 and, as a result, would it create a significant hazard to the public or the environment?

<u>Discussion of Effects</u>: The proposed project site is not listed on the hazardous materials site compiled pursuant to Government Code Section 65962.5. Therefore, the project would not create a hazard to the public or the environment and no impact is anticipated.

Mitigation: None required.

e) For a project located within the safety zone of the airport land use compatibility plan for ONT or Chino Airports, would the project result in a safety hazard for people residing or working in the project area? <u>Discussion of Effects</u>: The entire City is located within the Airport Influence Area (AIA) of ONT and the location of the Safety Impact Zones are reflected in Policy Map 2-2 of the ONT ALUCP. The project site is located outside the ONT Safety Zones. The Chino Airport Influence Area is confined to areas of the City south of Schaefer Avenue and west of Haven Avenue to the southern boundaries. The project site is located outside of the Chino Airport Influence Area. The proposed project is consistent with the policies and criteria of the ONT ALUCP, and, therefore, would not result in a safety hazard for people residing or working in the project area. Consequently, no impacts are anticipated.

Mitigation: None required.

f) For a project within the vicinity of a private airstrip, would the project result in a safety hazard for people residing or working in the project area?

<u>Discussion of Effects</u>: The project site is not located within the vicinity of a private airstrip. Therefore, no impacts are anticipated.

Mitigation: None required.

g) Impair implementation of or physically interfere with an adopted emergency response plan or emergency evacuation plan?

<u>Discussion of Effects</u>: The City's Safety Element, as contained within The Ontario Plan, includes policies and procedures to be administered in the event of a disaster. The Ontario Plan seeks interdepartmental and inter-jurisdictional coordination and collaboration to be prepared for, respond to and recover from every day and disaster emergencies. In addition, the project will comply with the requirements of the Ontario Fire Department and all City requirements for fire and other emergency access. Because the project is required to comply with all applicable City codes, any impacts would be reduced to a less than significant level.

Mitigation: None required.

h) Expose people or structures to a significant risk of loss, injury or death involving wildland fires, including where wildlands are adjacent to urbanized areas or where residences are intermixed with wildlands?

<u>Discussion of Effects</u>: The project site is not located in or near wildlands. Therefore, no impacts are anticipated.

Mitigation: None required.

- 9) HYDROLOGY & WATER QUALITY. Would the project:
 - a) Violate any other water quality standards or waste discharge requirements or potential for discharge of storm water pollutants from areas of material storage, vehicle or equipment fueling, vehicle or equipment maintenance (including washing), waste handling, hazardous materials handling or storage, delivery areas or loading docks, or other outdoor work areas?

<u>Discussion of Effects</u>: The project site is served by City water and sewer service and will not affect water quality standards or waste discharge requirements. Discharge of storm water pollutants from areas of materials storage, vehicle or equipment fueling, vehicle or equipment maintenance (including washing, waste handling, hazardous materials handling or storage, delivery areas or loading docks, or other outdoor work) areas could result in a temporary increase in the amount of suspended solids, trash and debris, oil and grease, organic compounds, pesticides, nutrients, heavy metals and bacteria pathogens in surface flows during a concurrent storm event, thus resulting in surface water quality impacts. The site is required to comply with the statewide National Pollutant Discharge Elimination System (NPDES) General Industrial Activities Stormwater Permit, the San Bernardino County Area-Wide Urban Runoff Permit (MS4 permit) and the City of Ontario's Municipal Code (Title 6, Chapter 6 (Stormwater Drainage System)). This would reduce any impacts to below a level of significance.

Mitigation: None required.

b) Substantially deplete groundwater supplies or interfere substantially with groundwater recharge such that there would be a net deficit in aquifer volume or a lowering of the local

groundwater table level (e.g., the production rate of pre-existing nearby wells would drop to a level which would not support existing land uses or planned uses for which permits have been granted)?

<u>Discussion of Effects</u>: No increases in the current amount of water flow to the project site are anticipated, and the proposed project will not deplete groundwater supplies, nor will it interfere with recharge. The water use associated with the proposed use of the property will be negligible. The development of the site will require the grading of the site and excavation is expected to be less than ten feet and would not affect the existing aquifer, estimated to be about 230 to 250 feet below the ground surface. No adverse impacts are anticipated.

Mitigation: None required.

c) Substantially alter the existing drainage pattern of the site or area, including through the alteration of the course of a stream or river, in a manner which would result in substantial erosion or siltation on- or off-site or volume of storm water runoff to cause environmental harm or potential for significant increases in erosion of the project site or surrounding areas?

<u>Discussion of Effects</u>: It is not anticipated that the project would alter the drainage pattern of the site or area, in a manner that would result in erosion, siltation or flooding on-or-off site nor will the proposed project increase the erosion of the subject site or surrounding areas. The existing drainage pattern of the project site will not be altered and it will have no significant impact on downstream hydrology. Stormwater generated by the project will be discharged in compliance with the statewide NPDES General Construction Activities Stormwater Permit and San Bernardino County MS4 permit requirements. With the full implementation of a Storm Water Pollution Prevention Plan developed in compliance with the General Construction Activities Permit requirements, the Best Management Practices included in the SWPPP, and a stormwater monitoring program would reduce any impacts to below a level of significance. No streams or streambeds are present on the site. No changes in erosion off-site are anticipated.

Mitigation: None required.

d) Substantially alter the existing drainage pattern of the site or area, including through the alteration of the course of a stream or river, or substantially increase the rate or amount of surface runoff in a manner that would result in flooding on- or off-site or potential for significant changes in the flow velocity or volume of storm water runoff to cause environmental harm?

<u>Discussion of Effects</u>: The proposed project is not anticipated to increase the flow velocity or volume of storm water runoff to cause environmental harm from the site and will not create a burden on existing infrastructure. Furthermore, with the implementation of an approved Water Quality Management Plan developed for the site, in compliance with the San Bernardino County MS4 Permit requirements, stormwater runoff volume shall be reduced to below a level of significance.

Mitigation: None required.

e) Create or contribute runoff water which would exceed the capacity of existing or planned storm water drainage systems or provide substantial additional sources of polluted runoff (a&b) during construction and/or post-construction activity?

<u>Discussion of Effects</u>: It is not anticipated that the project would create or contribute runoff water that would exceed the capacity of existing or planned stormwater drainage systems or create or contribute stormwater runoff pollutants during construction and/or post-construction activity. Pursuant to the requirements of The Ontario Plan, the City's Development Code, and the San Bernardino County MS4 Permit's "Water Quality Management Plan" (WQMP), individual developments must provide site drainage and WQMP plans according to guidelines established by the City's Engineering Department. If master drainage facilities are not in place at the time of project development, then standard engineering practices for controlling post-development runoff may be required, which could include the construction of on-site storm water detention and/or retention/infiltration facilities. Therefore, no impacts are anticipated.

Mitigation: None required.

f) Otherwise substantially degrade water quality or potential for discharge of storm water to affect the beneficial uses of receiving water?

<u>Discussion of Effects</u>: Activities associated with the construction period, could result in a temporary increase in the amount of suspended solids in surface flows during a concurrent storm event, thus resulting in surface water quality impacts. The site is required to comply with the statewide NPDES General Construction Permit and the City of Ontario's Municipal Code (Title 6, Chapter 6 (Stormwater Drainage System)) to minimize water pollution. Thus it is anticipated that there is no potential for discharges of stormwater during construction that will affect the beneficial uses of the receiving waters. However, with the General Construction Permit requirement and implementation of the policies in The Ontario Plan, any impacts associated with the project would be less than significant.

Mitigation: None required.

g) Place housing within a 100-year flood hazard area as mapped on a federal Flood Hazard Boundary or Flood Insurance Rate Map or other flood hazard delineation map?

<u>Discussion of Effects</u>: The project site is not located within a 100-year flood hazard area as mapped on a Federal Flood Hazard Boundary or Flood Insurance Rate Map or other flood hazard delineation map. Therefore, no impacts are anticipated.

Mitigation: None required.

h) Place within a 100-year flood hazard area, structures that would impede or redirect flood flows?

<u>Discussion of Effects</u>: As identified in the Safety Element (Exhibit S-2) of the Policy Plan (General Plan), the site lies outside of the 100-year flood hazard area. Therefore, no adverse impacts are anticipated.

Mitigation: None required.

i) Expose people or structures to a significant risk of loss, injury or death involving flooding, including flooding as a result of the failure of a levee or dam?

<u>Discussion of Effects</u>: As identified in the Safety Element (Exhibit S-2) of The Ontario Plan, the site lies outside of the 100-year flood hazard area. No levees or dams are located near the project site. Therefore, no adverse impacts are anticipated.

Mitigation: None required.

j) Expose people or structures to inundation by seiche, tsunami or mudflow?

<u>Discussion of Effects</u>: There are no lakes or substantial reservoirs near the project site; therefore, impacts from seiche are not anticipated. The City of Ontario has relatively flat topography, less than two percent across the City, and the chance of mudflow is remote. Therefore, no impacts are anticipated.

Mitigation: None required.

10) **LAND USE & PLANNING.** Would the project:

a) Physically divide an established community?

<u>Discussion of Effects</u>: The project site is located in an area that is currently developed with urban land uses. This project will be of similar design and size to surrounding development. The project will become a part of the larger Industrial community. No adverse impacts are anticipated.

Mitigation: None required.

b) Conflict with applicable land use plan, policy or regulation of agencies with jurisdiction over the project (including, but not limited to general plan, airport land use compatibility plan, specific plan, or development code) adopted for the purpose of avoiding or mitigation an environmental effect?

Discussion of Effects: The proposed project is consistent with The Ontario Plan and does not

interfere with any policies for environmental protection. As such, no impacts are anticipated.

Mitigation: None required.

c) Conflict with any applicable habitat conservation plan or natural community conservation plan?

<u>Discussion of Effects</u>: There are no adopted habitat conservation plans in the project area. As such no conflicts or impacts are anticipated.

Mitigation: None required.

11) MINERAL RESOURCES. Would the project:

a) Result in the loss of availability of a known mineral resource that would be of value to the region and the residents of the state?

<u>Discussion of Effects</u>: The project site is located within a mostly developed area surrounded by urban land uses. There are no known mineral resources in the area. Therefore, no impacts are anticipated.

Mitigation: None required.

b) Result in the loss of availability of a locally important mineral resource recovery site delineated on a local general plan, specific plan or other land use plan?

<u>Discussion of Effects</u>: There are no known mineral resources in the area. No impacts are anticipated.

Mitigation: None required.

- 12) NOISE. Would the project result in:
 - a) Exposure of persons to or generation of noise levels in excess of standards established in the local general plan or noise ordinance, or applicable standards of other agencies?

<u>Discussion of Effects</u>: The project will not expose people to or generate noise levels in excess of standards as established in The Ontario Plan FEIR (Section 5.12). No additional analysis will be required at the time of site development review.

Mitigation: None required.

b) Exposure of persons to or generation of excessive groundborne vibration or groundborne noise levels?

<u>Discussion of Effects</u>: The uses associated with this project normally do not induce groundborne vibrations. As such, no impacts are anticipated.

Mitigation: None required.

c) A substantial permanent increase in ambient noise levels in the project vicinity above levels existing without the project?

<u>Discussion of Effects</u>: The project will not be a significant noise generator and will not cause a substantial permanent increase in ambient noise levels because of the limited size and scope of the project. Moreover, the proposed use will be required to operate within the noise levels permitted for commercial development, pursuant to City of Ontario Development Code. Therefore, no increases in noise levels within the vicinity of the project are anticipated.

Mitigation: None required.

d) A substantial temporary or periodic increase in ambient noise levels in the project vicinity above levels existing without the project?

<u>Discussion of Effects</u>: Temporary construction activities will minimally impact ambient noise levels. All construction machinery will be maintained according to industry standards to help minimize the impacts. Normal activities associated with the project are unlikely to increase ambient noise levels.

Mitigation: None required.

e) For a project located within the noise impact zones of the airport land use compatibility plan for ONT and Chino Airports, would the project expose people residing or working in the project area to excessive noise levels?

<u>Discussion of Effects</u>: The entire City is located within the Airport Influence Area (AIA) of ONT and the location of the Noise Impact Zones are reflected in Policy Map 2-3 of the ONT ALUCP. The project site is located within the 60 – 65 dB Noise Impact Zone and industrial lands uses are a compatible use within the zone. The Chino Airport influence area is confined to areas of the City south of Schaefer Avenue and west of Haven Avenue to the southern boundaries and the project site is located outside of the Chino Airport AIA. The proposed project is consistent with the policies and criteria of the ONT ALUCP, and, therefore, would not result in exposing people residing or working in the area to excessive airport noise levels. Consequently, no impacts are anticipated.

Mitigation: None required.

f) For a project within the vicinity of a private airstrip, would the project expose people residing or working in the project area to excessive noise levels?

<u>Discussion of Effects</u>: The project site is not located within the vicinity of a private airstrip. Therefore, no impacts are anticipated.

Mitigation: None required.

13) **POPULATION & HOUSING.** Would the project:

a) Induce substantial population growth in an area, either directly (for example, by proposing new homes and businesses) or indirectly (for example, through extension of road or other infrastructure)?

<u>Discussion of Effects</u>: The project is located in a developed area and will not induce population growth. Therefore, no impacts are anticipated

Mitigation: None required.

b) Displace substantial numbers of existing housing, necessitating the construction of replacement housing elsewhere?

<u>Discussion of Effects</u>: The site is presently developed with a single-family residential home and 75 percent of the site has been used to farm strawberries and other tuber crops since 1936. The project site represents some of the remnant legal non-conforming properties in the immediate area that are zoned industrial with larger lots that are developed with single family homes with a portion of the site utilized for farming small crops. Although, there is a single-family home currently present on site, the removal of one unit is not considered substantial displacement that would warrant replacement housing. Therefore, no impacts are anticipated.

Mitigation: None required.

c) Displace substantial numbers of people, necessitating the construction of replacement housing elsewhere?

<u>Discussion of Effects</u>: The site is presently developed with a single-family residential home and 75 percent of the site has been used to farm strawberries and other tuber crops since 1936. The project site represents some of the remnant legal non-conforming properties in the immediate area that are zoned industrial with larger lots that are developed with single family homes with a portion of the site utilized for farming small crops. Although, there is a single-family home currently present on site, the removal of one unit would not generate the substantial displacement of people that would warrant replacement housing. Therefore, no impacts are anticipated.

Mitigation: None required.

14) PUBLIC SERVICES. Would the project:

 Result in substantial adverse physical impacts associated with the provision of new or physically altered governmental facilities, need for new or physically altered governmental facilities, the construction of which could cause significant environmental impacts, in order to maintain acceptable service ratios, response times or other performance objectives for any of the public services:

i) Fire protection?

<u>Discussion of Effects</u>: The site is in a developed area currently served by the Ontario Fire Department. The project will not require the construction of any new facilities or alteration of any existing facilities or cause a decline in the levels of service, which could cause the need to construct new facilities. No impacts are anticipated.

Mitigation: None required.

ii) Police protection?

<u>Discussion of Effects</u>: The site is in a developed area, currently served by the Ontario Police Department. The project will not require the construction of any new facilities or alteration of any existing facilities or cause a decline in the levels of service, which could cause the need to construct new facilities. No impacts are anticipated.

Mitigation: None required.

iii) Schools?

<u>Discussion of Effects</u>: The project will be required to pay school fees as prescribed by state law prior to the issuance of building permits. No impacts are anticipated.

Mitigation: None required.

iv) Parks?

<u>Discussion of Effects</u>: The site is in a developed area, currently served by the City of Ontario. The project will not require the construction of any new facilities or alteration of any existing facilities or cause a decline in the levels of service, which could cause the need to construct new facilities. No impacts are anticipated.

Mitigation: None required.

v) Other public facilities?

<u>Discussion of Effects</u>: The site is in a developed area, currently served by the City of Ontario. The project will not require the construction of any new facilities or alteration of any existing facilities or cause a decline in the levels of service, which could cause the need to construct new facilities. No impacts are anticipated.

Mitigation: None required.

15) **RECREATION.** Would the project:

a) Increase the use of existing neighborhood and regional parks or other recreational facilities such that substantial physical deterioration of the facility would occur or be accelerated?

<u>Discussion of Effects</u>: This project is not proposing any significant new housing or large employment generator that would cause an increase in the use of neighborhood parks or other recreational facilities. No impacts are anticipated.

Mitigation: None required.

b) Does the project include recreational facilities or require the construction or expansion of recreational facilities that have an adverse physical effect on the environment?

<u>Discussion of Effects</u>: This project is not proposing any new significant housing or large employment generator that would require the construction of neighborhood parks or other recreational facilities. No impacts are anticipated.

Mitigation: None required.

16) TRANSPORTATION/TRAFFIC. Would the project:

a) Conflict with an applicable plan, ordinance or policy establishing measures of effectiveness

for the performance of the circulation system, taking into account all modes of transportation including mass transit and non-motorized travel and relevant components of the circulation system, including but not limited?

<u>Discussion of Effects:</u> The project is in an area that is mostly developed with all street improvements existing. The number of vehicle trips per day is not expected to be increased significantly. Therefore, the project will not create a substantial increase in the number of vehicle trips, traffic volume or congestion at intersections. Less than significant impacts are anticipated.

Mitigation: None required.

b) Conflict with an applicable congestion management program, including, but not limited to, level of service standard and travel demand measures, or other standards established by the county congestion management agency for designated roads or highways?

<u>Discussion of Effects</u>: The project is in an area that is mostly developed with the majority of surrounding street improvements existing. The existing right-of-way along Magnolia Avenue and State Street will be improved to include street widening, curb, gutter, sidewalk, parkway and street lighting and traffic signs. The project will not conflict with an applicable congestion management program or negatively impact the level of service standards on adjacent arterials, as the amount of trips to be generated are minimal in comparison to existing capacity in the congestion management program. Less than significant impacts are anticipated.

Mitigation: None required.

c) Result in a change in air traffic patterns, including either an increase in traffic levels or a change in location that results in substantial safety risks?

<u>Discussion of Effects</u>: The project will not create a substantial safety risk or interfere with air traffic patterns at Ontario International Airport as the proposed 40 foot building height is below FAA-imposed 200 foot height restriction. No impacts are anticipated.

Mitigation: None required.

d) Substantially increase hazards due to a design feature (e.g., sharp curves or dangerous intersections) or incompatible uses (e.g., farm equipment)?

<u>Discussion of Effects</u>: The site is presently developed with a single-family residential home and 75 percent of the site has been used to farm strawberries and other tuber crops since 1936. The proposed project includes right-of-way improvements that include curb, gutter, sidewalk, street widening, parkway improvements, and street lighting that will improve the existing conditions of the project site and surrounding area. The project will, therefore, not create a substantial increase in hazards due to a design feature. No impacts are anticipated.

Mitigation: None required.

e) Result in inadequate emergency access?

<u>Discussion of Effects</u>: The project will be designed to provide access for all emergency vehicles and will therefore not create an inadequate emergency access. No impacts are anticipated.

Mitigation: None required.

f) Result in inadequate parking capacity?

<u>Discussion of Effects</u>: The project is required to meet parking standards established by the Ontario Development Code and will therefore not create an inadequate parking capacity. No impacts are anticipated.

Mitigation: None required.

g) Conflict with adopted policies, plans, or programs supporting alternative transportation (e.g., bus turnouts, bicycle racks)?

<u>Discussion of Effects</u>: The project does not conflict with any transportation policies, plans or programs. Therefore, no impacts are anticipated.

Mitigation: None required.

17) **UTILITIES AND SERVICE SYSTEMS**. Would the project:

a) Exceed wastewater treatment requirements of the applicable Regional Water Quality Control Board?

<u>Discussion of Effects</u>: The proposed project is served by the City of Ontario sewer system, which has waste treated by the Inland Empire Utilities Agency at the RP-1 (or RP-5) treatment plant. The project is required to meet the requirements of the Ontario Engineering Department regarding wastewater. No impacts are anticipated.

Mitigation: None required.

b) Require or result in the construction of new water or wastewater treatment facilities or expansion of existing facilities, the construction of which could cause significant environmental effects?

<u>Discussion of Effects</u>: The proposed project is served by the City of Ontario sewer system and which has waste treated by the Inland Empire Utilities Agency at the RP-1 (or RP-5) treatment plant. RP-1 (or RP-5) is not at capacity and this project will not cause RP-1 (or RP-5) to exceed capacity. The project will therefore not require the construction of new wastewater treatment facilities, or the expansion of existing facilities. No impacts are anticipated.

Mitigation: None required.

c) Require or result in the construction of new storm water drainage facilities or expansion of existing facilities, the construction of which could cause significant environmental effects?

<u>Discussion of Effects</u>: The proposed project is served by the City of Ontario. The project is required to meet the requirements of the Ontario Engineering Department regarding storm drain facilities. No impacts are anticipated.

Mitigation: None required.

d) Have sufficient water supplies available to serve the project from existing entitlements and resources, or are new or expanded entitlements needed? In making this determination, the City shall consider whether the project is subject to the water supply assessment requirements of Water Code Section 10910, et seq. (SB 610), and the requirements of Government Code Section 664737 (SB 221).

<u>Discussion of Effects</u>: The project is served by the City of Ontario water system. There is currently a sufficient water supply available to the City of Ontario to serve this project. No impacts are anticipated.

Mitigation: None required.

e) Result in a determination by the wastewater treatment provider that serves or may serve the project that it has adequate capacity to serve the project's projected demand in addition to the provider's existing commitments?

<u>Discussion of Effects</u>: The proposed project is served by the City of Ontario sewer system, which has waste treated by the Inland Empire Utilities Agency at the RP-1 (or RP-5) treatment plant. RP-1 (or RP-5) is not at capacity and this project will not cause RP-1 (or RP-5) to exceed capacity. No impacts are anticipated.

Mitigation: None required.

f) Be served by a landfill with sufficient permitted capacity to accommodate the project's solid waste disposal needs?

<u>Discussion of Effects</u>: City of Ontario serves the proposed project. Currently, the City of Ontario contracts with a waste disposal company that transports trash to a landfill with sufficient capacity to handle the City's solid waste disposal needs. No impacts are anticipated.

Mitigation: None required.

g) Comply with federal, state, and local statutes and regulations related to solid waste?

<u>Discussion of Effects</u>: This project complies with federal, state, and local statues and regulations regarding solid waste. Therefore, no impacts are anticipated.

Mitigation: None required.

18) MANDATORY FINDINGS OF SIGNIFICANCE

Does the project have the potential to degrade the quality of the environment, substantially reduce the habitat or a fish or wildlife species, cause a fish or wildlife population to drop below self-sustaining levels, threaten to eliminate a plant or animal community, reduce the number or restrict the range of a rare or endangered plant or animal or eliminate important examples of the major periods of California history or prehistory?

<u>Discussion of Effects</u>: The proposed project does not have the potential to reduce wildlife habitat and threaten a wildlife species. Therefore, no impacts are anticipated.

Mitigation: None required.

a) Does the project have the potential to achieve short-term environmental goals to the disadvantage of long-term environmental goals?

<u>Discussion of Effects</u>: The project does not have the potential to achieve short-term environmental goals to the disadvantage of long-term environmental goals.

Mitigation: None required.

b) Does the project have impacts that are individually limited, but cumulatively considerable? ("Cumulatively considerable" means that the incremental effects of a project are considerable when viewed in connection with the effects of past projects, the effects of other current project, and the effects of probable future projects.)

Discussion of Effects: The project does not have impacts that are cumulatively considerable.

Mitigation: None required.

c) Does the project have environmental effects that will cause substantial adverse effects on human beings, either directly or indirectly?

<u>Discussion of Effects</u>: The project does not have environmental effects that will cause substantial adverse effects on human beings, either directly or indirectly.

Mitigation: None required.

EARLIER ANALYZES

(Earlier analyses may be used where, pursuant to the tiering, program EIR, or other CEQA process, one or more effects have been adequately analyzed in an earlier EIR or Negative Declaration. Section 15063(c)(3)(D)):

- 1) Earlier analyzes used. Identify earlier analyzes used and state where they are available for review.
 - a) The Ontario Plan Final EIR
 - b) The Ontario Plan
 - c) City of Ontario Zoning
 - d) Ontario International Airport Land Use Compatibility Plan
 - e) Ontario International Airport Land Use Compatibility Plan Negative Declaration (SCH 2011011081)

All documents listed above are on file with the City of Ontario Planning Department, 303 East "B" Street, Ontario, California 91764, (909) 395-2036.

2) Impacts adequately addressed. Identify which effects from the above checklist were within the scope of and adequately analyzed in an earlier document pursuant to applicable legal standards.

Comments III.A and C were addressed in The Ontario Plan FEIR and considered a significant adverse effect that could not be mitigated. A statement of overriding considerations was adopted for The Ontario Plan FEIR.

MITIGATION MEASURES

(For effects that are "Less than Significant with Mitigation Incorporated," describe the mitigation measures, which were incorporated or refined from the earlier document and the extent to which they address site-specific conditions for the project):

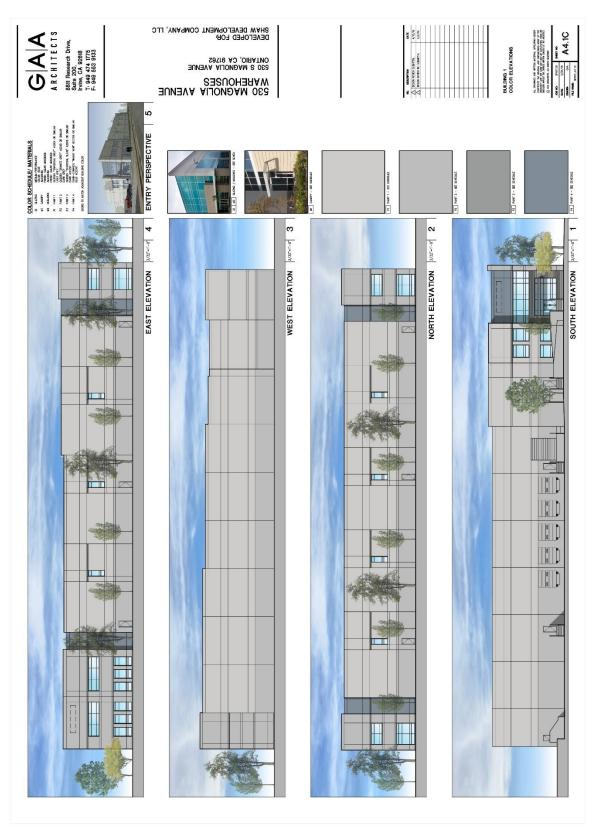
- 1) Air Quality—The following fugitive dust mitigation measures shall be required:
 - a) Use of dust control during clearing, grading and construction. Fugitive dust generated during cleaning, grading, earth moving or excavation shall be controlled by regular watering, paving of construction roads, or other dust-preventative measures. If freshwater resources are too precious to waste on dust control, availability of brackish or reclaimed water sources shall be investigated. Soil disturbance shall be terminated when high winds (25 mph or greater) make dust control extremely difficult.
 - b) Minimization of construction interference with regional non-project traffic movement. Impacts shall be reduced to below a level of significance by the following mitigation measures:
 - i) Scheduling receipt of construction materials to non-peak travel periods.
 - ii) Routing construction traffic through areas of least impact sensitivity.
 - iii) Limiting lane closures and detours to off-peak travel periods.
 - iv) Providing rideshare incentives for contractor and subcontractor personnel.
 - c) After clearing, grading or earth moving:
 - i) Seed and water until plant cover is established;
 - ii) Spread soil binders;
 - iii) Form and maintain a crust on the surface through repeated soaking that will prevent dust pickup by wind; and
 - iv) Reduce "spill-over" effects by washing vehicles entering public roadways from dirt off road project areas, and washing/sweeping project access to public roadways on an adequate schedule.
 - d) Emissions control from on-site equipment through a routine, mandatory program of low-emission tune-ups.
- 2) Geology and Soils—The following mitigation measures shall be implemented:
 - a) Prior to issuance of grading permits, the applicant shall submit an erosion control plan to reduce wind erosion impacts.
 - b) Fugitive dust generated during cleaning, grading, earth moving or excavation shall be controlled by regular watering, paving of construction roads, or other dust-preventative measures.
 - c) After clearing, grading, or earth moving:
 - i) Seed and water until plant cover is established;
 - ii) Spread soil binders;
 - iii) Form and maintain a crust on the surface through repeated soaking that will prevent dust pickup by wind; and
- 3) Sweep streets if silt is carried to adjacent public thoroughfares.
 - a) Obtain authorization to discharge storm water under an NPDES construction storm water permit and pay appropriate fees.
- 4) **Cultural Resources—**The following mitigation measures shall be implemented:

- a) Prior to the issuance of a grading permit, the project applicant shall contact the Gabrieleno Band of Mission Indians-Kizh Nation and provide the tribe with written notification of the project's ground disturbing activities and provide the tribe an opportunity to have a tribal monitor on-site during these activities. A copy of the written notification shall be provided to the Planning Department prior to the issuance of the first grading permit.
- 5) Greenhouse Gas Emissions—The following mitigation measures shall be implemented:
 - a) The City has reviewed the emission reduction measures and concepts in The Ontario Plan EIR's MM 6-2 and 6-3, and has determined that the following actions apply and shall be undertaken by the applicant in connection with the project:
 - Evaluate existing landscaping and options to convert reflective and impervious surfaces to landscaping, and install or replace vegetation with drought-tolerant, low-maintenance native species or edible landscaping that can also provide shade and reduce heat-island effects;
 - ii) Require all new landscaping irrigation systems installed to be automated, high-efficient irrigation systems to reduce water use and require use of bubbler irrigation; low-angle, low-flow spray heads; or moisture sensors;
 - iii) Reduce heat gain from pavement and other similar hardscaping;
 - iv) Pursuant to the City's CAP, the project will be required to implement the following design features:
 - (1) Energy efficiency of at least 5 percent greater than 2010 Title 24 requirements, and
 - (2) Water conservation measures that matches the California Green Building Code in effect as of January 2011.


Exhibit A - Proposed Site Plan & Elevations



Building 1 Elevations



Building 2 Elevations



VA ALLIONDAM Project Site - Southern Section Single Family Residence 25 Project Site - Northern Section

Exhibit B - Aerial: Existing Residential Section

Exhibit C - Site Photos

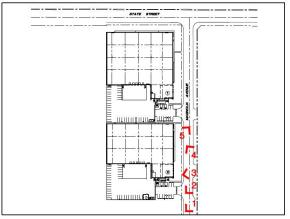












EXISTING SITE PHOTO EXHIBIT

PROJECT NO: SPOILO: SPOIL







11

12

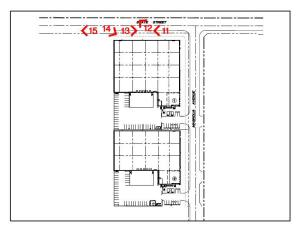




13

14





15

EXISTING SITE GAA
PHOTO EXHIBIT ARCHITECTS

BILL Description

PROJECT NO.: DATE: SCALE:



ATTACHMENT A

MITIGATION MONITORING AND REPORTING PROGRAM

Project File No.: PDEV16-015, PMTT16-009 & PHP16-008

Project Sponsor: Shaw Development Company, LLC, 1300 Bristol Street North, Suite 290, Newport Beach, California 92660

Lead Agency/Contact Person: Lorena Mejia, Associate Planner, City of Ontario, Planning Department, 303 East B Street, Ontario, California 91764, (909) 395-2036

	Mitigation Measures/Implementing Action		Responsible for Monitoring	Monitoring Frequency	Timing of Verification	Method of Verification	Verified (Initial/Date)	Sanctions for Non- Compliance
1)	AIR	QUALITY						
	a)	Use of dust control during clearing, grading and construction. Fugitive dust generated during cleaning, grading, earth moving or excavation shall be controlled by regular watering, paving of construction roads, or other dust-preventative measures. If freshwater resources are too precious to waste on dust control, availability of brackish or reclaimed water sources shall be investigated. Soil disturbance shall be terminated when high winds (25 mph or greater) make dust control extremely difficult.	Building Dept & Planning Dept	Throughout construction	As necessary	On-site inspection		Stop work order; or withhold grading permit; or withhold building permit
	b)	Minimization of construction interference with regional non-project traffic movement. Impacts shall be reduced to below a level of significance by the following mitigation measures:	Building Dept & Planning Dept	Throughout construction	As necessary	On-site inspection		Stop work order; or withhold grading permit; or withhold building permit
		 Scheduling receipt of construction materials to non- peak travel periods. 						
		ii) Routing construction traffic through areas of least impact sensitivity.						
		iii) Limiting lane closures and detours to off-peak travel periods.						
		iv) Providing rideshare incentives for contractor and subcontractor personnel.						
	c)	After clearing, grading or earth moving:	Building Dept & Planning Dept	Throughout construction	As necessary	On-site inspection		Stop work order; or withhold grading permit; or withhold building permit
		i) Seed and water until plant cover is established.						
		ii) Spread soil binders.						
		iii) Form and maintain a crust on the surface through repeated soaking that will prevent dust pickup by wind.						
		iv) Reduce "spill-over" effects by washing vehicles entering public roadways from dirt off road project areas, and washing/sweeping project access to public roadways on an adequate schedule.						

		Mitigation Measures/Implementing Action	Responsible for Monitoring	Monitoring Frequency	Timing of Verification	Method of Verification	Verified (Initial/Date)	Sanctions for Non- Compliance
	d)	Emissions control from on-site equipment through a routine, mandatory program of low-emission tune-ups.	Building Dept & Planning Dept	Throughout construction	As necessary	On-site inspection		Stop work order; or withhold grading permit; or withhold building permit
2)	GE	OLOGY & SOILS						
	a)	The applicant shall submit an erosion control plan to reduce wind erosion impacts.	Building Dept, Planning Dept & Engineering Dept	Grading Plan issuance	Prior to issuance of grading permits	Plan check		Withhold grading permit
	b)	Fugitive dust generated during cleaning, grading, earth moving or excavation shall be controlled by regular watering, paving of construction roads, or other dust-preventative measures.	Building Dept	Throughout construction	As necessary	On-site inspection		Stop work order; or withhold grading permit; or withhold building permit
	c)	After clearing, grading, or earth moving: Seed and water until plant cover is established. Spread soil binders. Form and maintain a crust on the surface through repeated soaking that will prevent dust pickup by wind. Sweep streets if silt is carried to adjacent public thoroughfares	Building Dept & Planning Dept	Throughout construction	As necessary	On-site inspection		Stop work order; or withhold grading permit; or withhold building permit
	d)	Obtain authorization to discharge storm water under an NPDES construction storm water permit and pay appropriate fees.	Engineering Dept	Grading Plan issuance	Prior to issuance of grading permits	Plan check		Withhold grading permit
3)	CUI	LTURAL RESOURCES						
	a)	Prior to the issuance of a grading permit, the project applicant shall contact the Gabrieleno Band of Mission Indians-Kizh Nation and provide the tribe with written notification of the project's ground disturbing activities and provide the tribe an opportunity to have a tribal monitor onsite during these activities. A copy of the written notification shall be provided to the Planning Department prior to the issuance of the first grading permit.	Planning Dept	Grading Plan issuance	Prior to issuance of grading permits	Plan Check		Withhold grading permit
4)	GRI	EENHOUSE GAS EMISSIONS						
	a)	The City has reviewed the emission reduction measures and concepts in The Ontario Plan EIR's MM 6-2 and 6-3, and has determined that the following actions apply and shall be undertaken by the applicant in connection with the project: i) Evaluate existing landscaping and options to convert	Building Dept & Planning Dept	Throughout construction	As necessary	Plan check/On-site inspection		Stop work order; or withhold building permit

	Mitigation Measures/Implementing Action	Responsible for Monitoring	Monitoring Frequency	Timing of Verification	Method of Verification	Verified (Initial/Date)	Sanctions for Non- Compliance
	reflective and impervious surfaces to landscaping, and install or replace vegetation with drought-tolerant, low-maintenance native species or edible landscaping that can also provide shade and reduce heat-island effects.						
ii)	Require all new landscaping irrigation systems installed to be automated, high-efficient irrigation systems to reduce water use and require use of bubbler irrigation; low-angle, low-flow spray heads; or moisture sensors.						
iii)	Reduce heat gain from pavement and other similar hardscaping.						
iv)	Energy efficiency of at least 5 percent greater than 2010 Title 24 requirements, and						
v)	Water conservation measures that matches the California Green Building Code in effect as of January 2011.						



February 29, 2016

Shaw Development Company Michael McKenna 1300 Bristol Street North, Suite 290 Newport Beach, CA. 92660

Subject: Cultural Assessment and Historic Site Evaluation for the 530 Magnolia Avenue Ontario

Project, City of Ontario, San Bernardino County, California.

Mr. McKenna:

This letter report documents the results of the cultural assessment and historic site evaluation conducted for the proposed 530 Magnolia Avenue Ontario Project located at 530 Magnolia Avenue, City of Ontario, San Bernardino County, California. On February 16-19, 2016, MIG's senior Archaeologist (Mr. Christopher W. Purtell, M.A., RPA) conducted a cultural resources assessment and MIG's architectural consultant Rincon Consultants, Inc. (Ms. Shannon Carmack) conducted a historic site evaluation of the Project Area to determine the potential impacts to cultural resources (including archaeological and historical resources) for the purpose of complying with the California Environmental Quality Act (CEQA) and the City of Ontario's cultural resource regulations. The scope of work for this assessment included a cultural resources records search through the California Historical Resources Information System-South Central Costal Information Center at California State University, Fullerton (CHRIS-SCCIC), a land use history research, a site survey, a historic site evaluations that included the preparation of State of California Department of Parks and Recreation (DPR) 523 series Site Forms for the historic resource (residential house) identified within the Project Area, impact analyses, and the recommendation of additional work and mitigation measures and are documented in the following text. Qualifications of key personnel are provided in Attachment 3.

The results of the cultural investigations indicated that there were no archaeological resources located within the Project Area and none were identified during the site survey. Therefore, the proposed project would result in no adverse change in the significance of an archaeological resource as defined in §15064.5.

The results of the historic site evaluation determined that the existing residential building (house) is not eligible for listing in the National or California Registers under any of the significance criteria. However, the property was previously surveyed in 1984 as part of a city-wide historic survey and was identified as a potential historic resource. In 2007, the results of the survey were incorporated into the City of Ontario Historic Landmarks program and the subject property was listed as a "Tier 3" historic resource. In evaluating the property against the City of Ontario Historic Landmark Tier System, the property remains eligible as a Tier III historical resource. It retains architectural integrity since its initial identification and has not diminished in character since its original evaluation. However as noted above in the significance statement, the property is not eligible for listing as a Tier 1 or 2 historical resource as it does not meet a sufficient number of the required criteria in either the (A) architecture (i or ii) or (B) history (i-vi) categories as outlined in Chapter 4.02.4050(3)¹ of the City of Ontario's Development Code: Permits, Actions, and Decisions.

¹ City of Ontario 2015. Development Code: Chapter 4, Division 4.02-Discretionary Permits and Actions, pg. 4.02-25-4.02-26

Proposed Project and Location

Shaw Development Company ("Applicant") proposes to remove and/or demolish and redevelopment of a 5.5-acre site containing an existing historic residence, which is older than 45-years, located at 530 Magnolia Avenue in the City of Ontario, San Bernardino County, California (Figure 1, Regional AND Vicinity Map). The Project Area is depicted in portions Section 25, Township 1 South, Range 8 West (San Bernardino Baseline and Meridian) as depicted on USGS Ontario, California 7.5 quadrangle topographic (Figure 2, USGS Topographic Map). The Project Area is surrounded by the Southern Pacific Railroad on the north adjacent to West State Street, light industrial/warehouse complexes on the south and east along Magnolia Avenue, and along West State Street.

Cultural Resources Records

Results of the February 16, 2016, records research conducted at the CHRIS-SCCIC indicate that there are no cultural resources (prehistoric or historic) recorded within the project boundaries. However, there was one (1) historic resource (CA-SBR-10-330H) identified as a section of the Southern Pacific Railroad line and is located approximately 90-feet north of the Project Area across from West State Street. The railroad line was determined not to be eligible for listing in the National Register of Historic Place (NRHP) due to loss of integrity of materials and workmanship under Criteria A, B, or C, or in the California Register of Historic Resources under Criteria 1, 2, or 3. This historic resource will not be impacted by the proposed project.

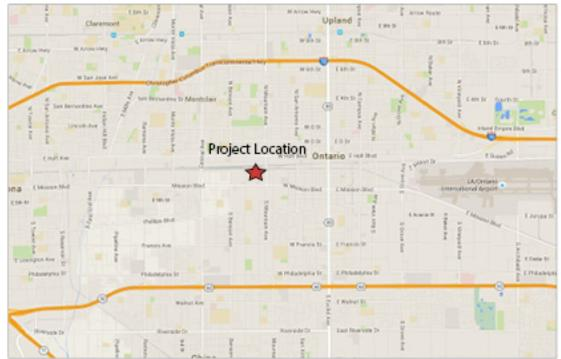
There have been no cultural resource studies previously conducted within the boundaries of the proposed project site and seven (7) previous cultural studies conducted within one-half mile radius of the Project Area. These studies can be classified as a cultural evaluation for Central Avenue, City of Ontario, a construction of a pipeline corridor project, a groundwater basin project, and four (4) wireless cell tower investigations. These studies were conducted between 1979 to 2008.

Results of the historic evaluation conducted by Rincon Consultants, Inc. indicate the property is not eligible for listing in the National or California Registers under any of the significance criteria. Although it is one of the last remaining intact homes within the Monte Vista tract and one of the few extant properties that remains a small family farm, the property was not directly associated with any significant events or trends that influenced patterns of the past (Criteria A/1). While the Pertusati family is longtime residents of the area, they are not noted for any specific contributions within the City to be considered significant persons (Criteria B/2). While the residence retains integrity and is a representative example of the Spanish Colonial/Mediterranean Revival style, it is an example of a small, modest variant of the style. There are better examples that can be found throughout the city (Criteria C/3). There is no reason to believe that it may yield important information about prehistory or history (Criteria D/4). The subject property is not eligible for listing in the California or National register. The property is also not a contributor to a larger National or California Register-eligible historic district.

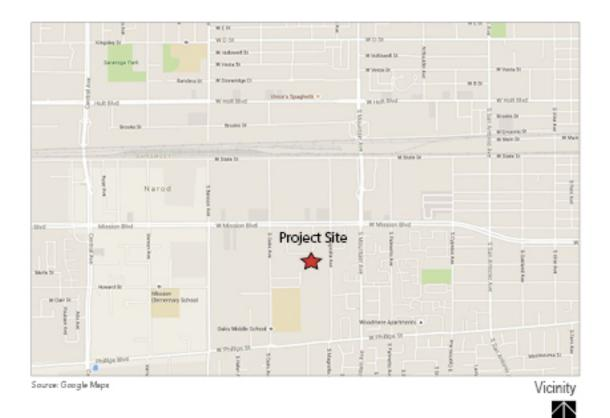
The subject property was previously surveyed in 1984 as part of a city-wide historic survey and was identified as a potential historic resource. In 2007, the results of the survey were incorporated into the City of Ontario Historic Landmarks program and the subject property was listed as a "Tier 3" historic resource. In evaluating the property against the City of Ontario Historic Landmark Tier System, the property remains eligible as a Tier III historical resource. It retains architectural integrity since its initial identification and has not diminished in character since its original evaluation. However as noted above in the significance statement, the property is not eligible for listing as a Tier 1 or 2 historical resource as it does not meet a sufficient number of the required criteria in either the (A) architecture (i or ii) or (B) history (i-vi) categories as specified in Chapter 4.02.4050(3)² of the City of Ontario's Development Code: Permits, Actions, and Decisions. (Attachment 1, Historic Preservation Subcommittee/Commission Tier Determination for the historic residence). This historic resource will be impacted by the proposed project.

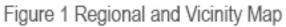
2


² City of Ontario 2015. Development Code: Chapter 4, Division 4.02-Discretionary Permits and Actions, pg. 4.02-25-4.02-26

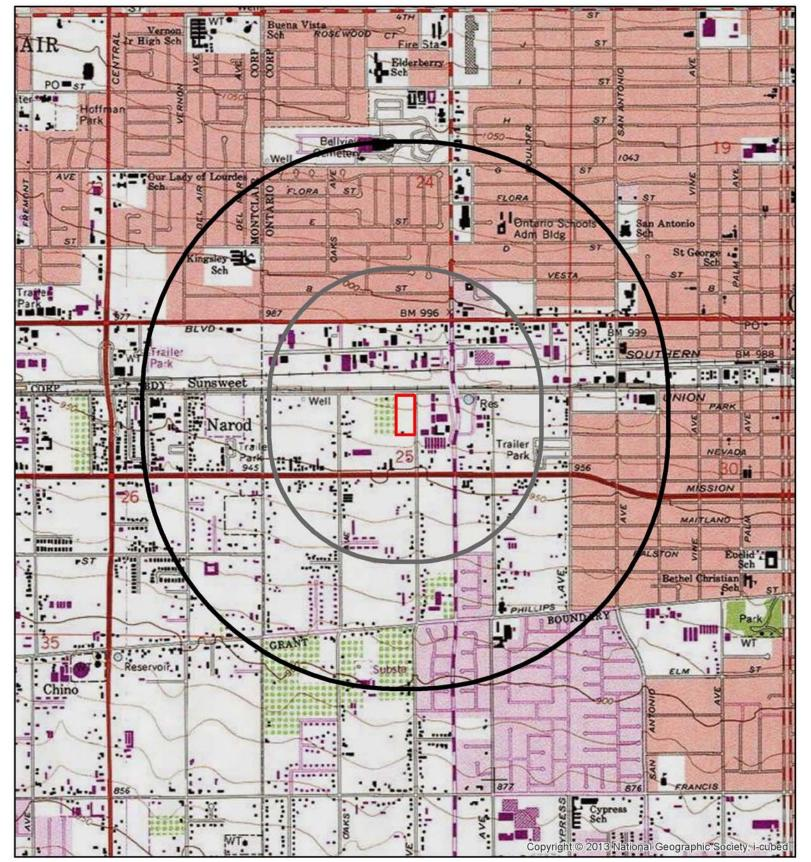


Source: Google Maps: Regional









Legend

ProjectSite

0.5 Mile Buffer

1 Mile Buffer

530 Magnolia Project

Ontario USGS 7.5-Minute Quadrangle

Section: 25 Township: 1 South Range: 8 West 1:24,000



Site Survey

On February 16, 2016, MIG Senior Archaeologist Christopher Purtell, M.A., RPA conducted a cultural resources site survey of the proposed project site. The results of the site survey indicated that there were no artifacts and/or cultural resources (prehistoric, and/or historic) discovered or recorded during the course of the field survey. MIG's architectural consultant Shannon Carmack conducted a site survey and evaluation of the historic buildings located at the 530 Magnolia Avenue project site. The site survey documented the overall condition, integrity, alterations, and construction of the historic residence. The results of this analysis indicated that historic buildings are not eligible for listing in both the California Register of Historic Resources (CRHR) and are already listed on the City of Ontario's List of Historical Resources, requiring mitigation and a "Certificate of Appropriateness" by the City's Historic Preservation Subcommittee/Commission prior to the removal and/or demolition of the existing buildings. The historic buildings will be identified in the DPR Series 523 forms as historic resource: "MA-001H" (Attachment 2, DPR 523 Forms: MA-001H).

Other Project Area Conditions

The Project Area consists of two sections a northern and southern that is separated by a chain link fence that has a combined acreage totaling approximately 5.5-acres. The northern section has been continuously farmed for strawberries and other various types of tuber crops, since 1936. The northern section measures approximately; 592-feet north/south by 300-feet east/west. There is a non-historical wooden privy situated in the northwest corner of the northern section. The northern section's ground surface visibility was relatively consistent ranging from zero to 20 percent and exhibited disking/plowing rows in a north/south direction throughout the section. Limitations to ground visibility included low-lying (6-12-inches-high) vegetation primarily tuber crops and ruderal plant species that occurred throughout the northern section. The southern section can be classified as a highly disturbed built environment consisting of a Mediterranean style house, architecturally similar garbage, a gravel driveway, chicken coop, and manicured lawn and planters. The southern section of the Project Area measures approximately 310-feet east/west by 104-feet north/south (Project Area Photographs).

Impacts Analysis and Recommended Mitigation Measures

Cultural Resources

MIG evaluated the proposed project for impacts to cultural resources according to CEQA. The records search and the Site Survey did not identify any cultural resources within or adjacent to the project boundaries. Therefore, MIG recommends that the project will not likely impact archaeological resources. The research conducted indicates that although there are no archaeological resources recorded within one-half mile of the project, a moderate sensitivity for archaeological resources (prehistoric and historic) exists. As a result, recommended mitigation measures are provided to reduce potentially significant impacts to previously undiscovered archaeological resources that may be encountered during project implementation to a less than significant level.

In the event of the unanticipated discovery of archaeological resources during earthmoving operations the following mitigation measures are recommended to reduce potentially significant impacts to archaeological resources that are accidentally discovered during implementation of the proposed project to a less than significant level:

Mitigation Measure CULT-1:

Conduct Archaeological Sensitivity Training for Construction Personnel. The Applicant shall retain a qualified professional archaeologist who meets U.S. Secretary of the Interior's Professional Qualifications and Standards, to conduct an Archaeological Sensitivity Training for construction personnel prior to commencement of excavation activities. The training session shall be carried out by a cultural resources professional with expertise in archaeology, who meets the U.S. Secretary of the Interior's Professional Qualifications and Standards. The training session will include a handout and will focus on how to identify archaeological resources that may be encountered during earthmoving activities and the procedures to be followed in such an event, the duties of archaeological monitors, and, the general steps a qualified professional archaeologist would follow in conducting a salvage investigation if one is necessary.

Mitigation Measure CULT-2:

Cease Ground-Disturbing Activities and Implement Treatment Plan if Archaeological Resources Are Encountered. In the event that archaeological resources are unearthed during ground-disturbing activities, ground-disturbing activities shall be halted or diverted away from the vicinity of the find so that the find can be evaluated. A buffer area of at least 25 feet shall be established around the find where construction activities shall not be allowed to continue until a qualified archaeologist has examined the newly discovered artifact(s) and has evaluated the area of the find. Work shall be allowed to continue outside of the buffer area. All archaeological resources unearthed by project construction activities shall be evaluated by a qualified professional archaeologist, who meets the U.S. Secretary of the Interior's Professional Qualifications and Standards. Should the newly discovered artifacts be determined to be prehistoric, Native American Tribes/Individuals should be contacted and consulted and Native American construction monitoring should be initiated. The Applicant and City shall coordinate with the archaeologist to develop an appropriate treatment plan for the resources. The plan may include implementation of archaeological data recovery excavations to address treatment of the resource along with subsequent laboratory processing and analysis.

Mitigation Measure CULT-3:

Monitor Construction Excavations for Archeological Resources in Younger Alluvial Sediments. The Applicant shall retain a qualified archaeological monitor, who will work under the direction and guidance of a qualified professional archaeologist, who meets the U.S. Secretary of the Interior's Professional Qualifications and Standards. The archaeological monitor shall be present during all construction excavations (e.g., grading, trenching, or clearing/grubbing) into non-fill younger Pleistocene alluvial sediments. Multiple earth-moving construction activities may require multiple archaeological monitors. The frequency of monitoring shall be based on the rate of excavation and grading activities, proximity to known archaeological resources, the materials being excavated (native versus artificial fill soils), and the depth of excavation, and if found, the abundance and type of archaeological resources encountered. Full-time monitoring can be reduced to part-time inspections if determined adequate by the project archaeologist.

Historical Resources

MIG's architectural consultant Rincon Consultants, Inc. (Ms. Shannon Carmack) evaluated the proposed project for impacts to historical resources according to CEQA and concluded that the subject property has been identified as a Tier III historic resource. In accordance with the Historic Preservation Ordinance (Sec 4.02.4050(3) of the Ontario Development Code), properties that have been determined to be within Tier III are subject to mitigation requirements as outlined in Subsection G of the ordinance. Demolition of Tier III properties require the preparation of a Mitigated Negative Declaration and the payment of a Mitigation Fee to be deposited in the Historic Preservation Trust Fund, as outlined in 4.02.4050(3) of the Ontario Development Code. The Historic Preservation Mitigation Fee is established to mitigate the impacts caused by the demolition of historic resources and to provide a source of funds for the conservation, preservation, restoration, and rehabilitation of historic resources in the City of Ontario. The following Mitigation Measures shall also be incorporated into the MND and the Conditions of Approval for the project prior to the issuance of a demolition permit for the subject property.

Mitigation Measure CULT-4:

Documentation: Prior to the issuance of a demolition permit, the residence on the property shall be documented to provide a historical record of the building. Plans shall include, but are not limited to, a site plan, floor plans, elevations, detail drawings of character defining features, such as moldings, stairs, etc. Photographs shall include the exterior, interior, and interior and exterior character defining features, such as moldings, light fixtures, trim patterns, etc. Copies of the documentation should be made available for the City of Ontario and the Model Colony Room.

Mitigation Measure CULT-5:

Oral History: Prior to the issuance of a demolition permit, an oral history interview shall be

conducted with property owner Frances Pertusati. The interview should be digitally recorded and last a maximum of one hour. The interview should include questions related to the history of the Monte Vista Tract, the City of Ontario, the local farming industry, the Pertusati family and the history of Guasti. Copies of the interview should be made available for the City of Ontario and the Model Colony Room.

Human Remains

For components of the proposed project that require excavation activities, the following mitigation measure is recommended to reduce potentially significant impacts to human remains to a less than significant level:

Mitigation Measure CULT-6:

Cease Ground-Disturbing Activities and Notify County Coroner If Human Remains Are Encountered. If human remains are unearthed during implementation of the Proposed Project, the City of Ontario and the Applicant shall comply with State Health and Safety Code Section 7050.5. The City of Ontario and the Applicant shall immediately notify the County Coroner and no further disturbance shall occur until the County Coroner has made the necessary findings as to origin and disposition pursuant to PRC Section 5097.98. If the remains are determined to be of Native American descent, the coroner has 24 hours to notify the Native American Heritage Commission (NAHC). The NAHC shall then identify the person(s) thought to be the Most Likely Descendent (MLD). After the MLD has inspected the remains and the site, they have 48 hours to recommend to the landowner the treatment and/or disposal, with appropriate dignity, the human remains and any associated funerary objects. Upon the reburial of the human remains, the MLD shall file a record of the reburial with the NAHC and the project archaeologist shall file a record of the reburial with the CHRIS-SCCIC. If the NAHC is unable to identify a MLD, or the MLD identified fails to make a recommendation, or the landowner rejects the recommendation of the MLD and the mediation provided for in Subdivision (k) of Section 5097.94, if invoked, fails to provide measures acceptable to the landowner, the landowner or his or her authorized "representative shall inter" the human remains and items associated with Native American human remains with appropriate dignity on the property in a location not subject to further and future subsurface disturbance.

We at MIG appreciate the opportunity to assist you and Shaw Development Company on this project. If we can be of any further assistance, or if you have any questions concerning this letter report, please do not hesitate to contact Chris Purtell at 951-787-9222 or via email, cpurtell@migcom.com

Sincerely,

MIG

Christopher W. Purtell, M.A., RPA

Senior Archaeologist

Attachment 1: Historic Preservation Subcommittee/Commission Tier Determination for the historic residence

Attachment 2: DPR 523 Forms: MA-001H Attachment 3: Qualifications of key personnel

C.W. Purtell



Photograph 1: Project Area, View towards the north.



Photograph 2: Project Area, View towards the south.



Photograph 3: Project Area, View towards the east.



Photograph 4: Study Area, View towards the west.



Photograph 5: Residential House, View towards the west.



Photograph 6: Chicken Coop, View towards the north.

HISTORIC PRESERVATION SUBCOMMITTEE/COMMISSION



TIER DETERMINATION

Date: 12/12/2007

Location: 530 South Magnolia

Historic Name:

APN: 101120111

Description:

Decision Date: 1-8-08

Related Files:

*

Decision Making Body: HPSC

Tier Determination:

111

Current Historic Status: Eligible



1936 Mediterranean
Revival style architecture.
The character defining
features are the red tile
clay roof, arched covered
porch, smooth stucco
siding., multi paned
windows, and the round
tower feature.

\boxtimes	INDIVI	DUAL PROPERTY		HIST	ORIC DISTRICT
TIER (Tier I -	MINATION - Properties which should not be determost significant historical or cultural A property listed on the City's List of the architectural category and 3 A contributing structure in a district architecture category and 3 criterio	al proper of Eligibl criteria i where t	ties an e Histo n the h he dist	or ical Resources and meets at least 1 istory category as listed below; rict meets 1 of the criterion in the
	Tier II followin Places	Any property listed or determined es; or Any property listed or determined es Resources; or A property listed on the City's List of the criteria in either the architect	eligible for eligible for of Eligibl ure or hi e Histori	or listing or listing e History of c Distri	ct where the district meets at least 2 of

TIER DETERMINATION CONT. Location: 530 South Magnolia



	approp	 Properties where demolition should be avoided where possible, but may be riate under certain circumstances. These properties must be one of the following: Designated Historic Landmarks, or Contributing structures in a Designated Historic District, or Eligible Historical Resources as defined in Section 9-1-2612.
TIER C	RITER	A
Archit	ecture (Check all that apply)
	exampl	ucture is (or the district contains resources which are) a prototype of, or one of the finest es of a period, style, architectural movement, or construction in the City or a particular architecture or building type.
	finest e	ucture is (or the district contains resources which are) the first, last, only, or one of the examples, notable works, or the best surviving work by an architect or designer or major ance to the City, state or nation.
Explan	ation: T	This property is fine example of the Mediterranean Revival architectural style.
	(0)	L William and A
Histor	A	k all that apply)
		location of an historic event(s) that have had a significant contribution to the history of y, state or nation.
		sociated with a business, company, or individual that has made a significant, cultural, or scientific contribution to the City, state, or nation.
		entified with a person(s) who has exerted a major influence on the heritage or history of y, state, or nation.
	It embe	odies the ideals or principles of the "Model Colony" or furthers the ideals or principals shed by the Chaffey Brothers.
	It has a	a direct relationship to one of the principle historic contexts in the City's history, including:
		The Model Colony including the Chaffey Bros., and Ontario Land and Improvement Co.
		The Guasti Winery or the Wine Industry
		The Dairy Preserve, or the Dairy Industry
		The Citrus Context, or the Citrus Industry
	It is rel City.	ated with a business, company or individual significant in the agricultural history of the
Explai	nation:	

State of California — The Resources Agency DEPARTMENT OF PARKS AND RECREATION

PRIMARY RECORD

DPR 523A (1/95)

Primary # HRI # Trinomial

NRHP Status Code 6L

Other Listings Review Code

Reviewer

Date

B.M.

Page 1 of 6 *Resource Name or #: 530 Magnolia Avenue, MA-001H (Magnolia Ave: Resource 001H).

P1. Other Identifier: Pertusati Residence

*P2. Location: ☐ Not for Publication ☐ Unrestricted *a. County: San Bernardino

and (P2b and P2c or P2d. Attach a Location Map as necessary.)

*b. USGS 7.5' Quad: Ontario Date: T1S; R 8W; ¼ of ¼ of Sec ; S.B.

c. Address: 530 Magnolia Avenue

mN (G.P.S.)

City: Ontario Zip: 91762

d. UTM: Zone: ; mE/

e. Other Locational Data: (e.g., parcel #, directions to resource, elevation, etc., as appropriate) Elevation: APNs: 1011-201-10 and 1011-201-11

*P3a. Description: (Describe resource and its major elements. Include design, materials, condition, alterations, size, setting, and boundaries) The subject property is a small family farm consisting of a one-story, single family, Spanish Colonial/Mediterranean Revival style residence with a detached garage, chicken coop, and privy. The dwelling is irregular in plan, finished in tooled stucco, and faces east toward Magnolia Avenue. The primary facade features a rounded-arch arcade, with an exposed rafter ceiling, that extends to a breezeway on the south via a segmented-arch wing wall, all supported by heavy square piers. The north wing of the east elevation extends forward of the arcade and a bay window projects from its center while dramatic S-shaped buttresses exist to either side. It has a low pitched, cross-gabled roof clad in straight barrel mission tile, featuring a square tower over the main entrance that sits at a 45 degree angle under the arcade, and an interior chimney extending upward from the south elevation. Fenestration consists of multi-pane steel-frame casement windows. The east elevation features a wooden paneled entry door with a small window. The north elevation features a small fixed window, as well as a window that was enclosed to accommodate an air conditioning unit. The west elevation features a back door obscured by a metal security screen. The dwelling is situated on a 5.5 acre level lot that includes agricultural land extending north to State Street. The dwelling is setback substantially down a long gravel driveway and chain link gate, and is landscaped with small grass lawns, shrubs, succulents, and rose bushes. A chain link fence encircles the entire parcel, and is surrounded by an industrial park on all sides except the north, which borders State Street and the railroad beyond it (See Continuation Sheets).

*P3b. Resource Attributes: (List attributes and codes) (HP2) Single Family Property; (HP4) Ancillary Buildings: detached garage, chicken coop, privy; (HP33) Farm

*P4. Resources Present: ØBuilding OStructure Object OSite ODistrict OElement of District OOther (Isolates, etc.)

P5b. Description of Photo: (View, date, accession #)
East elevation, view west
February 16, 2016

*P6. Date Constructed/Age and Sources: ⊠Historic

□Prehistoric □Both 1936, City of Ontario Building Permits

*P7. Owner and Address:


Pertusati Trust c/o Frances L. Pertusati, Trustee 530 Magnolia Avenue Ontario, CA 91762

*P8. Recorded by: (Name,

affiliation, and address)
Shannon Carmack
Rincon Consultants, Inc.
180 N. Ashwood
Ventura, CA 93003

*P9. Date Recorded: February 16, 2016

*P10. Survey Type: (Describe)
Intensive



*P11. Report Citation: (Cite survey report and other sources, or enter "none.") Cultural Assessment and Historic Site Evaluation for the 530 Magnolia Avenue Ontario Project, City of Ontario, San Bernardino County, California

*Attachments:

NONE

Location Map

Sketch Map

Continuation Sheet

Building, Structure, and Object Record

Archaeological Record

District Record

Linear Feature Record

Milling Station Record

Rock Art Record

Artifact Record

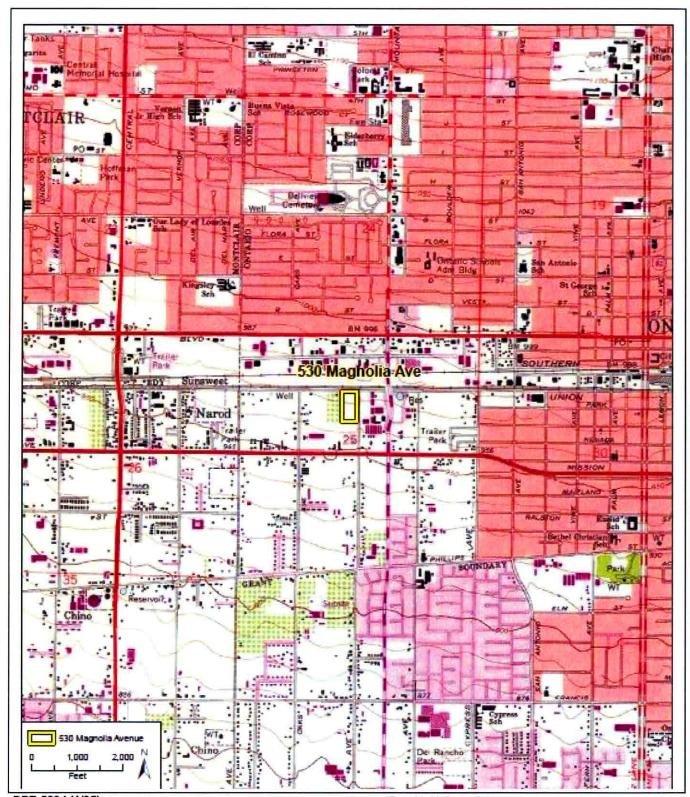
Photograph Record

Other (List):

*Required information



Page 2 of 6 *Resource Name or #: MA-001H (Magnolia Ave: Resource 001H



DPR 523J (1/95) *Required information

State of California — The Resources Agency Primary #
DEPARTMENT OF PARKS AND RECREATION HRI#
BUILDING, STRUCTURE, AND OBJECT RECORD

Page 3 of 6 *NRHP Status Code 6L

*Resource Name or # (Assigned by recorder), MA-001H (Magnolia Ave: Resource 001H)

B1. Historic Name: 530 Magnolia AvenueB2. Common Name: Pertusati Residence

B3. Original Use: Single Family Home, Farm B4. Present Use: Single Family Home, Farm

*B5. Architectural Style: Spanish Colonial/Mediterranean Revival

*B6. Construction History: (Construction date, alterations, and date of alterations) Constructed in 1936. Minimal alterations include the enclosing of a window on the north elevation for the installation of an air conditioning unit; dates unknown.

*B7. Moved? ☑No ☐Yes ☐Unknown Date: Original Location:

*B8. Related Features: Detached garage, chicken coop, privy; all built in 1936.

B9a. Architect: Pacific Construction Company

b. Builder: Pacific Construction Company

*B10. Significance: Theme: Small family farm Area: Ontario, CA

Period of Significance: (Discuss importance in terms of historical or architectural context as defined by theme, period, and geographic scope. Also address integrity.) The subject property is located on a 5.5 acre parcel of the Monte Vista Tract, which was originally subdivided in 1906 by Emil Firth. A Jewish immigrant from the Czech Republic, Firth was a successful real estate developer who helped establish the City of Bellflower and as numerous other tracts of Los Angeles including Oxford Square in Windsor Village (Rodman 2014). The Monte Vista Tract was 990 acres bound by State Street to the north, Monte Vista Avenue to the west, Phillips Boulevard to the south and Cypress Avenue to the east. Firth paid \$250,000 for the nearly 1,000 acres of citrus land and began plans to sell lots starting at \$250 an acre. A portion of the tract between Vernon and Fremont Avenues was subdivided into small single family lots, with the remaining tract divided into larger 5 to 10 acre farm plots. Advertisements for the tract highlighted its location near rail lines and packing houses, amenities and abundant water supply and boasted that the "quality, depth and fertility of soil is equal to that of any of the lands in the vicinity that are producing oranges of fine flavor and smooth finish... this land properly watered and with good cultivation will produce fruits and vegetables of the best quality." (Firth 1906). Most of the Monte Vista Tract would eventually become part of the City of Montclair.

The subject property was constructed in 1936 for Margarita (Rita) and Guisseppe Pertusati. Guisseppe Pertusati was born in 1888 in Italy and immigrated to the United States in 1910. Rita Pertusati, was born in 1900 in Italy and immigrated in 1923. At the time of the 1930 United States Federal Census, Guisseppe was working as a cook for a private family and Rita was a homemaker. The couple had two children, Irma and Joseph, born in 1928 and 1929, respectively. The family farmed the property for home use, using the land to supplement their income. In 1955, Joseph Jr. took over the property from his parents and moved in with his 19-year old wife Frances, who lives in the house today. Various crops were planted over the years including potatoes and strawberries (Pertusati 2016). See Continuation Sheets.

B11. Additional Resource Attributes: (List attributes and codes) (HP2) Single Family Property; (HP4) Ancillary Buildings: detached garage, chicken coop, privy; (HP33) Farm

*B12. References:


See Continuation Sheets.

B13. Remarks:

*B14. Evaluator: Shannon Carmack; Rincon Consultants, Inc.

*Date of Evaluation: February 16, 2016

(This space reserved for official comments.)



DPR 523B (1/95) *Required information

Item B - 82 of 179

State of California — DEPARTMENT OF PA	Primary # HRI#					
CONTINUATIO	Trinomial					
Page 4 of 6	*Resource Name or # (Assigne	ed by recorder)	MA-001H (Ma	gnolia Ave: Resour	ce 001H)	
*Recorded by: Shan	non Carmack; Rincon Consultants, Inc.	*Date:	02/16/2016	☑ Continuation	☐ Update	
*P3a. Description:						
Detached Garage:						
	tuated on the southwest corner of the parcel loor on its east elevation. It has a low pitched tails. There is no other fenestration on the b	d, front gable				

A chicken coop is situated to the north of the primary residence, facing south. It is rectangular in plan and constructed of flush, horizontal and vertical wooden boards. It has a low pitched, wooden shed roof clad in rolled asphalt, featuring a partially gabled overhang that extends downward on the south elevation. A horizontal band of fixed windows, enclosed in wire fencing material, extends across the upper half of the south elevation, broken only by a wooden door at its center, featuring a small, four-pane window on its upper portion that was boarded shut at the time of evaluation. There is a secondary entry on the east elevation currently without a door. The north and west elevations were largely obscured by waterproofing material at the time of evaluation.

The building is landscaped by shrubs and orange trees that sit within a low retaining wall on the south elevation.

Privy:

A privy is situated northwest of the primary residence on the western edge of the parcel, facing north into the agricultural fields. It is rectangular in plan, clad in plywood and features a plywood door that opens outward on the north elevation. It has a very low pitched plywood roof clad in rolled asphalt. The upper portion of the east elevation features a very small rectangular window.

DPR 523L (1/95) *Required information

State of California — The Resources Agency DEPARTMENT OF PARKS AND RECREATION

CONTINUATION SHEET

Primary # HRI# Trinomial

Page 5 of 6

*Resource Name or # (Assigned by recorder) MA-001H (Magnolia Ave: Resource 001H)

*Recorded by: Shannon Carmack; Rincon Consultants, Inc. *Date: 02/16/2016 ☑ Continuation ☐ Update

Continuation of Primary Record

P5a. Photo or Drawing (Photo required for buildings, structures, and objects.)



North elevation (and partial east elevation), view southwest



West and south elevation, view northeast



Chicken Coop: South and west elevations, view northeast



Chicken Coop: North and east elevations, view southwest



Privy: North and east elevations, view southwest

Dwelling and ag fields, view west

All photos taken February 16, 2016

DPR 523L (1/95) *Required information

State of California — The Resources Agency
DEPARTMENT OF PARKS AND RECREATION
CONTINUATION SHEET

Primary # HRI# Trinomial

Page 6 of 6

*Resource Name or # (Assigned by recorder) MA-001H (Magnolia Ave: Resource 001H)

*Recorded by: Shannon Carmack; Rincon Consultants, Inc. *Date: 02/16/2016 ☑ Continuation ☐ Update

*B10. Significance: The home was built by the Pacific Construction Company; a family-owned home building company which operated from 1920 into the 1960s, offering design, build, and finance services for homes, apartments, commercial structures and other investments. Prospective buyers could visit the company's main office on Hollywood Boulevard and view sketches, plans and miniature model homes of the company's different designs. The company was highly successful and designed and constructed thousands of properties throughout southern California (Brooks 2014).

Many of the company's models during the 1930s including their series of small homes were designed by architect Lawrence Bowman Clapp. Clapp, a graduate of Cornell University designed numerous homes throughout southern California, including the Spanish Colonial style Gayley Terrace Apartments. Clapp also designed the home of the Pacific Construction Finance Company president, David Appel, which was used in sales brochures for the firm. Both of these properties are City of Los Angeles Cultural Heritage Landmarks (Brooks 2014).

The property includes a single family home, a detached garage, chicken coop, and privy. All buildings date to 1936; and the original structures from the original period of construction remain extant. The subject property is an example of the Spanish Colonial/Mediterranean Revival style as it was built in Southern California. Building permits on file and conversations with the property owner confirm that minimal changes have occurred to the property over the years. Minor alterations include the enclosing of a window on the north elevation for the installation of an air conditioning unit. The property retains a high degree of integrity and is a local example of a small family farm.

The property is not eligible for listing in the National or California Registers under any of the significance criteria. Although it is one of the last remaining intact homes within the Monte Vista tract and one of the few extant properties that remains a small family farm, the property was not directly associated with any significant events or trends that influenced patterns of the past (Criteria A/1). While the Pertusati family is longtime residents of the area, they are not noted for any specific contributions within the City to be considered significant persons (Criteria B/2). While the residence retains integrity and is a representative example of the Spanish Colonial/Mediterranean Revival style, it is an example of small, modest variant of the style. There are better examples that can be found throughout the city (Criteria C/3). There is no reason to believe that it may yield important information about prehistory or history (Criteria D/4). The subject property is not eligible for listing in the California or National register. The property is also not a contributor to a larger National or California Register-eligible historic district.

The subject property was previously surveyed in 1984 as part of a city-wide historic survey and was identified as a potential historic resource. In 2007, the results of the survey were incorporated into the City of Ontario Historic Landmarks program and the subject property was listed as a "Tier 3" historic resource. In evaluating the property against the City of Ontario Historic Landmark Tier System, the property remains eligible as a Tier III historical resource. It retains architectural integrity since its initial identification and has not diminished in character since its original evaluation. However as noted above in the significance statement, the property is not eligible for listing as a Tier 1 or 2 historical resource as it does not meet a sufficient number of the required criteria in either the (A) architecture (i or ii) or (B) history (i-vi) categories.

*B12. References

Brooks, Ann Marie. 2014 Historic Cultural Monument Nomination for the Appel House, City of Los Angeles, California. On File, City of Los Angeles Office of Historic Resources.

City of Ontario. Var. Building Permit File for 530 Magnolia Avenue. On file, City of Ontario, Department of Building and Safety.

n.d. "1930 United States Federal Census" Ancestry.com. Accessed February 23, 2016

Los Angeles Times

"Big Pomona Acreage Deal" 27 October 1907. Proquest.com. Accessed February 17, 2016.

1908 "Inquiry for Small Tracts" 19 January 1908. Proquest.com. Accessed February 17, 2016

1909 "Sales at Monte Vista" 3 January 1909. Proquest.com. Accessed February 17, 2016.

"Pioneer Realty Dealer is Dead" 24 August 1922. Proquest.com. Accessed February 17, 2016.

Pertusati, Frances. Personal Communication with Shannon Carmack, February 16, 2016.

Rodman, Edmon. "Let My People Go..To Hancock Park" 9 April 2014. The Jewish Journal. Accessed February 21, 2016. http://www.jewishjournal.com/los_angeles/article/let_my_people_go_..._to_hancock_park

DPR 523L (1/95) *Required information



Christopher W. Purtell, M.A., RPA

SENIOR ARCHAEOLOGIST

Christopher Purtell is an archaeologist and archaeological project manager with over ten years of professional experience. He is well-versed in project management, environmental compliance, subcontracting, archaeological survey, excavation, monitoring, data recovery, laboratory analysis, and in the development of mitigation and treatment plans.

Mr. Purtell has successfully coordinated cultural resource projects, mitigation measures, and recommendations pursuant to the California Environmental Quality Act (CEQA), the National Environmental Policy Act (NEPA), and Sections 106 and 110 of the National Historic Preservation Act (NHPA). Mr. Purtell has worked with a variety of lead and regulatory agencies, including Los Angeles County, Riverside County, San Bernardino County, Ventura County, Orange County, Kern County, Inyo County, Bureau of Land Management, and the Bureau of Indian Affairs, among others. Mr. Purtell is a Registered Professional Archaeologist (RPA) and his training and background meet the U.S. Secretary of the Interior's Professional Qualifications Standards as a Principle Investigator and Field Director for prehistoric and historic archaeology.

His project management duties have included profit and loss responsibilities, budget management, scope preparation, project task administration, Native American scoping/consultation, subcontractor evaluation and procurement, coordination with lead agencies, clients, and project result meetings with the public and stakeholders both in public and in private forms. His experience also includes cultural resources staff management, review and oversight of cultural surveys results and site recordation to include GIS management and databases, preparation of technical reports and overseeing the quality control assurance of all deliverables.

AFFILIATIONS

- Register of Professional Archaeologist (ID No. 990027)
- Society for American Archaeology (SAA)
- Society for California Archaeology (SCA)

TRAINING

- OSHA 8-hr Annual HazWaste Operations Refresher Certification (Certificate No. 117862), March 2015
- OSHA 40-hr HazWaste Operations Certification (Certification No. 10052), January 2014

EDUCATION

- Master of Arts, Anthropology (Emphasis in Archaeology), California State University Fullerton, Fullerton, CA
- Bachelor of Arts, Anthropology/Archaeology, Minor in Geography, California State University Dominguez Hills, Carson, CA

RELEVANT EXPERIENCE

- Senior Archaeologist and Project Manager, Section 106
 Evaluation Assessment for the Lytle Creek Ranch South
 Residential Commercial Development-City of Rialto, San
 Bernardino County
- Senior Archaeologist, PSEP SL32-21 Pasadena Hydro-test Project for Southern California Gas Company-City of Pasadena, County of Los Angeles
- Senior Archaeologist, PSEP SL 36-9-09 North Section Pismo Beach Hydro-test Project for Southern California Gas Company-City of Pismo Beach, County of San Luis Obispo
- Senior Archaeologist, Long Span P610466 & P613008 Project for San Diego Gas and Electric-City of Bonsall, County of San Diego
- Senior Cultural Resources Specialist, Grounding Rods and Laterals Installation at San Fernando Substation for Southern California Edison-City of San Fernando, County of Los Angeles
- Senior Archaeologist and Project Manager, Cultural Resources Assessment for the Proposed North San Diego County Recycled Water Project-San Diego County
- Senior Archaeologist and Project Manager, Archaeological Survey Report California Street Off-Ramp Project-City of Ventura, Ventura County
- Project Manager and Senior Cultural Resources Coordinator, Runway Safety Area Improvement to Runway 6L-24R
 Project-Los Angeles International Airport, Los Angeles County
- Archaeological Project Manager, Catalina Renewable Energy Project-Kern County



SHANNON CARMACK

Architectural Historian/Historian Rincon Consultants, Inc.

Shannon Carmack is an Architectural Historian and Historian for Rincon Consultants. Ms. Carmack has more than 15 years of professional experience providing cultural resources management and historic preservation planning for large-scale and high-profile projects. She has worked throughout California in numerous sectors including local planning, development/construction, public utilities, Department of Defense, transportation, recreation, and education. Ms. Carmack prepares documentation to satisfy CEQA/NEPA, Section 106, and Local Historic Preservation Ordinances. She also provides reports and studies that are in compliance with the Secretary of the Interior's (SOI) Standards for the Treatment of Historic Properties (Standards) and the California Historic Building Code. She has developed and implemented successful mitigation for countless projects that included Historic American Building Survey (HABS) documentation, oral histories and interpretive programs. Ms. Carmack meets and exceeds requirements in the Secretary of the Interior's Professional Qualification Standards in Architectural History and History.

TECHNICAL CAPABILITIES

- Ms. Carmack has extensive knowledge implementing Federal, State and local Agency regulations and requirements
- Ms. Carmack is experienced in development and review of Historic Resource documents related to discretionary efforts, including Initial Studies (IS), Mitigated Negative Declarations (MNDs), Environmental Impact Reports (EIRs) and Technical Reports.
- Ms. Carmack's experience includes Evaluations and Nominations for listing in the National Register of Historic Places, California Register of Historical Resources and local designations.
- Ms. Carmack has conducted Archival Research, Surveys, Evaluations and prepared California Department of Parks and Recreation (DPR 523) Series Forms for thousands of properties'.
- Ms. Carmack has provided Plan and Design Guideline review for historic buildings and districts.
- Ms. Carmack has developed and implemented mitigation for projects, including HABS/HAER documentation, interpretive programs, and oral histories.
- Ms. Carmack has successfully assisted clients in the adaptive reuse of historic buildings in Compliance with the Secretary of the Interior's Standards.

EDUCATION, REGISTRATIONS AND AFFILIATIONS

B.A., History, emphasis in American History, California State University, Long Beach, 2007 A.A., Anthropology, Orange Coast College; California, 2003 California Historic Building Code, California Preservation Foundation, December 2013 Green Strategies for Historic Buildings, National Preservation Institute, 2008 CEQA Workshop Training, Association of Environmental Professionals, October 2007 Oral History Methods, California State University Long Beach, Spring 2005 Identification and Evaluation of Mid-20th Century Buildings, National Preservation Institute, 2004 Section 4(f) Cultural Resources Compliance for Transportation Projects, National Preservation Institute, 2003

California Preservation Foundation, Member
Los Angeles Conservancy, Member
National Trust for Historic Preservation, Member
Cultural Heritage Commission, City of Long Beach, Commissioner

EMPLOYMENT HISTORY

Rincon Consultants, Inc. (2015 – Present) SWCA Environmental Consultants (2009 – 2015) Sapphos Environmental, Inc. (2007 – 2009) LSA Associates, Inc. (2000 – 2007)

PROJECT EXPERIENCE

- Metro Crenshaw/LAX Transit Corridor EIR Cultural Resources Services; City and County of Los Angeles
- San Fernando Valley Park-and-Ride Cultural Resources Services; Encino, City and County of Los Angeles
- Metro Gold Line Foothill Extension Intermodal Parking Facility Project; Azusa, Los Angeles County
- Edwards Air Force Base, Air Force Research Laboratory Historic Survey, EAFB, Los Angeles and Kern Counties
- Edwards Air Force Base Cold War Historic Context, EAFB, Los Angeles and Kern Counties
- 6634 Sunset Avenue Historic Rehabilitation, City and County of Los Angeles
- Fort McArthur "Hey Rookie" Pool Historic Habitation, City and County of Los Angeles,
- HABS Documentation, Placentia Growers Association, City of Placentia, County of Orange
- Woodland Hills Fire Station Historic Assessment and HABS, City and County of Los Angeles
- Long Beach Courthouse Historic Impacts Assessment, City of Long Beach, County of Los Angeles
- Chapman's Millrace Relocation and Rehabilitation; San Gabriel Mission, Los Angeles County
- Cypress Park Community Center-Youth Facility, City and County of Los Angeles
- El Sereno Recreation Center, City and County of Los Angeles
- 7 Oakmont Drive Historic-Cultural Monument (HCM) Application, City and County of Los Angeles
- Windsor Square Design Review, City and County of Los Angeles
- Venice Post Office Rehabilitation, Venice Beach, City and County of Los Angeles
- San Pedro Plaza Park Project, City and County of Los Angeles
- Terminal Island Historic Survey Evaluation and Historic Context Statement; City and County of Los Angeles
- University Park Historic District Design Review, City and County of Los Angeles
- East Los Angeles College (ELAC) Firestone Building Cultural Resources Services; South Gate, County of Los Angeles
- South Los Angeles Wetlands Park Project, City and County of Los Angeles
- Port of Los Angeles Berths 167-169 Rehabilitation Project; City and County of Los Angeles
- Metro Regional Connector Transit Corridor Project; City and County of Los Angeles
- Port of Los Angeles Al Larson Boat Shop Historic Assessment; City and County of Los Angeles
- ACE San Gabriel Trench Project Cultural Resources Services; Los Angeles County, California
- POLA Berths 301-306 American Presidents Line; Los Angeles County
- Citywide Historic Context Statement, City of Long Beach, Los Angeles County
- Kroc Community Center; City of Long Beach, Los Angeles County
- HABS Level 2 Documentation, Rancho Los Amigos Historic District; City of Downey, Los Angeles County
- LA Plaza de Cultura y Artes Addendum EIR; City and County of Los Angeles
- HABS Level 2 Documentation, Brunswig Annex, El Pueblo de Los Angeles National Register Historic District; City and County of Los Angeles
- Roger Y. Williams Residence, National Register of Historic Places Nomination; City of San Juan Capistrano, Orange County
- Melrose Triangle EIR; City of West Hollywood, Los Angeles County

RESOLUTION NO.

A RESOLUTION OF THE PLANNING COMMISSION OF THE CITY OF ONTARIO APPROVING A MITIGATED NEGATIVE DECLARATION, FOR WHICH AN INITIAL STUDY WAS PREPARED, ALL IN ACCORDANCE WITH THE CALIFORNIA ENVIRONMENTAL QUALITY ACT, AS AMENDED, AND ADOPTING A RELATED MITIGATION MONITORING AND REPORTING PROGRAM FOR FILE NO'S PMTT16-009 (PM19737), PDEV16-015 AND PHP16-008

WHEREAS, prior to the adoption of this Resolution, the Planning Director of the City of Ontario prepared an Initial Study, and approved for circulation, a Mitigated Negative Declaration for File No's. PMTT16-009 (PM19737), PDEV16-015 and PHP16-008 (hereinafter referred to as "Initial Study/Mitigated Negative Declaration"), all in accordance with the requirements of the California Environmental Quality Act of 1970, together with state and local guidelines implementing said Act, all as amended to date (collectively referred to as "CEQA"); and

WHEREAS, File No's. PMTT16-009 (PM19737), PDEV16-015 and PHP16-008 analyzed under the Initial Study/Mitigated Negative Declaration, consists of a Tentative Parcel Map to subdivide 4.8 acres of land into two parcels, in conjunction with a Development Plan to construct 2 industrial buildings totaling 107,750 square feet (112,750 square feet including the mezzanines) and a Certificate of Appropriateness to facilitate the demolition of an existing Tier III historic eligible structure, within the IG (General Industrial) zoning district, located at 530 South Magnolia Avenue, in the City of Ontario, California (hereinafter referred to as the "Project"); and

WHEREAS, the Initial Study/Mitigated Negative Declaration concluded that implementation of the Project could result in a number of significant effects on the environment and identified mitigation measures that would reduce each of those significant effects to a less-than-significant level; and

WHEREAS, in connection with the approval of a project involving the preparation of an initial study/mitigated negative declaration that identifies one or more significant environmental effects, CEQA requires the approving authority of the lead agency to incorporate feasible mitigation measures that would reduce those significant environment effects to a less-than-significant level; and

WHEREAS, whenever a lead agency approves a project requiring the implementation of measures to mitigate or avoid significant effects on the environment, CEQA also requires a lead agency to adopt a Mitigation Monitoring and Reporting Program to ensure compliance with the mitigation measures during project implementation, and such a Mitigation Monitoring and Reporting Program has been prepared for the Project for consideration by the approving authority of the City of Ontario as lead agency for the Project (the "Mitigation Monitoring and Reporting Program"); and

Planning Commission Resolution File No's. PMTT16-009 PDEV16-015 and PHP16-008 July 26, 2016 Page 2

WHEREAS, the City of Ontario is the lead agency on the Project, and the Planning Commission is the approving authority for the proposed approval to construct and otherwise undertake the Project; and

WHEREAS, the Planning Commission has reviewed and considered the Initial Study/Mitigated Negative Declaration and related Mitigation Monitoring and Reporting Program for the Project, and intends to take actions on the Project in compliance with CEQA and state and local guidelines implementing CEQA; and

WHEREAS, the Initial Study/Mitigated Negative Declaration and related Mitigation Monitoring and Reporting Program for the Project are on file in the Planning Department, located at 303 East B Street, Ontario, CA 91764, are available for inspection by any interested person at that location and are, by this reference, incorporated into this Resolution as if fully set forth herein.

NOW, THEREFORE, IT IS HEREBY FOUND, DETERMINED, AND RESOLVED by the Planning Commission of the City of Ontario, as follows:

SECTION 1: As the approving authority for the Project, the Planning Commission has reviewed and considered the information contained in the Initial Study/Mitigated Negative Declaration and the administrative record for the Project, including all written and oral evidence provided during the comment period. Based upon the facts and information contained in the Initial Study/Mitigated Negative Declaration and the administrative record, including all written and oral evidence presented to the Planning Commission, the Planning Commission finds as follows:

- (1) The Planning Commission has independently reviewed and analyzed the Initial Study/Mitigated Negative Declaration and other information in the record, and has considered the information contained therein, prior to acting upon or approving the Project;
- (2) The Initial Study/Mitigated Negative Declaration prepared for the Project has been completed in compliance with CEQA and is consistent with State and local guidelines implementing CEQA; and
- (3) The Initial Study/Mitigated Negative Declaration represents the independent judgment and analysis of the City of Ontario, as lead agency for the Project. The City Council designates the Planning Department, located at 303 East B Street, Ontario, CA 91764, as the custodian of documents and records of proceedings on which this decision is based.

SECTION 2: The Planning Commission does hereby find that based upon the entire record of proceedings before it, and all information received, that there is no substantial evidence that the Project will have a significant effect on the environment and

Planning Commission Resolution File No's. PMTT16-009 PDEV16-015 and PHP16-008 July 26, 2016 Page 3

does hereby adopt the Mitigated Negative Declaration and related Mitigation Monitoring and Reporting Program prepared for the Project.

SECTION 3: The Applicant shall agree to defend, indemnify and hold harmless, the City of Ontario or its agents, officers, and employees from any claim, action or proceeding against the City of Ontario or its agents, officers or employees to attack, set aside, void or annul this action of the Planning Commission. The City of Ontario shall promptly notify the applicant of any such claim, action or proceeding, and the City of Ontario shall cooperate fully in the defense.

SECTION 4: The Initial Study/Mitigated Negative Declaration and Mitigation Monitoring and Reporting Program, and all other documents and materials that constitute the record of proceedings on which these findings have been based, are on file at the City of Ontario City Hall, 303 East "B" Street, Ontario, California 91764. The custodian for these records is the City Clerk of the City of Ontario. The records are available for inspection by any interested person, upon request.

The Secretary Pro Tempore for the Planning Commission of the City of Ontario shall certify as to the adoption of this Resolution.

I hereby certify that the foregoing Resolution was duly and regularly introduced, passed and adopted by the Planning Commission of the City of Ontario at a regular meeting thereof held on the 26th day of July 2016, and the foregoing is a full, true and correct copy of said Resolution, and has not been amended or repealed.

Jim Willoughby Planning Commission Chairman

ATTEST:

Scott Murphy Planning Director/Secretary of Planning Commission

Planning Commission Resolution File No's. PMTT16-009 PDEV16-015 and PHP10 July 26, 2016 Page 4	6-008
STATE OF CALIFORNIA) COUNTY OF SAN BERNARDINO) CITY OF ONTARIO)	
I, Marci Callejo, Secretary Pro Tempore of Ontario, DO HEREBY CERTIFY that foregoing I passed and adopted by the Planning Commission meeting held on July 26, 2016, by the following respectively.	Resolution No. PC16-[insert #] was duly on of the City of Ontario at their regular
AYES:	
NOES:	
ABSENT:	
ABSTAIN:	
	Marci Callejo Secretary Pro Tempore

Planning Commission Resolution File No's. PMTT16-009 PDEV16-015 and PHP16-008 July 26, 2016 Page 5

Exhibit A: Mitigated Negative Declaration (Environmental Checklist Form and Mitigation Monitoring and Reporting Program)

(Exhibit A follows this page)

ATTACHMENT A

MITIGATION MONITORING AND REPORTING PROGRAM

Project File No.: PDEV16-015, PMTT16-009 & PHP16-008

Project Sponsor: Shaw Development Company, LLC, 1300 Bristol Street North, Suite 290, Newport Beach, California 92660

Lead Agency/Contact Person: Lorena Mejia, Associate Planner, City of Ontario, Planning Department, 303 East B Street, Ontario, California 91764, (909) 395-2036

	Mitigation Measures/Implementing Action		Responsible for Monitoring	Monitoring Frequency	Timing of Verification	Method of Verification	Verified (Initial/Date)	Sanctions for Non- Compliance	
1)	AIR	QUALITY							
	a)	Use of dust control during clearing, grading and construction. Fugitive dust generated during cleaning, grading, earth moving or excavation shall be controlled by regular watering, paving of construction roads, or other dust-preventative measures. If freshwater resources are too precious to waste on dust control, availability of brackish or reclaimed water sources shall be investigated. Soil disturbance shall be terminated when high winds (25 mph or greater) make dust control extremely difficult.	Building Dept & Planning Dept	Throughout construction	As necessary	On-site inspection		Stop work order; or withhold grading permit; or withhold building permit	
	b)	Minimization of construction interference with regional non-project traffic movement. Impacts shall be reduced to below a level of significance by the following mitigation measures:	Building Dept & Planning Dept	Throughout construction	As necessary	On-site inspection		Stop work order; or withhold grading permit; or withhold building permit	
		 Scheduling receipt of construction materials to non- peak travel periods. 							
		ii) Routing construction traffic through areas of least impact sensitivity.							
		iii) Limiting lane closures and detours to off-peak travel periods.							
		iv) Providing rideshare incentives for contractor and subcontractor personnel.							
	c)	After clearing, grading or earth moving:	Building Dept &	Throughout	As necessary	On-site inspection		Stop work order; or	
		i) Seed and water until plant cover is established.	Planning Dept	construction				withhold grading permit; or withhold	
		ii) Spread soil binders.						building permit	
		iii) Form and maintain a crust on the surface through repeated soaking that will prevent dust pickup by wind.							
		iv) Reduce "spill-over" effects by washing vehicles entering public roadways from dirt off road project areas, and washing/sweeping project access to public roadways on an adequate schedule.							

		Mitigation Measures/Implementing Action	Responsible for Monitoring	Monitoring Frequency	Timing of Verification	Method of Verification	Verified (Initial/Date)	Sanctions for Non- Compliance
	d)	Emissions control from on-site equipment through a routine, mandatory program of low-emission tune-ups.	Building Dept & Planning Dept	Throughout construction	As necessary	On-site inspection		Stop work order; or withhold grading permit; or withhold building permit
2)	GE	OLOGY & SOILS						
	a)	The applicant shall submit an erosion control plan to reduce wind erosion impacts.	Building Dept, Planning Dept & Engineering Dept	Grading Plan issuance	Prior to issuance of grading permits	Plan check		Withhold grading permit
	b)	Fugitive dust generated during cleaning, grading, earth moving or excavation shall be controlled by regular watering, paving of construction roads, or other dust-preventative measures.	Building Dept	Throughout construction	As necessary	On-site inspection		Stop work order; or withhold grading permit; or withhold building permit
	c)	After clearing, grading, or earth moving: Seed and water until plant cover is established. Spread soil binders. Form and maintain a crust on the surface through repeated soaking that will prevent dust pickup by wind. Sweep streets if silt is carried to adjacent public thoroughfares	Building Dept & Planning Dept	Throughout construction	As necessary	On-site inspection		Stop work order; or withhold grading permit; or withhold building permit
	d)	Obtain authorization to discharge storm water under an NPDES construction storm water permit and pay appropriate fees.	Engineering Dept	Grading Plan issuance	Prior to issuance of grading permits	Plan check		Withhold grading permit
3)	CUI	LTURAL RESOURCES						
	a)	Prior to the issuance of a grading permit, the project applicant shall contact the Gabrieleno Band of Mission Indians-Kizh Nation and provide the tribe with written notification of the project's ground disturbing activities and provide the tribe an opportunity to have a tribal monitor onsite during these activities. A copy of the written notification shall be provided to the Planning Department prior to the issuance of the first grading permit.	Planning Dept	Grading Plan issuance	Prior to issuance of grading permits	Plan Check		Withhold grading permit
4)	GRI	EENHOUSE GAS EMISSIONS						
	a)	The City has reviewed the emission reduction measures and concepts in The Ontario Plan EIR's MM 6-2 and 6-3, and has determined that the following actions apply and shall be undertaken by the applicant in connection with the project: i) Evaluate existing landscaping and options to convert	Building Dept & Planning Dept	Throughout construction	As necessary	Plan check/On-site inspection		Stop work order; or withhold building permit

	Mitigation Measures/Implementing Action	Responsible for Monitoring	Monitoring Frequency	Timing of Verification	Method of Verification	Verified (Initial/Date)	Sanctions for Non- Compliance
	reflective and impervious surfaces to landscaping, and install or replace vegetation with drought-tolerant, low-maintenance native species or edible landscaping that can also provide shade and reduce heat-island effects.						
ii)	Require all new landscaping irrigation systems installed to be automated, high-efficient irrigation systems to reduce water use and require use of bubbler irrigation; low-angle, low-flow spray heads; or moisture sensors.						
iii)	Reduce heat gain from pavement and other similar hardscaping.						
iv)	Energy efficiency of at least 5 percent greater than 2010 Title 24 requirements, and						
v)	Water conservation measures that matches the California Green Building Code in effect as of January 2011.						

RESOLUTION NO.

A RESOLUTION OF THE HISTORIC PRESERVATION COMMISSION OF THE CITY OF ONTARIO, CALIFORNIA, APPROVING FILE NO. PHP16-008, A REQUEST FOR A CERTIFICATE OF APPROPRIATENESS TO DEMOLISH A TIER III HISTORIC RESOURCE (ONE-STORY, SINGLE-FAMILY 1,300 SQUARE FOOT RESIDENCE BUILT IN THE SPANISH COLONIAL/ MEDITERRANEAN REVIVAL STYLE), TO ALLOW FOR THE CONSTRUCTION OF 2 INDUSTRIAL BUILDINGS TOTALING 107,750 (112,750 SQUARE FEET INCLUDING SQUARE FEET THE MEZZANINES) WITHIN THE IG (GENERAL INDUSTRIAL) ZONING DISTRICT LOCATED AT 530 SOUTH MAGNOLIA AVENUE, AND MAKING FINDINGS IN SUPPORT THEREOF—APNS: 1011-201-10 AND 1011-201-11.

WHEREAS, Shaw Development Company, LLC ("Applicant") has filed an Application for the approval of a Certificate of Appropriateness, File No. PHP16-008, as described in the title of this Resolution (hereinafter referred to as "Application" or "Project"); and

WHEREAS, the City's character and history are reflected in its cultural, historical, and architectural heritage with an emphasis on the "Model Colony" as declared by an act of the Congress of the United States and presented at the St. Louis World's Fair in 1904; and

WHEREAS, the City's historical foundations should be preserved as living parts of community life and development in order to foster an understanding of the City's past so that future generations may have a genuine opportunity to appreciate, enjoy, and understand Ontario's rich heritage; and

WHEREAS, the Community Development and the Aesthetic, Cultural, Open Space and Recreational Resources Elements the Ontario General Plan sets forth Goals and Policies to conserve Ontario's historic buildings and districts; and

WHEREAS, the Application applies to 4.8 acres of land located on the southwest corner of State Street and Magnolia Avenue, at 530 South Magnolia Avenue, within the IG (General Industrial) zoning district, and is presently improved with a small lot farm which includes a single-family residence, detached garage, chicken coop, privy and small row crops; and

WHEREAS, the property to the north of the Project site is within the RC (Rail Corridor) zoning district, and is developed with a Union Pacific Railroad. The property to the east is within the IL (Light Industrial) zoning district, and is developed with manufacturing and warehouse uses. The property to the south is within the IG (General Industrial) zoning district, and is developed with warehouse and manufacturing uses. The

property to the west is within the IG (General Industrial) zoning district, and is developed with warehouse and wholesale uses; and

WHEREAS, the Certificate of Appropriateness was submitted in conjunction with a Tentative Parcel Map (File No. PMTT16-009; PM 19737) to subdivide 4.8 acres of land into two parcels, and development Plan (File No. PDEV16-015), for the construction of two industrial warehouse buildings totaling 107,750 square feet (112,750 square feet including the mezzanines); and

WHEREAS, the one-story, single-family 1,300 square foot residence built in the Spanish Colonial/ Mediterranean Revival architectural style was constructed in 1936, located at 530 South Magnolia Avenue, met local landmark criteria and was determined by the Ontario Historic Preservation Subcommittee, on January 8, 2008, to meet Tier III criteria; and

WHEREAS, Ontario Development Code Section 4.02.050 requires approval of a Certificate of Appropriateness for demolition of a historic resource; and

WHEREAS, Ontario Development Code Table 2.02-1 (Review Matrix) grants the Historic Preservation Commission the responsibility and authority to review and act on the subject Application; and

WHEREAS, the Application is a project pursuant to the California Environmental Quality Act (Public Resources Code Section 21000 et seq.) ("CEQA"); and

WHEREAS, the proposed Project is located within the Airport Influence Area of Ontario International Airport (ONT) and was evaluated and found to be consistent with the policies and criteria of the Airport Land Use Compatibility Plan (ALUCP) for ONT; and

WHEREAS, the environmental impacts of this Project were previously reviewed in conjunction with The Ontario Plan, File No. PGPA06-001, for which a(n) Environmental Impact Report (State Clearinghouse No. 2008101140) was adopted by the City Council on January 27, 2010, and this Application introduces no new significant environmental impacts; and

WHEREAS, the City's "Local Guidelines for the Implementation of the California Environmental Quality Act (CEQA)" provide for the use of a single environmental assessment in situations where the impacts of subsequent projects are adequately analyzed; and

WHEREAS, on July 14, 2016, the Historic Preservation Subcommittee of the City of Ontario conducted a hearing and issued Decision No. HPSC16-009 recommending the Historic Preservation Commission approve the Application; and

WHEREAS, on July 26, 2016, the Historic Preservation Commission of the City of Ontario conducted a hearing to consider the Project, and concluded said hearing on that date; and

WHEREAS, all legal prerequisites to the adoption of this Resolution have occurred.

NOW, THEREFORE, IT IS HEREBY FOUND, DETERMINED, AND RESOLVED by the Historic Preservation Commission of the City of Ontario, as follows:

SECTION 1. As the decision-making body for the Project, the Historic Preservation Commission has reviewed and considered the information contained in the previously adopted Environmental Impact Report (State Clearinghouse No. 2008101140) and supporting documentation. Based upon the facts and information contained in the Environmental Impact Report (State Clearinghouse No. 2008101140) and supporting documentation, the Historic Preservation Commission finds as follows:

- a. The previous Environmental Impact Report contains a complete and accurate reporting of the environmental impacts associated with the Project; and
- b. The previous Environmental Impact Report was completed in compliance with CEQA and the Guidelines promulgated thereunder; and
- c. The previous Environmental Impact Report reflects the independent judgment of the Historic Preservation Commission; and
- d. All previously adopted mitigation measures, which are applicable to the Project, shall be a condition of Project approval and are incorporated herein by reference.

SECTION 2. Based upon the substantial evidence presented to the Historic Preservation Commission during the above-referenced hearing and upon the specific findings set forth in Section 1 above, the Historic Preservation Commission hereby concludes as follows:

a. The proposed demolition is necessary because all efforts to restore, rehabilitate, and/or relocate the resources have been exhausted. Restoration nor rehabilitation for adaptive reuse of the residential historic resource is feasible at site due to the proposed development and location within the IG (General Industrial) zoning district. Such preservation treatments would result in an incompatibility of land uses and building types. However, relocation of historic resource may be possible under certain conditions. Prior to demolition, the project requires advertisements be placed offering the home at no cost for those whom have the ability to relocate the home off site; and

- The proposed demolition b. is necessary because restoration/rehabilitation is not practical because the extensive alterations required would render the resources not worthy of preservation. The proposed industrial development at the project site is consistent with existing surrounding development and land use. Continuation of the residential use, which is considered a highly sensitive land use, in conjunction with the proposed industrial development would further intensify adverse impacts due to the incompatibility of land use. Rehabilitation of the residential building for a new industrial use is not practical because State Building Code requirements to ensure health and safety would result in extensive alterations of the residential home that has the potential to render to the resource not worthy of preservation; and
- c. The proposed demolition is necessary because failure to demolish the resource would adversely affect or detract from the character of the District. The project site is not located in a potential, proposed or designated historic district. The surrounding properties are developed with industrial buildings and are not worthy of preservation; and
- d. The resource proposed for demolition has been assigned a Tier III designation. The Historic Preservation Subcommittee designated the single family home a Tier III historic resource on January 8, 2008, as included in Attachment "A" of this Resolution. A cultural assessment and evaluation of the project site was prepared on February 29, 2016, and included in Attachment "B" of this Resolution. The survey found that the property was not eligible for listing on the National and California Registers.

SECTION 3. Based upon the findings and conclusions set forth in Sections 1 and 2 above, the Historic Preservation Commission hereby APPROVES the herein described Application subject to each and every condition set forth in the Department reports, attached hereto and incorporated herein by this reference.

SECTION 4. The Applicant shall agree to defend, indemnify and hold harmless, the City of Ontario or its agents, officers, and employees from any claim, action or proceeding against the City of Ontario or its agents, officers or employees to attack, set aside, void or annul this approval. The City of Ontario shall promptly notify the applicant of any such claim, action or proceeding, and the City of Ontario shall cooperate fully in the defense.

SECTION 5. The documents and materials that constitute the record of proceedings on which these findings have been based are located at the City of Ontario City Hall, 303 East "B" Street, Ontario, California 91764. The custodian for these records is the City Clerk of the City of Ontario.

SECTION 6. The Secretary shall certify to the adoption of the Resolution.

The Secretary Pro Tempore for the Historic Preservation Commission of the City of Ontario shall certify as to the adoption of this Resolution.

I hereby certify that the foregoing Resolution was duly and regularly introduced, passed and adopted by the Historic Preservation Commission of the City of Ontario at a regular meeting thereof held on the 26th day of July 2016, and the foregoing is a full, true and correct copy of said Resolution, and has not been amended or repealed.

Jim Willoughby Historic Preservation Commission Chairman

ATTEST:

Scott Murphy
Planning Director/Secretary of Historic
Preservation Commission

Historic Preservation Commission Resolution File No. PHP16-008 July 26, 2016 Page 6	
STATE OF CALIFORNIA) COUNTY OF SAN BERNARDINO) CITY OF ONTARIO)	
I, Marci Callejo, Secretary Pro Tempore of the His City of Ontario, DO HEREBY CERTIFY that foregones was duly passed and adopted by the Historic Pre Ontario at their regular meeting held on July 26, 2 wit:	going Resolution No. PC16- <mark>[insert #]</mark> servation Commission of the City of
AYES:	
NOES:	
ABSENT:	
ABSTAIN:	
	Java: Callaia
	larci Callejo ecretary Pro Tempore

Exhibit A- Certificate of Appropriateness Conditions of Approval (attached)



CERTIFICATE OF APPROPRIATENESS

CONDITIONS OF APPROVAL

Date: July 14, 2016

File No.: PHP16-008 (Related File Nos. PDEV16-015 & PMTT16-009)

Location: 530 S. Magnolia Avenue (APNs: 1011-201-10 and 1011-201-11)

Prepared By: Diane Ayala, Senior Planner

Description:

A request for a Certificate of Appropriateness to demolish a one-story, historic single-family 1,280 square foot residence built in the Spanish Colonial/ Mediterranean Revival style, to allow for the construction of 2 industrial warehouse buildings totaling 112,430 square feet on approximately 4.8 acres of land within the IG (General Industrial) zoning district.

Conditions:

- The Certificate of Appropriateness shall become void twenty-four (24) months from the date of approval unless a building permit has been issued and work authorized by this approval has commenced prior to the expiration date and is diligently pursued to completion.
- 2. Approval of this request is contingent upon Planning Commission approval of related Development Plan, File No. PDEV16-015.
- 3. Full documentation, including but not limited to as built drawing, historical narrative HABS photographs, and oral interview record, of the historic resource pursuant to Historic American Building Survey (HABS) Level 3 standards shall be submitted to the Planning Department for subsequent release to the Ovitt Family Community Library, Model Colony History Room prior to issuance of building permit.
- 4. A mitigation fee pursuant to Section 7.01.025 of the Ontario Development Code. For Tier III structures, this mitigation fee is equal to \$7.00 per square foot, up to a maximum of \$17,500.00 and shall be paid to the Planning Department prior to issuance of building permit for demolition.
- 5. A determination whether items within or on the resource should be salvaged shall be made by the Planning Department. The applicant shall be responsible for the removal, relocation and donation of such items selected for salvaging. An inventory of salvaged items shall be provided by the applicant to the Planning Department prior to be to issuance of building permit.

Conditions of Approval File No.: PHP16-008 July 14, 2016

- 6. An oral history interview with property owner Frances Pertuasti shall be completed and the interview shall be fully transcribed prior to issuance of building occupancy. The completed oral interview record shall be submitted to the Planning Department for subsequent release to the Ovitt Family Community Library, Model Colony History Room. The interview should include questions related to the history of the Monte Vista Tract, the City of Ontario, the local farming industry, the Pertusati family and the history of Guasti.
- 7. The applicant shall obtain a building permit prior to any demolition, relocation, or construction.
- 8. Any deviation from the approved plans shall require approval of the Planning Department and, if necessary, the Historic Preservation Commission.
- Conditions of Approval table shall be reproduced onto the all plans submitted for permits.
- 10. Prior to Occupancy the Planning Department shall inspect the premises to ensure the Conditions of Approval have been met and that the Project has been constructed per the approved plans.

RESOLUTION NO.

A RESOLUTION OF THE PLANNING COMMISSION OF THE CITY OF ONTARIO, CALIFORNIA, APPROVING FILE NO. PDEV16-015, A DEVELOPMENT PLAN TO CONSTRUCT TWO INDUSTRIAL BUILDINGS TOTALING 107,750 SQUARE FEET (112,750 SQUARE FEET WITH THE MEZZANINES), LOCATED ON THE SOUTHWEST CORNER OF STATE STREET AND MAGNOLIA AVENUE, AT 530 SOUTH MAGNOLIA AVENUE, WITHIN THE IG (GENERAL INDUSTRIAL) ZONING DISTRICT, AND MAKING FINDINGS IN SUPPORT THEREOF—APN'S: 1011-201-10 AND 1011-201-11.

WHEREAS, Shaw Development Company, LLC ("Applicant") has filed an Application for the approval of a Development Plan, File No. PDEV15-016, as described in the title of this Resolution (hereinafter referred to as "Application" or "Project"); and

WHEREAS, the Application applies to 4.8 acres of land generally located on the southwest corner of State Street and Magnolia Avenue, at 530 South Magnolia Avenue within the IG (General Industrial) zoning district, and is presently improved with a 1,300 square-foot single family home, garage, chicken coop and privy; and

WHEREAS, the property to the north of the Project site is within the RC (Rail Corridor) zoning district, and is developed with a Union Pacific Railroad. The property to the east is within the IL (Light Industrial) zoning district, and is developed with manufacturing and warehouse uses. The property to the south is within the IG (General Industrial) zoning district, and is developed with warehouse and manufacturing uses. The property to the west is within the IG (General Industrial) zoning district, and is developed with warehouse and wholesale uses; and

WHEREAS, the Applicant is requesting Development Plan approval to construct two industrial buildings totaling 107,750 square feet (112,750 square feet with the mezzanines). The buildings are 60,330 square feet (62,830 square feet with mezzanine) and 47,420 square feet (49,920 square feet with mezzanine) in size and are intended for warehouse/distribution users; and

WHEREAS, the Applicant is also requesting approval of a Tentative Parcel Map to subdivide 4.8 acres of land into two independent parcels, which are 2.6 acres (Parcel No. 1) and 2.1 acres (Parcel No. 2) in area; and

WHEREAS, the Applicant is also requesting a Certificate of Appropriateness to facilitate the demolition of an existing Tier III historic eligible structure; and

WHEREAS, each parcel is designed to stand independent of the other in terms of access and circulation. Access for each parcel is from Magnolia Avenue via 30-foot driveway approach; and

WHEREAS, each building has been parked in accordance with the "warehouse/distribution facility" parking standards. The minimum parking requirements are 40 spaces and 34 spaces for Buildings 1 and 2, respectively. The minimum parking requirement for each building has been exceeded, with 43 spaces provided for each building; and

WHEREAS, the proposed buildings are concrete tilt-up construction. Both buildings have the same architectural design with enhanced elements and treatments located at office entries and along street facing elevations. Architectural elements for both buildings include smooth-painted concrete in grey and blue tones, with horizontal and vertical reveals, windows with clear anodized aluminum mullions and blue glazing, clear anodized canopies at the main office entries and recessed panel sections with contrasting colors. The mechanical equipment will be roof-mounted and obscured from public view by the parapet walls; and

WHEREAS, Parcel 1 meets the 15% minimum landscape requirement for a corner lot and Parcel 2 meets the 10% landscape requirement for interior lot required by the Development Code; and

WHEREAS, the project provides substantial landscaping for the length of each street frontage, at each office element, throughout the guest parking areas, and in front of the screened loading and tractor-trailer yard areas. The proposed on-site and off-site landscaping improvements will assist towards creating a walkable, safe area for pedestrians to access the project site. The landscape plan incorporates 24-inch box shade trees in the right-of-way, Weeping Bottle Brush trees along Magnolia Avenue and Tulip Poplar trees along State Street. The project site incorporates a combination of 15 gallon and 24-inch box accent and shade trees on the project site that include vertical evergreens (Australian Willow), small flowering accent trees (Western Redbud), trees for screening (California Sycamore) and a variety of shrubs and groundcovers that are low in water usage and drought tolerant; and

WHEREAS, public utilities (water and sewer) are available to serve the project. A Preliminary Water Quality Management Plan (PWQMP) was submitted, which establishes the project's compliance with storm water discharge/water quality requirements. The PWQMP includes site design measures that capture runoff and pollutant transport by minimizing impervious surfaces, and maximizes low impact development (LID) best management practices (BMPs), such as retention and infiltration. The proposed development will not substantially alter the existing drainage pattern. The onsite drainage will be conveyed by local gutters and pipes to an underground infiltration system for each parcel. The on-site underground storm and water infiltration system will be located within

the truck-trailer courtyard areas and will be designed to retain and infiltrate stormwater. Any overflow drainage will be conveyed to the curb and gutter along Magnolia Avenue; and

WHEREAS, the project is consistent with the Housing Element of the Policy Plan (General Plan) component of The Ontario Plan, as the project site is not one of the properties in the Available Land Inventory contained in Table A-3 (Available Land by Planning Area) of the Housing Element Technical Report Appendix.

WHEREAS, the proposed project is located within the Airport Influence Area of Ontario International Airport (ONT) and was evaluated and found to be consistent with the policies and criteria of the Airport Land Use Compatibility Plan (ALUCP) for ONT; and

WHEREAS, the Application is a project pursuant to the California Environmental Quality Act (Public Resources Code Section 21000 et seq.) ("CEQA") and an initial study has been prepared to determine possible environmental impacts; and

WHEREAS, on July 18, 2016, the Development Advisory Board of the City of Ontario conducted a hearing and issued Decision No. DAB16-027, recommending the Planning Commission approve the Application; and

WHEREAS, as the first action on the Project, on July 26, 2016, the Planning Commission approved a resolution adopting a Mitigated Negative Declaration ("MND") and Mitigation Monitoring and Reporting Program, prepared pursuant to CEQA, the State CEQA Guidelines and the City of Ontario Local CEQA Guidelines, which indicated that all potential environmental impacts from the Project were less than significant or could be mitigated to a level of significance; and

WHEREAS, on July 26, 2016, the Planning Commission of the City of Ontario conducted a hearing to consider the MND, the initial study, and the Project, and concluded said hearing on that date; and

WHEREAS, all legal prerequisites to the adoption of this Resolution have occurred.

NOW, THEREFORE, IT IS HEREBY FOUND, DETERMINED, AND RESOLVED by the Planning Commission of the City of Ontario, as follows:

SECTION 1. As the decision-making body for the Project, the Planning Commission has reviewed and considered the information contained in the MND, the initial study, and the administrative record for the Project, including all written and oral evidence provided during the comment period. Based upon the facts and information contained in the MND, the initial study, and the administrative record, including all written and oral evidence presented to the Planning Commission, the Planning Commission finds as follows:

- a. The MND, initial study, and administrative record have been completed in compliance with CEQA, the State CEQA Guidelines and the City of Ontario Local CEQA Guidelines; and
- b. The MND and initial study contain a complete and accurate reporting of the environmental impacts associated with the Project and reflects the independent judgment of the Planning Commission; and
- c. There is no substantial evidence in the administrative record supporting a fair argument that the project may result in significant environmental impacts; and
- d. All environmental impacts of the Project are either insignificant or can be mitigated to a level of insignificance pursuant to the mitigation measures outlined in the MND, the Mitigation Monitoring and Reporting Program, and the initial study.
- SECTION 2. Based upon the substantial evidence presented to the Planning Commission during the above-referenced hearing and upon the specific findings set forth in Section 1 above, the Planning Commission hereby concludes as follows:
- a. The project is consistent with the Housing Element of the Policy Plan (General Plan) component of The Ontario Plan, as the project site is not one of the properties in the Available Land Inventory contained in Table A-3 (Available Land by Planning Area) of the Housing Element Technical Report Appendix.
- b. The proposed development at the proposed location is consistent with the goals, policies, plans and exhibits of the Vision, Policy Plan (General Plan), and City Council Priorities components of The Ontario Plan. The Project is compatible with adjoining sites in relation to location of buildings and surrounding industrial land uses. The existing site is developed with a legal non-conforming single-family residence and has been utilized for farming since 1936. Developing the site with an industrial use would further the Vision of The Ontario Plan in the immediate area.
- c. The proposed development is compatible with those on adjoining sites in relation to location of buildings, with particular attention to privacy, views, any physical constraint identified on the site and the characteristics of the area in which the site is located. The Project is compatible with adjoining sites in relation to location of buildings, with particular attention to privacy, views, any physical constraint identified on the site and the characteristics of the area in which the site is located. The proposed removal/demolition of the existing legal non-conforming single-family residence to allow for the proposed industrial development will contribute towards achieving greater land use compatibility within the vicinity.

- d. The proposed development will complement and/or improve upon the quality of existing development in the vicinity of the project and the minimum safeguards necessary to protect the public health, safety and general welfare have been required of the proposed project. The Project will complement the quality of existing development in the vicinity of the project and the minimum safeguards necessary to protect the public health, safety and general welfare have been required of the proposed project. The proposed location of the Development Plan and the proposed conditions under which it will operate or be maintained will be consistent with TOP Policy Plan and IG (General Industrial) zoning district and therefore not be detrimental to health; safety and welfare
- e. The proposed development is consistent with the development standards and design guidelines set forth in the Development Code, or applicable specific plan or planned unit development. The Development Plan complies with all applicable provisions of Development Code including those for the IG (General Industrial) zoning district.

SECTION 3. Based upon the findings and conclusions set forth in Sections 1 and 2 above, the Planning Commission hereby APPROVES the herein described Application, subject to each and every condition set forth in the Department reports, attached hereto and incorporated herein by this reference.

SECTION 4. The Applicant shall agree to defend, indemnify and hold harmless, the City of Ontario or its agents, officers, and employees from any claim, action or proceeding against the City of Ontario or its agents, officers or employees to attack, set aside, void or annul this approval. The City of Ontario shall promptly notify the applicant of any such claim, action or proceeding, and the City of Ontario shall cooperate fully in the defense.

SECTION 5. The documents and materials that constitute the record of proceedings on which these findings have been based are located at the City of Ontario City Hall, 303 East "B" Street, Ontario, California 91764. The custodian for these records is the City Clerk of the City of Ontario.

SECTION 6. The Secretary shall certify to the adoption of the Resolution.

ATTEST:

The Secretary Pro Tempore for the Planning Commission of the City of Ontario shall certify as to the adoption of this Resolution.

I hereby certify that the foregoing Resolution was duly and regularly introduced, passed and adopted by the Planning Commission of the City of Ontario at a regular meeting thereof held on the 26th day of July 2016, and the foregoing is a full, true and correct copy of said Resolution, and has not been amended or repealed.

Jim Willoughby Planning Commission Chairman
Scott Murphy Planning Director/Secretary of Planning Commission

Planning Commission Resolution File No. PDEV16-015 July 26, 2016 Page 7	
STATE OF CALIFORNIA) COUNTY OF SAN BERNARDINO) CITY OF ONTARIO)	
I, Marci Callejo, Secretary Pro Tempore of the Plar Ontario, DO HEREBY CERTIFY that foregoing Res passed and adopted by the Planning Commission meeting held on July 26, 2016, by the following roll	solution No. PC16- <mark>[insert #]</mark> was duly of the City of Ontario at their regular
AYES:	
NOES:	
ABSENT:	
ABSTAIN:	
	rci Callejo cretary Pro Tempore



Planning Department; Land Development Section Conditions of Approval

Prepared: July 18, 2016

File No: PDEV16-015, PMTT16-009 & PHP16-008

Related Files: n/a

Project Description: A Tentative Parcel Map (**File No. PMTT16-009; PM19737**) to subdivide 4.8 acres of land into two parcels, in conjunction with a Development Plan (**File No. PDEV16-015**) to construct 2 industrial buildings totaling 107,750 square feet and a Certificate of Appropriateness (**File No. PHP16-008**) to facilitate the demolition of an existing Tier III historic eligible structure (a 1936 Mediterranean Revival Single-Family Residence) to accommodate the proposed industrial development, within the IG (General Industrial) zoning district, located at 530 South Magnolia Avenue. APNs: 1011-201-10 and 1011-201-11; **submitted by Shaw Development Company, LLC.**

Prepared By: Lorena Mejia

<u>Phone</u>: 909.395.2276 (direct) <u>Email</u>: Imejia@ontarioca.gov

The Planning Department, Land Development Section, conditions of approval applicable to the above-described Project, are listed below. The Project shall comply with each condition of approval listed below:

- **1.0 Standard Conditions of Approval.** The project shall comply with the *Standard Conditions for New Development*, adopted by City Council Resolution No. 2010-021 on March 16, 2010. A copy of the *Standard Conditions for New Development* may be obtained from the Planning Department or City Clerk/Records Management Department.
- **2.0 Special Conditions of Approval.** In addition to the *Standard Conditions for New Development* identified in condition no. 1.0, above, the project shall comply with the following special conditions of approval:

2.1 Time Limits.

- (a) Tentative Parcel/Tract Map approval shall become null and void 2 years following the effective date of application approval, unless the final parcel/tract map has been recorded, or a time extension has been approved by the Planning Commission pursuant to Development Code Section 2.02.025 (Time Limits and Extensions). This Permit does not supersede any individual time limits specified herein for performance of specific conditions or improvements.
- **(b)** Development Plan approval shall become null and void 2 years following the effective date of application approval, unless a building permit is issued and construction is commenced, and diligently pursued toward completion, or a time extension has been approved by the Planning Director. This condition does not supersede any individual time limits specified herein, or any other departmental conditions of approval applicable to the Project, for the performance of specific conditions or improvements.

2.2 Subdivision Map.

Page 2 of 5

- (a) The Final Tract/Parcel Map shall be in conformance with the approved Tentative Tract/Parcel Map on file with the City. Variations rom the approved Tentative Tract/Parcel Map may be reviewed and approved by the Planning Department. A substantial variation from the approved Tentative Tract/Parcel Map may require review and approval by the Planning Commission, as determined by the Planning Director.
- **(b)** Tentative Tract/Parcel Map approval shall be subject to all conditions, requirements and recommendations from all other departments/agencies provided on the attached reports/memorandums.
- (c) Pursuant to California Government Section 66474.9, the subdivider agrees that it will defend, indemnify, and hold harmless the City of Ontario or its agents, officers and employees from any claim, action or proceeding against the City of Ontario or its agents, officers or employees to attack, set aside, void or annul any approval of the City of Ontario, whether by its City Council, Planning Commission or other authorized board or officer of this subdivision, which action is brought within the time period provided for in Government Code Section 66499.37. The City of Ontario shall promptly notify the subdivider of any such claim, action or proceeding and the City of Ontario shall cooperate fully in the defense.
 - **2.3** General Requirements. The Project shall comply with the following general requirements:
- (a) All construction documentation shall be coordinated for consistency, including, but not limited to, architectural, structural, mechanical, electrical, plumbing, landscape and irrigation, grading, utility and street improvement plans. All such plans shall be consistent with the approved entitlement plans on file with the Planning Department.
- **(b)** The project site shall be developed in conformance with the approved plans on file with the City. Any variation from the approved plans must be reviewed and approved by the Planning Department prior to building permit issuance.
- **(c)** The herein-listed conditions of approval from all Coty departments shall be included in the construction plan set for project, which shall be maintained on site during project construction.

2.4 Landscaping.

- (a) The Project shall provide and continuously maintain landscaping and irrigation systems in compliance with the provisions of Ontario Development Code Division 6.05 (Landscaping).
- **(b)** Comply with the conditions of approval of the Planning Department; Landscape Planning Section.
- **(c)** Landscaping shall not be installed until the Landscape and Irrigation Construction Documentation Plans required by Ontario Development Code Division 6.05 (Landscaping) have been approved by the Landscape Planning Section.
- **(d)** Changes to approved Landscape and Irrigation Construction Documentation Plans, which affect the character or quantity of the plant material or irrigation system design, shall be resubmitted for approval of the revision by the Landscape Planning Section, prior to the commencement of the changes.
- **2.5** <u>Walls and Fences</u>. All Project walls and fences shall comply with the requirements of Ontario Development Code Division 6.02 (Walls, Fences and Obstructions).
 - 2.6 Parking, Circulation and Access.

- (a) The Project shall comply with the applicable off-street parking, loading and lighting requirements of City of Ontario Development Code Division 6.03 (Off-Street Parking and Loading).
- **(b)** All drive approaches shall be provided with an enhanced pavement treatment. The enhanced paving shall extend from the back of the approach apron, into the site, to the first intersecting drive aisle or parking space.
- **(c)** Areas provided to meet the City's parking requirements, including off-street parking and loading spaces, access drives, and maneuvering areas, shall not be used for the outdoor storage of materials and equipment, nor shall it be used for any other purpose than parking.
- **(d)** The required number of off-street parking spaces and/or loading spaces shall be provided at the time of site and/or building occupancy. All parking and loading spaces shall be maintained in good condition for the duration of the building or use.
- **(e)** Parking spaces specifically designated and conveniently located for use by the physically disabled shall be provided pursuant to current accessibility regulations contained in State law (CCR Title 24, Part 2, Chapters 2B71, and CVC Section 22507.8).
- **(f)** Bicycle parking facilities, including bicycle racks, lockers, and other secure facilities, shall be provided in conjunction with development projects pursuant to current regulations contained in CALGreen (CAC Title 24, Part 11).

2.7 Outdoor Loading and Storage Areas.

- (a) Loading facilities shall be designed and constructed pursuant to Development Code Division 6.03 (Off-Street Parking and Loading).
- **(b)** Areas designated for off-street parking, loading, and vehicular circulation and maneuvering, shall not be used for the outdoor storage of materials or equipment.
- **(c)** Outdoor loading and storage areas, and loading doors, shall be screened from public view pursuant to the requirements of Development Code Paragraph 6.02.025.A.2 (Screening of Outdoor Loading and Storage Areas, and Loading Doors) Et Seg.
- **(d)** Outdoor loading and storage areas shall be provided with gates that are view-obstructing by one of the following methods:
- (i) Construct gates with a perforated metal sheet affixed to the inside of the gate surface (50 percent screen); or
- (ii) Construct gates with minimum one-inch square tube steel pickets spaced at maximum 2-inches apart.
- **(e)** The minimum gate height for screen wall openings shall be established based upon the corresponding wall height, as follows:

Screen Wall Height	Minimum Gate Height
14 feet:	10 feet
12 feet:	9 feet
10 feet:	8 feet

Planning Department; Land Development Section: Conditions of Approval

File No.: PDEV16-015, PMTT16-009 & PHP16-008

Page 4 of 5

8 feet:	8 feet
6 feet:	6 feet

2.8 Site Lighting.

- (a) All off-street parking facilities shall be provided with nighttime security lighting pursuant to Ontario Municipal Code Section 4-11.08 (Special Residential Building Provisions) and Section 4-11.09 (Special Commercial/Industrial Building Provisions), designed to confine emitted light to the parking areas. Parking facilities shall be lighted from sunset until sunrise, daily, and shall be operated by a photocell switch.
- **(b)** Unless intended as part of a master lighting program, no operation, activity, or lighting fixture shall create illumination on any adjacent property.

2.9 Mechanical and Rooftop Equipment.

- (a) All exterior roof-mounted mechanical, heating and air conditioning equipment, and all appurtenances thereto, shall be completely screened from public view by parapet walls or roof screens that are architecturally treated so as to be consistent with the building architecture.
- **(b)** All ground-mounted utility equipment and structures, such as tanks, transformers, HVAC equipment, and backflow prevention devices, shall be located out of view from a public street, or adequately screened through the use of landscaping and/or decorative low garden walls.
- **2.10** <u>Security Standards</u>. The Project shall comply with all applicable requirements of Ontario Municipal Code Title 4 (Public Safety), Chapter 11 (Security Standards for Buildings).
- **2.11** Signs. All Project signage shall comply with the requirements of Ontario Development Code Division 8.1 (Sign Regulations).
- **2.12** <u>Sound Attenuation</u>. The Project shall be constructed and operated in a manner so as not to exceed the maximum interior and exterior noised levels set forth in Ontario Municipal Code Title 5 (Public Welfare, Morals, and Conduct), Chapter 29 (Noise).

2.13 <u>Environmental Review</u>.

- (a) The Application is a project pursuant to the California Environmental Quality Act (Public Resources Code Section 21000 Et Seq.) ("CEQA") and an initial study has been prepared to determine possible environmental impacts. On the basis of the initial study, which indicated that all potential environmental impacts from the Project were less than significant or could be mitigated to a level of insignificance, a **Mitigated Negative Declaration** was prepared pursuant to CEQA, the State CEQA Guidelines and the City of Ontario Local CEQA Guidelines. Furthermore, to ensure that the mitigation measures are implemented, a **Mitigation Monitoring and Reporting Program** has been prepared for the Project pursuant to CEQA Guidelines Section 15097, which specifies responsible agencies/departments, monitoring frequency, timing and method of verification and possible sanctions for non-compliance with mitigation measures. All mitigation measures listed in the **Mitigation Monitoring and Reporting Program** shall be a condition of project approval, and are incorporated herein by this reference.
- **(b)** If human remains are found during project grading/excavation/construction activities, the area shall not be disturbed until any required investigation is completed by the County Coroner and Native American consultation has been completed (if deemed applicable).

Planning Department; Land Development Section: Conditions of Approval

File No.: PDEV16-015, PMTT16-009 & PHP16-008

Page 5 of 5

- **(c)** If any archeological or paleontological resources are found during project grading/excavation/construction, the area shall not be disturbed until the significance of the resource is determined. If determined to be significant, the resource shall be recovered by a qualified archeologist or paleontologist consistent with current standards and guidelines, or other appropriate measures implemented.
- **2.14** Indemnification. The applicant shall agree to defend, indemnify and hold harmless, the City of Ontario or its agents, officers, and employees from any claim, action or proceeding against the City of Ontario or its agents, officers or employees to attack, set aside, void or annul any approval of the City of Ontario, whether by its City Council, Planning Commission or other authorized board or officer. The City of Ontario shall promptly notify the applicant of any such claim, action or proceeding, and the City of Ontario shall cooperate fully in the defense.

2.15 Additional Fees.

- (NOD) filing fee shall be provided to the Planning Department. The fee shall be paid by check, made payable to the "Clerk of the Board of Supervisors", which shall be forwarded to the San Bernardino County Clerk of the Board of Supervisors, along with all applicable environmental forms/notices, pursuant to the requirements of the California Environmental Quality Act (CEQA). Failure to provide said fee within the time specified may result in a 180-day extension to the statute of limitations for the filing of a CEQA lawsuit.
- **(b)** After the Project's entitlement approval, and prior to issuance of final building permits, the Planning Department's <u>Plan Check</u> and <u>Inspection</u> fees shall be paid at the rate established by resolution of the City Council.

2.16 Additional Requirements.

(a) Prior to the issuance of a grading permit, the project applicant shall contact the Gabrieleno Band of Mission Indians-Kizh Nation and provide the tribe with written notification of the project's ground disturbing activities and provide the tribe an opportunity to have a tribal monitor on-site during these activities. A copy of the written notification shall be provided to the Planning Department prior to the issuance of the first grading permit.



ENGINEERING DEPARTMENT CONDITIONS OF APPROVAL

(Engineering Services Division [Land Development and Environmental], Traffic/Transportation Division, Ontario Municipal Utilities Company, IT, and Management Services Department conditions incorporated herein)

DEVELOPMENT PLAN OTHER	⊠ PARCE	CIL MAP TRACT MAP ONDOMINIUM PURPOSES	
PROJECT FILE NO. PM 19737 RELATED FILE NO(S). PDEV16-015/PMTT16-009/PHP16-008			
⊠ OR	RIGINAL 🗌 F	REVISED:/_/_	
CITY PROJECT ENGINEER	& PHONE NO:	Omar Gonzalez, PE (909)395-2147	
CITY PROJECT PLANNER & PHONE NO:		Lorena Mejia (909)395-2276	
DAB MEETING DATE:		July 18, 2016	
PROJECT NAME / DESCRIPTION: LOCATION:		Subdivision of two parcels on 4.7 acres of land for the construction of 2 industrial buildings within the IG (General Industrial) zoning district. 530 South Magnolia Avenue	
APPLICANT:		Shaw Development Company	
REVIEWED BY:		Bryan Lirley, P.E. Date Senior Associate Civil Engineer	
APPROVED BY:		Khoi Do, P.E. Assistant City Engineer	

Last Revised: 6/22/2016

Project File No.: PM 19737/PDEV16-015... ATT16-009/PHP16-008

Project Engineer: Omar Gonzalez

Date: July 18, 2016



THIS PROJECT SHALL COMPLY WITH THE REQUIREMENTS SET FORTH IN THE GENERAL STANDARD CONDITIONS OF APPROVAL ADOPTED BY THE CITY COUNCIL (RESOLUTION NO. 2010-021) AND THE PROJECT SPECIFIC CONDITIONS OF APPROVAL SPECIFIED IN HEREIN. ONLY APPLICABLE CONDITIONS OF APPROVAL ARE CHECKED. THE APPLICANT SHALL BE RESPONSIBLE FOR THE COMPLETION OF ALL APPLICABLE CONDITIONS OF APPROVAL PRIOR TO FINAL MAP OR PARCEL MAP APPROVAL, ISSUANCE OF PERMITS AND/OR OCCUPANCY CLEARANCE, AS SPECIFIED IN THIS REPORT.

1.	PRIOF	R TO FINAL MAP OR PARCEL MAP APPROVAL, APPLICANT SHALL: Check Whe Complete	n
\boxtimes	1.01	Dedicate to the City of Ontario, the right-of-way, described below: 1. Three feet along Magnolia Avenue frontage (Ultimate half width right of way of 33 feet) 2. Three feet along State Street frontage (Ultimate half width right of way of 33 feet) 3. Property line corner 'cut-back' at the southwest curb return of the intersection of State Street and Magnolia Avenue in accordance to City of Ontario Standard Drawing No. 1301.	
	1.02	Dedicate to the City of Ontario, the following easement(s):	
	1.03	Restrict vehicular access to the site as follows:	
	1.04	Vacate the following street(s) and/or easement(s):	
	1.05	Submit a copy of a recorded private reciprocal use agreement or easement. The agreement or easement shall ensure, at a minimum, common ingress and egress and joint maintenance of all common access areas and drive aisles.	
	1.06	Provide (original document) Covenants, Conditions and Restrictions (CC&Rs) as applicable to the project and as approved by the City Attorney and the Engineering and Planning Departments, ready for recordation with the County of San Bernardino. The CC&Rs shall provide for, but not be limited to, common ingress and egress, joint maintenance responsibility for all common access improvements, common facilities, parking areas, utilities, median and landscaping improvements and drive approaches, in addition to maintenance requirements established in the Water Quality Management Plan (WQMP), as applicable to the project. The CC&Rs shall also address the maintenance and repair responsibility for public improvements/utilities (sewer, water, storm drain, recycled water, etc.) located within open space/easements. In the event of any maintenance or repair of these facilities, the City shall only restore disturbed areas to current City Standards.	
	1.07	File an application for Reapportionment of Assessment, together with payment of a reapportionment processing fee, for each existing assessment district listed below. Contact the Management Services Department at (909) 395-2124 regarding this requirement.	
		(1)	
		(2)	
	1.08	File a Consent and Waiver to Annexation agreement, together with an annexation processing fee, to annex the subject property to a Street Lighting Maintenance Assessment District (SLMD). The agreement and fee shall be submitted a minimum of three (3) months prior to, and the annexation shall be completed, prior to final subdivision map approval or issuance of building permits, whichever occurs first. An annual special assessment shall be levied in the SLMD and will be collected along with annual property taxes. The special assessment will provide funding for costs associated with the annual operation and maintenance of the street lighting facilities and appurtenances that serve the property. Contact Management Services at (909) 395-2124 regarding this requirement.	
	1.09	File an application, together with an initial deposit (if required), to establish a Community Facilities District (CFD) pursuant to the Mello-Roos Community Facilities District Act of 1982. The application and fee shall be submitted a minimum of three (3) months prior to final subdivision map approval, and the CFD shall be established prior to final subdivision map approval or issuance of building permits,	

Project File No.: PM 19737/PDEV16-015....\(ATT16-009/PHP16-008\)
Project Engineer: Omar Gonzalez
Date: July 18, 2016



		whichever occurs first. The CFD shall be established upon the subject property to provide funding for various City services. An annual special tax shall be levied upon each parcel or lot in an amount to be determined. The special tax will be collected along with annual property taxes. The City shall be the sole lead agency in the formation of any CFD. Contact Management Services at (909) 395-2353 to initiate the CFD application process.	
	1.10	New Model Colony (NMC) Developments:	
		☐ 1) Provide evidence of final cancellation of Williamson Act contracts associated with this tract, prior to approval of any final subdivision map. Cancellation of contracts shall have been approved by the City Council.	
		 2) Provide evidence of sufficient storm water capacity availability equivalents (Certificate of Storm Water Treatment Equivalents). 	
		☐ 3) Provide evidence of sufficient water availability equivalents (Certificate of Net MDD Availability).	
	1.11	Other conditions: 1. Provide private cross lot drainage easement between both proposed parcels. 2. Prior to submittal of final map review, provide updated title report and subdivision guarantee.	
2.	PRIOF	TO ISSUANCE OF ANY PERMITS, APPLICANT SHALL:	
			SERVICE
	A. GEN (Permi	s includes Grading, Building, Demolition and Encroachment)	
\boxtimes	2.01	Record Parcel Map No. 19737 pursuant to the Subdivision Map Act and in accordance with the City of Ontario Municipal Code.	
\boxtimes	2.02	Submit a duplicate photo mylar of the recorded map to the City Engineer's office.	
	2.03	Note that the subject parcel is a recognized parcel in the City of Ontario per	
	2.04	Note that the subject parcel is an 'unrecognized' parcel in the City of Ontario and shall require a Certificate of Compliance to be processed unless a deed is provided confirming the existence of the parcel prior to the date of	
	2.05	Apply for a: ☐ Certificate of Compliance with a Record of Survey; ☐ Lot Line Adjustment	
		☐ Make a Dedication of Easement.	
	2.06	Provide (original document) Covenants, Conditions and Restrictions (CC&R's), as applicable to the project, and as approved by the City Attorney and the Engineering and Planning Departments, ready for recordation with the County of San Bernardino. The CC&R's shall provide for, but not be limited to, common ingress and egress, joint maintenance of all common access improvements, common facilities, parking areas, utilities and drive approaches in addition to maintenance requirements established in the Water Quality Management Plan (WQMP), as applicable to the project.	
\boxtimes	2.07	Submit a soils/geology report.	
\boxtimes	2.08	Other Agency Permit/Approval: Submit a copy of the approved permit and/or other form of approval of the project from the following agency or agencies:	
		State of California Department of Transportation (Caltrans)	
		San Bernardino County Road Department (SBCRD)	
		San Bernardino County Flood Control District (SBCFCD)	

Page 3 of 12

Project File No.: PM 19737/PDEV16-010...MTT16-009/PHP16-008 Project Engineer: Omar Gonzalez Date: July 18, 2016



	Federal Emergency Management Agency (FEMA) Cucamonga Valley Water District (CVWD) for sewer/water service United States Army Corps of Engineers (USACE) California Department of Fish & Game Inland Empire Utilities Agency (IEUA) Other: County of San Bernardino (well abandonment permit)	
2.09	Dedicate to the City of Ontario the right-of-way described below:	
	feet on	
	Property line corner 'cut-back' required at the intersection ofand	
2.10	Dedicate to the City of Ontario the following easement(s):	
2.11	New Model Colony (NMC) Developments: 1) Submit a copy of the permit from the San Bernardino County Health Department to the Engineering Department and the Ontario Municipal Utilities Company (OMUC) for the	
	destruction/abandonment of the on-site water well. The well shall be destroyed/abandoned in accordance with the San Bernardino County Health Department guidelines. 2) Make a formal request to the City of Ontario Engineering Department for the proposed temporary use of an existing agricultural water well for purposes other than agriculture, such as grading, dust control, etc. Upon approval, the Applicant shall enter into an agreement with the City of Ontario and pay any applicable fees as set forth by said agreement.	
	☐ 3) Design proposed retaining walls to retain up to a maximum of three (3) feet of earth. In no case shall a wall exceed an overall height of nine (9) feet (i.e. maximum 6-foot high wall on top of a maximum 3-foot high retaining wall.	
2.12	Submit a security deposit to the Engineering Department to guarantee construction of the public improvements required herein. Security deposit shall be in accordance with the City of Ontario Municipal Code. Security deposit will be eligible for release, in accordance with City procedure, upon completion and acceptance of said public improvements.	
2.13	Other conditions:	
	BLIC IMPROVEMENTS tached Exhibit 'A' for plan check submittal requirements.)	
2.14	Design and construct full public improvements in accordance with the City of Ontario Municipal Code, current City standards and specifications, master plans and the adopted specific plan for the area, if any. These public improvements shall include, but not be limited to, the following (checked boxes):	

Page 4 of 12 Last Revised 5/5/2015



Improvement	Magnolia Avenue	State Street		
Curb and Gutter	New; 24 ft. from C/L Replace damaged Remove and replace	New; 20 ft. from C/L Replace damaged Remove and replace	New; ft. from C/L Replace damaged Remove and replace	New; ft. from C/L Replace damaged Remove and replace
AC Pavement	Replacement Widen 10 additional feet along frontage, including pavm't transitions	Replacement Widen 10 additional feet along frontage, including pavm't transitions	Replacement Widen additional feet along frontage, including pavm't transitions	Replacement Widen additional feet along frontage, including pavm't transitions
PCC Pavement (Truck Route Only)	New Modify existing	New Modify existing	New Modify existing	New Modify existing
Drive Approach	New Remove and replace replace	New Remove and replace replace	New Remove and replace replace	New Remove and replace replace
Sidewalk	New Remove and replace	New Remove and replace	New Remove and replace	New Remove and replace
ADA Access Ramp	New Remove and replace	New Remove and replace	New Remove and replace	New Remove and replace
Parkway	Trees Landscaping (w/irrigation)	Trees Landscaping (w/irrigation)	Trees Landscaping (w/irrigation)	Trees Landscaping (w/irrigation)
Raised Landscaped Median	New Remove and replace	New Remove and replace	New Remove and replace	New Remove and replace
Fire Hydrant	New Relocation	New Relocation	New Relocation	New Relocation
Sewer (see Sec. 2.C)	Main Lateral	Main Lateral	Main Lateral	Main Lateral
Water (see Sec. 2.D)	Main Service	Main Service	Main Service	Main Service



	Main	Main	Main	Main
Recycled Water (see Sec. 2.E)	Service	Service	Service	Service
Traffic Signal System (see Sec. 2.F)	New Modify existing	New Modify existing	New Modify existing	New Modify existing
Traffic Signing and Striping (see Sec. 2.F)	New Modify existing	New Modify existing	New Modify existing	New Modify existing
Street Light (see Sec. 2.F)	New Relocation	New Relocation	New Relocation	New Relocation
Bus Stop Pad or Turn-out (see Sec. 2.F)	New Modify existing	New Modify existing	New Modify existing	New Modify existing
Storm Drain (see Sec. 2G)	Main Lateral	Main Lateral	Main Lateral	Main Lateral
Overhead Utilities	Underground Relocate	Underground Relocate	Underground Relocate	Underground Relocate
Removal of Improvements				
Fiber Optic Conduits (see Sec. 2.18)	New New	New		
Construction of location of the location	mprovements listed on of improvements f power poles shall be phalt concrete (AC) gr	may require the relo be in accordance wit	ocation of utility pol th City Standards 12	216 and 1217.
			SEG 98 100 E	
approved street see Minimum limits of r curb/gutter. 'Pothol	Il pavement structura ction design, and in reconstruction shall le' verification of exi ral of street improver	accordance to City of be along property fro sting pavement sec-	of Ontario Standard ontage, from street	Drawing No. 1011. centerline to
sewer service to the	with the Cucamonga e site. This property on to the City verifying	is within the area s	erved by the CVWD	and Applicant shall
Other conditions:	d install fiber optic c	onduits along proje	ct frontages per atta	sched Fiber Optic

Page 6 of 12

2.15

2.17

2.18

2.16

Project File No.: PM 19737/PDEV16-01....MTT16-009/PHP16-008

Project Engineer: Omar Gonzalez

C. SEWER

Date: July 18, 2016



exhibit.

2. Solid Waste bin enclosures shall be designed and constructed in accordance to the City's "Solid Waste Department Refuse and Recycling Planning Manual"

\boxtimes	2.19	An 8 inch sewer main is available for connection by this project in Magnolia Avenue (Ref: Sewer plan bar code: \$13382)	
	2.20	Design and construct a sewer main extension. A sewer main is not available for direct connection. The closest main is approximately feet away.	
	2.21	Submit documentation that shows expected peak loading values for modeling the impact of the subject project to the existing sewer system. The project site is within a deficient public sewer system area. Applicant shall be responsible for all costs associated with the preparation of the model. Based on the results of the analysis, Applicant may be required to mitigate the project impact to the deficient public sewer system, including, but not limited to, upgrading of existing sewer main(s), construction of new sewer main(s) or diversion of sewer discharge to another sewer.	
\boxtimes	2.22	Other conditions: 1. Design and construct a sewer extension in Magnolia Avenue northerly, from the project's southerly property line to a point where the northerly parcel will be able to connect to the sewer extension via a standard City sewer lateral 2. A monitoring manhole will be required for each building.	
	D. WA	TER	
\boxtimes	2.23	An 8 inch water main is available for connection by this project in Magnolia Avenue (Ref: Water plan bar code: W11555)	
	2.24	Design and construct a water main extension. A water main is not available for direct connection. The closest main is approximately feet away.	
	2.25	Submit documentation that shows expected peak demand water flows for modeling the impact of the subject project to the existing water system. The project site is within a deficient public water system area. Applicant shall be responsible for all costs associated with the preparation of the model. Based on the results of the analysis, Applicant may be required to mitigate the project impacts to the deficient public water system, including, but not limited to upgrading of the existing water main(s) and/or construction of a new main(s).	
	2.26	Design and construct appropriate cross-connection protection for new potable water and fire service connections. Appropriate protection shall be based upon the degree of hazard per Title 17 of the California Code of Regulations. The minimum requirement is the installation of a backflow prevention device per current City standards. All existing potable water and fire services that do not meet the current minimum level of protection shall be upgraded (retrofitted) with the appropriate backflow protection assembly per current City standards.	
	2.27	Request a water flow test to be conducted, to determine if a water main upgrade is necessary to achieve required fire flow for the project. The application is available on the City website (www.ci.ontario.ca.us) or Applicant can contact the City of Ontario Fire Department at (909) 395-2029 to coordinate scheduling of this test. Applicant shall design and construct a water main upgrade if the water flow test concludes that an upgrade is warranted.	
	2.28	Other conditions: 1. Existing agricultural well shall be abandoned/destroyed per County of San Bernardino Permit requirements. Provide City with a copy of said permit prior to construction. 2. Each parcel shall have its own domestic, fire, and irrigation meter/connection.	

Project File No.: PM 19737/PDEV16-01..../ATT16-009/PHP16-008 Project Engineer: Omar Gonzalez Date: July 18, 2016



	E. KEC	TCLED WATER	
	2.29	Ainch recycled water main is available for connection by this project in (Ref: Recycled Water plan bar code:)	
	2.30	Design and construct an on-site recycled water system for this project. A recycled water main does exist in the vicinity of this project.	
	2.31	Design and construct an on-site recycled water ready system for this project. A recycled water main does not currently exist in the vicinity of this project, but is planned for the near future. Applicant shall be responsible for construction of a connection to the recycled water main for approved uses, when the main becomes available. The cost for connection to the main shall be borne solely by Applicant.	
	2.32	Submit two (2) hard copies and one (1) electronic copy, in PDF format, of the Engineering Report (ER), for the use of recycled water, to the OMUC for review and subsequent submittal to the California Department of Public Health (CDPH) for final approval.	
		Note: The OMUC and the CDPH review and approval process will be approximately three (3) months. Contact the Ontario Municipal Utilities Company at (909) 395-2647 regarding this requirement.	
	2.33	Other conditions:	
	F. TRA	FFIC / TRANSPORTATION	
	2.34	Submit a focused traffic impact study, prepared and signed by a Traffic/Civil Engineer registered in the State of California. The study shall address, but not be limited to, the following issues as required by the City Engineer: 1. On-site and off-site circulation 2. Traffic level of service (LOS) at 'build-out' and future years 3. Impact at specific intersections as selected by the City Engineer	
	2.35	 Other conditions: The Applicant/Developer shall be responsible to design and construct improvements along State Street and Magnolia Avenue as necessary, including, but not limited to, drainage, curb and gutter, sidewalk, and landscaping improvements. Improvements may require the relocation of utility poles along the project frontages. The Applicant/Developer shall be responsible to design and construct an in-fill public street light along the property frontages of State Street and Magnolia Avenue in accordance with the Traffic and Transportation Design Guidelines Section 1.4 Street Light Plans, City of Ontario Standard Drawing No. 5101, and to the satisfaction of the City Engineer. The project frontages of State Street and Magnolia Avenue shall be signed "No Parking Anytime." The applicant/Developer is required to design and construct the project driveways in accordance with the City of Ontario Standard Drawing No. 1204. Radius of southwest curb return shall be 40 feet in accordance with City of Ontario Standard Drawing No. 1106 	
	G. DR	AINAGE / HYDROLOGY	
	2.36	Submit a hydrology study and drainage analysis, prepared and signed by a Civil Engineer registered in the State of California. The study shall be prepared in accordance with the San Bernardino County Hydrology Manual and City of Ontario standards and guidelines. Additional drainage facilities, including, but not limited to, improvements beyond the project frontage, may be required to be designed and constructed, by Applicant, as a result of the findings of this study.	
\boxtimes	2.37	Design and construct a storm water detention facility on the project site. An adequate drainage facility to accept additional runoff from the site does not currently exist downstream of the	

Project File No.: PM 19737/PDEV16-01...MTT16-009/PHP16-008 Project Engineer: Omar Gonzalez Date: July 18, 2016



		project. 100-year post-development flows from the site shall not exceed 80% of 100-year predevelopment flows, in accordance with the approved hydrology study and improvement plans.	
	2.38	Submit a copy of a recorded private drainage easement or drainage acceptance agreement to the Engineering Department for the acceptance of any increase to volume and/or concentration of historical drainage flows onto adjacent property, prior to approval of the grading plan for the project.	
	2.39	Comply with the City of Ontario Flood Damage Prevention Ordinance (Ordinance No. 2409). The project site or a portion of the project site is within the Special Flood Hazard Area (SFHA) as indicated on the Flood Insurance Rate Map (FIRM) and is subject to flooding during a 100 year frequency storm. The site plan shall be subject to the provisions of the National Flood Insurance Program.	_
	2.40	Not used.	
	2.41	Other conditions:	
	H. ST	ORM WATER QUALITY / NATIONAL POLLUTANT DISCHARGE AND ELIMINATION SYSTEM S)	
	2.42	401 Water Quality Certification/404 Permit – Submit a copy of any applicable 401 Certification or 404 Permit for the subject project to the City project engineer. Development that will affect any body of surface water (i.e. lake, creek, open drainage channel, etc.) may require a 401 Water Quality Certification from the California Regional Water Quality Control Board, Santa Ana Region (RWQCB) and a 404 Permit from the United States Army Corps of Engineers (USACE). The groups of water bodies classified in these requirements are perennial (flow year round) and ephemeral (flow during rain conditions, only) and include, but are not limited to, direct connections into San Bernardino County Flood Control District (SBCFCD) channels. If a 401 Certification and/or a 404 Permit are not required, a letter confirming this from Applicant's engineer shall be submitted. Contact information: USACE (Los Angeles District) (213) 452-3414; RWQCB (951) 782-4130.	
\boxtimes	2.43	Submit a Water Quality Management Plan (WQMP). This plan shall be approved by the Engineering Department prior to approval of any grading plan. The WQMP shall be submitted, utilizing the current San Bernardino County Stormwater Program template, available at: http://www.sbcounty.gov/dpw/land/npdes.asp .	
\boxtimes	2.44	Other conditions:	
		 If 100% of on-site stormwater runoff is directed into the chamber systems, without a high- flow diversion system, the proposed gravity separators must be sized to prevent re- suspension of retained solids, during large storm events and emergency overflows must be installed to prevent surcharge of floating debris out of the gravity separator units, to the street. This problem needs to be addressed in your overflow drainage design. 	
		 Following Site Plan approval, Construction/Grading Plans for this project shall include access manholes installed for inspection/cleaning/maintenance of each underground system and inspect-ion ports for determining proper drawdown, within 48 hours of rain events. 	

J. SPECIAL DISTRICTS

Last Revised 5/5/2015 Page 9 of 12 Project File No.: PM 19737/PDEV16-01 MTT16-009/PHP16-008 Project Engineer: Omar Gonzalez Date: July 18, 2016



	2.45	File an application, together with an initial payment deposit (if required), to establish a Community Facilities District (CFD) pursuant to the Mello-Roos Community facilities District Act of 1982. The application and fee shall be submitted a minimum three (3) months prior to final subdivision map approval, and the CFD shall be established prior to final subdivision map approval or issuance of building permits, whichever occurs first. The CFD shall be established upon the subject property to provide funding for various City services. An annual special tax shall be levied upon each parcel or lot in an amount to be determined. The special tax will be collected along with annual property taxes. The City shall be the sole lead agency in the formation of any CFD. Contact the Management Services Department at (909) 395-2353 to initiate the CFD application process.	
	2.46	File a Consent and Waiver to Annexation agreement, together with an annexation processing fee, to annex the subject property to a Street Lighting Maintenance Assessment District (SLMD). The agreement and fee shall be submitted three (3) months prior to, and the annexation shall be completed prior to, final subdivision map approval or issuance of building permits, whichever occurs first. An annual special assessment shall be levied in the SLMD and will be collected along with annual property taxes. The special assessment will provide funding for costs associated with the annual operation and maintenance of the street lighting facilities and appurtenances that serve the property. Contact the Management Services Department at (909) 395-2124, regarding this requirement.	
	2.47	Other conditions:	
3.	PRIOR	R TO ISSUANCE OF A CERTIFICATE OF OCCUPANCY, APPLICANT SHALL:	
	3.01	Set new monuments in place of any monuments that have been damaged or destroyed as a result of construction of the subject project. Monuments shall be set in accordance with City of Ontario standards and to the satisfaction of the City Engineer.	
	3.01 3.02	result of construction of the subject project. Monuments shall be set in accordance with City of	
		result of construction of the subject project. Monuments shall be set in accordance with City of Ontario standards and to the satisfaction of the City Engineer.	
		result of construction of the subject project. Monuments shall be set in accordance with City of Ontario standards and to the satisfaction of the City Engineer. Complete all requirements for recycled water usage. 1) Procure from the OMUC a copy of the letter of confirmation from the California Department of Public Health (CDPH) that the Engineering Report (ER) has been reviewed and the subject site is	
		result of construction of the subject project. Monuments shall be set in accordance with City of Ontario standards and to the satisfaction of the City Engineer. Complete all requirements for recycled water usage. 1) Procure from the OMUC a copy of the letter of confirmation from the California Department of Public Health (CDPH) that the Engineering Report (ER) has been reviewed and the subject site is approved for the use of recycled water. 2) Obtain clearance from the OMUC confirming completion of recycled water improvements and	
		result of construction of the subject project. Monuments shall be set in accordance with City of Ontario standards and to the satisfaction of the City Engineer. Complete all requirements for recycled water usage. 1) Procure from the OMUC a copy of the letter of confirmation from the California Department of Public Health (CDPH) that the Engineering Report (ER) has been reviewed and the subject site is approved for the use of recycled water. 2) Obtain clearance from the OMUC confirming completion of recycled water improvements and passing of shutdown tests and cross connection inspection, upon availability/usage of recycled water. 3) Complete education training of on-site personnel in the use of recycled water, in accordance	
	3.02	result of construction of the subject project. Monuments shall be set in accordance with City of Ontario standards and to the satisfaction of the City Engineer. Complete all requirements for recycled water usage. 1) Procure from the OMUC a copy of the letter of confirmation from the California Department of Public Health (CDPH) that the Engineering Report (ER) has been reviewed and the subject site is approved for the use of recycled water. 2) Obtain clearance from the OMUC confirming completion of recycled water improvements and passing of shutdown tests and cross connection inspection, upon availability/usage of recycled water. 3) Complete education training of on-site personnel in the use of recycled water, in accordance with the ER, upon availability/usage of recycled water.	

Page 10 of 12 Last Revised 5/5/2015

Project File No.: PM 19737/PDEV16-01. MTT16-009/PHP16-008

Project Engineer: Omar Gonzalez

Date: July 18, 2016



EXHIBIT 'A'

ENGINEERING DEPARTMENTFirst Plan Check Submittal Checklist

Project Number: PDEV16-015 and Parcel Map No. 19737

The following items are	e required to be	included with the	first plan	check submittal:
-------------------------	------------------	-------------------	------------	------------------

1.	□ A copy of this check list
2.	□ Payment of fee for Plan Checking
3.	☑ One (1) copy of Engineering Cost Estimate (on City form) with engineer's wet signature and stamp.
4.	☑ One (1) copy of project Conditions of Approval
5.	Two (2) sets of Potable and Recycled Water demand calculations (include water demand calculations showing low, average and peak water demand in GPM for the proposed development and proposed water meter size).
6.	☑ Three (3) sets of Public Street improvement plan with street cross-sections
7.	☐ Three (3) sets of Private Street improvement plan with street cross-sections
8.	☐ Four (4) sets of Public Water improvement plan (include water demand calculations showing low, average and peak water demand in GPM for the proposed development and proposed water meter size)
9.	Four (4) sets of Recycled Water improvement plan (include recycled water demand calculations showing low, average and peak water demand in GPM for the proposed development and proposed water meter size and an exhibit showing the limits of areas being irrigated by each recycled water meter)
10.	☑ Four (4) sets of Public Sewer improvement plan
11.	☐ Five (5) sets of Public Storm Drain improvement plan
12.	☑ Three (3) sets of Public Street Light improvement plan
13.	☑ Three (3) sets of Signing and Striping improvement plan
14.	☐ Three (3) sets of Traffic Signal improvement plan and One (1) copy of Traffic Signal Specifications with modified Special Provisions. Specifications available at http:// www.ci.ca.us/index.aspx?page=278 .
15.	
16.	□ One (1) copy of Hydrology/Drainage study
17.	□ One (1) copy of Soils/Geology report
18.	□ Payment for Final Map/Parcel Map processing fee
19.	☐ Three (3) copies of Final Map/Parcel Map
20.	□ One (1) copy of approved Tentative Map
21.	□ One (1) copy of Preliminary Title Report (current within 30 days)

Last Revised 5/5/2015 Page 11 of 12

22.

One (1) copy of Traverse Closure Calculations

Project File No.: PM 19737/PDEV16-01. MTT16-009/PHP16-008

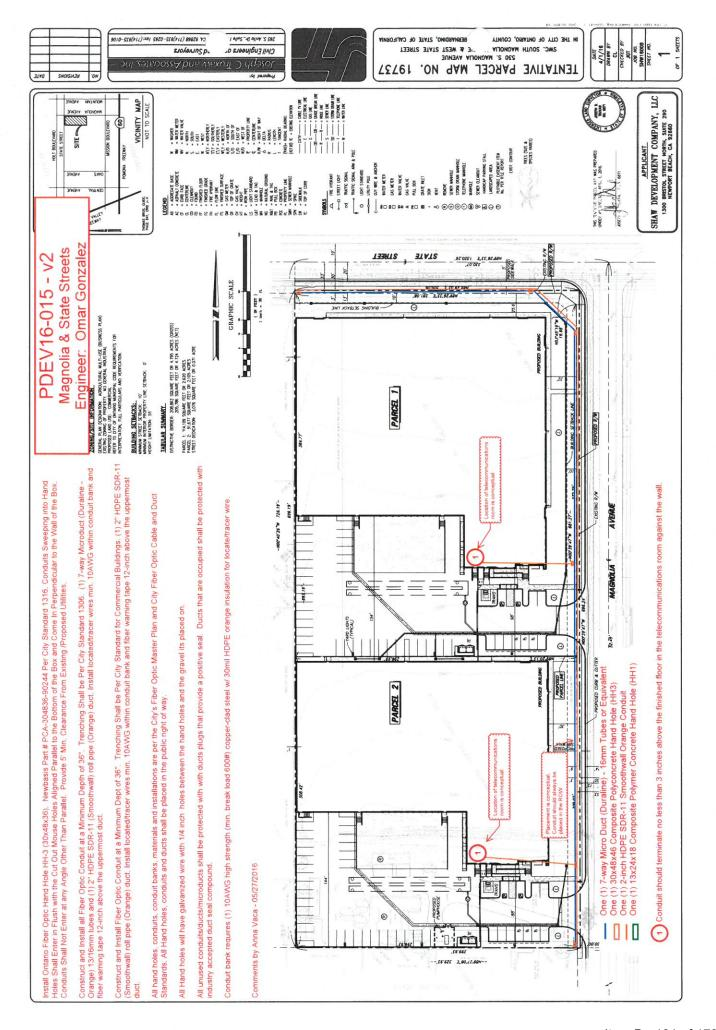
Project Engineer: Omar Gonzalez

Date: July 18, 2016



23. One (1) set of supporting documents and maps (legible copies): referenced improvement plans (full size), referenced record final maps/parcel maps (full size, 18"x26"), Assessor's Parcel map (full size, 11"x17"), recorded documents such as deeds, lot line adjustments, easements, etc.
24. Two (2) copies of Engineering Report and an electronic file (PDF format on a compact disc) for recycled water use
25. Three (3) copies of fiber optic plans.

Last Revised 5/5/2015 Page 12 of 12



CITY OF ONTARIO MEMORANDUM

FROM: BUILDING DEPARTMENT, Kevin Shear

DATE: April 21, 2016

SUBJECT: PDEV16-015

☐ The plan does adequately address the departmental concerns at this time.

☐ No comments
☐ Report below.

PLANNING DEPARTMENT, Lorena Mejia

Conditions of Approval

1. The site addresses will be:

TO:

a. Parcel 1: 510 S Magnolia Aveb. Parcel 2: 560 S Magnolia Ave

KS:Im



CITY OF ONTARIO MEMORANDUM

TO:	Lorena Mejia, Associate Planner Planning Department			
FROM:	Adam A. Panos, Fire Protection Analyst Fire Department			
DATE:	May 10, 2016			
SUBJECT:	PDEV16-015 / A Development Plan to construct 2 industrial buildings totaling 112,430 square feet, on approximately 4.7 acres of within the General Industrial (IG) zoning district, located at 530 South Magnolia Avenue (APNs: 1011-201- 10 & 11).			
	does adequately address Fire Department requirements at this time. No comments. Standard Conditions of Approval apply, as stated below.			
☐ The plan	does NOT adequately address Fire Department requirements.			
	The comments contained in the attached report must be met prior to scheduling for Development Advisory Board.			
SITE AND	BUILDING FEATURES:			
A. 20	013 CBC Type of Construction: Type IIIB, ordinary non rated			
В. Т	ype of Roof Materials: wood non rated			
C. G	Fround Floor Area(s): Building 1 - 60,150 Building 2 - 47,280			
D. N	Sumber of Stories: 1			
E. T	otal Square Footage: 112,430 sq. ft.			

F. 2013 CBC Occupancy Classification(s): B, S-1, F-1

CONDITIONS OF APPROVAL:

1.0 GENERAL

2.0 FIRE DEPARTMENT ACCESS

- ≥ 2.3 Fire Department access roadways that exceed one hundred and fifty feet (150') in length shall have an approved turn-around per Standard #B-002.
- 2.4 Access drive aisles which cross property lines shall be provided with CC&Rs, access easements, or reciprocating agreements, and shall be recorded on the titles of affected properties, and copies of same shall be provided at the time of building plan check.

3.0 WATER SUPPLY

⊠ 3.2	Off-site (public) fire hydrants are required to be installed on all frontage streets, at a minimum spacing of three hundred foot (300') apart, per Engineering Department specifications.
□ 3.3	Buildings that exceed 100,000 square feet in floor area shall provide an onsite looped fire protection water line around the building(s.) The loops shall be required to have two or more points of connection from a public circulating water main.
⊠ 3.4	The public water supply, including water mains and fire hydrants, shall be tested and approved by the Engineering Department and Fire Department prior to combustible construction to assure availability and reliability for firefighting purposes.
4.0	FIRE PROTECTION SYSTEMS
⊠ 4.1	On-site private fire hydrants are required per <u>Standard #D-005</u> , and identified in accordance with <u>Standard #D-002</u> . Installation and locations(s) are subject to the approval of the Fire Department. An application with detailed plans shall be submitted, and a construction permit shall be issued by the Fire Department, prior to any work being done.
⊠ 4.2	Underground fire mains which cross property lines shall be provided with CC & R, easements, or reciprocating agreements, and shall be recorded on the titles of affected properties, and copies of same shall be provided at the time of fire department plan check. The shared use of private fire mains or fire pumps is allowable only between immediately adjacent properties and shall not cross any public street.
☑ 4.3	An automatic fire sprinkler system is required. The system design shall be in accordance with National Fire Protection Association (NFPA) Standard 13. All new fire sprinkler systems, except those in single family dwellings, which contain twenty (20) sprinkler heads or more shall be monitored by an approved listed supervising station. An application along with detailed plans shall be submitted, and a construction permit shall be issued by the Fire Department, prior to any work being done.
⊠ 4.4	Fire Department Connections (FDC) shall be located on the address side of the building within one hundred fifty feet (150') of a public fire hydrant on the same side of the street. Provide identification for all fire sprinkler control valves and fire department connections per <u>Standard #D-007</u> . Raised curbs adjacent to Fire Department connection(s) shall be painted red, five feet either side, per City standards.
□ 4.5	A fire alarm system is required. The system design shall be in accordance with National Fire Protection Association (NFPA) Standard 72. An application along with detailed plans shall be submitted, and a construction permit shall be issued by the Fire Department, prior to any work being done.
⊠ 4.6	Portable fire extinguishers are required to be installed prior to occupancy per <u>Standard #C-001</u> . Please contact the Fire Prevention Bureau to determine the exact number, type and placement required.
□ 4.7	A fixed fire extinguishing system is required for the protection of hood, duct, plenum and cooking surfaces. This system must comply with National Fire Protection Association (NFPA)

	Standards 17A and 96. An application with detailed plans shall be submitted, and a construction permit shall be issued by the Fire Department, prior to any work being done.
□ 4.8	Hose valves with two and one half inch (2 ½") connections will be required on the roof, in locations acceptable to the Fire Department. These hose valves shall be take their water supply from the automatic fire sprinkler systems, and shall be included in the design submitted for these systems. Identification shall be provided for all hose valves per Standard #D-004.
□ 4.9	Due to inaccessible rail spur areas, two and one half inch 2-1/2" fire hose connections shall be provided in these areas. These hose valves shall be take their water supply from the automatic fire sprinkler systems, and shall be included in the design submitted for these systems. Identification shall be provided for all hose valves per <u>Standard #D-004</u> .
5.0	BUILDING CONSTRUCTION FEATURES
□ 5.1	The developer/general contractor is to be responsible for reasonable periodic cleanup of the development during construction to avoid hazardous accumulations of combustible trash and debris both on and off the site.
⊠ 5.2	Approved numbers or addresses shall be placed on all new and existing buildings in such a position as to be plainly visible and legible from the street or road fronting the property. Multitenant or building projects shall have addresses and/or suite numbers provided on the rear of the building. Address numbers shall contrast with their background. See Section 9-1.3280 of the Ontario Municipal Code and Standards #H-003 and #H-002.
□ 5.3	Single station smoke alarms and carbon monoxide alarms are required to be installed per the California Building Code and the California Fire Code.
□ 5.4	Multiple unit building complexes shall have building directories provided at the main entrances. The directories shall be designed to the requirements of the Fire Department, see Section 9-1.3280 of the Ontario Municipal Code and <u>Standard #H-003</u> .
□ 5.5	All residential chimneys shall be equipped with an approved spark arrester meeting the requirements of the California Building Code.
⊠ 5.6	Knox $\textcircled{8}$ brand key-box(es) shall be installed in location(s) acceptable to the Fire Department. All Knox boxes shall be monitored for tamper by the building fire alarm system. See <u>Standard #H-001</u> for specific requirements.
⊠ 5.7	Placards shall be installed in acceptable locations on buildings that store, use or handle hazardous materials in excess of the quantities specified in the CFC. Placards shall meet the requirements of National Fire Protection Association (NFPA) Standard 704.
□ 5.8	The building shall be provided with a Public Safety 800 MHZ radio amplification system per the Ontario Municipal Code Section 4-11.09 (n) and the CFC. The design and installation shall be approved by the Fire Department.

6.0 OTHER SPECIAL USES

- ☐ 6.3 Underground fuel tanks, their associated piping and dispensers shall be reviewed, approved, and permitted by Ontario Building Department, Ontario Fire Department, and San Bernardino County Fire Department Hazardous Materials Division. In fueling facilities, an exterior emergency pump shut-off switch shall be provided.

7.0 PROJECT SPECIFIC CONDITIONS

☐ 7.1 NONE

<END.>



CITY OF ONTARIO MEMORANDUM

TO: LORENA MEJIA, PLANNING DEPARTMENT

FROM: DOUGLAS SOREL, POLICE DEPARTMENT

DATE: MAY 5, 2016

SUBJECT: PDEV16-015 – A DEVELOPMENT PLAN TO CONSTRUCT AN

INDUSTRIAL BUILDING AT STATE AND MAGNOLIA

The "Standard Conditions of Approval" contained in Resolution No. 2010-021 apply. The applicant shall read and be thoroughly familiar with these conditions, including, but not limited to, the requirements below.

- Required lighting for walkways, driveways, doorways and other areas used by the public shall be provided and shall operate on photosensor. Photometrics shall be provided and include the types of fixtures proposed and demonstrate that such fixtures meet the vandalresistant requirement. Lighting shall not intrude on neighboring sites. Planned landscaping shall not obstruct lighting.
- Rooftop addresses shall be installed on the building as stated in the Standard Conditions. The numbers shall be at least 3 feet tall and 1 foot wide, in reflective white paint on a flat black background, and with the bottom of the numbers oriented to the addressed street.
- The Applicant shall comply with construction site security requirements as stated in the Standard Conditions.

The Applicant is invited to call Douglas Sorel at (909) 395-2873 regarding any questions or concerns.



CITY OF ONTARIO

MEMORANDUM

The plan does not adequately address the departmental concerns.

Development Advisory Board.

ro	Otto Kroutil, Development Director Scott Murphy, Planning Director (Copy of memo only) Cathy Wahlstrom, Principal Planner (Copy of memo only) Charity Hemandez, Economic Development Kevin Shear, Bulding Official Khoi Do, Assistant City Engineer Carolyn Bell, Landscape Planning Division Sheldon Yu, Municipal Utility Company Doug Sorel, Police Department Arl Andres, Deputy Fire Chel/Fire Marshal Tom Danna, T. E., Traffo/Transportation Manager Lorena Mejia, Associate Plannier, Airport Planning Steve Wilson, EngineeringNPDES Bob Gluck, Code Enforcement Director Jimmy Chang, IT Department David Simpson, DevelopmentT (Copy of memo only)				
ROM	Lorena Mejia,				
DATE	June 09, 2016				
SUBJECT	FILE #: PDEV	16-015	Finance Acct#:		
			view. Please send one (1) copy and email one (1) copy y Thursday, June 23, 2016.		
quare feet.	on approximately	4.7 acres of land, to	to construct 2 industrial buildings totaling 112,430 ocated at 530 South Magnoba Avenue, within the IG 01-10 & 1011-201-11).		
The pla	in does adequately	address the depart	tmental concerns at this time.		
	No comments				
	See previous rep	ort for Conditions			
K	Report attached (1 copy and email 1	1 сору)		
	Standard Condition	ons of Approval app	ply		

The conditions contained in the attached report must be met prior to scheduling for

Landscape Planning Court, Bell Sr Landscape Planne-

Item B - 139 of 179



CITY OF ONTARIO MEMORANDUM

TO	Otto Kroutil, Development Director Scott Murphy, Planning Director (Copy of memo only) Cathry Wahlstrom, Principal Planner (Copy of memo only) Charity Hermandez, Economic Development Kevin Shear, Building Official Khoi Do, Assistant City Engineer Carcity Rels, Landscape Planning Division Sheldon Yu, Municipal Utility Company Doug Soret, Police Department Art Andres, Deputy Fire Chriet/Fire Marshall Tom Danna, T. E., Traffic/Transportation Manager Lorena Mejia, Associate Planning, Argort Planning Stave Wilson, Engineering/NPDES Bob Gluck, Code Enforcement Director Jimmy Chang, IT Department David Simpson, DevelopmentITI (Copy of memo only)				
FROM	Lorena Mejia,				
DATE	E June 09, 2016				
SUBJECT	FILE #: PMTT16-009	Finance Acct#:			
PROJECT I land into 2 p	I report to the Planning Department b DESCRIPTION: A Tentative Parcel N	fap (PM 19737) to subdivide approximately 4.7 acres of is Avenue, within the IG (General Industrial) zoning			
-	in does adequately address the depa				
	No comments				
	See previous report for Conditions				
	Report attached (1 copy and email	1 copy)			
	Standard Conditions of Approval as	oply			
☐ The pla	in does not adequately address the d	epartmental concerns.			
		sched report must be met prior to scheduling for			

Landscape Planning Cauf Bell S, Landscape Planner
Department Significant South South Planner

Item B - 140 of 179

CITY OF ONTARIO LANDSCAPE PLANNING DIVISION

303 East "B" Street, Ontario, CA 91764

CONDITIONS OF APPROVAL				
Sign Off				
Carolyn Bell, Sr. Landscape Planner	6/23/16			
Carolyn Bell, Sr. Landscape Planner	Date			

Reviewer's Name:	Phone:			
Carolyn Bell, Sr. Landscape Planner	(909) 395-2237			
DAD ET N	0 8			
D.A.B. File No.:	Case Planner:			
PDEV16-015 Rev 1	Lorena Mejia			
Project Name and Location:				
Magnolia Ave Warehouses				
530 Magnolia Ave				
Applicant/Representative:				
Shawn Development Company, LLC.				
1300 Bristol Street North, Suite 290				
Newport Beach, CA 92660				
A Preliminary Landscape Plan (dated 6/7/16) meets the Standard Conditions for New Development and has been approved with the consideration that the following conditions below be met upon submittal of the landscape construction documents.				
A Preliminary Landscape Plan () has not been approved. Corrections noted below are required prior to Preliminary Landscape Plan approval.				
CORRECTIONS REQUIRED				

- 1. Move drain line out of south planters on Building 1, or reduce to 2 catch basins instead of 4.
- 2. Dimension backflow devices and det chk, min 5' from sidewalk for landscape screening.
- 3. Note on grading plans: for compaction to be no greater than 85% at landscape areas. All finished grades at 1 ½" below finished surfaces. Slopes to be maximum 3:1.
- 4. Show light standards, fire hydrants, water and sewer lines shall not conflict with required tree locations. Show utilities on landscape plans.
- 5. Dimension all planters to have a minimum 5' wide inside dimension with 6" curbs and 12" wide curbs where parking spaces are adjacent to planters.
- 6. Correct MAWA calculation on landscape plan; total SF not correct.
- 7. Show street trees spaced 30' oc.
- 8. Note for agronomical soil testing and include report on landscape plans.
- 9. Show concrete mowstrips at property lines to define maintenance area.
- 10. Show trees at 3/4 the mature size and adequately space. Platanus racemosa min. 30' wide.
- 11. Change Rhus for a more durable parking lot tree such as Pistacia, Tristania or Ulmus. Add shade tree to each parking row end instead of Cercis.
- 12. Show landscape and rrigation in the planters adjacent to the building ramps and bike racks.

AIRPORT LAND USE COMPATIBILITY PLANNING CONSISTENCY DETERMINATION REPORT



Project File No.:	PDEV16-015 &	Reviewed By:			
Address:	530 S Magnolia	a Avenue	Lorena Mejia		
APN:	1011-201-10 &	. 11		Contact Info:	
Existing Land Use:	Single Family I	Home and undeveloped land		909-395-2276	
	01.1.1.1.0.1			Project Planner:	
Proposed Land Use:	2 Industrial Bui	ildings totaling 112,430 SF		Lorena Mejia	
Site Acreage:	4.8	Proposed Structure Heig	ht: 40 FT	Date: 5/12/16	
ONT-IAC Projec	t Review:	n/a		CD No.: 2016-026	
Airport Influence	Area:	ONT		PALU No.: n/a	
TI	ne project	is impacted by the follow	ing ONT ALUCP Compa	tibility Zones:	
Safe	ty	Noise Impact	Airspace Protection	Overflight Notification	
Zone 1		75+ dB CNEL	High Terrain Zone	Avigation Easement	
Zone 1A		70 - 75 dB CNEL	FAA Notification Surfaces	Dedication Recorded Overflight	
Zone 2		65 - 70 dB CNEL	Airspace Obstruction	Notification	
Zone 3		✓ 60 - 65 dB CNEL	Surfaces	Real Estate Transaction Disclosure	
Zone 4		V 00 - 03 dB GNEE	Airspace Avigation Easement Area		
\sim			Allowable		
Zone 5			Height: 200 FT +		
	The proje	ect is impacted by the foll	owing Chino ALUCP Sa	fety Zones:	
Zone 1	\bigcirc z	Zone 2 Zone 3	Zone 4 Zone	Zone 6	
Allowable Heig	ght:				
		CONSISTENCY	DETERMINATION.		
		CONSISTENCY	DETERMINATION		
This proposed Project is: Exempt from the ALUCP • Consistent Consistent with Conditions Inconsistent					
The proposed project is located within the Airport Influence Area of Ontario International Airport (ONT) and was evaluated and found to be consistent with the policies and criteria of the Airport Land Use Compatibility Plan (ALUCP) for ONT.					
Airport Planner Signature:					

Page 1

TOP-Zoning Consistency Determination



File No.:	PDEV16-015 & PMTT16-009	Prepared By: Clarice Burden
Location:	530 South Magnolia Avenue	Date:
Project Description:		5/2/16
A Development Plan to construct 2 industrial buildings totaling 112,430 square feet, on approximately 4.7 acres in conjunction with a Parcel Map to subdivide the property into 2 parcels within the General Industrial (IG) zoning district, located at 530 South Magnolia Avenue (APNs: 1011-201- 10 & 11)		Signature:
		Claric Bud
This project	has been reviewed for consistency with The Ontario Plan Zoning Consistency project. The	e following was found:
	ne existing TOP land use designation of the property is: Industrial ne existing zoning of the property is: IG, General Industrial	
1 1	change to the TOP land use designation has been proposed which would change the operty to:	land use designation of the
Th	is proposed TOP land use change will:	
	Make the existing zoning of the property consistent with the proposed General Plan A	mendment;
	Make the proposed project consistent with The Ontario Plan.	
Zo	e zoning of the property will need to be changed in order to be consistent with The Ontario ning Consistency effort, the zoning of the property is proposed to be changed to: is proposed zone change will: Make the zoning of the property consistent with The Ontario Plan;	Plan. Through the TOP-
	Without the Zone Change described above, the proposed project is not consistent with finding of consistency with The Ontario Plan is required in order to approve this proje	
✓ Ad	Iditional Comments:	
	he existing TOP land use designation and the zoning of the property are core required prior to approval of the project.	onsistent. No changes

RESOLUTION NO.

A RESOLUTION OF THE PLANNING COMMISSION OF THE CITY OF ONTARIO, CALIFORNIA, APPROVING FILE NO. PMTT16-009 (PM19737), A TENTATIVE PARCEL MAP TO SUBDIVIDE 4.8 ACRES OF LAND INTO TWO PARCELS, LOCATED ON THE SOUTHWEST CORNER OF STATE STREET AND MAGNOLIA AVENUE, AT 530 SOUTH MAGNOLIA AVENUE, WITHIN THE IG (GENERAL INDUSTRIAL) ZONING DISTRICT, AND MAKING FINDINGS IN SUPPORT THEREOF—APN'S: 1011-201-10 AND 1011-201-11.

WHEREAS, Shaw Development Company, LLC ("Applicant") has filed an Application for the approval of a Tentative Parcel Map, File No. PMTT16-009, as described in the title of this Resolution (hereinafter referred to as "Application" or "Project"); and

WHEREAS, the Application applies to 4.8 acres of land generally located on the southwest corner of State Street and Magnolia Avenue, at 530 South Magnolia Avenue within the IG (General Industrial) zoning district, and is presently improved with a 1,300 square-foot single family home, garage, chicken coop and privy; and

WHEREAS, the property to the north of the Project site is within the RC (Rail Corridor) zoning district, and is developed with a Union Pacific Railroad. The property to the east is within the IL (Light Industrial) zoning district, and is developed with manufacturing and warehouse uses. The property to the south is within the IG (General Industrial) zoning district, and is developed with warehouse and manufacturing uses. The property to the west is within the IG (General Industrial) zoning district, and is developed with warehouse and wholesale uses; and

WHEREAS, the Applicant is requesting approval of a Tentative Parcel Map to subdivide 4.8 acres of land into two independent parcels, which are 2.6 acres (Parcel No. 1) and 2.1 acres (Parcel No. 2) in area; and

WHEREAS, the proposed lot sizes for Parcel 1 and 2 exceed the minimum 10,000 square foot (0.23 acre) lot area required by the IG (General Industrial) zoning district; and

WHEREAS, the Applicant is also requesting a Development Plan to construct 2 industrial buildings totaling 107,750 square feet (112,750 square feet with the mezzanines) and a Certificate of Appropriateness to facilitate the demolition of an existing Tier III historic eligible structure; and

WHEREAS, the project is consistent with the Housing Element of the Policy Plan (General Plan) component of The Ontario Plan, as the project site is not one of the

properties in the Available Land Inventory contained in Table A-3 (Available Land by Planning Area) of the Housing Element Technical Report Appendix.

WHEREAS, the proposed project is located within the Airport Influence Area of Ontario International Airport (ONT) and was evaluated and found to be consistent with the policies and criteria of the Airport Land Use Compatibility Plan (ALUCP) for ONT; and

WHEREAS, the Application is a project pursuant to the California Environmental Quality Act (Public Resources Code Section 21000 et seq.) ("CEQA") and an initial study has been prepared to determine possible environmental impacts; and

WHEREAS, on July 18, 2016, the Development Advisory Board of the City of Ontario conducted a hearing and issued Decision No. DAB16-026, recommending the Planning Commission approve the Application; and

WHEREAS, as the first action on the Project, on July 26, 2016, the Planning Commission approved a resolution adopting a Mitigated Negative Declaration ("MND") and Mitigation Monitoring and Reporting Program, prepared pursuant to CEQA, the State CEQA Guidelines and the City of Ontario Local CEQA Guidelines, which indicated that all potential environmental impacts from the Project were less than significant or could be mitigated to a level of significance; and

WHEREAS, on July 26, 2016, the Planning Commission of the City of Ontario conducted a hearing to consider the MND, the initial study, and the Project, and concluded said hearing on that date; and

WHEREAS, all legal prerequisites to the adoption of this Resolution have occurred.

NOW, THEREFORE, IT IS HEREBY FOUND, DETERMINED, AND RESOLVED by the Planning Commission of the City of Ontario, as follows:

SECTION 1. As the decision-making body for the Project, the Planning Commission has reviewed and considered the information contained in the MND, the initial study, and the administrative record for the Project, including all written and oral evidence provided during the comment period. Based upon the facts and information contained in the MND, the initial study, and the administrative record, including all written and oral evidence presented to the Planning Commission, the Planning Commission finds as follows:

a. The MND, initial study, and administrative record have been completed in compliance with CEQA, the State CEQA Guidelines and the City of Ontario Local CEQA Guidelines; and

- b. The MND and initial study contain a complete and accurate reporting of the environmental impacts associated with the Project and reflects the independent judgment of the Planning Commission; and
- c. There is no substantial evidence in the administrative record supporting a fair argument that the project may result in significant environmental impacts; and
- d. All environmental impacts of the Project are either insignificant or can be mitigated to a level of insignificance pursuant to the mitigation measures outlined in the MND, the Mitigation Monitoring and Reporting Program, and the initial study.
- SECTION 2. Based upon the substantial evidence presented to the Planning Commission during the above-referenced hearing and upon the specific findings set forth in Section 1 above, the Planning Commission hereby concludes as follows:
- a. The proposed map is consistent with the goals, policies, plans and exhibits of the Vision, Policy Plan (General Plan), and City Council Priorities components of The Ontario Plan, and applicable area and specific plans, and planned unit developments. The subdivision is consistent with The Ontario Plan Policy Plan (General Plan) in that the proposed parcel map meets the objectives of the Industrial land use designation.
- b. The design or improvement of the proposed subdivision is consistent with the goals, policies, plans and exhibits of the Vision, Policy Plan (General Plan), and City Council Priorities components of The Ontario Plan, and applicable specific plans and planned unit developments. The site is physically suitable for the type of development proposed. The design and improvement of the subdivision is consistent with the Industrial land use designation of The Ontario Plan Policy Plan (General Plan). The Tentative Parcel Map meets all minimum size requirements specified within the IG (General Industrial) zoning district.
- c. The site is physically suitable for the proposed development. The site meets minimum lot dimensions, provides adequate access, parking and on-site maneuverability for tractor-trailer activity associated with the intended proposed industrial warehouse use for each parcel.
- d. The design of the subdivision or the proposed improvements are not likely to cause substantial environmental damage or substantially and avoidably injure fish or wildlife or their habitat. An initial study was prepared for this project and found that there were no wildlife or habitat on-site.
- e. The design of the subdivision or type of improvements are not likely to cause serious public health problems. The design of the subdivision or the proposed

improvement are not likely to cause serious public health problems. The proposed rightof-way improvements that include curb, gutter, sidewalk, landscaping and lighting will contribute towards improving the overall safety conditions of the site.

f. The design of the subdivision or the type of improvements will not conflict with easements, acquired by the public at large, for access through or use of, property within the proposed subdivision. The design of the subdivision will not conflict with any easement acquired by the public at large, then of record, for access through or use of the property within the proposed subdivision.

SECTION 3. Based upon the findings and conclusions set forth in Sections 1 and 2 above, the Planning Commission hereby APPROVES the herein described Application, subject to each and every condition set forth in the Department reports, attached hereto and incorporated herein by this reference.

SECTION 4. The Applicant shall agree to defend, indemnify and hold harmless, the City of Ontario or its agents, officers, and employees from any claim, action or proceeding against the City of Ontario or its agents, officers or employees to attack, set aside, void or annul this approval. The City of Ontario shall promptly notify the applicant of any such claim, action or proceeding, and the City of Ontario shall cooperate fully in the defense.

SECTION 5. The documents and materials that constitute the record of proceedings on which these findings have been based are located at the City of Ontario City Hall, 303 East "B" Street, Ontario, California 91764. The custodian for these records is the City Clerk of the City of Ontario.

SECTION 6. The Secretary shall certify to the adoption of the Resolution.

_ _ _ _ _ _ _ _ _ _ _ _ _ _ _

The Secretary Pro Tempore for the Planning Commission of the City of Ontario shall certify as to the adoption of this Resolution.

I hereby certify that the foregoing Resolution was duly and regularly introduced, passed and adopted by the Planning Commission of the City of Ontario at a regular meeting thereof held on the 26th day of July 2016, and the foregoing is a full, true and correct copy of said Resolution, and has not been amended or repealed.

	Jim Willoughby Planning Commission Chairman
ATTEST:	
	Scott Murphy
	Planning Director/Secretary of Planning Commission

Planning Commission Resolution File No. PMTT16-009 July 26, 2016 Page 6	
STATE OF CALIFORNIA) COUNTY OF SAN BERNARDINO) CITY OF ONTARIO)	
I, Marci Callejo, Secretary Pro Tempore of the Plan Ontario, DO HEREBY CERTIFY that foregoing Respassed and adopted by the Planning Commission meeting held on July 26, 2016, by the following roll	solution No. PC16- <mark>[insert #]</mark> was duly of the City of Ontario at their regular
AYES:	
NOES:	
ABSENT:	
ABSTAIN:	
	rci Callejo cretary Pro Tempore



Planning Department; Land Development Section Conditions of Approval

Prepared: July 18, 2016

File No: PDEV16-015, PMTT16-009 & PHP16-008

Related Files: n/a

Project Description: A Tentative Parcel Map (**File No. PMTT16-009; PM19737**) to subdivide 4.8 acres of land into two parcels, in conjunction with a Development Plan (**File No. PDEV16-015**) to construct 2 industrial buildings totaling 107,750 square feet and a Certificate of Appropriateness (**File No. PHP16-008**) to facilitate the demolition of an existing Tier III historic eligible structure (a 1936 Mediterranean Revival Single-Family Residence) to accommodate the proposed industrial development, within the IG (General Industrial) zoning district, located at 530 South Magnolia Avenue. APNs: 1011-201-10 and 1011-201-11; **submitted by Shaw Development Company, LLC.**

Prepared By: Lorena Mejia

<u>Phone</u>: 909.395.2276 (direct) <u>Email</u>: Imejia@ontarioca.gov

The Planning Department, Land Development Section, conditions of approval applicable to the above-described Project, are listed below. The Project shall comply with each condition of approval listed below:

- **1.0 Standard Conditions of Approval.** The project shall comply with the *Standard Conditions for New Development*, adopted by City Council Resolution No. 2010-021 on March 16, 2010. A copy of the *Standard Conditions for New Development* may be obtained from the Planning Department or City Clerk/Records Management Department.
- **2.0 Special Conditions of Approval.** In addition to the *Standard Conditions for New Development* identified in condition no. 1.0, above, the project shall comply with the following special conditions of approval:

2.1 Time Limits.

- (a) Tentative Parcel/Tract Map approval shall become null and void 2 years following the effective date of application approval, unless the final parcel/tract map has been recorded, or a time extension has been approved by the Planning Commission pursuant to Development Code Section 2.02.025 (Time Limits and Extensions). This Permit does not supersede any individual time limits specified herein for performance of specific conditions or improvements.
- **(b)** Development Plan approval shall become null and void 2 years following the effective date of application approval, unless a building permit is issued and construction is commenced, and diligently pursued toward completion, or a time extension has been approved by the Planning Director. This condition does not supersede any individual time limits specified herein, or any other departmental conditions of approval applicable to the Project, for the performance of specific conditions or improvements.

2.2 Subdivision Map.

- (a) The Final Tract/Parcel Map shall be in conformance with the approved Tentative Tract/Parcel Map on file with the City. Variations rom the approved Tentative Tract/Parcel Map may be reviewed and approved by the Planning Department. A substantial variation from the approved Tentative Tract/Parcel Map may require review and approval by the Planning Commission, as determined by the Planning Director.
- **(b)** Tentative Tract/Parcel Map approval shall be subject to all conditions, requirements and recommendations from all other departments/agencies provided on the attached reports/memorandums.
- (c) Pursuant to California Government Section 66474.9, the subdivider agrees that it will defend, indemnify, and hold harmless the City of Ontario or its agents, officers and employees from any claim, action or proceeding against the City of Ontario or its agents, officers or employees to attack, set aside, void or annul any approval of the City of Ontario, whether by its City Council, Planning Commission or other authorized board or officer of this subdivision, which action is brought within the time period provided for in Government Code Section 66499.37. The City of Ontario shall promptly notify the subdivider of any such claim, action or proceeding and the City of Ontario shall cooperate fully in the defense.
 - **2.3** General Requirements. The Project shall comply with the following general requirements:
- (a) All construction documentation shall be coordinated for consistency, including, but not limited to, architectural, structural, mechanical, electrical, plumbing, landscape and irrigation, grading, utility and street improvement plans. All such plans shall be consistent with the approved entitlement plans on file with the Planning Department.
- **(b)** The project site shall be developed in conformance with the approved plans on file with the City. Any variation from the approved plans must be reviewed and approved by the Planning Department prior to building permit issuance.
- **(c)** The herein-listed conditions of approval from all Coty departments shall be included in the construction plan set for project, which shall be maintained on site during project construction.

2.4 Landscaping.

- (a) The Project shall provide and continuously maintain landscaping and irrigation systems in compliance with the provisions of Ontario Development Code Division 6.05 (Landscaping).
- **(b)** Comply with the conditions of approval of the Planning Department; Landscape Planning Section.
- **(c)** Landscaping shall not be installed until the Landscape and Irrigation Construction Documentation Plans required by Ontario Development Code Division 6.05 (Landscaping) have been approved by the Landscape Planning Section.
- **(d)** Changes to approved Landscape and Irrigation Construction Documentation Plans, which affect the character or quantity of the plant material or irrigation system design, shall be resubmitted for approval of the revision by the Landscape Planning Section, prior to the commencement of the changes.
- **2.5** <u>Walls and Fences</u>. All Project walls and fences shall comply with the requirements of Ontario Development Code Division 6.02 (Walls, Fences and Obstructions).
 - 2.6 Parking, Circulation and Access.

- (a) The Project shall comply with the applicable off-street parking, loading and lighting requirements of City of Ontario Development Code Division 6.03 (Off-Street Parking and Loading).
- **(b)** All drive approaches shall be provided with an enhanced pavement treatment. The enhanced paving shall extend from the back of the approach apron, into the site, to the first intersecting drive aisle or parking space.
- **(c)** Areas provided to meet the City's parking requirements, including off-street parking and loading spaces, access drives, and maneuvering areas, shall not be used for the outdoor storage of materials and equipment, nor shall it be used for any other purpose than parking.
- **(d)** The required number of off-street parking spaces and/or loading spaces shall be provided at the time of site and/or building occupancy. All parking and loading spaces shall be maintained in good condition for the duration of the building or use.
- **(e)** Parking spaces specifically designated and conveniently located for use by the physically disabled shall be provided pursuant to current accessibility regulations contained in State law (CCR Title 24, Part 2, Chapters 2B71, and CVC Section 22507.8).
- **(f)** Bicycle parking facilities, including bicycle racks, lockers, and other secure facilities, shall be provided in conjunction with development projects pursuant to current regulations contained in CALGreen (CAC Title 24, Part 11).

2.7 Outdoor Loading and Storage Areas.

- (a) Loading facilities shall be designed and constructed pursuant to Development Code Division 6.03 (Off-Street Parking and Loading).
- **(b)** Areas designated for off-street parking, loading, and vehicular circulation and maneuvering, shall not be used for the outdoor storage of materials or equipment.
- **(c)** Outdoor loading and storage areas, and loading doors, shall be screened from public view pursuant to the requirements of Development Code Paragraph 6.02.025.A.2 (Screening of Outdoor Loading and Storage Areas, and Loading Doors) Et Seg.
- **(d)** Outdoor loading and storage areas shall be provided with gates that are view-obstructing by one of the following methods:
- (i) Construct gates with a perforated metal sheet affixed to the inside of the gate surface (50 percent screen); or
- (ii) Construct gates with minimum one-inch square tube steel pickets spaced at maximum 2-inches apart.
- **(e)** The minimum gate height for screen wall openings shall be established based upon the corresponding wall height, as follows:

Screen Wall Height	Minimum Gate Height
14 feet:	10 feet
12 feet:	9 feet
10 feet:	8 feet

Planning Department; Land Development Section: Conditions of Approval

File No.: PDEV16-015, PMTT16-009 & PHP16-008

Page 4 of 5

8 feet:	8 feet
6 feet:	6 feet

2.8 Site Lighting.

- (a) All off-street parking facilities shall be provided with nighttime security lighting pursuant to Ontario Municipal Code Section 4-11.08 (Special Residential Building Provisions) and Section 4-11.09 (Special Commercial/Industrial Building Provisions), designed to confine emitted light to the parking areas. Parking facilities shall be lighted from sunset until sunrise, daily, and shall be operated by a photocell switch.
- **(b)** Unless intended as part of a master lighting program, no operation, activity, or lighting fixture shall create illumination on any adjacent property.

2.9 Mechanical and Rooftop Equipment.

- (a) All exterior roof-mounted mechanical, heating and air conditioning equipment, and all appurtenances thereto, shall be completely screened from public view by parapet walls or roof screens that are architecturally treated so as to be consistent with the building architecture.
- **(b)** All ground-mounted utility equipment and structures, such as tanks, transformers, HVAC equipment, and backflow prevention devices, shall be located out of view from a public street, or adequately screened through the use of landscaping and/or decorative low garden walls.
- **2.10** <u>Security Standards</u>. The Project shall comply with all applicable requirements of Ontario Municipal Code Title 4 (Public Safety), Chapter 11 (Security Standards for Buildings).
- **2.11** Signs. All Project signage shall comply with the requirements of Ontario Development Code Division 8.1 (Sign Regulations).
- **2.12** <u>Sound Attenuation</u>. The Project shall be constructed and operated in a manner so as not to exceed the maximum interior and exterior noised levels set forth in Ontario Municipal Code Title 5 (Public Welfare, Morals, and Conduct), Chapter 29 (Noise).

2.13 <u>Environmental Review</u>.

- (a) The Application is a project pursuant to the California Environmental Quality Act (Public Resources Code Section 21000 Et Seq.) ("CEQA") and an initial study has been prepared to determine possible environmental impacts. On the basis of the initial study, which indicated that all potential environmental impacts from the Project were less than significant or could be mitigated to a level of insignificance, a **Mitigated Negative Declaration** was prepared pursuant to CEQA, the State CEQA Guidelines and the City of Ontario Local CEQA Guidelines. Furthermore, to ensure that the mitigation measures are implemented, a **Mitigation Monitoring and Reporting Program** has been prepared for the Project pursuant to CEQA Guidelines Section 15097, which specifies responsible agencies/departments, monitoring frequency, timing and method of verification and possible sanctions for non-compliance with mitigation measures. All mitigation measures listed in the **Mitigation Monitoring and Reporting Program** shall be a condition of project approval, and are incorporated herein by this reference.
- **(b)** If human remains are found during project grading/excavation/construction activities, the area shall not be disturbed until any required investigation is completed by the County Coroner and Native American consultation has been completed (if deemed applicable).

Planning Department; Land Development Section: Conditions of Approval

File No.: PDEV16-015, PMTT16-009 & PHP16-008

Page 5 of 5

- **(c)** If any archeological or paleontological resources are found during project grading/excavation/construction, the area shall not be disturbed until the significance of the resource is determined. If determined to be significant, the resource shall be recovered by a qualified archeologist or paleontologist consistent with current standards and guidelines, or other appropriate measures implemented.
- **2.14** Indemnification. The applicant shall agree to defend, indemnify and hold harmless, the City of Ontario or its agents, officers, and employees from any claim, action or proceeding against the City of Ontario or its agents, officers or employees to attack, set aside, void or annul any approval of the City of Ontario, whether by its City Council, Planning Commission or other authorized board or officer. The City of Ontario shall promptly notify the applicant of any such claim, action or proceeding, and the City of Ontario shall cooperate fully in the defense.

2.15 Additional Fees.

- (NOD) filing fee shall be provided to the Planning Department. The fee shall be paid by check, made payable to the "Clerk of the Board of Supervisors", which shall be forwarded to the San Bernardino County Clerk of the Board of Supervisors, along with all applicable environmental forms/notices, pursuant to the requirements of the California Environmental Quality Act (CEQA). Failure to provide said fee within the time specified may result in a 180-day extension to the statute of limitations for the filing of a CEQA lawsuit.
- **(b)** After the Project's entitlement approval, and prior to issuance of final building permits, the Planning Department's <u>Plan Check</u> and <u>Inspection</u> fees shall be paid at the rate established by resolution of the City Council.

2.16 Additional Requirements.

(a) Prior to the issuance of a grading permit, the project applicant shall contact the Gabrieleno Band of Mission Indians-Kizh Nation and provide the tribe with written notification of the project's ground disturbing activities and provide the tribe an opportunity to have a tribal monitor on-site during these activities. A copy of the written notification shall be provided to the Planning Department prior to the issuance of the first grading permit.



ENGINEERING DEPARTMENT CONDITIONS OF APPROVAL

(Engineering Services Division [Land Development and Environmental], Traffic/Transportation Division, Ontario Municipal Utilities Company, IT, and Management Services Department conditions incorporated herein)

DEVELOPMENT PLAN OTHER	⊠ PARCE	L MAP TRACT MAP ONDOMINIUM PURPOSES		
PROJECT FILE NO. PM 19737 RELATED FILE NO(S). PDEV16-015/PMTT16-009/PHP16-008				
⊠ OR	RIGINAL F	REVISED:/_/_		
CITY PROJECT ENGINEER CITY PROJECT PLANNER &		Omar Gonzalez, PE (909)395-2147 Lorena Mejia (909)395-2276 July 18, 2016		
PROJECT NAME / DESCRIPTION: LOCATION:		Subdivision of two parcels on 4.7 acres of land for the construction of 2 industrial buildings within the IG (General Industrial) zoning district. 530 South Magnolia Avenue		
APPLICANT: REVIEWED BY: APPROVED BY:		Shaw Development Company G/24/16 Bryan Lirley, P.E. Date Date		
		Senior Associate Civil Engineer Khoi Do, P.E. Assistant City Engineer		

Last Revised: 6/22/2016

Project File No.: PM 19737/PDEV16-015... ATT16-009/PHP16-008

Project Engineer: Omar Gonzalez

Date: July 18, 2016



THIS PROJECT SHALL COMPLY WITH THE REQUIREMENTS SET FORTH IN THE GENERAL STANDARD CONDITIONS OF APPROVAL ADOPTED BY THE CITY COUNCIL (RESOLUTION NO. 2010-021) AND THE PROJECT SPECIFIC CONDITIONS OF APPROVAL SPECIFIED IN HEREIN. ONLY APPLICABLE CONDITIONS OF APPROVAL ARE CHECKED. THE APPLICANT SHALL BE RESPONSIBLE FOR THE COMPLETION OF ALL APPLICABLE CONDITIONS OF APPROVAL PRIOR TO FINAL MAP OR PARCEL MAP APPROVAL, ISSUANCE OF PERMITS AND/OR OCCUPANCY CLEARANCE, AS SPECIFIED IN THIS REPORT.

1.	PRIOF	TO FINAL MAP OR PARCEL MAP APPROVAL, APPLICANT SHALL: Check Whe	
\boxtimes	1.01	Dedicate to the City of Ontario, the right-of-way, described below: 1. Three feet along Magnolia Avenue frontage (Ultimate half width right of way of 33 feet) 2. Three feet along State Street frontage (Ultimate half width right of way of 33 feet) 3. Property line corner 'cut-back' at the southwest curb return of the intersection of State Street and Magnolia Avenue in accordance to City of Ontario Standard Drawing No. 1301.	
	1.02	Dedicate to the City of Ontario, the following easement(s):	
	1.03	Restrict vehicular access to the site as follows:	
	1.04	Vacate the following street(s) and/or easement(s):	
	1.05	Submit a copy of a recorded private reciprocal use agreement or easement. The agreement or easement shall ensure, at a minimum, common ingress and egress and joint maintenance of all common access areas and drive aisles.	
	1.06	Provide (original document) Covenants, Conditions and Restrictions (CC&Rs) as applicable to the project and as approved by the City Attorney and the Engineering and Planning Departments, ready for recordation with the County of San Bernardino. The CC&Rs shall provide for, but not be limited to, common ingress and egress, joint maintenance responsibility for all common access improvements, common facilities, parking areas, utilities, median and landscaping improvements and drive approaches, in addition to maintenance requirements established in the Water Quality Management Plan (WQMP), as applicable to the project. The CC&Rs shall also address the maintenance and repair responsibility for public improvements/utilities (sewer, water, storm drain, recycled water, etc.) located within open space/easements. In the event of any maintenance or repair of these facilities, the City shall only restore disturbed areas to current City Standards.	
	1.07	File an application for Reapportionment of Assessment, together with payment of a reapportionment processing fee, for each existing assessment district listed below. Contact the Management Services Department at (909) 395-2124 regarding this requirement.	
		(1)	
		(2)	
	1.08	File a Consent and Waiver to Annexation agreement, together with an annexation processing fee, to annex the subject property to a Street Lighting Maintenance Assessment District (SLMD). The agreement and fee shall be submitted a minimum of three (3) months prior to, and the annexation shall be completed, prior to final subdivision map approval or issuance of building permits, whichever occurs first. An annual special assessment shall be levied in the SLMD and will be collected along with annual property taxes. The special assessment will provide funding for costs associated with the annual operation and maintenance of the street lighting facilities and appurtenances that serve the property. Contact Management Services at (909) 395-2124 regarding this requirement.	
	1.09	File an application, together with an initial deposit (if required), to establish a Community Facilities District (CFD) pursuant to the Mello-Roos Community Facilities District Act of 1982. The application and fee shall be submitted a minimum of three (3) months prior to final subdivision map approval, and the CFD shall be established prior to final subdivision map approval or issuance of building permits,	

Last Revised 5/5/2015 Page 2 of 12

Project File No.: PM 19737/PDEV16-015....\(ATT16-009/PHP16-008\)
Project Engineer: Omar Gonzalez
Date: July 18, 2016



		whichever occurs first. The CFD shall be established upon the subject property to provide funding for various City services. An annual special tax shall be levied upon each parcel or lot in an amount to be determined. The special tax will be collected along with annual property taxes. The City shall be the sole lead agency in the formation of any CFD. Contact Management Services at (909) 395-2353 to initiate the CFD application process.	
	1.10	New Model Colony (NMC) Developments:	
		☐ 1) Provide evidence of final cancellation of Williamson Act contracts associated with this tract, prior to approval of any final subdivision map. Cancellation of contracts shall have been approved by the City Council.	
		 2) Provide evidence of sufficient storm water capacity availability equivalents (Certificate of Storm Water Treatment Equivalents). 	
		☐ 3) Provide evidence of sufficient water availability equivalents (Certificate of Net MDD Availability).	
	1.11	Other conditions: 1. Provide private cross lot drainage easement between both proposed parcels. 2. Prior to submittal of final map review, provide updated title report and subdivision guarantee.	
2.	PRIOF	TO ISSUANCE OF ANY PERMITS, APPLICANT SHALL:	
			SERVICE
	A. GEN (Permi	s includes Grading, Building, Demolition and Encroachment)	
\boxtimes	2.01	Record Parcel Map No. 19737 pursuant to the Subdivision Map Act and in accordance with the City of Ontario Municipal Code.	
\boxtimes	2.02	Submit a duplicate photo mylar of the recorded map to the City Engineer's office.	
	2.03	Note that the subject parcel is a recognized parcel in the City of Ontario per	
	2.04	Note that the subject parcel is an 'unrecognized' parcel in the City of Ontario and shall require a Certificate of Compliance to be processed unless a deed is provided confirming the existence of the parcel prior to the date of	
	2.05	Apply for a: ☐ Certificate of Compliance with a Record of Survey; ☐ Lot Line Adjustment	
		☐ Make a Dedication of Easement.	
	2.06	Provide (original document) Covenants, Conditions and Restrictions (CC&R's), as applicable to the project, and as approved by the City Attorney and the Engineering and Planning Departments, ready for recordation with the County of San Bernardino. The CC&R's shall provide for, but not be limited to, common ingress and egress, joint maintenance of all common access improvements, common facilities, parking areas, utilities and drive approaches in addition to maintenance requirements established in the Water Quality Management Plan (WQMP), as applicable to the project.	
\boxtimes	2.07	Submit a soils/geology report.	
\boxtimes	2.08	Other Agency Permit/Approval: Submit a copy of the approved permit and/or other form of approval of the project from the following agency or agencies:	
		State of California Department of Transportation (Caltrans)	
		San Bernardino County Road Department (SBCRD)	
		San Bernardino County Flood Control District (SBCFCD)	

Page 3 of 12

Project File No.: PM 19737/PDEV16-010...MTT16-009/PHP16-008 Project Engineer: Omar Gonzalez Date: July 18, 2016



		Federal Emergency Management Agency (FEMA) Cucamonga Valley Water District (CVWD) for sewer/water service United States Army Corps of Engineers (USACE) California Department of Fish & Game Inland Empire Utilities Agency (IEUA) Other: County of San Bernardino (well abandonment permit)	
	2.09	Dedicate to the City of Ontario the right-of-way described below:	
		feet on	
		Property line corner 'cut-back' required at the intersection ofand	
	2.10	Dedicate to the City of Ontario the following easement(s):	
	2.11	New Model Colony (NMC) Developments:	
		☐ 1) Submit a copy of the permit from the San Bernardino County Health Department to the Engineering Department and the Ontario Municipal Utilities Company (OMUC) for the destruction/abandonment of the on-site water well. The well shall be destroyed/abandoned in accordance with the San Bernardino County Health Department guidelines.	
		☐ 2) Make a formal request to the City of Ontario Engineering Department for the proposed temporary use of an existing agricultural water well for purposes other than agriculture, such as grading, dust control, etc. Upon approval, the Applicant shall enter into an agreement with the City of Ontario and pay any applicable fees as set forth by said agreement.	
		☐ 3) Design proposed retaining walls to retain up to a maximum of three (3) feet of earth. In no case shall a wall exceed an overall height of nine (9) feet (i.e. maximum 6-foot high wall on top of a maximum 3-foot high retaining wall.	
	2.12	Submit a security deposit to the Engineering Department to guarantee construction of the public improvements required herein. Security deposit shall be in accordance with the City of Ontario Municipal Code. Security deposit will be eligible for release, in accordance with City procedure, upon completion and acceptance of said public improvements.	
	2.13	Other conditions:	
		BLIC IMPROVEMENTS tached Exhibit 'A' for plan check submittal requirements.)	
\boxtimes	2.14	Design and construct full public improvements in accordance with the City of Ontario Municipal Code, current City standards and specifications, master plans and the adopted specific plan for the area, if any. These public improvements shall include, but not be limited to, the following (checked boxes):	

Page 4 of 12 Last Revised 5/5/2015



Improvement	Magnolia Avenue	State Street		
Curb and Gutter	New; 24 ft. from C/L Replace damaged Remove and replace	New; 20 ft. from C/L Replace damaged Remove and replace	New; ft. from C/L Replace damaged Remove and replace	New; ft. from C/L Replace damaged Remove and replace
AC Pavement	Replacement Widen 10 additional feet along frontage, including pavm't transitions	Replacement Widen 10 additional feet along frontage, including pavm't transitions	Replacement Widen additional feet along frontage, including pavm't transitions	Replacement Widen additional feet along frontage, including pavm't transitions
PCC Pavement (Truck Route Only)	New Modify existing	New Modify existing	New Modify existing	New Modify existing
Drive Approach	New Remove and replace replace	New Remove and replace replace	New Remove and replace replace	New Remove and replace replace
Sidewalk	New Remove and replace	New Remove and replace	New Remove and replace	New Remove and replace
ADA Access Ramp	New Remove and replace	New Remove and replace	New Remove and replace	New Remove and replace
Parkway	Trees Landscaping (w/irrigation)	Trees Landscaping (w/irrigation)	Trees Landscaping (w/irrigation)	Trees Landscaping (w/irrigation)
Raised Landscaped Median	New Remove and replace	New Remove and replace	New Remove and replace	New Remove and replace
Fire Hydrant	New Relocation	New Relocation	New Relocation	New Relocation
Sewer (see Sec. 2.C)	Main Lateral	Main Lateral	Main Lateral	Main Lateral
Water (see Sec. 2.D)	Main Service	Main Service	Main Service	Main Service



		T		
Recycled Water	Main Service	Main Service	Main Service	Main Service
(see Sec. 2.E)	Service	Service	Service	☐ Service
T (5 0)	New	New	New	New
Traffic Signal System	Modify	Modify	Modify	Modify
(see Sec. 2.F)	existing	existing	existing	existing
	New	New	New	New
Traffic Signing	Modify	Modify	Modify	Modify
and Striping	existing	existing	existing	existing
(see Sec. 2.F)	existing	existing	existing	existing
Ctor at I labt	New	New	New	New
Street Light (see Sec. 2.F)	Relocation	Relocation	Relocation	Relocation
(566 566. 2.1)				
D 01 D 1	New	New	New	New
Bus Stop Pad or Turn-out	Modify	Modify	Modify	Modify
(see Sec. 2.F)	existing	existing	existing	existing
,				
Storm Drain	Main Main	Main Main	Main Main	Main Main
(see Sec. 2G)	Lateral	Lateral	Lateral	Lateral
	 		I landa nama wa d	T Hadaman d
Overhead	Underground	Underground	Underground	Underground
Utilities	Relocate	Relocate	Relocate	Relocate
Removal of				·
Improvements				
	New	New		
Fiber Optic				
Conduits (see Sec. 2.18)				
(665 6661 2116)				
posific notes for i	mprovements listed	in item no 2.15 abo	we:	
1. Construction	on of improvements	may require the rele	ocation of utility pole	es. Ultimate
location of	f power poles shall l	be in accordance wit	th City Standards 12	16 and 1217.
construct a 0.15' asi	phalt concrete (AC) gr	rind and overlay on th	e following street(s):	
	shall control (7 to) g.			
aconstruct the ful	I pavement structur	al section based on	existing pavement o	ondition and
pproved street se	ction design, and in	accordance to City	of Ontario Standard	Drawing No. 1011.
linimum limits of r	reconstruction shall	be along property fr	ontage, from street	centerline to
	le' verification of exi al of street improve		tion required prior to)
		973	(O) (A) (D) 4	
lake arrangements	with the Cucamonga e site. This property	valley Water District	(CVVVD) to provide	Water service
rovide documentati	on to the City verifying	g that all required CV	WD fees have been b	aid.
	, , , , , , , , , , , , , , , , , , ,	9		
ther conditions:				L. IPH A
 Design and 	d install fiber optic c	onduits along proje	ct frontages per atta	cned Fiber Optic

Page 6 of 12

2.15

2.17

2.18

2.16

Project File No.: PM 19737/PDEV16-01...../ATT16-009/PHP16-008

Project Engineer: Omar Gonzalez

C. SEWER

Date: July 18, 2016



exhibit.

2. Solid Waste bin enclosures shall be designed and constructed in accordance to the City's "Solid Waste Department Refuse and Recycling Planning Manual"

\boxtimes	2.19	An 8 inch sewer main is available for connection by this project in Magnolia Avenue (Ref: Sewer plan bar code: S13382)	
	2.20	Design and construct a sewer main extension. A sewer main is not available for direct connection. The closest main is approximately feet away.	
	2.21	Submit documentation that shows expected peak loading values for modeling the impact of the subject project to the existing sewer system. The project site is within a deficient public sewer system area. Applicant shall be responsible for all costs associated with the preparation of the model. Based on the results of the analysis, Applicant may be required to mitigate the project impact to the deficient public sewer system, including, but not limited to, upgrading of existing sewer main(s), construction of new sewer main(s) or diversion of sewer discharge to another sewer.	
	2.22	Other conditions: 1. Design and construct a sewer extension in Magnolia Avenue northerly, from the project's southerly property line to a point where the northerly parcel will be able to connect to the sewer extension via a standard City sewer lateral 2. A monitoring manhole will be required for each building.	
	D. WA	TER	
\boxtimes	2.23	An 8 inch water main is available for connection by this project in Magnolia Avenue (Ref: Water plan bar code: W11555)	
	2.24	Design and construct a water main extension. A water main is not available for direct connection. The closest main is approximately feet away.	
	2.25	Submit documentation that shows expected peak demand water flows for modeling the impact of the subject project to the existing water system. The project site is within a deficient public water system area. Applicant shall be responsible for all costs associated with the preparation of the model. Based on the results of the analysis, Applicant may be required to mitigate the project impacts to the deficient public water system, including, but not limited to upgrading of the existing water main(s) and/or construction of a new main(s).	
	2.26	Design and construct appropriate cross-connection protection for new potable water and fire service connections. Appropriate protection shall be based upon the degree of hazard per Title 17 of the California Code of Regulations. The minimum requirement is the installation of a backflow prevention device per current City standards. All existing potable water and fire services that do not meet the current minimum level of protection shall be upgraded (retrofitted) with the appropriate backflow protection assembly per current City standards.	
	2.27	Request a water flow test to be conducted, to determine if a water main upgrade is necessary to achieve required fire flow for the project. The application is available on the City website (www.ci.ontario.ca.us) or Applicant can contact the City of Ontario Fire Department at (909) 395-2029 to coordinate scheduling of this test. Applicant shall design and construct a water main upgrade if the water flow test concludes that an upgrade is warranted.	
	2.28	Other conditions: 1. Existing agricultural well shall be abandoned/destroyed per County of San Bernardino Permit requirements. Provide City with a copy of said permit prior to construction. 2. Each parcel shall have its own domestic, fire, and irrigation meter/connection.	

Project File No.: PM 19737/PDEV16-01..../ATT16-009/PHP16-008 Project Engineer: Omar Gonzalez Date: July 18, 2016



	E. REC	CYCLED WATER	
	2.29	Ainch recycled water main is available for connection by this project in (Ref: Recycled Water plan bar code:)	
	2.30	Design and construct an on-site recycled water system for this project. A recycled water main does exist in the vicinity of this project.	
	2.31	Design and construct an on-site recycled water ready system for this project. A recycled water main does not currently exist in the vicinity of this project, but is planned for the near future. Applicant shall be responsible for construction of a connection to the recycled water main for approved uses, when the main becomes available. The cost for connection to the main shall be borne solely by Applicant.	
	2.32	Submit two (2) hard copies and one (1) electronic copy, in PDF format, of the Engineering Report (ER), for the use of recycled water, to the OMUC for review and subsequent submittal to the California Department of Public Health (CDPH) for final approval.	
		Note: The OMUC and the CDPH review and approval process will be approximately three (3) months. Contact the Ontario Municipal Utilities Company at (909) 395-2647 regarding this requirement.	
	2.33	Other conditions:	
	F. TRA	AFFIC / TRANSPORTATION	
	2.34	Submit a focused traffic impact study, prepared and signed by a Traffic/Civil Engineer registered in the State of California. The study shall address, but not be limited to, the following issues as required by the City Engineer: 1. On-site and off-site circulation 2. Traffic level of service (LOS) at 'build-out' and future years 3. Impact at specific intersections as selected by the City Engineer	
	2.35	 The Applicant/Developer shall be responsible to design and construct improvements along State Street and Magnolia Avenue as necessary, including, but not limited to, drainage, curb and gutter, sidewalk, and landscaping improvements. Improvements may require the relocation of utility poles along the project frontages. The Applicant/Developer shall be responsible to design and construct an in-fill public street light along the property frontages of State Street and Magnolia Avenue in accordance with the Traffic and Transportation Design Guidelines Section 1.4 Street Light Plans, City of Ontario Standard Drawing No. 5101, and to the satisfaction of the City Engineer. The project frontages of State Street and Magnolia Avenue shall be signed "No Parking Anytime." The applicant/Developer is required to design and construct the project driveways in accordance with the City of Ontario Standard Drawing No. 1204. Radius of southwest curb return shall be 40 feet in accordance with City of Ontario Standard Drawing No. 1106 	
	G. DR.	AINAGE / HYDROLOGY	
	2.36	Submit a hydrology study and drainage analysis, prepared and signed by a Civil Engineer registered in the State of California. The study shall be prepared in accordance with the San Bernardino County Hydrology Manual and City of Ontario standards and guidelines. Additional drainage facilities, including, but not limited to, improvements beyond the project frontage, may be required to be designed and constructed, by Applicant, as a result of the findings of this study.	
\boxtimes	2.37	Design and construct a storm water detention facility on the project site. An adequate drainage facility to accept additional runoff from the site does not currently exist downstream of the	

Project File No.: PM 19737/PDEV16-01...MTT16-009/PHP16-008 Project Engineer: Omar Gonzalez Date: July 18, 2016



		development flows, in accordance with the approved hydrology study and improvement plans.	•
	2.38	Submit a copy of a recorded private drainage easement or drainage acceptance agreement to the Engineering Department for the acceptance of any increase to volume and/or concentration of historical drainage flows onto adjacent property, prior to approval of the grading plan for the project.	
	2.39	Comply with the City of Ontario Flood Damage Prevention Ordinance (Ordinance No. 2409). The project site or a portion of the project site is within the Special Flood Hazard Area (SFHA) as indicated on the Flood Insurance Rate Map (FIRM) and is subject to flooding during a 100 year frequency storm. The site plan shall be subject to the provisions of the National Flood Insurance Program.	_
	2.40	Not used.	
	2.41	Other conditions:	
	H. ST (NPDE	ORM WATER QUALITY / NATIONAL POLLUTANT DISCHARGE AND ELIMINATION SYSTEM (S)	
	2.42	401 Water Quality Certification/404 Permit – Submit a copy of any applicable 401 Certification or 404 Permit for the subject project to the City project engineer. Development that will affect any body of surface water (i.e. lake, creek, open drainage channel, etc.) may require a 401 Water Quality Certification from the California Regional Water Quality Control Board, Santa Ana Region (RWQCB) and a 404 Permit from the United States Army Corps of Engineers (USACE). The groups of water bodies classified in these requirements are perennial (flow year round) and ephemeral (flow during rain conditions, only) and include, but are not limited to, direct connections into San Bernardino County Flood Control District (SBCFCD) channels. If a 401 Certification and/or a 404 Permit are not required, a letter confirming this from Applicant's engineer shall be submitted. Contact information: USACE (Los Angeles District) (213) 452-3414; RWQCB (951) 782-4130.	
	2.43	Submit a Water Quality Management Plan (WQMP). This plan shall be approved by the Engineering Department prior to approval of any grading plan. The WQMP shall be submitted, utilizing the current San Bernardino County Stormwater Program template, available at: http://www.sbcounty.gov/dpw/land/npdes.asp .	
\boxtimes	2.44	Other conditions:	
		 If 100% of on-site stormwater runoff is directed into the chamber systems, without a high- flow diversion system, the proposed gravity separators must be sized to prevent re- suspension of retained solids, during large storm events and emergency overflows must be installed to prevent surcharge of floating debris out of the gravity separator units, to the street. This problem needs to be addressed in your overflow drainage design. 	
		 Following Site Plan approval, Construction/Grading Plans for this project shall include access manholes installed for inspection/cleaning/maintenance of each underground system and inspect-ion ports for determining proper drawdown, within 48 hours of rain events. 	

J. SPECIAL DISTRICTS

Last Revised 5/5/2015 Page 9 of 12 Project File No.: PM 19737/PDEV16-01 MTT16-009/PHP16-008 Project Engineer: Omar Gonzalez Date: July 18, 2016



	2.45	File an application, together with an initial payment deposit (if required), to establish a Community Facilities District (CFD) pursuant to the Mello-Roos Community facilities District Act of 1982. The application and fee shall be submitted a minimum three (3) months prior to final subdivision map approval, and the CFD shall be established prior to final subdivision map approval or issuance of building permits, whichever occurs first. The CFD shall be established upon the subject property to provide funding for various City services. An annual special tax shall be levied upon each parcel or lot in an amount to be determined. The special tax will be collected along with annual property taxes. The City shall be the sole lead agency in the formation of any CFD. Contact the Management Services Department at (909) 395-2353 to initiate the CFD application process.	
	2.46	File a Consent and Waiver to Annexation agreement, together with an annexation processing fee, to annex the subject property to a Street Lighting Maintenance Assessment District (SLMD). The agreement and fee shall be submitted three (3) months prior to, and the annexation shall be completed prior to, final subdivision map approval or issuance of building permits, whichever occurs first. An annual special assessment shall be levied in the SLMD and will be collected along with annual property taxes. The special assessment will provide funding for costs associated with the annual operation and maintenance of the street lighting facilities and appurtenances that serve the property. Contact the Management Services Department at (909) 395-2124, regarding this requirement.	
	2.47	Other conditions:	
3.	PRIOR	R TO ISSUANCE OF A CERTIFICATE OF OCCUPANCY, APPLICANT SHALL:	
	3.01	Set new monuments in place of any monuments that have been damaged or destroyed as a result of construction of the subject project. Monuments shall be set in accordance with City of Ontario standards and to the satisfaction of the City Engineer.	
	3.01 3.02	result of construction of the subject project. Monuments shall be set in accordance with City of	
		result of construction of the subject project. Monuments shall be set in accordance with City of Ontario standards and to the satisfaction of the City Engineer.	
		result of construction of the subject project. Monuments shall be set in accordance with City of Ontario standards and to the satisfaction of the City Engineer. Complete all requirements for recycled water usage. 1) Procure from the OMUC a copy of the letter of confirmation from the California Department of Public Health (CDPH) that the Engineering Report (ER) has been reviewed and the subject site is	
		result of construction of the subject project. Monuments shall be set in accordance with City of Ontario standards and to the satisfaction of the City Engineer. Complete all requirements for recycled water usage. 1) Procure from the OMUC a copy of the letter of confirmation from the California Department of Public Health (CDPH) that the Engineering Report (ER) has been reviewed and the subject site is approved for the use of recycled water. 2) Obtain clearance from the OMUC confirming completion of recycled water improvements and	
		result of construction of the subject project. Monuments shall be set in accordance with City of Ontario standards and to the satisfaction of the City Engineer. Complete all requirements for recycled water usage. 1) Procure from the OMUC a copy of the letter of confirmation from the California Department of Public Health (CDPH) that the Engineering Report (ER) has been reviewed and the subject site is approved for the use of recycled water. 2) Obtain clearance from the OMUC confirming completion of recycled water improvements and passing of shutdown tests and cross connection inspection, upon availability/usage of recycled water. 3) Complete education training of on-site personnel in the use of recycled water, in accordance	
	3.02	result of construction of the subject project. Monuments shall be set in accordance with City of Ontario standards and to the satisfaction of the City Engineer. Complete all requirements for recycled water usage. 1) Procure from the OMUC a copy of the letter of confirmation from the California Department of Public Health (CDPH) that the Engineering Report (ER) has been reviewed and the subject site is approved for the use of recycled water. 2) Obtain clearance from the OMUC confirming completion of recycled water improvements and passing of shutdown tests and cross connection inspection, upon availability/usage of recycled water. 3) Complete education training of on-site personnel in the use of recycled water, in accordance with the ER, upon availability/usage of recycled water.	

Last Revised 5/5/2015 Page 10 of 12 Project File No.: PM 19737/PDEV16-01. MTT16-009/PHP16-008

Project Engineer: Omar Gonzalez

Date: July 18, 2016



EXHIBIT 'A'

ENGINEERING DEPARTMENT First Plan Check Submittal Checklist

Project Number: PDEV16-015 and Parcel Map No. 19737

The following	items are	required to	be included	l with the firs	t plan chec	k submittal:

1.	\boxtimes	A copy of this check list
2.	\boxtimes	Payment of fee for Plan Checking
3.	\boxtimes	One (1) copy of Engineering Cost Estimate (on City form) with engineer's wet signature and stamp.
4.	\boxtimes	One (1) copy of project Conditions of Approval
5.		Two (2) sets of Potable and Recycled Water demand calculations (include water demand calculations showing v, average and peak water demand in GPM for the proposed development and proposed water meter size).
6.	\boxtimes	Three (3) sets of Public Street improvement plan with street cross-sections
7.		Three (3) sets of Private Street improvement plan with street cross-sections
8.		Four (4) sets of Public Water improvement plan (include water demand calculations showing low, average and ak water demand in GPM for the proposed development and proposed water meter size)
9.	ave	Four (4) sets of Recycled Water improvement plan (include recycled water demand calculations showing low, erage and peak water demand in GPM for the proposed development and proposed water meter size and an nibit showing the limits of areas being irrigated by each recycled water meter)
10.	\boxtimes	Four (4) sets of Public Sewer improvement plan
11.		Five (5) sets of Public Storm Drain improvement plan
12.	\boxtimes	Three (3) sets of Public Street Light improvement plan
13.	\boxtimes	Three (3) sets of Signing and Striping improvement plan
14.		Three (3) sets of Traffic Signal improvement plan and One (1) copy of Traffic Signal Specifications with modified ecial Provisions. Specifications available at http://www.ci.ca.us/index.aspx?page=278.
15.	\boxtimes	Two (2) copies of Water Quality Management Plan (WQMP)
16.	\boxtimes	One (1) copy of Hydrology/Drainage study
17.	\boxtimes	One (1) copy of Soils/Geology report
18.	\boxtimes	Payment for Final Map/Parcel Map processing fee
19.	\boxtimes	Three (3) copies of Final Map/Parcel Map
20.	\boxtimes	One (1) copy of approved Tentative Map
21.	\boxtimes	One (1) copy of Preliminary Title Report (current within 30 days)

Last Revised 5/5/2015 Page 11 of 12

22.

One (1) copy of Traverse Closure Calculations

Project File No.: PM 19737/PDEV16-01. MTT16-009/PHP16-008

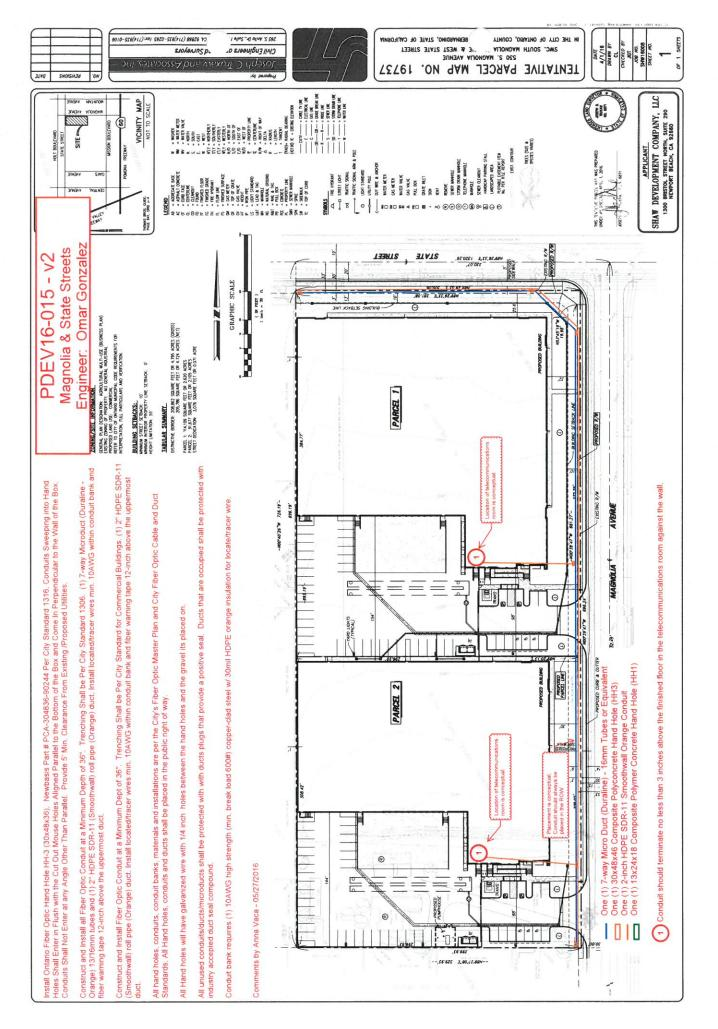
Project Engineer: Omar Gonzalez

Date: July 18, 2016



23. One (1) set of supporting documents and maps (legible copies): referenced improvement plans (full size), referenced record final maps/parcel maps (full size, 18"x26"), Assessor's Parcel map (full size, 11"x17"), recorded documents such as deeds, lot line adjustments, easements, etc.
24. Two (2) copies of Engineering Report and an electronic file (PDF format on a compact disc) for recycled water use
25. Three (3) copies of fiber optic plans.

Last Revised 5/5/2015 Page 12 of 12



CITY OF ONTARIO MEMORANDUM

FROM: BUILDING DEPARTMENT, Kevin Shear

DATE: April 21, 2016

SUBJECT: PDEV16-015

☐ The plan does adequately address the departmental concerns at this time.

☐ No comments

PLANNING DEPARTMENT, Lorena Mejia

Conditions of Approval

1. The site addresses will be:

Report below.

TO:

 \boxtimes

a. Parcel 1: 510 S Magnolia Aveb. Parcel 2: 560 S Magnolia Ave

KS:lm



CITY OF ONTARIO MEMORANDUM

TO:	Lorena Mejia, Associate Planner Planning Department					
FROM:	Adam A. Panos, Fire Protection Analyst Fire Department					
DATE:	May 10, 2016					
SUBJECT:	PDEV16-015 / A Development Plan to construct 2 industrial buildings totaling 112,430 square feet, on approximately 4.7 acres of within the General Industrial (IG) zoning district, located at 530 South Magnolia Avenue (APNs: 1011-201- 10 & 11).					
	does adequately address Fire Department requirements at this time. No comments. Standard Conditions of Approval apply, as stated below.					
☐ The plan	does NOT adequately address Fire Department requirements.					
	The comments contained in the attached report must be met prior to scheduling for Development Advisory Board.					
SITE AND	BUILDING FEATURES:					
A. 20	013 CBC Type of Construction: Type IIIB, ordinary non rated					
В. Т	ype of Roof Materials: wood non rated					
C. G	Fround Floor Area(s): Building 1 - 60,150 Building 2 - 47,280					
D. N	Sumber of Stories: 1					
E. T	otal Square Footage: 112,430 sq. ft.					

F. 2013 CBC Occupancy Classification(s): B, S-1, F-1

CONDITIONS OF APPROVAL:

1.0 GENERAL

2.0 FIRE DEPARTMENT ACCESS

- 2.4 Access drive aisles which cross property lines shall be provided with CC&Rs, access easements, or reciprocating agreements, and shall be recorded on the titles of affected properties, and copies of same shall be provided at the time of building plan check.
- ∑ 2.6 Security gates or other barriers on fire access roadways shall be provided with a Knox brand key switch or padlock to allow Fire Department access. See <u>Standards #B-003</u>, <u>B-004</u> and <u>H-001</u>.

3.0 WATER SUPPLY

⊠ 3.2	Off-site (public) fire hydrants are required to be installed on all frontage streets, at a minimum spacing of three hundred foot (300') apart, per Engineering Department specifications.
□ 3.3	Buildings that exceed 100,000 square feet in floor area shall provide an onsite looped fire protection water line around the building(s.) The loops shall be required to have two or more points of connection from a public circulating water main.
⊠ 3.4	The public water supply, including water mains and fire hydrants, shall be tested and approved by the Engineering Department and Fire Department prior to combustible construction to assure availability and reliability for firefighting purposes.
4.0	FIRE PROTECTION SYSTEMS
⊠ 4.1	On-site private fire hydrants are required per <u>Standard #D-005</u> , and identified in accordance with <u>Standard #D-002</u> . Installation and locations(s) are subject to the approval of the Fire Department. An application with detailed plans shall be submitted, and a construction permit shall be issued by the Fire Department, prior to any work being done.
⊠ 4.2	Underground fire mains which cross property lines shall be provided with CC & R, easements, or reciprocating agreements, and shall be recorded on the titles of affected properties, and copies of same shall be provided at the time of fire department plan check. The shared use of private fire mains or fire pumps is allowable only between immediately adjacent properties and shall not cross any public street.
☑ 4.3	An automatic fire sprinkler system is required. The system design shall be in accordance with National Fire Protection Association (NFPA) Standard 13. All new fire sprinkler systems, except those in single family dwellings, which contain twenty (20) sprinkler heads or more shall be monitored by an approved listed supervising station. An application along with detailed plans shall be submitted, and a construction permit shall be issued by the Fire Department, prior to any work being done.
⊠ 4.4	Fire Department Connections (FDC) shall be located on the address side of the building within one hundred fifty feet (150') of a public fire hydrant on the same side of the street. Provide identification for all fire sprinkler control valves and fire department connections per <u>Standard #D-007</u> . Raised curbs adjacent to Fire Department connection(s) shall be painted red, five feet either side, per City standards.
□ 4.5	A fire alarm system is required. The system design shall be in accordance with National Fire Protection Association (NFPA) Standard 72. An application along with detailed plans shall be submitted, and a construction permit shall be issued by the Fire Department, prior to any work being done.
⊠ 4.6	Portable fire extinguishers are required to be installed prior to occupancy per <u>Standard #C-001</u> . Please contact the Fire Prevention Bureau to determine the exact number, type and placement required.
□ 4.7	A fixed fire extinguishing system is required for the protection of hood, duct, plenum and cooking surfaces. This system must comply with National Fire Protection Association (NFPA)

	Standards 17A and 96. An application with detailed plans shall be submitted, and a construction permit shall be issued by the Fire Department, prior to any work being done.
□ 4.8	Hose valves with two and one half inch (2 ½") connections will be required on the roof, in locations acceptable to the Fire Department. These hose valves shall be take their water supply from the automatic fire sprinkler systems, and shall be included in the design submitted for these systems. Identification shall be provided for all hose valves per Standard #D-004.
□ 4.9	Due to inaccessible rail spur areas, two and one half inch 2-1/2" fire hose connections shall be provided in these areas. These hose valves shall be take their water supply from the automatic fire sprinkler systems, and shall be included in the design submitted for these systems. Identification shall be provided for all hose valves per <u>Standard #D-004</u> .
5.0	BUILDING CONSTRUCTION FEATURES
□ 5.1	The developer/general contractor is to be responsible for reasonable periodic cleanup of the development during construction to avoid hazardous accumulations of combustible trash and debris both on and off the site.
⊠ 5.2	Approved numbers or addresses shall be placed on all new and existing buildings in such a position as to be plainly visible and legible from the street or road fronting the property. Multitenant or building projects shall have addresses and/or suite numbers provided on the rear of the building. Address numbers shall contrast with their background. See Section 9-1.3280 of the Ontario Municipal Code and Standards #H-003 and #H-002.
□ 5.3	Single station smoke alarms and carbon monoxide alarms are required to be installed per the California Building Code and the California Fire Code.
□ 5.4	Multiple unit building complexes shall have building directories provided at the main entrances. The directories shall be designed to the requirements of the Fire Department, see Section 9-1.3280 of the Ontario Municipal Code and <u>Standard #H-003</u> .
□ 5.5	All residential chimneys shall be equipped with an approved spark arrester meeting the requirements of the California Building Code.
⊠ 5.6	Knox $\textcircled{8}$ brand key-box(es) shall be installed in location(s) acceptable to the Fire Department. All Knox boxes shall be monitored for tamper by the building fire alarm system. See <u>Standard #H-001</u> for specific requirements.
⊠ 5.7	Placards shall be installed in acceptable locations on buildings that store, use or handle hazardous materials in excess of the quantities specified in the CFC. Placards shall meet the requirements of National Fire Protection Association (NFPA) Standard 704.
□ 5.8	The building shall be provided with a Public Safety 800 MHZ radio amplification system per the Ontario Municipal Code Section 4-11.09 (n) and the CFC. The design and installation shall be approved by the Fire Department.

6.0 OTHER SPECIAL USES

- ☐ 6.3 Underground fuel tanks, their associated piping and dispensers shall be reviewed, approved, and permitted by Ontario Building Department, Ontario Fire Department, and San Bernardino County Fire Department Hazardous Materials Division. In fueling facilities, an exterior emergency pump shut-off switch shall be provided.

7.0 PROJECT SPECIFIC CONDITIONS

☐ 7.1 NONE

<END.>



CITY OF ONTARIO MEMORANDUM

TO: LORENA MEJIA, PLANNING DEPARTMENT

FROM: DOUGLAS SOREL, POLICE DEPARTMENT

DATE: MAY 5, 2016

SUBJECT: PDEV16-015 – A DEVELOPMENT PLAN TO CONSTRUCT AN

INDUSTRIAL BUILDING AT STATE AND MAGNOLIA

The "Standard Conditions of Approval" contained in Resolution No. 2010-021 apply. The applicant shall read and be thoroughly familiar with these conditions, including, but not limited to, the requirements below.

- Required lighting for walkways, driveways, doorways and other areas used by the public shall be provided and shall operate on photosensor. Photometrics shall be provided and include the types of fixtures proposed and demonstrate that such fixtures meet the vandalresistant requirement. Lighting shall not intrude on neighboring sites. Planned landscaping shall not obstruct lighting.
- Rooftop addresses shall be installed on the building as stated in the Standard Conditions. The numbers shall be at least 3 feet tall and 1 foot wide, in reflective white paint on a flat black background, and with the bottom of the numbers oriented to the addressed street.
- The Applicant shall comply with construction site security requirements as stated in the Standard Conditions.

The Applicant is invited to call Douglas Sorel at (909) 395-2873 regarding any questions or concerns.



CITY OF ONTARIO

TO Otto Kroutil, Development Director

Scott Murphy, Planning Director (Copy of memo only) Cathy Wahlstrom, Principal Planner (Copy of memo only)

Chanty Hernandez, Economic Development

Kevin Shear, Building Official Khoi Do. Assistant City Engineer

Carolyn Bell, Landscape Planning Division Sheldon Yu, Municipal Utility Company

Doug Sorel, Police Department

Art Andres, Deputy Fire Chief/Fire Marshall

Tom Danna, T. E., Traffic/Transportation Manager Lorena Meija, Associate Planner, Airport Planning

Steve Wilson, Engineering/NPDES

Bob Gluck, Code Enforcement Director

Jimmy Chang , IT Department David Simpson , Development/IT (Copy of memo only)

FROM: Lorena Meiia.

DATE

June 09, 2016

SUBJECT FILE #

FILE #: PDEV16-015

Finance Acct#:

The following project has been resubmitted for review. Please send one (1) copy and email one (1) copy of your DAB report to the Planning Department by Thursday, June 23, 2016.

PROJECT DESCRIPTION: A Development Plan to construct 2 industrial buildings totaling 112,430 square Reft, on approximately 4.7 acres of land, located at 530 South Magnetia Avenue, within the IG (General Industrial) zoning district (APIA: 1011-201-10, 8 1011-201-10, 8 1011-201-10).

3	The plan	does adequately address the departmental concerns at this time.
		No comments
		See previous report for Conditions
	M	Report attached (1 copy and email 1 copy)
		Standard Conditions of Approval apply
0	The plan	does not adequately address the departmental concerns.
		The conditions contained in the attached report must be met prior to scheduling for Development Advisory Board.

Landscape Planning Caux Bell S. Landscape Planne-

Item B - 175 of 179



CITY OF ONTARIO MEMORANDUM

TO	Otto Kroutil, Development Director Scott Murphy, Planning Director (Copy of memo only) Cathy Whistrom, Principal Planner (Copy of memo only) Charity Hiernandez, Economic Development Kevin Shear, Bulding Official Khoi Do, Assistant City Engineer Carolyn Bell, Landscape Planning Division Sheldon Yu, Municipal Utility Company Doug Sorel, Police Department Art Andres, Deputy Fire Chief/Fire Marshal Tom Danna, T. E., Traffic/Transportation Manager Lorens Megis, Associate Planner, Airport Planning Steve Wilson, Engineering/NPDES						
	Rob Gluck, Code Enforcement Director Jimmy Chang, IT Department David Simpson, Development(IT (Copy of memo only)						
FROM	Lorena Mejia,						
DATE	DATE June 09, 2016						
SUBJECT	FILE #: PMTT16-009	Finance Acct#:					
of your DAE	B report to the Planning Department I	eview. Please send one (1) copy and email one (1) copy by Thursday, June 23, 2016. Map (PM 19737) to subdivide approximately 4.7 acres of					
land into 2 p	parcels, located at 530 South Magno Ns: 1011-201-10 & 1011-201-11), Re	lia Avenue, within the IG (General Industrial) zoning					
The pla	on does adequately address the depo	urtmental concerns at this time.					
K	No comments						
	See previous report for Conditions						
	Report attached (1 copy and email	1 copy)					
	Standard Conditions of Approval a	pply					
☐ The pla	in does not adequately address the o	lepartmental concerns.					
	The conditions contained in the att. Development Advisory Board.	ached report must be met prior to scheduling for					

Landscape Planning auf Bell S. Landscape Planner
Department Symphure Strike Item B - 176 of 179

CITY OF ONTARIO LANDSCAPE PLANNING DIVISION

303 East "B" Street, Ontario, CA 91764

CONDITIONS OF APPROVAL					
Sign Off					
Carolyn Bell, SY. Landscape Planner	6/23/16				
Carolyn Bell, Sr. Landscape Planner	Date				

Revie	wer's Name:	Phone:					
Card	olyn Bell, Sr. Landscape Planner	(909) 395-2237					
DAR	File No.:	Case Planner:					
	V16-015 Rev 1						
		Lorena Mejia					
	et Name and Location:						
Magı	nolia Ave Warehouses						
530 l	Magnolia Ave						
Applic	ant/Representative:						
Shav	vn Development Company, LLC.						
1300	Bristol Street North, Suite 290						
	port Beach, CA 92660						
	A Preliminary Landscape Plan (dated 6/7/16) meets the Standard (Development and has been approved with the consideration that below be met upon submittal of the landscape construction docu	the following conditions					
	A Preliminary Landscape Plan () has not been approved. Corrections noted below are required prior to Preliminary Landscape Plan approval.						
COF	CORRECTIONS REQUIRED						

- 1. Move drain line out of south planters on Building 1, or reduce to 2 catch basins instead of 4.
- 2. Dimension backflow devices and det chk, min 5' from sidewalk for landscape screening.
- 3. Note on grading plans: for compaction to be no greater than 85% at landscape areas. All finished grades at 1 ½" below finished surfaces. Slopes to be maximum 3:1.
- 4. Show light standards, fire hydrants, water and sewer lines shall not conflict with required tree locations. Show utilities on landscape plans.
- 5. Dimension all planters to have a minimum 5' wide inside dimension with 6" curbs and 12" wide curbs where parking spaces are adjacent to planters.
- 6. Correct MAWA calculation on landscape plan; total SF not correct.
- 7. Show street trees spaced 30' oc.
- 8. Note for agronomical soil testing and include report on landscape plans.
- 9. Show concrete mowstrips at property lines to define maintenance area.
- 10. Show trees at 3/4 the mature size and adequately space. Platanus racemosa min. 30' wide.
- 11. Change Rhus for a more durable parking lot tree such as Pistacia, Tristania or Ulmus. Add shade tree to each parking row end instead of Cercis.
- 12. Show landscape and rrigation in the planters adjacent to the building ramps and bike racks.

AIRPORT LAND USE COMPATIBILITY PLANNING CONSISTENCY DETERMINATION REPORT



Project File No.: PDEV16-015 & PMTT16-009							viewed By:	
Address:	·						orena Mejia	
APN:	1011-201-10	<u>* 11</u>				Col	ntnot Info:	
Existing Land Use:	Single Family	Home and	undeveloped land			Contact Info: 909-395-2276		
						Pro	ject Planner:	
Proposed Land Use:	2 Industrial B	uildings tota	lling 112,430 SF			Lo	orena Mejia	
Site Acreage:	4.8		Proposed Structure He	eight:	40 FT	Dat	re: <u>5/12/16</u>	
ONT-IAC Projec	t Review:	n/a				CD	No.: <u>2016-026</u>	
Airport Influence		ONT				PAI	_U No.: n/a	
Ti	ne project	is impa	cted by the follo	win	g ONT ALUCP Compa	ıtib	ility Zones:	
Safe	ty		Noise Impact		Airspace Protection		Overflight Notification	
Zone 1		75	5+ dB CNEL	(High Terrain Zone	1	Avigation Easement Dedication	
Zone 1A		70 - 75 dB CNEL		Ţ	FAA Notification Surfaces		Recorded Overflight	
Zone 2		6	5 - 70 dB CNEL	_ [•	Airspace Obstruction	l	Notification	
Zone 3		1 6	60 - 65 dB CNEL	Ľ	Surfaces	(Real Estate Transaction Disclosure	
Zone 4	Airspace Avigation Easement Area							
Zone 5					llowable 200 FT +	i		
	The proj	ject is ir	npacted by the fo	ollov	wing Chino ALUCP Sa	fety	/ Zones:	
Zone 1		Zone 2	Zone 3		Zone 4 Zone	e 5	Zone 6	
Allowable Heig	ght:							
			CONSISTENC	Y D	ETERMINATION			
This proposed Pr	oject is:	exempt fror	m the ALUCP ● C	onsist	tent Consistent with Cor	nditio	ons Inconsistent	
	The proposed project is located within the Airport Influence Area of Ontario International Airport (ONT) and was evaluated and found to be consistent with the policies and criteria of the Airport Land Use Compatibility Plan (ALUCP) for ONT.							
			L	. 1	1.			

Airport Planner Signature:

TOP-Zoning Consistency Determination



File N	o.: PDEV16-015 & PMTT16-009	Prepared By: Clarice Burden
Locati	on: 530 South Magnolia Avenue	Date:
Project Description:		5/2/16
A Defect	Signature:	
the property into 2 parcels within the General Industrial (IG) zoning district, located at 530 South Magnolia Avenue (APNs: 1011-201- 10 & 11)		Claric Bud
This proje	ect has been reviewed for consistency with The Ontario Plan Zoning Consistency project. The	e following was found:
V	The existing TOP land use designation of the property is: Industrial The existing zoning of the property is: IG, General Industrial	
	A change to the TOP land use designation has been proposed which would change the property to:	land use designation of the
	This proposed TOP land use change will:	
	Make the existing zoning of the property consistent with the proposed General Plan A	mendment;
	Make the proposed project consistent with The Ontario Plan.	
	The zoning of the property will need to be changed in order to be consistent with The Ontario Plan. Through the Zoning Consistency effort, the zoning of the property is proposed to be changed to: This proposed zone change will:	
	Make the zoning of the property consistent with The Ontario Plan;	
	Without the Zone Change described above, the proposed project is not consistent with finding of consistency with The Ontario Plan is required in order to approve this project.	
V	Additional Comments:	
	The existing TOP land use designation and the zoning of the property are coare required prior to approval of the project.	nsistent. No changes



CITY OF ONTARIO MEMORANDUM

TO:

Chairman and Members of the Planning Commission

FROM:

Scott Murphy, Planning Director

DATE:

July 26, 2016

SUBJECT:

MONTHLY PLANNING DEPARTMENT ACTIVITY REPORT; MONTH

OF JUNE 2016

Attached, you will find the Planning Department Monthly Activity Report for the month of June 2016. The report describes all new applications received by the Planning Department and actions taken on applications during the month. Please contact me if you have any questions regarding this information.

The attached reports, along with reports from past months, may also be viewed on the City's web site at www.ci.ontario.ca.us/index.cfm/22418.

PDA-16-002: Submitted by CVRC Ontario Investments LLC

A Development Agreement by and between CVRC Ontario Investments, LLC, and the City of Ontario, for the development of up to 480 single-family residential numbered lots and 91 lettered (common) lots on 124.08 acres of land, within Planning Areas 2, 3, 4, and 5 of the Armstrong Ranch Specific Plan, located at the northeast corner of Vineyard and Chino Avenues (APN Nos.: 0218-101-01, 0218-101-02, 0218-101-07, 0218-101-08, 0218-102-10, and 0218-102-11).

PDA-16-003: Submitted by GDIC-RCCD2, LP

A Development Agreement by and between GDIC-RCCD2, LP, and the City of Ontario, for TT 19741 and TT 19725, which subdivides approximately 60 acres of land into 8 parcels for mixed-use purposes, within PA 8A of the Rich-Haven Specific Plan, generally located east of Mill Creek Avenue, south of Ontario Ranch Road and west of Milliken Avenue.

PDET16-002: Submitted by Sean Jones

A Determination of Use Request to establish whether "banquet facilities" is similar to other land uses allowed in the same specific plan land use district (Urban Commercial land use district of the Ontario Center Specific Plan), at 3660 East Porsche Way.

PDEV16-029: Submitted by VSL Engineering

A Development Plan to construct 226 single-family homes on approximately 50 acres of vacant land, within neighborhoods 1 and 3 of the Countryside Specific Plan, generally located south of Riverside Drive and East of Cucamonga Creek (APNs: 0218-111-52 and 0218-111-57). Related Files: Tract Maps Nos. 16045 and 18855.

PDEV16-030: Submitted by Chris Voss

A Development Plan to modify an existing AT&T wireless telecommunications antenna, as follows: [1] swap out three existing duplexes with three triplexes; [2] swap out three existing TMAs with three new TMAs, and replace interior equipment inside lease area; and [3] install three new RRU-12 mounted on new pipe mount inside the shelter, located at 1053 West Holt Boulevard. Related File: B201600861.

PGPA16-004: Submitted by City of Ontario

A General Plan Amendment to add a bike route parallel to Holt Boulevard, on Stoneridge Court, Vesta Street, B Street, Nocta Street, D Street, Convention Center Way and Guasti Drive, to create a route from Benson to Haven Avenues, extend and modify the San Antonio Avenue bike route, from the southern to the northern city limits, modify planned facilities in Ontario Ranch to be consistent with Streetscape Master Plan, and modify various existing planned facility classifications on Figure M-3 (Multipurpose Trails and Bikeway Corridor Plan) of The Ontario Plan.

7/15/2016 Page 1 of 4

City of Ontario Planning Department

Monthly Activity Report—New Applications

Month of June 2016

PHP-16-012: Submitted by Steven D Romero

A Mills Act Contract for a single-family residence within the Euclid Avenue Historic District, located at 1458 North Euclid Avenue (APN: 1047-352-14).

PSGN16-070: Submitted by Trulite Signs, Inc.

A Sign Plan for the installation of a tenant identification wall sign (31 sf) for PAPA JOHN'S PIZZA, located at 420 North Euclid Avenue.

PSGN16-071: Submitted by Success Sign Group

A Sign Plan for the installation of two tenant identification wall signs for TREADLINE TIRE, located at 305 North Sequoia Avenue.

PSGN16-072: Submitted by AKC Services, Inc.

A Sign Plan for the installation of a temporary banner sign for PROLOGISTIX, located at 845 South Milliken Avenue, Suite B.

PSGN16-073: Submitted by Porada for Council

A Sign Plan for the installation of a temporary banner sign, located at 311 North Euclid Avenue.

PSGN16-074: Submitted by Jimmy Johns

A Sign Plan for the installation of two tenant identification wall signs for JIMMY JOHN'S (with logo), located at 2550 South Vineyard Avenue.

PSGN16-075: Submitted by SignArt

A Sign Plan for the installation of a tenant identification wall sign for QVC, located at 835 North QVC Way.

PSGN16-076: Submitted by California Landscape Design, Inc

A Sign Plan for the installation of two directional signs and one 21 SF monument sign for CYPRESS TERRACE APARTMENTS, located at 2100 South Cypress Avenue.

PSGN16-077: Submitted by Eagle Signs

A Sign Plan for the installation of a 43 SF tenant identification wall sign for MILLIE AND SERVERSON GENERAL CONTRACTORS, located at 3270 East Inland Empire Boulevard.

PSGN16-078: Submitted by Blackcoffee Sign Fabricators

A Sign Plan for the installation of a 45 SF tenant identification wall sign for AGL, located at 1920 South Rochester Avenue.

7/15/2016 Page 2 of 4

City of Ontario Planning Department

Monthly Activity Report—New Applications

Month of June 2016

PSGN16-079: Submitted by Empire Sign & Crane Service

A Sign Plan for the installation of tenant identification wall signs for UNIQLO, located at 1 East Mills Circle (Ontario Mills Mall).

PSGN16-080: Submitted by John Estrada

A Sign Plan for the installation of a tenant identification wall sign for HYDROPONICS, located at 840 South Rochester Street.

PSGN16-081: Submitted by Kenny OH

A Sign Plan for the installation of an 18 SF temporary banner sign (3 FT x 6 FT) for WABA GRILL, located at 1337 North Mountain Avenue, Unit 4. 6/23/2016 through 7/23/2016.

PSGN16-083: Submitted by STEVEN HICKEY

A Sign Plan for the installation of a temporary construction sign (32 SF) for TAYLOR, located at 5171 East Francis Street.

PTUP16-034: Submitted by Brookfield Homes

A Temporary Use Permit for a model home sales trailer associated with File No. PDEV14-046 (Poppy), located at 3846, 3848 and 3850 South Oakville Avenue, within Planning Area 10A of The Avenue Specific Plan.

PTUP16-035: Submitted by Brookfield Homes

A Temporary Use Permit for a model home sales trailer associated with File Nos. PDEV15-020 (Marigold) and PDEV15-028 (Arborel), located at 3250 and 3254 East La Avenida Drive, within Planning Area 10A of The Avenue Specific Plan.

PTUP16-036: Submitted by Soldiers for Jesus

A Temporary Use Permit for a church sponsored fund raising event for Soldiers for Jesus, located at 119 East Belmont Street. To be held on 7/16/2016.

PTUP16-037: Submitted by American Legion Post 112

A Temporary Use Permit for the American Legion Post 112 Independence Day Tribute to Veterans, located at the American Legion Hall, 310 West Emporia Street. To be held on 7/4/2016.

PTUP16-038: Submitted by Sami's Market/Victory Outreach

A Temporary Use Permit for a Community Peace and Unity Event, hosted by Victory Outreach and Sami's Market, located at 1413 South Euclid Avenue.

PTUP16-039: Submitted by Scandia - Ty Larson

A Temporary Use Permit for the Scandia Annual Haunted House, located at 1155 South Wanamaker Avenue.

7/15/2016 Page 3 of 4

City of Ontario Planning Department Monthly Activity Report—New Applications Month of June 2016

PTUP16-040:

A Temporary Use Permit for Ringling Brothers Barnum and Bailey Circus outdoor event at Citizen's Business Bank Arena, located at 4000 Ontario Center Drive. 7/22/2016 through 7/26/2016, with setup beginning on 7/20/2016.

PTUP16-041: Submitted by Patricia Alvarez

A Temporary Use Permit for the hosting of a Mexican Consulate visit located at 1945 East Riverside Drive, Suite 4. 7/6/2016 through 7/9/2016.

PTUP16-042: Submitted by Ringling Bros, Barnum and Bailey Circus

A Temporary Use Permit for Ringling Brothers Barnum and Bailey Circus outdoor event at Citizen's Business Bank Arena, located at 4000 Ontario Center Drive. 7/22/2016 through 7/26/2016, with setup beginning on 7/20/2016.

PVER16-028: Submitted by Zoning Professionals, Inc.

A Zoning Verification for 3095 East Cedar Street (APN: 0211-275-11).

PVER16-029: Submitted by Christopher Shiner

A Zoning Verification for 4000 East Mission Boulevard (APN: 1083-351-05).

PVER16-030: Submitted by Bock and Clark Zoning

A Zoning Verification for 5005 East Philadelphia Street (APN: 0238-152-24).

PVER16-031: Submitted by Michael Wilson

A Zoning Verification for 5200 East Shea Center Drive (APN: 0238-052-37)

PVER16-032: Submitted by PZR

A Zoning Verification for 1920 South Augusta Court (APN: 0113-601-02).

PVER16-033: Submitted by Powerhouse Investment Properties, LLC

A Zoning Verification for 225 North Campus Avenue (APN: 1048-534-15).

7/15/2016 Page 4 of 4

DEVELOPMENT ADVISORY BOARD

June 6, 2016

<u>PDEV15-033 & PVAR16-002</u>: A Development Plan to construct and operate a wireless telecommunication facility (monopine) with a 107 square foot equipment enclosure, for Verizon Wireless (File No. PDEV15-033), and a Variance (PVAR16-002) to exceed the maximum height of the IG (Industrial General) zoning district, from 65 feet to 74 feet, on 2.1 acres of land generally located north of Guasti Road and west of Interstate 15, at 4711 East Guasti Road, within the IG (Industrial General) zoning district (APN: 0238-042-23); **submitted by Verizon Wireless.** Planning

<u>Action</u>: Approved Decisions recommending the Planning Commission approve the Project subject to conditions.

ZONING ADMINISTRATOR

Commission action is required.

June 6, 2016

Meeting Cancelled

CITY COUNCIL June 7, 2016

INTERIM URGENCY ORDINANCE ENACTING A MORATORIUM: An urgency ordinance prohibiting the issuance of new business licenses or other new entitlements for composting (green waste and manure) facilities in the City of Ontario; City initiated; **City Initiated.**

<u>Action</u>: Approved an Interim Urgency Ordinance, placing a temporary moratorium on the issuance of new business licenses or new entitlements, for composting facilities.

ENVIRONMENTAL ASSESSMENT AND DEVELOPMENT AGREEMENT FOR FILE NO. PDA15-005: A

Development Agreement between the City of Ontario and Brookcal Ontario, LLC, for the development of up to 108 residential units (TT19907) on 27.09 gross acres of land within the Conventional Medium Lot Residential district (Planning Area 29) of the Subarea 29 Specific Plan, located at the southwest corner of Haven Avenue and Park View Street. The environmental impacts of this project were previously analyzed in an addendum to the Subarea 29 Specific Plan EIR (SCH# 2004011009) that was adopted by the City Council. All adopted mitigation measures of the addendum shall be a condition of approval for the project and are incorporated herein by reference. The proposed project is located within the Airport Influence Area of Ontario International Airport (ONT) and Chino Airport, and was evaluated and found to be consistent with the policies and criteria of the Airport Land Use Compatibility Plan (ALUCP) for both airports. (APN: 0218-321-17); submitted by Brookcal Ontario, LLC. The Planning Commission recommended approval of this item on April 26, 2016 with a vote of 5 to 0.

7/15/2016 Page 1 of 5

<u>Action</u>: Approved and waived further reading of an ordinance approving the Development Agreement.

ENVIRONMENTAL ASSESSMENT AND DEVELOPMENT AGREEMENT FOR FILE NO. PDA15-006: A Development Agreement between the City of Ontario and Roseville NMC, LLC, for the development of up to 118 residential units (TT19909) on 26.81 gross acres of land within the Conventional Medium Lot Residential district (Planning Area 28) of the Subarea 29 Specific Plan, located at the northwest corner of Haven Avenue and Merrill Avenue. The environmental impacts of this project were previously analyzed in an addendum to the Subarea 29 Specific Plan EIR (SCH# 2004011009) that was adopted by the City Council. All adopted mitigation measures of the addendum shall be a condition of approval for the project and are incorporated herein by reference. The proposed project is located within the Airport Influence Area of Ontario International Airport (ONT) and Chino Airport, and was evaluated and found to be consistent with the policies and criteria of the Airport Land Use Compatibility Plan (ALUCP) for both airports. (APN: 0218-321-30); submitted by Richland Ontario Developers, LLC. The Planning Commission recommended approval of this item on April 26, 2016 with a vote of 5 to 0.

<u>Action</u>: Approved and waived further reading of an ordinance approving the Development Agreement.

DEVELOPMENT ADVISORY BOARD

June 20, 2016

ENVIRONMENTAL ASSESSMENT, DEVELOPMENT PLAN, AND TENTATIVE PARCEL MAP REVIEW FOR FILE NOS. PDEV15-037 & PMTT15-004 (PM 19706): A Tentative Parcel Map (File No. PMTT15-004/PM 19706) to subdivide 3.96 acres of land into 3 lots, and a Development Plan (File No. PDEV15-037) to construct a 6,816-square foot retail building (AutoZone) and a 28,432 square foot industrial warehouse building, and establish a building pad for a future 3,825-square foot retail/restaurant pad on the project site, located at the southeast corner of Holt Boulevard and Pleasant Avenue, within the Commercial and Light Industrial land use districts of the Melrose Plaza Planned Unit Development. Staff has determined that the project is categorically exempt from the requirements of the California Environmental Quality Act (CEQA) pursuant to Section 15332 (Class 32, In-Fill Development Projects) of the CEQA Guidelines. The proposed project is located within the Airport Influence Area of Ontario International Airport (ONT), and was evaluated and found to be consistent with the policies and criteria of the ONT Airport Land Use Compatibility Plan (APNs: 1049-092-01, 1049-092-02, 1049-092-11, 1049-092-12, and 1049-092-13); submitted by Holt Melrose, LLC. Planning Commission action is required.

<u>Action</u>: Approved Decisions recommending the Planning Commission approve the Project subject to conditions.

ENVIRONMENTAL ASSESSMENT AND DEVELOPMENT PLAN REVIEW FOR FILE NO. PDEV16-004:

A Development Plan to construct a 61,560-square foot industrial building on approximately 3.3

7/15/2016 Page 2 of 5

acres of land generally located at the northwest corner of Francis Street and Business Parkway, at 2785 East Francis Street, within the Business Park land use district of the California Commerce Center South Specific Plan. Staff has determined that the project is categorically exempt from the requirements of the California Environmental Quality Act (CEQA) pursuant to Section 15332 (Class 32, In-Fill Development Projects) of the CEQA Guidelines. The proposed project is located within the Airport Influence Area of Ontario International Airport (ONT), and was evaluated and found to be consistent with the policies and criteria of the ONT Airport Land Use Compatibility Plan (APNs: 0211-262-07); submitted by Lahlouh Family Limited Partnership.

Action: Approved a Decision approving the Project subject to conditions.

ENVIRONMENTAL ASSESSMENT AND TENTATIVE TRACT MAP REVIEW FOR FILE NO. PMTT16-

<u>008</u>: A Tentative Tract Map (TT 18996) for Condominium Purposes to subdivide 5.04 acres of land into 2 numbered lots and 7 lettered lots within the Medium Density Residential (MDR) district of Planning Area 10A of The Avenue Specific Plan, generally located north of Ontario Ranch Road, east of Turner Avenue and west of Haven Avenue. The environmental impacts of this project were previously analyzed in an addendum to The Avenue Specific Plan EIR (SCH# 2005071109) that was adopted by the City Council on June 17, 2014. All adopted mitigation measures of the addendum shall be a condition of approval for the project and are incorporated herein by reference. The proposed project is located within the Airport Influence Area of Ontario International Airport (ONT) and was evaluated and found to be consistent with the policies and criteria of the Airport Land Use Compatibility Plans (ALUCP) for ONT Airport (APNs: 0218-462-80 and 0218-513-24); submitted by Brookfield Residential. Planning Commission action is required. Action: Approved a Decision recommending the Planning Commission of approve the Project subject to conditions.

ZONING ADMINISTRATOR		June 20, 2016
	Meeting Cancelled	
CITY COUNCII		June 21, 2016

CITY COUNCIL June 21, 2016

ENVIRONMENTAL ASSESSMENT AND GENERAL PLAN AMENDMENT REVIEW FOR FILE NO.PGPA16-003: Amend the Housing Element Available Land Inventory (Appendix A) by updating the available sites inventory that meet HCD's siting criteria, providing the current status of the sites and allowing periodic updating of the Land Inventory administratively as long as the number of units allocated to each income category does not fall below the City's Regional Housing Needs Assessment (RHNA) allocation. The environmental impacts of this project were previously analyzed in an Addendum to an Environmental Impact Report (State Clearinghouse No. 2008101140) adopted by City Council on October 15, 2013 in conjunction with File No. PGPA13-003.

7/15/2016 Page 3 of 5

The proposed project is located within the Airport Influence Area of Ontario International Airport (ONT), and was evaluated and found to be consistent with the policies and criteria of the ONT Airport Land Use Compatibility Plan (ALUCP). (APNs: Not Applicable); submitted by City of Ontario. The Planning Commission recommended approval of this item on May 24, 2016 with a vote of 6 to 0.

<u>Action</u>: Approved a Resolution to revise the Available Land Inventory and allow administrative modifications to the inventory.

PLANNING COMMISSION

June 28, 2016

ENVIRONMENTAL ASSESSMENT, DEVELOPMENT PLAN, AND VARIANCE REVIEW FOR FILE NOS.

<u>PDEV15-033 & PVAR16-002</u>: A Development Plan to construct and operate a 74-foot monopine telecommunication facility with a 107 square foot equipment enclosure for Verizon Wireless (File No. PDEV15-033), on 2.1 acres of developed land, and a Variance (PVAR16-002) request to allow the telecommunication facility to exceed the height limit of 65 feet to 74 feet, for property within the IG (Industrial General) zoning district located at 4711 E. Guasti Road. The proposed project is located within the Airport Influence Area of Ontario International Airport (ONT), and was evaluated and found to be consistent with the policies and criteria of the ONT Airport Land Use Compatibility Plan (ALUCP). Pursuant to the California Environmental Quality Act, staff is recommending the adoption of a Mitigated Negative Declaration of environmental effects for the project (APN: 0238-042-23); submitted by Verizon Wireless.

<u>Action</u>: Approved Resolutions adopting a Mitigated Negative Declaration and approving the Project subject to conditions.

ENVIRONMENTAL ASSESSMENT, DEVELOPMENT PLAN AND TENTATIVE PARCEL MAP REVIEW FOR FILE NOS. PDEV15-037 & PMTT15-004 (PM 19706): A Tentative Parcel Map (File No. PMTT15-004/PM 19706) to subdivide 3.96 acres of land into 3 lots, and a Development Plan (File No. PDEV15-037) to construct a 6,816-square foot retail building (AutoZone) and a 28,432 square foot industrial warehouse building, and establish a building pad for a future 3,825-square foot retail/restaurant pad on the project site, located at the southeast corner of Holt Boulevard and Pleasant Avenue, within the Commercial and Light Industrial land use districts of the Melrose Plaza Planned Unit Development. Staff has determined that the project is categorically exempt from the requirements of the California Environmental Quality Act (CEQA) pursuant to Section 15332 (Class 32, In-Fill Development Projects) of the CEQA Guidelines. The proposed project is located within the Airport Influence Area of Ontario International Airport (ONT), and was evaluated and found to be consistent with the policies and criteria of the ONT Airport Land Use Compatibility Plan (APNs: 1049-092-01, 1049-092-02, 1049-092-11, 1049-092-12, and 1049-092-13); submitted by Holt Melrose, LLC.

Action: Approved Resolutions approving the Project subject to conditions.

7/15/2016 Page 4 of 5

ENVIRONMENTAL ASSESSMENT AND TENTATIVE TRACT MAP REVIEW FOR FILE NO. PMTT16-

<u>008</u>: A Tentative Tract Map (TT 18996) for Condominium Purposes to subdivide 5.04 acres of land into 2 numbered lots and 7 lettered lots within the Medium Density Residential (MDR) district of Planning Area 10A of The Avenue Specific Plan, generally located north of Ontario Ranch Road, east of Turner Avenue and west of Haven Avenue. The environmental impacts of this project were previously analyzed in an addendum to The Avenue Specific Plan EIR (SCH# 2005071109) that was adopted by the City Council on June 17, 2014. All adopted mitigation measures of the addendum shall be a condition of approval for the project and are incorporated herein by reference. The proposed project is located within the Airport Influence Area of Ontario International Airport (ONT) and was evaluated and found to be consistent with the policies and criteria of the Airport Land Use Compatibility Plans (ALUCP) for ONT Airport (APNs: 0218-462-80 and 0218-513-24); submitted by Brookfield Residential.

Action: Approved a Resolution approving the Project subject to conditions.

ENVIRONMENTAL ASSESSMENT, CERTIFICATE OF APPROPRIATENESS AND CONDITIONAL USE PERMIT REVIEW FOR FILE NOS. PHP16-007 AND PCUP16-007: A request; 1) To modify a previously approved Conditional Use Permit (File No. PCUP09-001), which established a restaurant, banquet hall facility, and live entertainment with a Type 47 ABC license (On-Sale General Eating Place), to reconfigure the floor plan of the restaurant, patio area, and banquet facility and adjust hours of operation (File No. PCUP16-007); and 2) For a Certificate of Appropriateness (File No. PHP16-007) to construct exterior modifications to an existing commercial building, designated Local Landmark No. 6 (the Ontario Laundry Co. Building) on 0.38 acres of land at 401 North Euclid Avenue, within the MU-1 (Downtown Mixed-Use) and EA (Euclid Avenue Overlay) zoning districts. The project is categorically exempt from environmental review pursuant to State CEQA Guidelines Sections 15301 (Existing Facilities) and 15331 (Historical Resource Restoration/Rehabilitation). The proposed project is located within the Airport Influence Area of Ontario International Airport (ONT), and was evaluated and found to be consistent with the policies and criteria of the ONT Airport Land Use Compatibility Plan (ALUCP) (APNs: 1048-354-11); submitted by Gloria Campuzano.

Action: Approved Resolutions approving the Project subject to conditions.

7/15/2016 Page 5 of 5