

CITY OF ONTARIO **ZONING ADMINISTRATOR** AGENDA

July 6, 2022

Ontario City Council Chambers, 2 PM 303 East "B" Street, Ontario

All documents for public review are on file with the Planning Department located at City Hall, 303 East "B" Street, Ontario, CA 91764 and on the City website at www.ontarioca.gov/agendas/zoning

PUBLIC HEARINGS

ENVIRONMENTAL ASSESSMENT AND CONDITIONAL USE PERMIT A. REVIEW FOR FILE NO. PCUP22-011: A public hearing to consider a Conditional Use Permit to allow for the construction of a 720 square-foot detached garage on 0.307-acre of land located at 177 West Geyer Court, within the LDR-5 (Low Density Residential) zoning district. The project is categorically exempt from the requirements of the California Environmental Quality Act ("CEQA") pursuant to Section 15303 (Class 3, New Construction or Conversion of Small Structures) of the CEQA Guidelines. The proposed project is located within the Airport Influence Area of Ontario International Airport and was evaluated and found to be consistent with the policies and criteria of the Ontario International Airport Land Use Compatibility Plan; (APN: 1051-221-07) submitted by Robert Liquori.

If you wish to appeal a decision of the Zoning Administrator, you must do so within ten (10) days of the Zoning Administrator action. Please contact the Planning Department for information regarding the appeal process.

If you challenge any action of the Zoning Administrator in court, you may be limited to raising only those issues you or someone else raised at the public hearing described in this notice, or written correspondence delivered to the Zoning Administrator at, or prior to, the public hearing.

I, Gwen Berendsen, Administrative Assistant of the City of Ontario, or my designee, hereby certify that a true, accurate copy of the foregoing agenda was posted on or before July 1, 2022, at least 72 hours prior to the meeting per Government Code Section 54954.2 at 303 East "B" Street, Ontario.

Swenberende



ZONING ADMINISTRATOR DECISION: CONDITIONAL USE PERMIT

July 6, 2022

303 East B Street, Ontario, California 91764 Phone: 909.395.2036 / Fax: 909.395.2420

DECISION NO.: ZA22-[insert #]

FILE NO.: PCUP22-011

DESCRIPTION: A Conditional Use Permit to allow for the construction of a 720 square foot detached garage on a 0.307-acre lot located at 177 West Geyer Court, within the LDR-5 (Low Density Residential – 2.1 to 5.0 du/ac) zoning district; (APN: 1051-221-07) **submitted by Robert Liquori.**

PART 1: BACKGROUND & ANALYSIS

ROBERT LIQUORI, (herein after referred to as "Applicant") has filed an application requesting approval of a Conditional Use Permit, File No. PCUP22-011, as described in the subject of this Decision (herein after referred to as "Application" or "Project").

PROJECT SETTING: The project site is comprised of 0.307-acre of land located at 177 West Geyer Court, and is depicted in *Exhibit A: Aerial Photograph*, attached. Existing land uses, General Plan and zoning designations, and specific plan land uses on and surrounding the project site are as follows:

	Existing Land Use	General Plan Designation	Zoning Designation	Specific Plan Land Use
Site:	Single-Family Dwelling	Low Density Residential (2.1 – 5.0 du/ac)	LDR-5 (Low Density Residential - 2.1 – 5.0 du/ac)	N/A
North:	60 Freeway	N/A	N/A	N/A
South:	Single-Family Dwelling	Low Density Residential (2.1 – 5.0 du/ac)	LDR-5 (Low Density Residential - 2.1 – 5.0 du/ac)	N/A
East:	Single-Family Dwelling	Low Density Residential (2.1 – 5.0 du/ac)	LDR-5 (Low Density Residential – 2.1 – 5.0 du/ac)	N/A
West:	Multi-Family Dwellings	Medium Density Residential (11.1 – 18.0 du/ac)	MDR-18 (Medium Density Residential – 11.1 – 18.0 du/ac)	N/A

PROJECT ANALYSIS:

- (1) <u>Background</u> On May 17, 2022, the Applicant submitted a Conditional Use Permit (CUP) application requesting approval to construct a 720-square-foot detached garage. The proposed garage will be ancillary to an existing 950-square-foot single-family dwelling constructed in 1960 on the subject site. The Development Code requires approval of a CUP for accessory residential structures, including garages, that exceed 50 percent of the primary single-family dwelling's total building area. Since the proposed garage exceeds this threshold, the applicant has submitted the subject CUP.
- (2) <u>Site Design/ Building Layout</u> The proposed garage will have a building footprint of 24 feet in depth and 30 feet in width, and an overall building height of 15 feet. The garage will have a total of 3 doors for access into the building, located on the front (north) elevation, including one 3-foot wide man door, one 10-foot wide roll up door, and one 6-foot wide roll up door (see Exhibit C: Floor Plan, attached). The proposed garage will be setback 120 feet from the front (east) property line, 7 feet from the interior side (south) property line, 43 feet from the opposite interior side (north) property line, and 25 feet from the rear (west) property line (see Exhibit B: Site Plan, attached).
- (3) <u>Site Access/ Circulation</u> Access to the garage will be taken from the north side of the structure. Access to the site is provided via an existing drive approach along the front (east property line).
- (4) <u>Parking</u> The site does not currently contain enclosed or covered parking. The proposed garage will provide enclosed parking for the existing single-family residence.
- (5) <u>Architecture</u> The proposed garage will be designed to complement the architectural style of the existing home (see Exhibit D: Elevations, attached) and will match the existing home's exterior colors, stucco finish, roof pitch, composition shingles, and trim.
- (6) <u>Land Use Compatibility</u> The Conditional Use Permit review is required to ensure that the proposed use will be operated in a manner consistent with all local regulations and to ensure that the land use will not be detrimental to the public health, safety, or welfare, or materially injurious to uses, properties, or improvements in the vicinity. The existing single-family residential home and proposed detached garage are located within an established single-family neighborhood (see Exhibit F: Neighborhood Context). The setbacks of the proposed garage will be consistent with the required setbacks of the subject zoning district (LDR-5) and will be compatible with the other accessory residential structures within the neighborhood. The overall height of the structure is below the Development Code allowance of 16 feet for the subject zoning district (LDR-5). Furthermore, the proposed use is consistent with the surrounding residential uses; therefore, no significant negative impacts are anticipated.

Staff believes that the recommended conditions of approval will sufficiently mitigate any potential impacts that may be associated with the proposed use. Additionally, the proposed use will not expose the surrounding residences to any impacts beyond those that would normally be associated with any other residential use similarly permitted within the LDR-5 zoning district.

AIRPORT LAND USE COMPATIBILITY PLAN: This project is located within the Airport Influence Area of Ontario International Airport and was evaluated and found to be consistent with the policies and criteria of the Ontario International Airport Land Use Compatibility Plan. Any special conditions of approval associated with uses in close proximity to the airport are attached to this report.

DEPARTMENTAL REVIEW: Each City department has been provided the opportunity to review and comment on the subject application and recommend conditions of approval to be imposed upon the application. At the time of the Decision preparation, recommended conditions of approval were provided and are attached to this report.

PUBLIC NOTIFICATION: The subject application was advertised as a public hearing in at least one newspaper of general circulation in the City of Ontario (the <u>Inland Valley Daily Bulletin</u> newspaper). In addition, notices were mailed to all owners of real property located within 300 feet of the exterior boundaries of the property that is the subject of the hearing, as shown on the records of the County Assessor.

CORRESPONDENCE: As of the preparation of this Decision, Planning Department staff has not received any written or verbal communications from the owners of properties surrounding the project site or from the public in general, regarding the subject application.

PART 2: RECITALS

WHEREAS, the City of Ontario has received a request for Conditional Use Permit approval as described in Part I, above; and

WHEREAS, the Application is a project pursuant to the California Environmental Quality Act (Public Resources Code Section 21000 et seq.) ("CEQA"); and

WHEREAS, the Project is exempt from CEQA pursuant to a categorical exemption (listed in CEQA Guidelines Article 19, commencing with Section 15300) and the application of that categorical exemption is not barred by one of the exceptions set forth in CEQA Guidelines Section 15300.2; and

WHEREAS, Ontario Development Code Table 2.01-1 (Review Matrix) establishes that the Zoning Administrator has the responsibility and authority to review and act upon Conditional Use Permits for existing structures; and

WHEREAS, all members of the Development Advisory Board of the City of Ontario were provided the opportunity to review and comment on the requested Conditional Use Permit, and no comments were received opposing the proposed use; and

WHEREAS, the Project is located within the Airport Influence Area of Ontario International Airport, which encompasses lands within parts of San Bernardino, Riverside, and Los Angeles Counties, and is subject to, and must be consistent with, the policies and criteria set forth in the Ontario International Airport Land Use Compatibility Plan, which applies only to jurisdictions within San Bernardino County, and addresses the noise, safety, airspace protection, and overflight impacts of current and future airport activity; and

WHEREAS, City of Ontario Development Code Division 2.03 (Public Hearings) prescribes the manner in which public notification shall be provided and hearing procedures to be followed, and all such notifications and procedures have been completed; and

WHEREAS, on July 6, 2022, the Zoning Administrator of the City of Ontario conducted a duly noticed public hearing on the application, as follows:

- (1) Dominick Perez, Senior Permit Technician, presented the staff report on the proposed use, indicating the staff recommendation of approval. Following staff's presentation, the Zoning Administrator opened the public hearing.
- (2) [insert additional speaker info], the applicant/representing the applicant, explained the business operation and spoke in favor of the application.
 - (3) [insert additional speaker info]
 - (4) [insert additional speaker info]
- (5) There being no one else to offer testimony regarding the application, the Zoning Administrator closed the public hearing.

WHEREAS, all legal prerequisites to the adoption of this Decision have occurred.

PART 3: THE DECISION

NOW, THEREFORE, IT IS HEREBY FOUND, DETERMINED AND DECIDED by the Zoning Administrator of the City of Ontario as follows:

<u>SECTION 1</u>: <u>Environmental Determination and Findings</u>. As the decision-making authority for the Project, the Zoning Administrator has reviewed and considered the information contained in the administrative record for the Project. Based upon the facts and information contained in the administrative record, including all written and oral evidence presented to the Zoning Administrator, the Zoning Administrator finds as follows:

- (1) The project is categorically exempt from the requirements of the California Environmental Quality Act ("CEQA") pursuant to Section 15303 (Class 3, New Construction or Conversion of Small Structures) of the CEQA Guidelines, which consists of construction of new small structures, including accessory (appurtenant) structures including garages.
- (2) The application of the categorical exemption is not barred by one of the exceptions set forth in CEQA Guidelines Section 15300.2; and
- (3) The determination of CEQA exemption reflects the independent judgment of the Zoning Administrator.
- Ontario International Airport Land Use Compatibility Plan ("ALUCP") SECTION 2: Compliance. The California State Aeronautics Act (Public Utilities Code Section 21670 et sea.) requires that an Airport Land Use Compatibility Plan be prepared for all public use airports in the State; and requires that local land use plans and individual development proposals must be consistent with the policies set forth in the adopted Airport Land Use Compatibility Plan. On April 19, 2011, the City Council of the City of Ontario approved and adopted the Ontario International Airport Land use Compatibility Plan ("ALUCP"), establishing the Airport Influence Area for Ontario International Airport ("ONT"), which encompasses lands within parts of San Bernardino, Riverside, and Los Angeles Counties, and limits future land uses and development within the Airport Influence Area, as they relate to noise, safety, airspace protection, and overflight impacts of current and future airport activity. As the decision-making authority for the Project, the Zoning Administrator has reviewed and considered the facts and information contained in the Application and supporting documentation against the ALUCP compatibility factors, including [1] Safety Criteria (ALUCP Table 2-2) and Safety Zones (ALUCP Map 2-2), [2] Noise Criteria (ALUCP Table 2-3) and Noise Impact Zones (ALUCP Map 2-3), [3] Airspace protection Zones (ALUCP Map 2-4), and [4] Overflight Notification Zones (ALUCP Map 2-5). As a result, the ZA, therefore, finds and determines that the Project, when implemented in conjunction with the conditions of approval, will be consistent with the policies and criteria set forth within the ALUCP.
- <u>SECTION 3</u>: <u>Concluding Facts and Reasons</u>. Based upon [1] the substantial evidence presented to the Zoning Administrator in the Background and Analysis of this Decision, [2] the oral information presented during the herein-referenced public hearing, and [3] the findings set forth in Sections 1 and 2, above, the Zoning Administrator hereby concludes as follows:
- (a) The scale and intensity of the proposed land use would be consistent with the scale and intensity of land uses intended for the particular zoning or land use district. The proposed location of the Conditional Use Permit is in accord with the objectives and purposes of the City of Ontario Development Code and the LDR-5 (Low Density Residential 2.1 to 5.0 du/ac) zoning district, and the scale and intensity of land uses intended for the zoning district in which the use is proposed to be located. Furthermore, the proposed accessory residential land use will be established and

operated consistent with the objectives and purposes, and development standards and guidelines, of the LDR-5 (Low Density Residential – 2.1 to 5.0 du/ac) zoning district; and

- (b) The proposed use at the proposed location, and the manner in which it will be operated and maintained, is consistent with the goals, policies, plans and exhibits of the Vision, Policy Plan (General Plan), and City Council Priorities components of The Ontario Plan. The proposed residential land use will be located within the Low-Density Residential land use district of the Policy Plan Land Use Map, and the LDR-5 (Low Density Residential 2.1 to 5.0 du/ac) zoning district. The development standards, and the conditions of approval under which the proposed land use will be established, operated, and maintained, are consistent with the goals, policies, plans, and exhibits of the Vision, City Council Priorities, and Policy Plan (General Plan) components of The Ontario Plan; and
- (c) The proposed use at the proposed location, and the manner in which it will be operated and maintained, is consistent with the objectives and requirements of the Development Code and any applicable specific plan or planned unit development. The proposed residential land use is located within the Low Density Residential land use district, and the LDR-5 (Low Density Residential 2.1 to 5.0 du/ac) zoning district, and has been reviewed and conditioned to ensure the establishment, operation and maintenance of the proposed land use consistent with all applicable objectives, purposes, standards, and guidelines of the Development Code; and
- (d) The establishment, maintenance, and operation of the proposed use at the proposed location would not be detrimental or injurious to property and improvements within the vicinity, nor would it be detrimental to the health, safety, or general welfare of persons residing or working in the surrounding neighborhood. The Development Advisory Board has required certain safeguards, and impose certain conditions of approval, which have been established to ensure that: [i] the purposes of the Development Code are maintained; [ii] the project will not endanger the public health, safety or general welfare; [iii] the project will not result in any significant environmental impacts; and [iv] the project will be in harmony with the surrounding area in which it is proposed to be located.
- <u>SECTION 4</u>: <u>Zoning Administrator Action</u>. Based on the findings and conclusions set forth in Sections 1 through 3, above, the Zoning Administrator hereby APPROVES the Application subject to each and every condition set forth in the Department reports included as "Attachment A" of this Decision and incorporated herein by this reference.
- <u>SECTION 5</u>: <u>Indemnification</u>. The Applicant shall agree to defend, indemnify, and hold harmless, the City of Ontario or its agents, officers, and employees from any claim, action or proceeding against the City of Ontario or its agents, officers, or employees to attack, set aside, void or annul this approval. The City of Ontario shall promptly notify the applicant of any such claim, action or proceeding, and the City of Ontario shall cooperate fully in the defense.

the record of proceedings on which these City of Ontario City Hall, 303 East "B" Streethese records is the City Clerk of the Citinspection by any interested person, upon	findings have been bo t, Ontario, California 9 ry of Ontario. The rec	ased are located at the 1764. The custodian for
APPROVED AND ADOPTED this	day of	, 2022.
	Rudy Zeledon Zoning Administra	ator

Exhibit A: PROJECT LOCATION MAP





Exhibit B: SITE PLAN

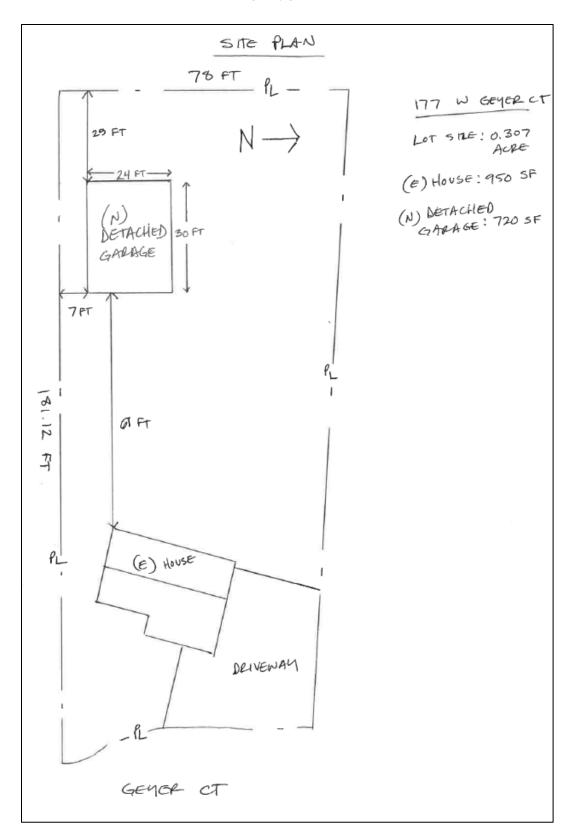


Exhibit C: FLOOR PLAN

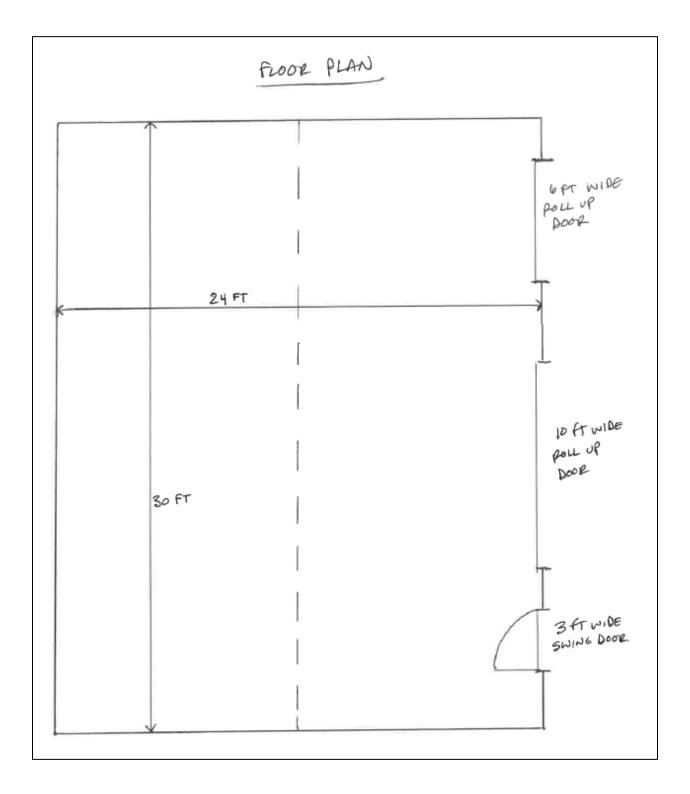


Exhibit D: ELEVATIONS

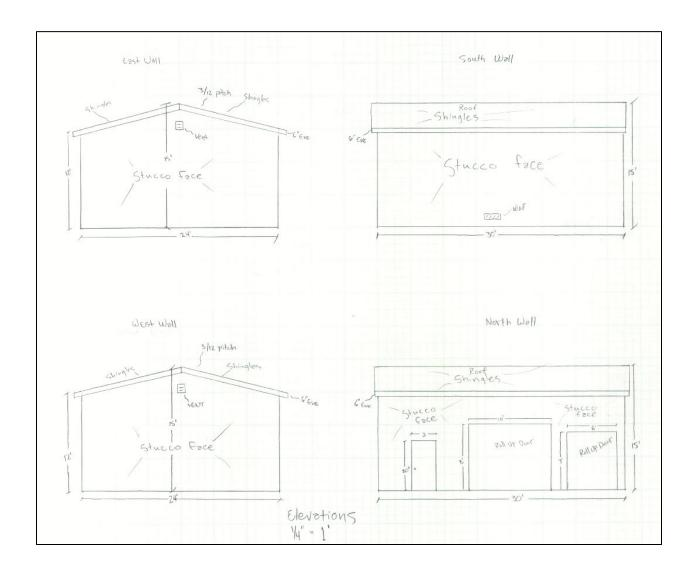


Exhibit E: SITE PHOTOS



View of existing single-family dwelling



View of location of new detached garage





Attachment A: Department Reports (Conditions of Approval)

(Department Reports containing conditions of approval follow this page)



LAND DEVELOPMENT DIVISION CONDITIONS OF APPROVAL

303 East B Street, Ontario, California 91764 Phone: 909.395.2036 / Fax: 909.395.2420

Date Prepared: 6/28/2022

File No: PCUP22-010

Related Files: N/A

Project Description: A Conditional Use Permit to allow for the construction of a 720 square foot detached garage on a 0.307-acre lot located at 177 West Geyer Court, within the LDR-5 (Low Density Residential) zoning district (APN: 1051-221-07); **submitted by Robert Liquori.**

Prepared By: Dominick Perez, Senior Permit Technician

<u>Phone</u>: 909.395.2427 (direct) <u>Email</u>: DPerez@ontarioca.gov

The Planning Department, Land Development Section, conditions of approval applicable to the above-described Project, are listed below. The Project shall comply with each condition of approval listed below:

- **1.0 Standard Conditions of Approval.** The project shall comply with the *Standard Conditions* for New Development, adopted by City Council Resolution No. 2017-027 on April 18, 2017. A copy of the *Standard Conditions* for New Development may be obtained from the Planning Department or City Clerk/Records Management Department.
- **2.0 Special Conditions of Approval.** In addition to the *Standard Conditions for New Development* identified in condition no. 1.0, above, the project shall comply with the following special conditions of approval:

2.1 <u>Time Limits</u>.

- (a) Conditional Use Permit approval shall become null and void one year following the effective date of application approval, unless a building permit is issued and construction is commenced, and diligently pursued toward completion, or a time extension has been approved by the Planning Director, except that a Conditional Use Permit approved in conjunction with a Development Plan shall have the same time limits as said Development Plan. This condition does not supersede any individual time limits specified herein, or any other departmental conditions of approval applicable to the Project, for the performance of specific conditions or improvements.
- **2.2** <u>General Requirements.</u> The Project shall comply with the following general requirements:
- (a) All construction documentation shall be coordinated for consistency, including, but not limited to, architectural, structural, mechanical, electrical, plumbing, landscape

and irrigation, grading, utility and street improvement plans. All such plans shall be consistent with the approved entitlement plans on file with the Planning Department.

- **(b)** The project site shall be developed in conformance with the approved plans on file with the City. Any variation from the approved plans must be reviewed and approved by the Planning Department prior to building permit issuance.
- **(c)** The herein-listed conditions of approval from all City departments shall be included in the construction plan set for project, which shall be maintained on site during project construction.
- **2.3** Indemnification. The applicant shall agree to defend, indemnify and hold harmless, the City of Ontario or its agents, officers, and employees from any claim, action or proceeding against the City of Ontario or its agents, officers or employees to attack, set aside, void or annul any approval of the City of Ontario, whether by its City Council, Planning Commission or other authorized board or officer. The City of Ontario shall promptly notify the applicant of any such claim, action or proceeding, and the City of Ontario shall cooperate fully in the defense.

2.4 Additional Fees.

- ("NOE") filing fee shall be provided to the Planning Department. The fee shall be paid by check, made payable to the "Clerk of the Board of Supervisors", which shall be forwarded to the San Bernardino County Clerk of the Board of Supervisors, along with all applicable environmental forms/notices, pursuant to the requirements of the California Environmental Quality Act ("CEQA"). The filing of an NOE is voluntary; however, failure to provide said fee within the time specified will result in the extension of the statute of limitations for the filing of a CEQA lawsuit against the Project, from 30 days to 180 days.
- **(b)** After the Project's entitlement approval, and prior to issuance of final building permits, the Planning Department's <u>Plan Check</u> and <u>Inspection</u> fees shall be paid at the rate established by resolution of the City Council.

2.5 Additional Requirements.

(a) The subject garage shall be designed to match the exterior material, texture and color of the primary dwelling unit on the project site to the satisfaction of the Planning Director, or his designee. This shall include all walls, doors, roofing, and trim.

CITY OF ONTARIO LANDSCAPE PLANNING DIVISION

Sign Off

06/24/2022

Jamie Richardson, Sr. Landscape Planner

Date

CONDITIONS OF APPROVAL

303 East "B" Street, Ontario, CA 91764

Reviewer's Name: Phone: Jamie Richardson, Sr. Landscape Planner (909) 395-2615 D.A.B. File No.: Related Files: Case Planner: PCUP22-011 Dominick Perez Project Name and Location: Construction of a 720 SQ Ft Garage 177 W Gever Court Applicant/Representative: Robert Liguori bluewaterboss@gmail.com (562) 688-1897 177 Gever Ct. Ontario, CA 91762 A site plan (dated 05/23/2022) meets the Standard Conditions for New Development \boxtimes and has been approved considering that the following conditions below be met. A site plan (dated) has not been approved. Corrections noted below are required before DAB approval.

- Existing trees shall be protected in place. A tree inventory shall be submitted to this
 department for review and approval if tree removal is requested.
- 2. Contact this department for inspection when construction is completed.
- 3. Landscape and irrigation shall meet the requirements of the Landscape Development Guidelines. See http://www.ontarioca.gov/landscape-planning/standards