

CITY OF ONTARIO DEVELOPMENT ADVISORY BOARD

AGENDA

February 22, 2023

► All documents for public review are on file in the Planning Department located in City Hall at 303 East "B" St., Ontario, CA 91764 and on the city's website at ontarioca.gov/Agendas/DAB

MEETING WILL BE HELD AT 1:30 PM IN ONTARIO CITY COUNCIL CHAMBERS LOCATED AT 303 East "B" St.

Scott Ochoa, City Manager
Scott Murphy, Executive Director, Community Development Agency
Jennifer McLain Hiramoto, Economic Development Director
James Caro, Building Official
Rudy Zeledon, Planning Director
Khoi Do, City Engineer
Chief Michael Lorenz, Police Department
Fire Marshal Paul Ehrman, Fire Department
Scott Burton, Utilities General Manager
Angela Magana, Community Improvement Manager

PUBLIC COMMENTS

Citizens wishing to address the Development Advisory Board on any matter that is not on the agenda may do so at this time. Please state your name and address clearly for the record and limit your remarks to five minutes.

Please note that while the Development Advisory Board values your comments, the members cannot respond nor take action until such time as the matter may appear on the forthcoming agenda.

AGENDA ITEMS

For each of the items listed below the public will be provided an opportunity to speak. After a staff report is provided, the chairperson will open the public hearing. At that time the applicant will be allowed five (5) minutes to make a presentation on the case. Members of the public will then be allowed five (5) minutes each to speak. The Development Advisory Board may ask the speakers questions relative to the case and the testimony provided. The question period will not count against your time limit. After all persons have spoken, the applicant will be allowed three minutes to summarize or rebut any public testimony. The chairperson will then close the public hearing portion of the hearing and deliberate the matter.

CONSENT CALENDAR ITEMS

A. MINUTES APPROVAL

Development Advisory Board Minutes of January 18, 2023, approved as written.

PUBLIC HEARING ITEMS

B. ENVIRONMENTAL ASSESSMENT AND DEVELOPMENT PLAN REVIEW FOR FILE NO. PDEV22-046: A Development Plan to construct a wireless telecommunications facility with a stealth, 67-foot-tall monopine antenna and ancillary ground-mounted equipment, on approximately 530 square feet of leased space on 2.05-acre of land located at 3500 East Francis Street, within the Rail Industrial land use district of the California Commerce Center Specific Plan. The project is categorically exempt from the requirements of the California Environmental Quality Act (CEQA) pursuant to Section 15303 (Class 3, New Construction or Conversion of Small Structures) of the CEQA Guidelines. The proposed project is located within the Airport Influence Area of Ontario International Airport and was evaluated and found to be consistent with the policies and criteria of the Ontario International Airport Land Use Compatibility Plan (ALUCP); (APN: 0211-281-56) submitted by AT&T Mobility.

1. CEQA Determination

No action necessary – Exempt: CEQA Guidelines Section § 15303

2. File No. PDEV22-046 Development Plan

Motion to Approve / Deny

C. ENVIRONMENTAL ASSESSMENT, TENTATIVE PARCEL MAP AND DEVELOPMENT PLAN REVIEW FOR FILE NOS. PMTT22-015 AND PDEV22-024: A public hearing to consider: [1] Tentative Parcel Map No. 20554 (File No. PMTT22-015), subdividing 0.11-acre of land into a single lot for condominium purposes; and [2] a Development Plan (File No. PDEV22-024) to construct three townhomes located at 213 North Fern Avenue, within the LUA-3 (Holt Boulevard District) area of the MU-1 (Downtown Mixed Use) zoning district. The project is categorically exempt from the requirements of the California Environmental Quality Act (CEQA) pursuant to Section 15332 (Class 32, In-fill Development Projects) of the CEQA Guidelines. The proposed project is located within the Airport Influence Area of Ontario International Airport and was evaluated and found to be consistent with the policies and criteria of the Ontario International Airport Land Use Compatibility Plan; (APN: 1048-572-06) submitted by HDC Construction. Planning Commission action is required.

1. CEQA Determination

No action necessary – Exempt: CEQA Guidelines Section § 15332

2. File No. PMTT22-015 (TPM 20554) (Tentative Parcel Map)

Motion to recommend Approval/Denial

3. File No. PDEV22-024 (Development Plan)

Motion to recommend Approval/Denial

D. ENVIRONMENTAL ASSESSMENT AND DEVELOPMENT PLAN REVIEW FOR FILE NO. PDEV22-030: A public hearing to consider a Development Plan to construct a non-stealth wireless telecommunication facility for Dish Wireless, LLC, on an existing SCE transmission tower, including an approximate 150-square-foot equipment enclosure, on 15.4 acres of land located approximately 200 feet south of Deercreek Loop and Elsinore Way, within the Non-Recreational Open Space land use district of the Creekside Specific Plan. The project is categorically exempt from the requirements of the California Environmental Quality Act (CEQA) pursuant to Section 15303 (Class 3, New Construction or Conversion of Small Structures) of the CEQA Guidelines. The proposed project is located within the Airport Influence Area of Ontario International Airport and was evaluated and found to be consistent with the policies and criteria of the Ontario International Airport Land Use Compatibility Plan; (APNs: 1083-281-01) submitted by Dish Wireless, LLC. Planning Commission action is required.

1. CEQA Determination

No action necessary - Exempt: CEQA Guidelines Section § 15303

2. File No. PDEV22-030 (Development Plan)

Motion to recommend Approval/Denial

If you wish to appeal a decision of the **Development Advisory Board**, you must do so within ten (10) days of the **Development Advisory Board** action. Please contact the **Planning Department** for information regarding the appeal process.

If you challenge any action of the **Development Advisory Board** in court, you may be limited to raising only those issues you or someone else raised at the public hearing described in this notice, or in written correspondence delivered to the **Development Advisory Board** at, or prior to, the public hearing.

The next Development Advisory Board meets on March 6, 2023.

I, Gwen Berendsen, Administrative Assistant of the City of Ontario, or my designee, hereby certify that a true, accurate copy of the foregoing agenda was posted on or before **February 17, 2023**, at least 72 hours prior to the meeting per Government Code Section 54954.2 at 303 East "B" Street, Ontario.

Administrative Assistant

CITY OF ONTARIO

Development Advisory Board

Minutes

January 18, 2023

BOARD MEMBERS PRESENT

Rudy Zeledon, Chairman, Planning Department Elda Zavala, Community Improvement Charity Hernandez, Economic Development Agency Khoi Do, Engineering Department Paul Ehrman, Fire Department Christy Stevens, Municipal Utilities Company Tony Galban, Police Department

BOARD MEMBERS ABSENT

James Caro, Building Department

STAFF MEMBERS PRESENT

Lorena Mejia, Planning Department Gwen Berendsen, Planning Department Raymond Lee, Engineering Department Chuck Mercier, Planning Department Luis Batres, Planning Department Heather Lugo, Police Department David Zurita, Engineering Department Michael Bhatanawin, Engineering Department Jeff Tang, Engineering Department Trevor Rivero, Engineering Department Dennis Mejia, Municipal Utilities

PUBLIC COMMENTS

No person from the public wished to speak.

CONSENT CALENDAR ITEMS

A. APPROVAL OF MINUTES: Motion to approve the minutes of the January 4, 2023 meeting of the Development Advisory Board was made by Mr. Ehrman; seconded by Ms. Stevens; and approved unanimously by those present (5-0). Mr. Do and Mr. Galban recused themselves as they were not at that meeting.

PUBLIC HEARING ITEMS

B. ENVIRONMENTAL ASSESSMENT AND DEVELOPMENT PLAN REVIEW FOR FILE NO. PDEV21-025: A hearing to consider a Development Plan to construct commercial shopping center totaling 205,001 square feet on 16.51 acres of land located at the southwest corner of Hamner Avenue and Ontario Ranch Road within Planning Area 8A (Regional Commercial) of the Rich Haven Specific Plan. The environmental impacts of this project were previously reviewed in conjunction with the Rich Haven Specific Plan (File No. PSP05-004) Environmental Impact Report

(State Clearinghouse No. 2006051081), certified by the City Council, on December 4, 2007. This application introduces no new significant environmental impacts. The proposed project is located within the Airport Influence Area of Ontario International Airport and was evaluated and found to be consistent with the policies and criteria of the Ontario International Airport Land Use Compatibility Plan; (APN: 218-211-37) submitted by Wood Investment Companies, Inc.

Mr. Zeledon opened the public hearing.

Matthew Bush with Wood Investment Companies, Inc. was present.

Mr. Zeledon stated there were revised Engineering Conditions and asked if he had reviewed them and agreed with all the Conditions of Approval.

Mr. Bush stated he had and agreed with the Conditions of Approval.

As there was no one else wishing to speak on this item, Mr. Zeledon closed the public hearing.

Motion to approve **File No. PDEV21-025** subject to conditions, was made by Ms. Stevens; seconded by Mr. Ehrman; and approved unanimously by those present (7-0).

C. ENVIRONMENTAL ASSESSMENT, TENTATIVE PARCEL MAP AND DEVELOPMENT PLAN REVIEW FOR FILE NOS. PMTT22-008 (TPM 20531) & PDEV22-010: A hearing to consider a Tentative Parcel Map No. 20531 to merge 16.39 acres of land from 5-parcels into 1-parcel, in conjunction with a Development Plan to construct a 336,761-square-foot industrial building on 16.39 acres of land for property located at 316 S. Bon View Avenue, within the IG (General Industrial) zoning district. Staff is recommending the adoption of a Mitigated Negative Declaration of environmental effects for the project. The proposed project is located within the Airport Influence Area of Ontario International Airport and was evaluated and found to be consistent with the policies and criteria of the Ontario International Airport Land Use Compatibility Plan; (APNs: 1049-111-01; 1049-111-03; 1049-111-04; 1049-111-05, 1049-111-07) submitted by Prologis. Planning Commission action is required.

Mr. Zeledon opened the public hearing.

Nicole Torstvet with Prologis was present.

Mr. Zeledon asked if she had reviewed all the Conditions of Approval.

Ms. Torstvet stated she had and agreed with the Conditions of Approval.

As there was no one else wishing to speak on this item, Mr. Zeledon closed the public hearing.

Motion to recommend approval of a Mitigated Negative Declaration and File Nos. PMTT22-008 (TPM 20531) and PDEV22-010 subject to conditions, to the Planning Commission was made by Mr. Ehrman; seconded by Ms. Zavala; and recommended unanimously by those present (7-0).

There being no further business, the meeting was adjourned to the next meeting on February 6, 2023,

Respectfully submitted,

Gwen Berendsen Recording Secretary



DEVELOPMENT ADVISORY BOARD DECISION

February 22, 2023

303 East B Street, Ontario, California 91764 Phone: 909.395.2036 / Fax: 909.395.2420

DECISION NO.: [insert #]

FILE NO.: PDEV22-046

DESCRIPTION: A Development Plan to construct a stealth wireless communications facility, with a 67-foot-tall monopine antenna and ancillary ground-mounted equipment, on 530 square feet of leased space, on 2.05 acres of land located at 3500 East Francis Street, within the Rail Industrial land use district of the California Commerce Center Specific Plan (APN: 0211-281-56); **submitted by AT&T MOBILITY.**

PART 1: BACKGROUND & ANALYSIS

AT&T MOBILITY, (herein after referred to as "Applicant") has filed an application requesting approval of a Development Plan, File No. PDEV22-046, as described in the subject of this Decision (herein after referred to as "Application" or "Project").

PROJECT SETTING: The Project site is comprised of 2.05 acres of land located at 3500 East Francis Street and is depicted in Exhibit A: Project Location Map, attached. Existing land uses, Policy Plan (general plan) and zoning designations, and specific plan land uses on and surrounding the Project site are as follows:

	Existing Land Use	Policy Plan Land Use Designation	Zoning Designation	Specific Plan Land Use Designation
Site:	Storage/Warehouse	Industrial (IND): 0.55 FAR	California Commerce Center Specific Plan	Rail Industrial
North:	Storage/Warehouse	Industrial (IND): 0.55 FAR	California Commerce Center Specific Plan	Rail Industrial
South:	Storage/Warehouse	Industrial (IND): 0.55 FAR	California Commerce Center Specific Plan	Rail Industrial
East:	Storage/Warehouse	Industrial (IND): 0.55 FAR	California Commerce Center Specific Plan	Rail Industrial
West:	Business Park	Office Commercial (OC): 0.75 FAR	California Commerce Center Specific Plan	Business Park

(1) <u>Background</u> —On September 28, 2022, the Applicant submitted an application requesting Development Plan approval to construct a stealth wireless

telecommunications facility consisting of a 67-foot-tall stealth antenna (monopine) and a 530 square-foot ancillary ground-mounted equipment enclosure on the Project site.

- (2) <u>Site Design/Layout</u> The proposed wireless telecommunications facility is located along the eastern property line, toward the rear of the existing industrial site, and adjacent to a railroad spur serving industrial properties to the north (see Exhibit B: Site Plan, attached). The equipment enclosure area contains the facility's operating equipment, which will be set back approximately 94 feet from Francis Street, and will be screened from public view by a decorative masonry block wall and landscaping (see Exhibit C: Landscape Plan, attached). The stealth antenna will measure 60 feet to the top of the antenna array and 67 feet in total height. The proposed facility will increase wireless coverage within the immediate vicinity of the Project site, as shown in Exhibit E: Propagation Map (existing and proposed coverage).
- (3) <u>Site Access/Circulation</u> The wireless telecommunications facility will be accessed from Francis Street through an existing 50-foot-wide driveway.
- (4) <u>Parking</u> The Project has provided off-street parking pursuant to the Wireless Telecommunications Facility parking standards specified in the Development Code. The Development Code requires one off-street parking space for wireless carrier personnel to access and maintain the site, which has been provided adjacent to the proposed equipment enclosure.
- (5) <u>Wireless Facility Design</u> The Applicant proposes constructing a monopine design for the telecommunications antenna (see Exhibit D: Elevations). The monopine mimics the shape and appearance of a live pine tree and uses faux branches and foliage to screen the antenna from public view. The branches and artificial foliage will extend up to seven feet above the antenna and their mounting brackets to provide a natural appearance. Branches are also required to protrude horizontally beyond the radio units and mounting brackets to screen the equipment. The radio units will be screened with "socks," or pieces of foliage designed to mask the units and the trunk (pole) will be covered in faux bark.

The facility includes a 530 square foot equipment enclosure, to be constructed of split-face concrete block, with a metal gate and mesh screen painted black. The equipment enclosure serves to protect the monopine's ground-mounted equipment, such as backup generators and equipment cabinets, from vandalism, vagrancy, or other potential nuisance activities. The facility, which will be set back approximately 94 feet from the street property line, will be surrounded by trees and shrubs.

(6) <u>Landscaping</u> — The Development Code requires wireless telecommunications facilities to be landscaped, and to be provided with appropriate screening trees and plantings. The Applicant has proposed Pinus canariensis (Canary Island Pine) and Quercus agrifolia (Coast Live Oak) as the screening tree, as they are compatible with the overall visual aesthetic of the surrounding area (see Exhibit F: Landscape Plan).

(7) <u>Signage</u> — All project signage is required to comply with sign regulations provided in Ontario Development Code Division 8.1. Prior to the issuance of a Building Permit for the installation of any new on-site signage, the Applicant is required to submit Sign Plans for Planning Department review and approval. Pursuant to Development Code requirements, an informational sign (measuring 2 feet x 2 feet), which includes the carrier's information and an emergency contact number, will be installed outside the facility enclosure.

PUBLIC NOTIFICATION: The subject application was advertised as a hearing in at least one newspaper of general circulation in the City of Ontario (the <u>Inland Valley Daily Bulletin</u> newspaper).

CORRESPONDENCE: As of the preparation of this Decision, Planning Department staff has not received any written or verbal communications from the owners of properties surrounding the project site or from the public in general, regarding the subject application.

AGENCY/DEPARTMENT REVIEWS: Each City agency/department has been provided the opportunity to review and comment on the subject application and recommend conditions of approval to be imposed upon the application. At the time of the Decision preparation, recommended conditions of approval were provided and are included with this Decision.

AlrPORT LAND USE COMPATIBILITY PLAN (ALUCP) COMPLIANCE: The California State Aeronautics Act (Public Utilities Code Section 21670 et seq.) requires that an Airport Land Use Compatibility Plan be prepared for all public use airports in the State; and requires that local land use plans and individual development proposals must be consistent with the policies set forth in the adopted Airport Land Use Compatibility Plan.

On April 19, 2011, the City Council of the City of Ontario approved and adopted the ONT ALUCP, establishing the Airport Influence Area for Ontario International Airport, which encompasses lands within parts of San Bernardino, Riverside, and Los Angeles Counties, and limits future land uses and development within the Airport Influence Area, as they relate to noise, safety, airspace protection, and overflight impacts of current and future airport activity. As the decision-making body for the Project, the Development Advisory Board has reviewed and considered the facts and information contained in the Application and supporting documentation against the ONT ALUCP compatibility factors, including [1] Safety Criteria (ONT ALUCP Table 2-2) and Safety Zones (ONT ALUCP Map 2-2), [2] Noise Criteria (ONT ALUCP Table 2-3) and Noise Impact Zones (ONT ALUCP Map 2-3), [3] Airspace protection Zones (ONT ALUCP Map 2-4), and [4] Overflight Notification Zones (ONT ALUCP Map 2-5). As a result, the Development Advisory Board, therefore, finds and determines that the Project, when implemented in conjunction with the conditions of approval, will be consistent with the policies and criteria set forth within the ONT ALUCP.

COMPLIANCE WITH THE ONTARIO PLAN: The proposed Project is consistent with the principles, goals and policies contained within the Vision, Governance, Policy Plan (general plan), and City Council Priorities components of The Ontario Plan ("TOP"). More specifically, the goals and policies of TOP that are furthered by the proposed project are as follows:

(1) City Council Goals.

- Invest in the Growth and Evolution of the City's Economy
- Operate in a Businesslike Manner
- Invest in the City's Infrastructure (Water, Streets, Sewers, Parks, Storm Drains and Public Facilities)

(2) <u>Vision</u>.

Distinctive Development:

- Commercial and Residential Development
- > Development quality that is broadly recognized as distinctive and not exclusively tied to the general suburban character typical of much of Southern California.

(3) Governance.

Decision Making:

- <u>Goal G1</u>: Sustained decision-making that consistently moves Ontario towards its Vision by using The Ontario Plan as a framework for assessing choices.
- ➤ <u>G 1-2. Long-term Benefit</u>. We require decisions to demonstrate and document how they add value to the community and support the Ontario Vision.

(4) Policy Plan (General Plan)

Land Use Element:

- Goal LU-2 Compatibility: Compatibility between a wide range of uses and a resultant urban patterns and forms.
- ➤ <u>LU-2.6 Infrastructure Compatibility</u>. We require infrastructure to be aesthetically pleasing and in context with the community character.

Community Economics Element:

- ➤ <u>CE-2.1 Development Projects</u>. We require new development and redevelopment to create unique, high-quality places that add value to the community.
- ➤ <u>CE-2.2 Development Review.</u> We require those proposing new development and redevelopment to demonstrate how their projects will create appropriately unique, functional, and sustainable places that will compete well with their competition within the region.
- ➤ <u>CE-2.4 Protection of Investment</u>. We require that new development and redevelopment protect existing investment by providing architecture and urban design of equal or greater quality.
- ➤ <u>CE-2.5 Private Maintenance</u>. We require adequate maintenance, upkeep, and investment in private property because proper maintenance on private property protects property values.

Safety Element:

- Goal S-1 Seismic & Geologic Hazards: Minimized risk of injury, loss of life, property damage, and economic and social disruption caused by earthquake-induced and other geologic hazards.
- ➤ <u>S-1.1 Implementation of Regulations and Standards</u>. We require that all new habitable structures be designed in accordance with the most recent California Building Code adopted by the City, including provisions regarding lateral forces and grading.

Community Design Element:

- Goal CD-1 Image & Identity: A dynamic, progressive city containing distinct and complete places that foster a positive sense of identity and belonging among residents, visitors, and businesses.
- ➤ <u>CD-1.3 Existing Neighborhoods</u>. We require the existing character of viable residential and non-residential neighborhoods be preserved, protected, and enhanced.
- <u>Goal CD-2 Design Quality</u>: A high level of design quality resulting in neighborhoods, public spaces, parks, and streetscapes that are attractive, safe, functional, human-scale, and distinct.
- ➤ <u>CD-2.7 Sustainability</u>. We collaborate with the development community to design and build neighborhoods, streetscapes, sites, outdoor spaces, landscaping, and buildings to reduce energy demand through solar orientation, maximum use of natural daylight, passive solar and natural ventilation, building form, mechanical and structural systems, building materials, and construction techniques.

- ➤ <u>CD-2.8 Safe Design</u>. We incorporate defensible space design into new and existing developments to ensure the maximum safe travel and visibility on pathways, corridors, and open space and at building entrances and parking areas by avoiding physically and visually isolated spaces, maintaining visibility and accessibility, and using lighting.
- ➤ <u>CD-2.9 Landscape Design</u>. We encourage durable, sustainable, and drought-tolerant landscaping materials and designs that enhance the aesthetics of structures, create and define public and private spaces, and provide shade and environmental benefits.
- ➤ <u>CD-2.12 Site and Building Signage</u>. We encourage the use of sign programs that utilize complementary materials, colors, and themes. Project signage should be designed to effectively communicate and direct users to various aspects of the development and complement the character of the structures.
- ➤ <u>CD-2.13 Entitlement Process</u>. We work collaboratively with all stakeholders to ensure a high degree of certainty in the efficient review and timely processing of all development plans and permits.
- ➤ <u>CD-3.3 Complete and Connected Network</u>. We require that pedestrian, vehicular, and bicycle circulation on both public and private property be coordinated to provide connections internally and externally to adjacent neighborhoods and properties (existing and planned) through a system of local roads and trails that promote walking and biking to nearby destinations (including existing and planned parks, commercial areas, and transit stops) and are designed to maximize safety, comfort, and aesthetics.
- ➤ <u>CD-3.6 Managed Infrastructure</u>. We collaborate with developers and property owners to facilitate development that realizes the envisioned character and functionality of the Place Type through the use of green and shared infrastructure within each Place Type.
- <u>Goal CD-5 Protection of Investment</u>: A sustained level of maintenance and improvement of properties, buildings, and infrastructure that protects the property values and encourages additional public and private investments.
- ➤ <u>CD-5.1 Maintenance of Buildings and Property</u>. We require all public and privately-owned buildings and property (including trails and easements) to be properly and consistently maintained.
- ➤ <u>CD-5.2 Maintenance of Infrastructure</u>. We require the continual maintenance of infrastructure.

HOUSING ELEMENT COMPLIANCE: The project is consistent with the Housing Element of the Policy Plan (general plan) component of The Ontario Plan, as the project site is not

one of the properties in the Housing Element Sites contained in Tables B-1 and B-2 (Housing Element Sites Inventory) of the Housing Element Technical Report.

PART 2: RECITALS

WHEREAS, the Project is exempt from CEQA pursuant to a categorical exemption (listed in CEQA Guidelines Article 19, commencing with Section 15300) and the application of that categorical exemption is not barred by one of the exceptions set forth in CEQA Guidelines Section 15300.2; and

WHEREAS, Ontario Development Code Table 2.02-1 (Review Matrix) grants the Development Advisory Board ("DAB") the responsibility and authority to review and act on the subject Application; and

WHEREAS, Ontario Development Code Table 2.02-1 (Review Matrix) grants the Development Advisory Board (hereinafter referred to as "DAB") the responsibility and authority to review and act on the subject Application; and

WHEREAS, all members of the DAB of the City of Ontario were provided the opportunity to review and comment on the Application, and no comments were received opposing the proposed development; and

WHEREAS, the Project has been reviewed for consistency with the Housing Element of the Policy Plan component of The Ontario Plan, as State Housing Element law (as prescribed in Government Code Sections 65580 through 65589.8) requires that development projects must be consistent with the Housing Element, if upon consideration of all its aspects, it is found to further the purposes, principals, goals, and policies of the Housing Element; and

WHEREAS, the Project is located within the Airport Influence Area of Ontario International Airport, which encompasses lands within parts of San Bernardino, Riverside, and Los Angeles Counties, and is subject to, and must be consistent with, the policies and criteria set forth in the Ontario International Airport Land Use Compatibility Plan (hereinafter referred to as "ONT ALUCP"), which applies only to jurisdictions within San Bernardino County, and addresses the noise, safety, airspace protection, and overflight impacts of current and future airport activity; and

WHEREAS, City of Ontario Development Code Division 2.03 (Public Hearings) prescribes the manner in which public notification shall be provided and hearing procedures to be followed, and all such notifications and procedures have been completed; and

WHEREAS, on February 22, 2023, the DAB of the City of Ontario conducted a hearing on the Application and concluded said hearing on that date; and

WHEREAS, all legal prerequisites to the adoption of this Decision have occurred.

PART 3: THE DECISION

NOW, THEREFORE, IT IS HEREBY FOUND, DETERMINED AND DECIDED by the Development Advisory Board of the City of Ontario as follows:

<u>SECTION 1</u>: <u>Environmental Determination and Findings</u>. As the decision-making body for the Project, the DAB has reviewed and considered the information contained in the administrative record for the Project, including all written and oral evidence provided during the comment period. Based upon the facts and information contained in the administrative record, including all written and oral evidence presented to the DAB, the DAB finds as follows:

- (1) The project is categorically exempt from the requirements of the California Environmental Quality Act (CEQA) pursuant to Section 15303 (Class 3, New Construction or Conversion of Small Structures) of the CEQA Guidelines, which consists of the construction and location of limited numbers of new, small facilities or structures; installation of small new equipment and facilities in small structures; and the conversion of existing small structures from one use to another where only minor modifications are made in the exterior of the structure;
- (2) The application of the categorical exemption is not barred by one of the exceptions set forth in CEQA Guidelines Section 15300.2; and
- (3) The determination of CEQA exemption reflects the independent judgment of the DAB.

<u>SECTION 2</u>: <u>Concluding Facts and Reasons</u>. Based upon the substantial evidence presented to the DAB during the above-referenced hearing and upon the facts and information set forth in Parts I (Background and Analysis) and II (Recitals), above, and the determinations set forth in Sections 1, above, the DAB hereby concludes as follows:

(1) The proposed development at the proposed location is consistent with the goals, policies, plans and exhibits of the Vision, Policy Plan (General Plan), and City Council Priorities components of The Ontario Plan. The proposed Project is located within the Industrial (0.55 FAR) land use district of the Policy Plan Land Use Map, and the Rail Industrial land use district of the California Commerce Center Specific Plan. The development standards and conditions under which the proposed Project will be constructed and maintained, is consistent with the goals, policies, plans, and exhibits of the Vision, Policy Plan (General Plan), and City Council Priorities components of The Ontario Plan; and

- (2) The proposed development is compatible with those on adjoining sites in relation to location of buildings, with particular attention to privacy, views, any physical constraint identified on the site and the characteristics of the area in which the site is located. The Project has been designed consistent with the requirements of the City of Ontario Development Code and the Rail Industrial land use designation of the California Commerce Center Specific Plan, including standards relative to the particular land use proposed (Wireless Telecom Facility), as-well-as building intensity, building and parking setbacks, building height, number of off-street parking and loading spaces, on-site and off-site landscaping, and fences, walls and obstructions; and
- (3) The proposed development will complement and/or improve upon the quality of existing development in the vicinity of the Project and the minimum safeguards necessary to protect the public health, safety and general welfare have been required of the proposed Project. The Development Advisory Board has required certain safeguards, and impose certain conditions of approval, which have been established to ensure that: [i] the purposes of the Development Code and California Commerce Center Specific Plan are maintained; [ii] the Project will not endanger the public health, safety or general welfare; [iii] the Project will not result in any significant environmental impacts; [iv] the Project will be in harmony with the area in which it is located; and [v] the Project will be in full conformity with the Vision, City Council Priorities and Policy Plan components of The Ontario Plan, and the Rail Industrial land use designation of the California Commerce Center Specific Plan; and
- (4) The proposed development is consistent with the development standards and design guidelines set forth in the Development Code, or applicable specific plan or planned unit development. The proposed Project has been reviewed for consistency with the general development standards and guidelines of the Development Code and California Commerce Center Specific Plan that are applicable to the proposed Project, including building intensity, building and parking setbacks, building height, amount of off-street parking, and parking lot dimensions, design and landscaping, onsite landscaping, and fences and walls, as-well-as those development standards and guidelines specifically related to the particular land use being proposed Wireless Telecom Facility. As a result of this review, the Development Advisory Board has determined that the Project, when implemented in conjunction with the conditions of approval, will be consistent with the development standards and guidelines described in the Development Code and California Commerce Center Specific Plan.
- <u>SECTION 3</u>: <u>Development Advisory Board Action</u>. Based on the findings and conclusions set forth in Sections 1 and 2, above, the DAB hereby APPROVES the Application subject to each and every condition set forth in the Conditions of Approval included as Attachment A of this Decision and incorporated herein by this reference.
- <u>SECTION 4</u>: <u>Indemnification</u>. The Applicant shall agree to defend, indemnify, and hold harmless, the City of Ontario or its agents, officers, and employees from any claim, action or proceeding against the City of Ontario or its agents, officers or

Development Advisory Board Decision File No. PDEV22-046 February 22, 2023

employees to attack, set aside, void or annul this approval. The City of Ontario shall promptly notify the Applicant of any such claim, action or proceeding, and the City of Ontario shall cooperate fully in the defense.

<u>SECTION 5</u>: <u>Custodian of Records</u>. The documents and materials that constitute the record of proceedings on which these findings have been based are located at the City of Ontario City Hall, 303 East "B" Street, Ontario, California 91764. The custodian for these records is the City Clerk of the City of Ontario. The records are available for inspection by any interested person, upon request.

these records is the City Clerk of the City of Ontario. The records are available for section by any interested person, upon request.

APPROVED AND ADOPTED this 22nd day of February 2023.

Development Advisory Board Chairman

Exhibit A: PROJECT LOCATION MAP

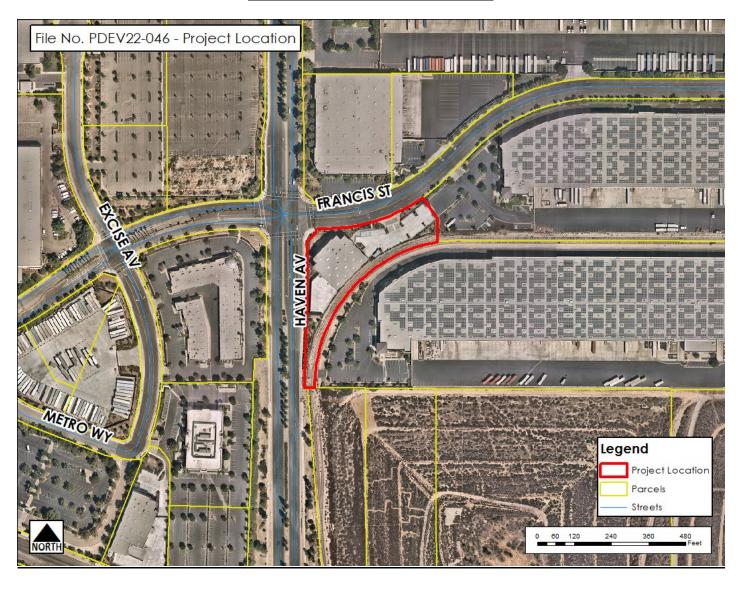


Exhibit B: SITE PLAN



Exhibit C: Landscape Plan


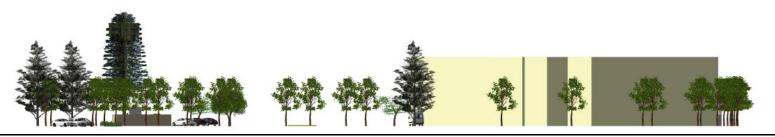


Exhibit D: ELEVATIONS



South Elevation



North Elevation



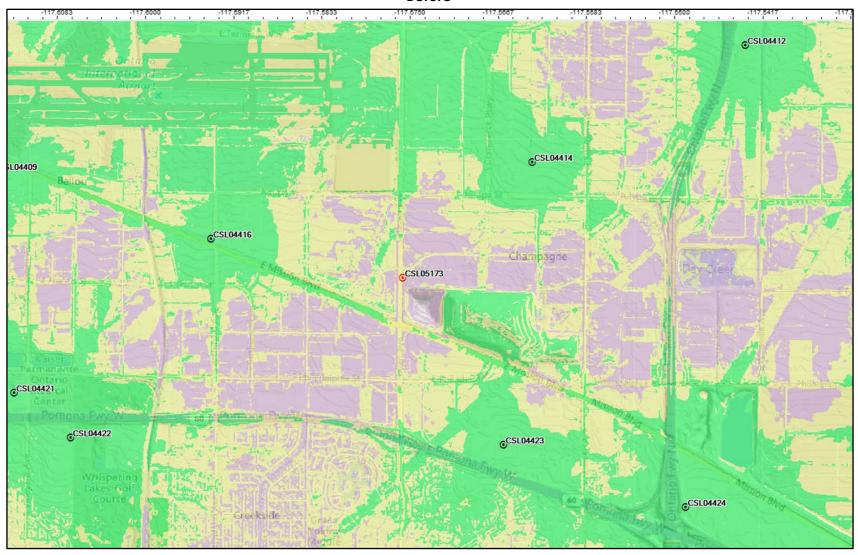
West Elevation



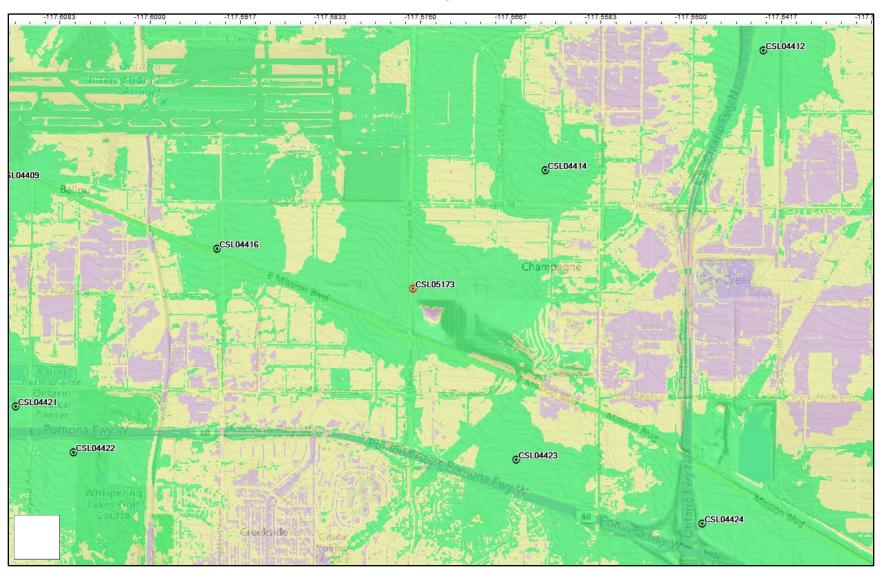
View Looking Southeast

Exhibit E: Propagation Map

Before



After



Attachment A: Conditions of Approval

(Conditions of Approval follow this page)



LAND DEVELOPMENT DIVISION CONDITIONS OF APPROVAL

303 East B Street, Ontario, California 91764 Phone: 909.395.2036 / Fax: 909.395.2420

Date Prepared: 1/24/2023

File No: PDEV22-046

Project Description: A Development Plan to construct a wireless communications facility with a stealth, 67-foot-tall mono-pine antenna and ancillary ground-mounted equipment, on approximately 530 square feet of leased space on a 2.05-acre property located at 3500 East Francis Street, within the Rail Industrial land use designation of the California Commerce Center Specific Plan (APN: 0211-281-56); **submitted by AT&T MOBILITY.**

Prepared By: Robert Morales, Assistant Planner

<u>Phone</u>: 909.395.2432 (direct) <u>Email</u>: Rmorales@ontarioca.gov

The Planning Department, Land Development Section, conditions of approval applicable to the above-described Project, are listed below. The Project shall comply with each condition of approval listed below:

- **1.0 Standard Conditions of Approval.** The Project shall comply with the *Standard Conditions* for New Development, adopted by City Council Resolution No. 2017-027 on April 18, 2017. A copy of the *Standard Conditions* for New Development may be obtained from the Planning Department or City Clerk/Records Management Department.
- **2.0 Special Conditions of Approval.** In addition to the *Standard Conditions for New Development* identified in condition no. 1.0, above, the Project shall comply with the following special conditions of approval:

2.1 <u>Time Limits</u>.

- (a) Development Plan approval shall become null and void 2 years following the effective date of application approval, unless a building permit is issued and construction is commenced, and diligently pursued toward completion, or a time extension has been approved by the Planning Director. This condition does not supersede any individual time limits specified herein, or any other departmental conditions of approval applicable to the Project, for the performance of specific conditions or improvements.
- **2.2** <u>General Requirements.</u> The Project shall comply with the following general requirements:
- (a) All construction documentation shall be coordinated for consistency, including, but not limited to, architectural, structural, mechanical, electrical, plumbing, landscape and irrigation, grading, utility and street improvement plans. All such plans shall be consistent with the approved entitlement plans on file with the Planning Department.

- **(b)** The project site shall be developed in conformance with the approved plans on file with the City. Any variation from the approved plans must be reviewed and approved by the Planning Department prior to building permit issuance.
- **(c)** The herein-listed conditions of approval from all City departments shall be included in the construction plan set for project, which shall be maintained on site during project construction.

2.3 Landscaping.

- (a) The Project shall provide and continuously maintain landscaping and irrigation systems in compliance with the provisions of Ontario Development Code Division 6.05 (Landscaping).
- **(b)** Comply with the conditions of approval of the Planning Department; Landscape Planning Division.
- **2.4** <u>Walls and Fences</u>. All Project walls and fences shall comply with the requirements of Ontario Development Code Division 6.02 (Walls, Fences and Obstructions).

2.5 Parking, Circulation and Access.

(a) The Project shall comply with the applicable off-street parking, loading and lighting requirements of City of Ontario Development Code Division 6.03 (Off-Street Parking and Loading).

2.6 Site Lighting.

- (a) All off-street parking facilities shall be provided with nighttime security lighting pursuant to Ontario Municipal Code Section 4-11.08 (Special Residential Building Provisions) and Section 4-11.09 (Special Commercial/Industrial Building Provisions), designed to confine emitted light to the parking areas. Parking facilities shall be lighted from sunset until sunrise, daily, and shall be operated by a photocell switch.
- **(b)** Unless intended as part of a master lighting program, no operation, activity, or lighting fixture shall create illumination on any adjacent property.

2.7 Mechanical and Rooftop Equipment.

- (a) All exterior roof-mounted mechanical, heating and air conditioning equipment, and all appurtenances thereto, shall be completely screened from public view by parapet walls or roof screens that are architecturally treated so as to be consistent with the building architecture.
- **2.8** <u>Security Standards</u>. The Project shall comply with all applicable requirements of Ontario Municipal Code Title 4 (Public Safety), Chapter 11 (Security Standards for Buildings).

2.9 Signs.

- (a) All Project signage shall comply with the requirements of Ontario Development Code Division 8.1 (Sign Regulations).
- **2.10** <u>Sound Attenuation</u>. The Project shall be constructed and operated in a manner so as not to exceed the maximum interior and exterior noised levels set forth in Ontario Municipal Code Title 5 (Public Welfare, Morals, and Conduct), Chapter 29 (Noise).

2.11 Environmental Requirements.

- (a) If human remains are found during project grading/excavation/construction activities, the area shall not be disturbed until any required investigation is completed by the County Coroner and Native American consultation has been completed (if deemed applicable).
- **(b)** If any archeological or paleontological resources are found during project grading/excavation/construction, the area shall not be disturbed until the significance of the resource is determined. If determined to be significant, the resource shall be recovered by a qualified archeologist or paleontologist consistent with current standards and guidelines, or other appropriate measures implemented.
- **2.12** <u>Indemnification</u>. The applicant shall agree to defend, indemnify and hold harmless, the City of Ontario or its agents, officers, and employees from any claim, action or proceeding against the City of Ontario or its agents, officers or employees to attack, set aside, void or annul any approval of the City of Ontario, whether by its City Council, Planning Commission or other authorized board or officer. The City of Ontario shall promptly notify the applicant of any such claim, action or proceeding, and the City of Ontario shall cooperate fully in the defense.

2.13 Additional Fees.

- ("NOE") filing fee shall be provided to the Planning Department. The fee shall be paid by check, made payable to the "Clerk of the Board of Supervisors", which shall be forwarded to the San Bernardino County Clerk of the Board of Supervisors, along with all applicable environmental forms/notices, pursuant to the requirements of the California Environmental Quality Act ("CEQA"). The filing of a NOE is voluntary; however, failure to provide said fee within the time specified will result in the extension of the statute of limitations for the filing of a CEQA lawsuit from 30 days to 180 days.
- **(b)** After the Project's entitlement approval, and prior to issuance of final building permits, the Planning Department's <u>Plan Check</u> and <u>Inspection</u> fees shall be paid at the rate established by resolution of the City Council.

2.14 Additional Requirements.

- (a) The branch count shall be a minimum of 3 branches per lineal FT of trunk height. Branches shall be randomly dispersed and of differing lengths to provide a natural appearance.
- **(b)** Simulated bark shall extend the entire length of the pole (trunk), or the branch count shall be increased so that the pole is not visible.

Planning Department – Land Development Division Conditions of Approval File No.: PDEV22-046

- **(c)** Branches and foliage shall extend beyond an antenna array a minimum of 2 FT horizontally and 7 FT vertically, in order to adequately camouflage the array, antennas and bracketry. In addition, antennas and supporting bracketry shall be wrapped in artificial pine foliage.
- (d) The size and spread of antenna arrays shall be the minimum necessary to ensure that they are adequately camouflaged.
- **(e)** A minimum of 2 live pine trees shall be planted for each proposed monopine, which shall have the same growth habit as the pine tree being simulated by the monopine and shall be in scale with the height of the monopine. The pine trees may be planted adjacent to the proposed monopine, or elsewhere on the site as deemed appropriate by the Planning Director.

CITY OF ONTARIO LANDSCAPE PLANNING DIVISION

303 East "B" Street, Ontario, CA 91764

PRELIMINARY PLAN CORRECTIONS

Sign Off	
Ricardo Diaz Gulierrez, Associate Landscape Planner	01/05/2023
Ricardo Diaz Gutierrez, Associate Landscape Planner	Date
Phone:	

	wer's Name:	Phone:			
Rica	rdo Diaz, Associate Landscape Planner	(909) 395-2237			
D.A.B	D.A.B. File No.: Case Planner:				
PDE	V22-46	Robert Morales			
Proje	ct Name and Location:				
_	Cell Site				
3500 E Francis St.					
Applicant/Representative:					
	AT&T Wireless				
1452 Edinger Ave, 3 rd Floor					
Tustin, CA 92780					
	A Preliminary Plan (12/07/2022) meets the Standard Conditions for New Development. Plans are approved with the consideration that the following conditions below be met upon submittal of the landscape construction documents.				
	A Preliminary Plan () has not been approved. Corrections noted below are required before Preliminary Landscape Plan approval.				
A RESPONSE SHEET IS REQUIRED WITH RESUBMITTAL OR PLANS WILL BE RETURNED AS					

- 1. Replacement and mitigation for removed trees shall equal the trunk diameter of heritage trees removed per the Development Code Tree Preservation Policy and Protection Measures, section 6.05.020.
- 2. Add rootball anchor detail for trees sized 36" box or bigger.
- 3. Add note: Replace dead or missing plant material, damaged by construction or neglect.
- 4. After a project's entitlement approval, the applicant shall pay all applicable fees at a rate established by the resolution of the City Council.
- 5. Landscape construction plans with building permit number for plan check may be emailed to: landscapeplancheck@ontarioca.gov

END

AIRPORT LAND USE COMPATIBILITY PLANNING CONSISTENCY DETERMINATION REPORT



Project File No.:	PDEV22-046			Reviewed By:
Address:	3500 East Francis Street		Lorena Mejia	
APN:	0211-281-56			Contact Info:
Existing Land Use:	Industrial		909-395-2276	
	D 1 . D1	(5 PT) 11		Project Planner:
Proposed Land Use:	Development Plan	n to construct a 65 FT tall mono-pine		Luis Batres
Site Acreage:	2.05	Proposed Structure Heigl	ht: 65 FT	Date: 1/24/2023
ONT-IAC Projec	t Review: N/	A		CD No.: 2022-046
Airport Influence	Area: ON	NT		PALU No.: N/A
TI	ne project is	impacted by the followi	ing ONT ALUCP Compa	tibility Zones:
Safe		Noise Impact	Airspace Protection	Overflight Notification
Zone 1		75+ dB CNEL	High Terrain Zone	Avigation Easement
Zone 1A		70 - 75 dB CNEL	FAA Notification Surfaces	Dedication Recorded Overflight
Zone 2		OF 70 dD CNEL	Airspace Obstruction	Notification
H		65 - 70 dB CNEL	Surfaces	Real Estate Transaction Disclosure
Zone 3		√ 60 - 65 dB CNEL	Airspace Avigation	Disclosure
Zone 4			Easement Area	
Zone 5			Allowable Height: 200 FT +	
	The projec	t is impacted by the foll	owing Chino ALUCP Sa	fety Zones:
Zone 1	Zon	e 2 Zone 3	Zone 4 Zone	Zone 6
Allowable Heig	jht:			
		CONSISTENCY	DETERMINATION	
This proposed Dr	ainst in O			
This proposed Pr	oject is. Exer	mpt from the ALUCP Cons	sistent OConsistent with Cor	nditions
The proposed project is located within the Airport Influence Area of Ontario International Airport (ONT) was evaluated and found to be consistent with the policies and criteria of the Airport Land Use Compatibility Plan (ALUCP) for ONT.				
The project applicant is required to file a FAA Form 7460-1 due to potential electronic interference to aircraft in flight and receive a determination of "No Hazard" from FAA prior to project approval.				
Airport Planner S	Signature:	Lanur	Yejie	



CITY OF ONTARIO MEMORANDUM



DATE: January 11, 2023

TO: Trevor Rivero, Engineering Department
CC: Robert Morales, Planning Department
FROM: Eric Woosley, Utilities Engineering Division

SUBJECT: DPR #2 - Utilties Engineering Conditions of Approval (#8900)

PROJECT NO.: PDEV22-046

BRIEF DESCRIPTION

A Development Plan to construct a wireless communications facility with a stealth, 65-foot mono-pine antenna and ancillary ground-mounted equipment, on approximately 530 square feet leased space on a 2.05-acre property located at 3500 East Francis Street, within the Rail Industrial land use designation of the California Commerce Center Specific Plan. (APN(s): 0211-281-56).

OMUC UTILITIES ENGINEERING DIVISION CONDITIONS OF APPROVAL

CONDITIONS OF APPROVAL: The Ontario Municipal Utilities Company (OMUC) Utilities Engineering Division recommends this application for approval subject to the Conditions of Approval outlined below and compliance with the City's Design Development Guidelines, Specifications Design Criteria, and City Standards. The Applicant shall be responsible for the compliance with and the completion of all the following applicable Conditions of Approval prior to the following milestones and subject to compliance with City's Design Development Guidelines, Specifications Design Criteria, and City Standards:

General Conditions:

 Standard Conditions of Approval: Project shall comply with the requirements set forth in the Amendment to the Standard Conditions of Approval for New Development Projects adopted by the City Council (Resolution No. 2017-027) on April 18, 2017, or as amended or superseded by Council Resolution; as well as project-specific conditions/requirements as outlined below.



CITY OF ONTARIO MEMORANDUM

TO: Andrew Arellano, Administrative Intern

Planning Department

FROM: Paul Ehrman, Sr. Deputy Fire Chief/Fire Marshal

Fire Department

DATE: October 6, 2022

SUBJECT: PDEV22-046 - A Development Plan to construct a wireless communications

facility with a stealth, 65-foot-tall mono-pine antenna and ancillary ground-mounted equipment, on approximately 530 square feet of leased space on a 2.05 acre property located at 3500 East Francis Street, within the Rail

Industrial land use designation of the California Commerce Center Specific

Plan (APN: 0211-281-56-0000).

☐ The plan does adequately address the departmental concerns at this time.

⊠ Report below.

CONDITIONS OF APPROVAL:

- 8. Hand-portable fire extinguishers are required to be installed <u>PRIOR</u> to occupancy. Contact the Bureau of Fire Prevention Bureau during the latter stages of construction to determine the exact number, type and placement required per Ontario Fire Department Standard #C-001. (Available upon request from the Fire Department or on the internet at https://www.ontarioca.gov/Fire/Prevention, under Fire Extinguishing Systems Standards Files.)
- 9. "No Parking/Fire Lane" signs and /or Red Painted Curbs with lettering are required to be installed in interior access roadways, in locations where vehicle parking would encroach on the 24-foot clear width requirement per Ontario Fire Department. Install per Ontario Fire Department Standards #B-001 and #B-004. (Available upon request from the Fire Department or on the internet at https://www.ontarioca.gov/Fire/Prevention, under Fire Department Access Standards Files.)
- 10. Approved numbers or addresses shall be placed on all new and existing buildings in such a position as to be plainly visible and legible from the street or road fronting the property.

Multi-tenant or building projects shall have addresses and/or suite numbers provided on the rear of the building. Said numbers shall contrast with their background. (See Section 9-1 6.06 Street Naming and Street Address Numbering of the Ontario Municipal Code and Ontario Fire Department Standards #H-003 and #H-002, on the internet at https://www.ontarioca.gov/Fire/Prevention, under Development Standards Files.)

- 21. The developer/general contractor is to be responsible for reasonable periodic cleanup of the development during construction to avoid hazardous accumulations of combustible trash and debris both on and off the site.
- 28. The developer shall transmit a copy of these requirements to his on-site contractor to foster a mutual understanding between on-site personnel and the Fire Marshal's office. It is highly recommended that the developer and fire protection designer obtain a copy of the Ontario Fire Department Fire Protection System Information Checklist to aid in system design. Development Advisory Board comments are to be included on the construction drawing.

ADDITIONAL COMMENTS:

If the equipment cabinets are to contain any stationary storage battery systems, said systems shall comply with section 608 of the 2019 California Fire Code

For copies of Ontario Fire Department Standards please access the City of Ontario web site at www.ontarioca.gov/Fire/Prevention.



DEVELOPMENT ADVISORY BOARD DECISION

February 22, 2023

303 East B Street, Ontario, California 91764 Phone: 909.395.2036 / Fax: 909.395.2420

DECISION NO.: [insert #]

FILE NO.: PMTT22-015 and PDEV22-024

DESCRIPTION: A hearing to consider Tentative Parcel Map No. 20554 (File No. PMTT22-015), subdividing 0.11-acre of land into one lot for condominium purposes, and a Development Plan (File No. PDEV22-024) for the construction of three townhomes units located at 213 North Fern Avenue, within the MU-1/LUA-3 (Downtown Mixed Use/Holt Boulevard) zoning district; (APN: 1048-572-06) **submitted by HDC Construction. Planning Commission action is required.**

PART 1: BACKGROUND & ANALYSIS

HDC CONSTRUCTION, (herein after referred to as "Applicant") has filed an application requesting approval of Tentative Parcel Map No. 20554, File No. PMTT22-015, and a Development Plan, File No. PDEV22-024, as described in the subject of this Decision (herein after referred to as "Application" or "Project").

PROJECT SETTING: The Project site is comprised of 0.11-acre of land located at the southwest corner of Fern Avenue and a public alley, at 213 North Fern Avenue, and is depicted in Exhibit A: Project Location Map, attached. Existing land uses, Policy Plan (general plan) and zoning designations on and surrounding the Project site are as follows:

	Existing Land Use	Policy Plan Land Use Designation	Zoning Designation
Site:	Vacant	Mixed Use	MU-1/LUA-3 (Downtown Mixed Use/Holt Boulevard)
North:	Multiple-Family Residential	Mixed Use	MU-1/LUA-3 (Downtown Mixed Use/Holt Boulevard)
South:	Single-Family Residential	Mixed Use	MU-1/LUA-3 (Downtown Mixed Use/Holt Boulevard)
East:	Parking Lot/ Multiple-Family Residential	Mixed Use	MU-1/LUA-3 (Downtown Mixed Use/Holt Boulevard)
West:	Multiple-Family Residential	Mixed Use	MU-1/LUA-3 (Downtown Mixed Use/Holt Boulevard)

PROJECT ANALYSIS:

- (1) <u>Background</u> The Project site is located within the MU-1/LUA-3 (Downtown Mixed Use/Holt Boulevard) zoning district, requiring the preparation and approval of a Planned Unit Development ("PUD") to establish the development standards, design guidelines, and infrastructure requirements for the site. The Applicant filed a PUD (213 N. Fern Avenue), File No. PUD22-003, concurrently with the subject Tentative Parcel Map and Development Plan applications. Final approval of the Tentative Parcel Map and Development Plan is contingent upon the City Council adoption of the PUD for the Project site.
- (2) <u>Tentative Parcel Map No. 20554 (File No. PMTT22-015)</u> Proposed Tentative Parcel Map No. 20554 will subdivide the Project site into one lot for condominium purposes, to facilitate the construction and possible future sale of three attached townhouse condominium units. The proposed map will be required to provide Covenants, Conditions, and Restrictions ("CC&R's"), which will establish the rules, regulations, rights, and responsibilities of the property owner's association and condominium unit owners.

(3) Development Plan (File No. PDEV22-024)

- (a) <u>Site Design/Building Layout</u> The Project site is 4,792 square feet (0.11-acre) in area, with a depth of 70 feet and lot width of 45 feet. The Project proposes the development of three attached condominium units, at a density of 27.27 dwelling units per acre. The alley loaded two-story building is positioned in an east-west configuration, designed with garage access off an alley. The 2-story building will have an overall height of 26 feet. Unit A, at the east end of the building, has been designed with the front entry facing Fern Avenue; Units B and C have access from the south side of the building, along a landscaped pedestrian pathway. The units range from 1,406 square feet to 1,430 square feet in area and contain 3 bedrooms and 3 bathrooms. The first-floor plan consists of a 2-car garage, laundry room, one bedroom and one bathroom. Two bedrooms, 2 bathrooms, a private balcony, kitchen, and main living area on the second floor. North facing private balconies are located over the garages. Each unit contains a trash enclosure with a decorative iron gate and direct access to the alley.
- (b) <u>Site Access/Circulation</u> Vehicular access to the site is provided by means of a 20-foot-wide alley to the north extending west from Fern Avenue and aligning with Vesta Street further west. Pedestrian access to the site is taken from Fern Avenue via a 5-foot-wide paved pathway along the southern portion of the Project site.
- (c) <u>Parking</u> Consistent with the PUD, the Project utilizes a combination of on-site and adjacent on-street parking. All required resident parking will be provided on-site, within the enclosed garages, while required guest parking will be provided on-street, along Fern Avenue and B Street. As demonstrated in the Parking Summary table, below, the Project provides the required number of parking spaces.

Parking Summary Table				
Type of Use	Parking Ratio	Spaces Required	Spaces Provided	
Two or more Bedroom Unit	2.0 parking spaces per unit (at least on covered)	6	6	
Guest	1 parking space per 5 units	1	1	
TOTAL		7	7	

- (d) <u>Architecture</u> The architectural style proposed for the Project is a modern Mediterranean style that is exemplified by the use of a combination of hipped and gable clay tile roofs, smooth stucco siding, arched openings, recessed windows and doors, decorative iron work and wood trim details. Hung style windows are placed in a single or double pattern throughout the Project. Building projections on the east elevation and a one-story covered entryway enhance the street-facing east elevation. Second story, cantilevered projections on the remaining elevations are enhanced with windows, recessed niches, decorative brackets, and ironwork.
- (e) <u>Landscaping</u> Perimeter landscaping is provided in the front, side, and rear yards. The conceptual landscape plan has been designed to utilize California native trees and drought tolerant planting materials. Planters and pocket vines provide additional landscaping throughout the Project site. The parkway along the Project frontage will be landscaped with a new street tree (island oak) and groundcover.
- (f) <u>Open Space</u> Private open space is provided by second floor balconies in each residential unit. Balconies are 30 square feet each and are a minimum of 5 feet in any direction. The required common open area is dispersed throughout the Project site in the form of passive landscaped areas.

PUBLIC NOTIFICATION: Public notification is not required, as the Development Advisory Board is acting in its capacity as an advisory body to the Planning Commission. Public notification is required prior to the Planning Commission hearing on the Project.

CORRESPONDENCE: As of the preparation of this Decision, Planning Department staff has not received any written or verbal communications from the owners of properties surrounding the Project site or from the public in general, regarding the subject application.

AGENCY/DEPARTMENT REVIEWS: Each City agency/department has been provided the opportunity to review and comment on the subject application and recommend conditions of approval to be imposed upon the application. At the time of the Decision preparation, recommended conditions of approval were provided and are included with this Decision.

AIRPORT LAND USE COMPATIBILITY PLAN (ALUCP) COMPLIANCE: The California State Aeronautics Act (Public Utilities Code Section 21670 et seq.) requires that an Airport

Land Use Compatibility Plan be prepared for all public use airports in the State; and requires that local land use plans and individual development proposals must be consistent with the policies set forth in the adopted Airport Land Use Compatibility Plan.

On April 19, 2011, the City Council of the City of Ontario approved and adopted the ONT ALUCP, establishing the Airport Influence Area for Ontario International Airport, which encompasses lands within parts of San Bernardino, Riverside, and Los Angeles Counties, and limits future land uses and development within the Airport Influence Area, as they relate to noise, safety, airspace protection, and overflight impacts of current and future airport activity. As the recommending body for the Project, the Development Advisory Board has reviewed and considered the facts and information contained in the Application and supporting documentation against the ONT ALUCP compatibility factors, including [1] Safety Criteria (ONT ALUCP Table 2-2) and Safety Zones (ONT ALUCP Map 2-2), [2] Noise Criteria (ONT ALUCP Table 2-3) and Noise Impact Zones (ONT ALUCP Map 2-3), [3] Airspace protection Zones (ONT ALUCP Map 2-4), and [4] Overflight Notification Zones (ONT ALUCP Map 2-5). As a result, the Development Advisory Board, therefore, finds and determines that the Project, when implemented in conjunction with the conditions of approval, will be consistent with the policies and criteria set forth within the ONT ALUCP.

COMPLIANCE WITH THE ONTARIO PLAN: The proposed Project is consistent with the principles, goals and policies contained within the Vision, Governance, Policy Plan (general plan), and City Council Priorities components of The Ontario Plan ("TOP"). More specifically, the goals and policies of TOP that are furthered by the proposed Project are as follows:

(1) City Council Goals.

- Invest in the Growth and Evolution of the City's Economy
- Operate in a Businesslike Manner
- Focus Resources in Ontario's Commercial and Residential Neighborhoods
- Invest in the City's Infrastructure (Water, Streets, Sewers, Parks, Storm Drains and Public Facilities)
- Ensure the Development of a Well Planned, Balanced, and Self-Sustaining Community in the New Model Colony

(2) <u>Vision</u>.

Distinctive Development:

- Commercial and Residential Development
- > Development quality that is broadly recognized as distinctive and not exclusively tied to the general suburban character typical of much of Southern California.
- (3) Governance.

Decision Making:

- Goal G1: Sustained decision-making that consistently moves Ontario towards its Vision by using The Ontario Plan as a framework for assessing choices.
- ➤ <u>G 1-2. Long-term Benefit</u>. We require decisions to demonstrate and document how they add value to the community and support the Ontario Vision.

(4) <u>Policy Plan (General Plan)</u>

Land Use Element:

- <u>Goal LU-1 Balance</u>: A community that has a spectrum of housing types and price ranges that match the jobs in the City and that make it possible for people to live and work in Ontario and maintain a quality of life.
- ➤ <u>LU-1.1 Strategic Growth</u>. We concentrate growth in strategic locations that help create place and identity, maximize available and planned infrastructure, foster the development of transit, and support the expansion of the active and multimodal transportation networks throughout the City.
- ➤ <u>LU-1.6 Complete Community</u>. We incorporate a variety of land uses and building types in our land use planning efforts that result in a complete community where residents at all stages of life, employers, workers, and visitors have a wide spectrum of choices of where they can live, work, shop and recreate within Ontario.
- Goal LU-2 Compatibility: Compatibility between a wide range of uses and a resultant urban patterns and forms.
- ➤ <u>LU-2.6 Infrastructure Compatibility</u>. We require infrastructure to be aesthetically pleasing and in context with the community character.

Housing Element:

- Goal H-2 Housing Supply & Diversity: Diversity of types of quality housing that are affordable to a range of household income levels, accommodate changing demographics, and support and reinforce the economic sustainability of Ontario.
- ➤ <u>H-2.5 Housing Design</u>. We require architectural excellence through adherence to City design guidelines, thoughtful site planning, environmentally sustainable practices, and other best practices.
- <u>Goal H-5 Special Needs</u>: A full range of housing types and community services that meet the special housing needs for all individuals and families in Ontario, regardless of income level, age, or other status.

Community Economics Element:

- Goal CE-1 Complete Community: A complete community that provides for all incomes and stages of life.
- ➤ <u>CE-1.6 Diversity of Housing</u>. We collaborate with residents, housing providers, and the development community to provide housing opportunities for every stage of life; we plan for a variety of housing types and price points to encourage the development of housing supportive of our efforts to attract business in growing sectors of the community while being respectful of existing viable uses.
- Goal CE-2 Placemaking: A City of distinctive neighborhoods, districts, corridors, and centers where people choose to be.
- ➤ <u>CE-2.1 Development Projects</u>. We require new development and redevelopment to create unique, high-quality places that add value to the community.
- ➤ <u>CE-2.2 Development Review.</u> We require those proposing new development and redevelopment to demonstrate how their projects will create appropriately unique, functional, and sustainable places that will compete well with their competition within the region.
- ➤ <u>CE-2.4 Protection of Investment</u>. We require that new development and redevelopment protect existing investment by providing architecture and urban design of equal or greater quality.
- ➤ <u>CE-2.5 Private Maintenance</u>. We require adequate maintenance, upkeep, and investment in private property because proper maintenance on private property protects property values.

Safety Element:

- Goal S-1 Seismic & Geologic Hazards: Minimized risk of injury, loss of life, property damage, and economic and social disruption caused by earthquake-induced and other geologic hazards.
- ➤ <u>S-1.1 Implementation of Regulations and Standards</u>. We require that all new habitable structures be designed in accordance with the most recent California Building Code adopted by the City, including provisions regarding lateral forces and grading.

Community Design Element:

• <u>Goal CD-1 Image & Identity</u>: A dynamic, progressive city containing distinct and complete places that foster a positive sense of identity and belonging among residents, visitors, and businesses.

- ➤ <u>CD-1.1 City Identity.</u> We take actions that are consistent with the City being a leading urban center in Southern California while recognizing, enhancing, and preserving the character of our existing viable neighborhoods.
- ➤ <u>CD-1.3 Existing Neighborhoods</u>. We require the existing character of viable residential and non-residential neighborhoods be preserved, protected, and enhanced.
- <u>Goal CD-2 Design Quality</u>: A high level of design quality resulting in neighborhoods, public spaces, parks, and streetscapes that are attractive, safe, functional, human-scale, and distinct.
- ➤ <u>CD-2.1 Quality Building Design and Architecture</u>. We encourage all development projects to convey visual interest and character through:
- Building volume, massing, and height to provide context-appropriate scale and proportion;
- A true architectural style which is carried out in plan, section, and elevation through all aspects of the building and site design and appropriate for its setting; and
- Exterior building materials that are articulated, high quality, durable, and appropriate for the architectural style.
- ➤ <u>CD-2.7 Sustainability</u>. We collaborate with the development community to design and build neighborhoods, streetscapes, sites, outdoor spaces, landscaping, and buildings to reduce energy demand through solar orientation, maximum use of natural daylight, passive solar and natural ventilation, building form, mechanical and structural systems, building materials, and construction techniques.
- ➤ <u>CD-2.8 Safe Design</u>. We incorporate defensible space design into new and existing developments to ensure the maximum safe travel and visibility on pathways, corridors, and open space and at building entrances and parking areas by avoiding physically and visually isolated spaces, maintaining visibility and accessibility, and using lighting.
- ➤ <u>CD-2.9 Landscape Design</u>. We encourage durable, sustainable, and drought-tolerant landscaping materials and designs that enhance the aesthetics of structures, create and define public and private spaces, and provide shade and environmental benefits.
- ➤ <u>CD-2.10 Parking Areas</u>. We require all development, including single-family residential, to minimize the visual impact of surface, structured, and garage parking areas visible from the public realm in an aesthetically pleasing, safe and environmentally sensitive manner. Examples include:

- Surface parking: Shade trees, pervious surfaces, urban run-off capture and infiltration, and pedestrian paths to guide users through the parking field;
- Structured parking: facade articulation, screening, appropriate lighting, and landscaping; and
- Garage parking: providing access to single-family residential garages through alley access, recessing garages from the frontage to emphasize front doors or active living spaces.
- ➤ <u>CD-2.11 Entry Statements</u>. We encourage the inclusion of amenities, signage, and landscaping at the entry to neighborhoods, commercial centers, mixed use areas, industrial developments, and public places that reinforce them as uniquely identifiable places.
- ➤ <u>CD-2.12 Site and Building Signage</u>. We encourage the use of sign programs that utilize complementary materials, colors, and themes. Project signage should be designed to effectively communicate and direct users to various aspects of the development and complement the character of the structures.
- ➤ <u>CD-2.13 Entitlement Process</u>. We work collaboratively with all stakeholders to ensure a high degree of certainty in the efficient review and timely processing of all development plans and permits.
- Goal CD-3 Urban, Mixed Use, and Transit-Oriented Place Types: Vibrant urban environments that are organized around intense buildings, pedestrian and transit areas, public plazas, and linkages between and within developments that are conveniently located, visually appealing and safe during all hours.
- ➤ <u>CD-3.2 Comfortable, Human-Scale Public Realm.</u> We require that public spaces, including streets, parks, and plazas on both public and private property be designed to maximize safety, comfort and aesthetics and connect to the citywide pedestrian, vehicular, and bicycle networks.
- ➤ <u>CD-3.3 Complete and Connected Network</u>. We require that pedestrian, vehicular, and bicycle circulation on both public and private property be coordinated to provide connections internally and externally to adjacent neighborhoods and properties (existing and planned) through a system of local roads and trails that promote walking and biking to nearby destinations (including existing and planned parks, commercial areas, and transit stops) and are designed to maximize safety, comfort, and aesthetics.
- ➤ <u>CD-3.4 Context-Aware and Appropriate Design</u>. We require appropriate building and site design that complements existing development, respects the intent and identity of the Place Type, and provides appropriate transitions and connections between adjacent uses to ensure compatibility of scale, maintain an appropriate level of privacy for each use, and minimize potential conflicts.

- ➤ <u>CD-3.5 Active Frontages</u>. We create lively pedestrian streetscapes by requiring primary building, business, and residential entrances, outdoor dining, and storefronts be located on ground floors adjacent to sidewalks or public spaces and designed to maximize safety, comfort, aesthetics, and the intended functionality (as defined by the Place Type).
- ➤ <u>CD-3.6 Managed Infrastructure</u>. We collaborate with developers and property owners to facilitate development that realizes the envisioned character and functionality of the Place Type through the use of green and shared infrastructure within each Place Type.
- <u>Goal CD-5 Protection of Investment</u>: A sustained level of maintenance and improvement of properties, buildings, and infrastructure that protects the property values and encourages additional public and private investments.
- ➤ <u>CD-5.1 Maintenance of Buildings and Property</u>. We require all public and privately-owned buildings and property (including trails and easements) to be properly and consistently maintained.
- > <u>CD-5.2 Maintenance of Infrastructure</u>. We require the continual maintenance of infrastructure.

HOUSING ELEMENT COMPLIANCE: The Project is consistent with the Housing Element of the Policy Plan (general plan) component of The Ontario Plan, as the Project site is not one of the properties in the Housing Element Sites contained in Tables B-1 and B-2 (Housing Element Sites Inventory) of the Housing Element Technical Report.

PART 2: RECITALS

WHEREAS, the Application is a Project pursuant to the California Environmental Quality Act (Public Resources Code Section 21000 et seq.) ("CEQA") and an initial study has been prepared to determine possible environmental impacts; and

WHEREAS, the Project is exempt from CEQA pursuant to a categorical exemption (listed in CEQA Guidelines Article 19, commencing with Section 15300) and the application of that categorical exemption is not barred by one of the exceptions set forth in CEQA Guidelines Section 15300.2; and

WHEREAS, Ontario Development Code Table 2.02-1 (Review Matrix) grants the Development Advisory Board ("DAB") the responsibility and authority to review and make recommendation to the Planning Commission on the subject Application; and

WHEREAS, all members of the DAB of the City of Ontario were provided the opportunity to review and comment on the Application, and no comments were received opposing the proposed development; and

WHEREAS, the Project has been reviewed for consistency with the Housing Element of the Policy Plan component of The Ontario Plan, as State Housing Element law (as prescribed in Government Code Sections 65580 through 65589.8) requires that development projects must be consistent with the Housing Element, if upon consideration of all its aspects, it is found to further the purposes, principals, goals, and policies of the Housing Element; and

WHEREAS, the Project is located within the Airport Influence Area of Ontario International Airport, which encompasses lands within parts of San Bernardino, Riverside, and Los Angeles Counties, and is subject to, and must be consistent with, the policies and criteria set forth in the Ontario International Airport Land Use Compatibility Plan (hereinafter referred to as "ONT ALUCP"), which applies only to jurisdictions within San Bernardino County, and addresses the noise, safety, airspace protection, and overflight impacts of current and future airport activity; and

WHEREAS, City of Ontario Development Code Division 2.03 (Public Hearings) prescribes the manner in which public notification shall be provided and hearing procedures to be followed, and all such notifications and procedures have been completed; and

WHEREAS, on February 22, 2023, the DAB of the City of Ontario conducted a hearing on the Application and concluded said hearing on that date; and

WHEREAS, all legal prerequisites to the adoption of this Decision have occurred.

PART 3: THE DECISION

NOW, THEREFORE, IT IS HEREBY FOUND, DETERMINED AND DECIDED by the Development Advisory Board of the City of Ontario as follows:

<u>SECTION 1</u>: <u>Environmental Determination and Findings</u>. As the recommending body for the Project, the DAB has reviewed and considered the information contained the administrative record for the Project, including all written and oral evidence provided during the comment period. Based upon the facts and information contained in the administrative record, including all written and oral evidence presented to the DAB, the DAB finds as follows:

- (1) The Project is categorically exempt from the requirements of the California Environmental Quality Act (CEQA) pursuant to Section 15332 (Class 32, In-fill Development Projects) of the CEQA Guidelines, and meets all of the following conditions:
- (a) The proposed Project is consistent with the applicable general plan designation and all applicable general plan policies as well as with applicable zoning designation and regulations. The proposed Project is located within the Downtown Mixed Use land use designation of the Policy Plan (general plan) Land Use Map, and

the MU-1/LUA-3 (Downtown Mixed Use/Holt Boulevard) zoning district. The proposed Project is consistent with all applicable Policy Plan policies, as well as with the requirements of the MU-1/LUA-3 (Downtown Mixed Use/Holt Boulevard) zoning district and the related proposed Planned Unit Development, which, at the Project location, intends to accommodate market-rate and/or attainable housing units at a density of 25 to 75 du/ac.

- (b) The proposed development occurs within city limits on a project site of no more than five acres substantially surrounded by urban uses. The Project is proposed within the established boundaries of the City of Ontario, on a project site totaling 0.11-acre of land, which is surrounded by established development on all sides and consists of a mix of multiple-family, hotel, and restaurant land uses.
- (c) The Project site has no value as habitat for endangered, rare, or threatened species. The site is located in an urbanized area, is devoid of any flora or fauna, is regularly used for passenger vehicle parking by neighboring residents, and as such not suitable habitat for any endangered, rare, or threatened species.
- (d) Approval of the Project would not result in any significant effects relating to traffic, noise, air quality, or water quality. The proposed residential development is similar to, and of no greater impact than other allowed uses and development projects within the MU-1/LUA-3 (Downtown Mixed Use/Holt Boulevard) zoning district.
- (e) The site is adequately served by all required utilities and public services. All necessary wet and dry utilities are within the public street (Fern Avenue) and/or alley adjacent to the Project site and are readily available for connection.
- (2) The application of the categorical exemption is not barred by one of the exceptions set forth in CEQA Guidelines Section 15300.2; and
- (3) The determination of CEQA exemption reflects the independent judgment of the DAB.

<u>SECTION 2</u>: <u>Concluding Facts and Reasons</u>. Based upon the substantial evidence presented to the DAB during the above-referenced hearing and upon the facts and information set forth in Parts I (Background and Analysis) and II (Recitals), above, and the determinations set forth in Section 1, above, the DAB hereby concludes as follows:

(1) Tentative Parcel Map No. 20554 (File No. PMTT22-015)

(a) The proposed Tentative Parcel Map is consistent with the goals, policies, plans, and exhibits of the Vision, Policy Plan (General Plan), and City Council Priorities components of The Ontario Plan, and applicable area and specific plans, and planned unit developments. The proposed Tentative Parcel Map is located within the Mixed-Use land use district of the Policy Plan Land Use Map, and the LUA-3 (Holt Boulevard) district

of the MU-1 (Downtown Mixed Use) zoning district. The proposed subdivision is consistent with the goals, policies, plans, and exhibits of the Vision, Policy Plan (General Plan), and City Council Priorities components of The Ontario Plan, as the Project will contribute to providing "a spectrum of housing types and price ranges that match the jobs in the City, and that make it possible for people to live and work in Ontario and maintain a quality of life" (Goal LU-1). Furthermore, the Project will promote the City's policy to "incorporate a variety of land uses and building types in our land use planning efforts that result in a complete community where residents at all stages of life, employers, workers, and visitors have a wide spectrum of choices of where they can live, work, shop, and recreate within Ontario" (Policy LU-1.6 Complete Community).

- (b) The design or improvement of the proposed Tentative Parcel Map is consistent with the goals, policies, plans and exhibits of the Vision, Policy Plan (General Plan), and City Council Priorities components of The Ontario Plan, and applicable specific plans and planned unit developments. The proposed Tentative Parcel Map is located within the Mixed Use land use district of the Policy Plan Land Use Map, and the LUA-3 (Holt Boulevard) district of the MU-1 (Downtown Mixed Use) zoning district. The proposed design or improvement of the subdivision is consistent with the goals, policies, plans, and exhibits of the Vision, Policy Plan (General Plan), and City Council Priorities components of The Ontario Plan, as the Project will contribute to providing "[a] high level of design quality resulting in neighborhoods, commercial areas, public spaces, parks, and streetscapes that are attractive, safe, functional, human-scale, and distinct" (Goal CD-2). Furthermore, the Project will promote the City's policy to "create distinct residential neighborhoods that promote a sense of community and identity by emphasizing access, connectivity, livability, and social interaction through such elements as:
- Varied parcel sizes and lot configurations to accommodate a diversity of housing types;
- Floor plans that encourage views onto the street and de-emphasize the visual and physical dominance of garages (introducing the front porch as the "outdoor living room"), as appropriate; and
- Landscaped parkways, with sidewalks separated from the curb and designed to maximize safety, comfort, and aesthetics for all users." (Policy CD-2.2 Neighborhood Design).
- (c) The site is physically suitable for the type of development proposed. The Project site meets the minimum lot area and dimensions of the LUA-3 (Holt Boulevard) district of the MU-1 (Downtown Mixed Use) zoning district and is physically suitable for the type of residential development proposed in terms of zoning, land use and development activity proposed, and existing and proposed site conditions.
- (d) The site is physically suitable for the density/intensity of development proposed. The Project site is proposed for residential development at a density of 27 DUs/acre. The Project site meets the minimum lot area and dimensions of the LUA-3

(Holt Boulevard) district of the MU-1 (Downtown Mixed Use) zoning district and is physically suitable for this proposed density / intensity of development.

- (e) The design of the subdivision or the proposed improvements thereon, are not likely to cause substantial environmental damage, or substantially and avoidably injure fish or wildlife, or their habitat. The Project site is not located in an area that has been identified as containing species identified as a candidate, sensitive, or special status species in local or regional plans, policies or regulations or by the California Department of Fish and Wildlife or the U.S. Fish and Wildlife Service, nor does the site contain any riparian habitat or other sensitive natural community, and no wetland habitat is present on site; therefore, the design of the subdivision, or improvements proposed thereon, are not likely to cause substantial environmental damage, or substantially and avoidably injure fish or wildlife, or their habitat.
- (f) The design of the subdivision, or the type of improvements thereon, are not likely to cause serious public health problems. The design of the proposed subdivision, and the residential improvements existing or proposed on the Project site, are not likely to cause serious public health problems, as the Project is not anticipated to involve the transport, use, or disposal of hazardous materials during either construction or Project implementation, include the use of hazardous materials or volatile fuels, nor are there any known stationary commercial or industrial land uses within close proximity to the subject site that use/store hazardous materials to the extent that they would pose a significant hazard to visitors or occupants to the Project site.
- (g) The design of the subdivision, or the type of improvements thereon, will not conflict with easements acquired by the public at large for access through, or use of property within, the proposed subdivision. The proposed subdivision has provided for all necessary public easements and dedications for access through, or use of property within, the proposed subdivision. Furthermore, all such public easements and dedications have been designed pursuant to: (a) the requirements of the Policy Plan component of The Ontario Plan and applicable area plans; (b) applicable specific plans or planned unit developments; (c) applicable provisions of the City of Ontario Development Code; (d) applicable master plans and design guidelines of the City; and (e) applicable Standard Drawings of the City.

(2) <u>Development Plan (File No. PDEV22-024)</u>

(a) The proposed development at the proposed location is consistent with the goals, policies, plans and exhibits of the Vision, Policy Plan (General Plan), and City Council Priorities components of The Ontario Plan. The proposed Project is located within the Mixed Use land use district of the Policy Plan Land Use Map, and the LUA-3 (Holt Boulevard) district of the MU-1 (Downtown Mixed Use) zoning district. The development standards and conditions under which the proposed Project will be constructed and maintained, is consistent with the goals, policies, plans, and exhibits of the Vision, Policy Plan (General Plan), and City Council Priorities components of The Ontario Plan; and

- (b) The proposed development is compatible with those on adjoining sites in relation to location of buildings, with particular attention to privacy, views, any physical constraint identified on the site and the characteristics of the area in which the site is located. The Project has been designed consistent with the requirements of the City of Ontario Development Code and the LUA-3 (Holt Boulevard) district of the MU-1 (Downtown Mixed Use) zoning district, including standards relative to the particular land use proposed (residential), as-well-as building intensity, building and parking setbacks, building height, number of off-street parking and loading spaces, on-site and off-site landscaping, and fences, walls and obstructions; and
- (c) The proposed development will complement and/or improve upon the quality of existing development in the vicinity of the Project and the minimum safeguards necessary to protect the public health, safety and general welfare have been required of the proposed Project. The Development Advisory Board has required certain safeguards, and impose certain conditions of approval, which have been established to ensure that: [i] the purposes of the Planned Unit Development are maintained; [ii] the Project will not endanger the public health, safety or general welfare; [iii] the Project will not result in any significant environmental impacts; [iv] the Project will be in harmony with the area in which it is located; and [v] the Project will be in full conformity with the Vision, City Council Priorities and Policy Plan components of The Ontario Plan, and the Planned Unit Development; and
- (d) The proposed development is consistent with the development standards and design guidelines set forth in the Development Code, or applicable specific plan or planned unit development. The proposed Project has been reviewed for consistency with the general development standards and guidelines of the Fern Townhomes Planned Unit Development that are applicable to the proposed Project, including building intensity, building and parking setbacks, building height, amount of off-street parking and loading spaces, parking lot dimensions, design and landscaping, bicycle parking, on-site landscaping, and fences and walls, as-well-as those development standards and guidelines specifically related to the particular land use being proposed (residential). As a result of this review, the Development Advisory Board has determined that the Project, when implemented in conjunction with the conditions of approval, will be consistent with the development standards and guidelines described in the Fern Townhomes Planned Unit Development.
- <u>SECTION 3</u>: <u>Development Advisory Board Action</u>. Based on the findings and conclusions set forth in Sections 1 through 2, above, the DAB hereby recommends the Planning Commission APPROVES the Application subject to each and every condition set forth in the Conditions of Approval included as Attachment A of this Decision and incorporated herein by this reference.
- <u>SECTION 4</u>: <u>Indemnification</u>. The Applicant shall agree to defend, indemnify, and hold harmless, the City of Ontario or its agents, officers, and employees from any claim, action or proceeding against the City of Ontario or its agents, officers or employees to attack, set aside, void or annul this approval. The City of Ontario shall

Development Advisory Board Decision File Nos. PMTT22-015 (TPM 20554) and PDEV22-024 February 22, 2023

promptly notify the applicant of any such claim, action or proceeding, and the City of Ontario shall cooperate fully in the defense.

SECTION 5: Custodian of Records. The documents and materials that constitute the record of proceedings on which these findings have been based are located at the City of Ontario City Hall, 303 East "B" Street, Ontario, California 91764. The custodian for these records is the City Clerk of the City of Ontario. The records are available for inspection by any interested person, upon request.

these records is the City Clerk of the City pection by any interested person, upon requ	of Ontario. The records are available for
APPROVED AND ADOPTED this 22nd day	of February 2023.
	Development Advisory Board Chairman

Exhibit A: PROJECT LOCATION MAP

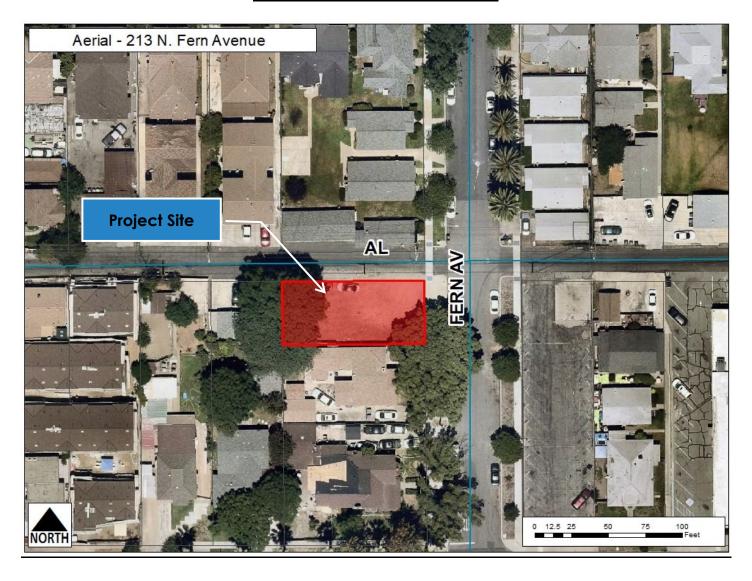


Exhibit B: TENTATIVE PARCEL MAP

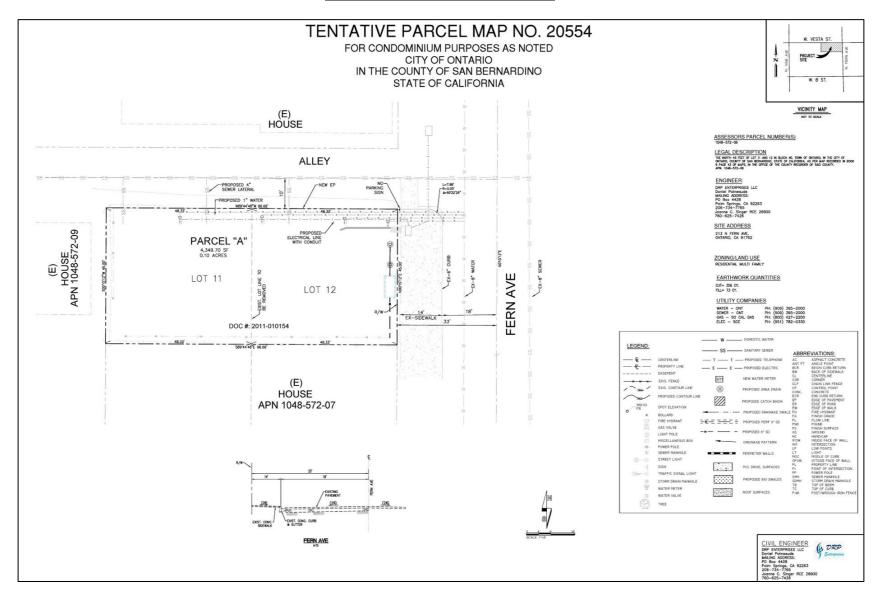


Exhibit C: SITE PLAN

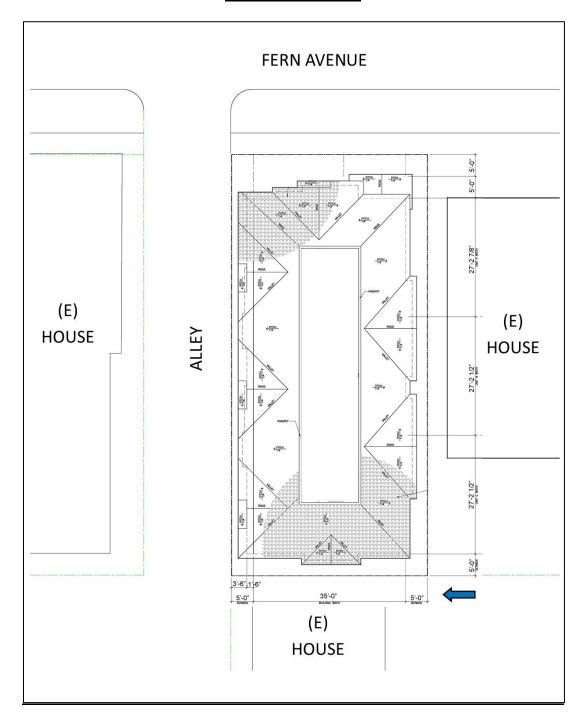


Exhibit D: LANDSCAPE PLAN

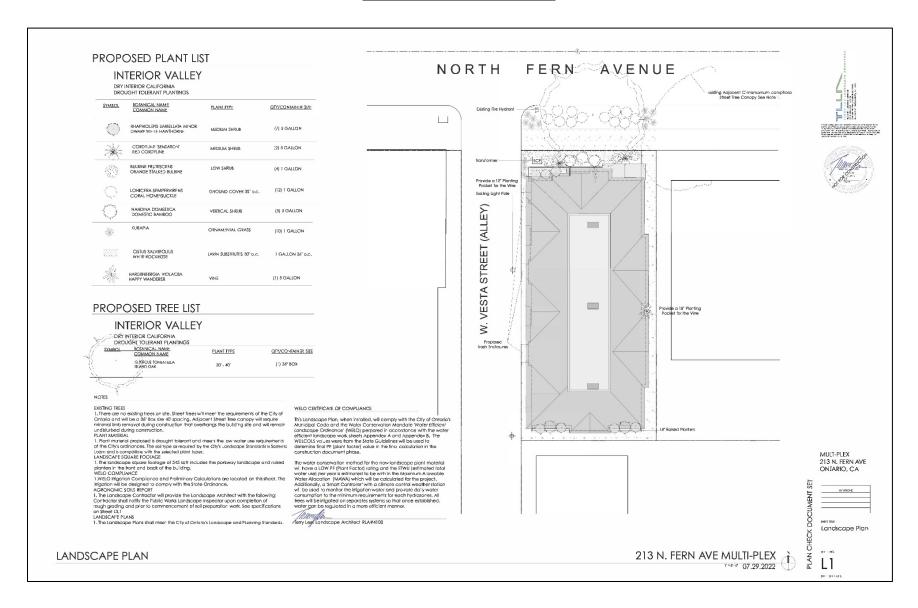


Exhibit E: FLOOR PLAN



Exhibit F: ELEVATIONS



Exhibit G: SITE PHOTOS



213 N Fern Avenue – View looking southwest



Alley - View looking west, site on left

Development Advisory Board Decision File Nos. PMTT22-015 (TPM 20554) and PDEV22-024 February 22, 2023

Attachment A: Conditions of Approval

(Conditions of Approval follow this page)



LAND DEVELOPMENT DIVISION CONDITIONS OF APPROVAL

303 East B Street, Ontario, California 91764 Phone: 909.395.2036 / Fax: 909.395.2420

Date Prepared: 2/22/2023

File No: PMTT22-015 (TPM 20554) and PDEV22-0024

Related Files: PUD22-003

Project Description: Tentative Parcel Map (TPM 20554) to subdivide a single lot for condominium purposes to establish a one lot subdivision and a Development Plan to construct three townhomes on 0.11 acre of land, located at 213 North Fern Avenue within the LUA-3 (Holt Boulevard) district of the MU-1 (Downtown Mixed Use) zoning district; (APN: 1048-572-06); **submitted by HDC Construction.**

Prepared By: Elly Antuna, Associate Planner

<u>Phone</u>: 909.395.2414 (direct) <u>Email</u>: eantuna@ontarioca.gov

The Planning Department, Land Development Section, conditions of approval applicable to the above-described Project, are listed below. The Project shall comply with each condition of approval listed below:

- **1.0 Standard Conditions of Approval.** The project shall comply with the *Standard Conditions* for New Development, adopted by City Council Resolution No. 2017-027 on April 18, 2017. A copy of the *Standard Conditions* for New Development may be obtained from the Planning Department or City Clerk/Records Management Department.
- **2.0 Special Conditions of Approval.** In addition to the *Standard Conditions for New Development* identified in condition no. 1.0, above, the project shall comply with the following special conditions of approval:

2.1 Time Limits.

- (a) Tentative Parcel Map approval shall become null and void 2 years following the effective date of application approval, unless the final parcel map has been recorded, or a time extension has been approved by the Planning Commission pursuant to Development Code Section 2.02.025 (Time Limits and Extensions). This Permit does not supersede any individual time limits specified herein for performance of specific conditions or improvements.
- **(b)** Development Plan approval shall become null and void 2 years following the effective date of application approval, unless a building permit is issued and construction is commenced, and diligently pursued toward completion, or a time extension has been approved by the Planning Director. This condition does not supersede any individual time limits specified herein, or any other departmental conditions of approval applicable to the Project, for the performance of specific conditions or improvements.

2.2 Subdivision Map.

- (a) The Final Parcel Map shall be in conformance with the approved Tentative Parcel Map on file with the City. Variations from the approved Tentative Parcel Map may be reviewed and approved by the Planning Department. A substantial variation from the approved Tentative Parcel Map may require review and approval by the Planning Commission, as determined by the Planning Director.
- **(b)** Tentative Parcel Map approval shall be subject to all conditions, requirements and recommendations from all other departments/agencies provided on the attached reports/memorandums.
- **(c)** The subject Tentative Parcel Map for condominium purposes shall require the recordation of a condominium plan concurrent with the recordation of the Final Parcel Map and CC&Rs.
- (d) Pursuant to California Government Section 66474.9, the subdivider agrees that it will defend, indemnify, and hold harmless the City of Ontario or its agents, officers and employees from any claim, action or proceeding against the City of Ontario or its agents, officers or employees to attack, set aside, void or annul any approval of the City of Ontario, whether by its City Council, Planning Commission or other authorized board or officer of this subdivision, which action is brought within the time period provided for in Government Code Section 66499.37. The City of Ontario shall promptly notify the subdivider of any such claim, action or proceeding and the City of Ontario shall cooperate fully in the defense.
- **2.3** <u>General Requirements.</u> The Project shall comply with the following general requirements:
- (a) All construction documentation shall be coordinated for consistency, including, but not limited to, architectural, structural, mechanical, electrical, plumbing, landscape and irrigation, grading, utility and street improvement plans. All such plans shall be consistent with the approved entitlement plans on file with the Planning Department.
- **(b)** The project site shall be developed in conformance with the approved plans on file with the City. Any variation from the approved plans must be reviewed and approved by the Planning Department prior to building permit issuance.
- **(c)** The herein-listed conditions of approval from all City departments shall be included in the construction plan set for project, which shall be maintained on site during project construction.

2.4 <u>Landscaping</u>.

- (a) The Project shall provide and continuously maintain landscaping and irrigation systems in compliance with the provisions of Ontario Development Code Division 6.05 (Landscaping).
- **(b)** New street tree planted along Fern Avenue shall continue the existing street tree pattern and species (Island Oak).

- **(c)** Comply with the conditions of approval of the Planning Department; Landscape Planning Division.
- **(d)** Landscaping shall not be installed until the Landscape and Irrigation Construction Documentation Plans required by Ontario Development Code Division 6.05 (Landscaping) have been approved by the Landscape Planning Division.
- **(e)** Changes to approved Landscape and Irrigation Construction Documentation Plans, which affect the character or quantity of the plant material or irrigation system design, shall be resubmitted for approval of the revision by the Landscape Planning Division, prior to the commencement of the changes.
- **2.5** <u>Walls and Fences</u>. All Project walls and fences shall comply with the requirements of Ontario Development Code Division 6.02 (Walls, Fences and Obstructions).
- (a) Rear yard access gate, wall or fence at northwest corner of the site shall be setback a minimum of 5 feet from north (alley) property line.
- **(b)** Block walls along south and west property lines shall be split face or slump stone with a decorative cap.
 - (c) Access gates shall be decorative wrought iron.

2.6 Parking, Circulation and Access.

- (a) The Project shall comply with the applicable off-street parking, loading and lighting requirements of City of Ontario Development Code Division 6.03 (Off-Street Parking and Loading).
- **(b)** All drive approaches shall be provided with an enhanced pavement treatment. The enhanced paving shall extend from the back of the approach apron, into the site, to the first intersecting drive aisle or parking space.
- (c) Areas provided to meet the City's parking requirements, including off-street parking and loading spaces, access drives, and maneuvering areas, shall not be used for the outdoor storage of materials and equipment, nor shall it be used for any other purpose than parking.
- **(d)** The required number of off-street parking spaces and/or loading spaces shall be provided at the time of site and/or building occupancy. All parking and loading spaces shall be maintained in good condition for the duration of the building or use.
- **(e)** Parking spaces specifically designated and conveniently located for use by the physically disabled shall be provided pursuant to current accessibility regulations contained in State law (CCR Title 24, Part 2, Chapters 2B71, and CVC Section 22507.8).

2.7 <u>Mechanical and Rooftop Equipment.</u>

(a) All exterior roof-mounted mechanical, heating and air conditioning equipment, and all appurtenances thereto, shall be completely screened from public view by

parapet walls or roof screens that are architecturally treated so as to be consistent with the building architecture.

- **(b)** All ground-mounted utility equipment and structures, such as tanks, transformers, HVAC equipment, and backflow prevention devices, shall be located out of view from a public street, or adequately screened through the use of landscaping and/or decorative low garden walls.
- **2.8** <u>Security Standards</u>. The Project shall comply with all applicable requirements of Ontario Municipal Code Title 4 (Public Safety), Chapter 11 (Security Standards for Buildings).
- **2.9** <u>Sound Attenuation</u>. The Project shall be constructed and operated in a manner so as not to exceed the maximum interior and exterior noised levels set forth in Ontario Municipal Code Title 5 (Public Welfare, Morals, and Conduct), Chapter 29 (Noise).
- **2.10** Covenants, Conditions and Restrictions (CC&Rs)/Mutual Access and Maintenance Agreements.
- (a) CC&Rs shall be prepared for the Project and shall be recorded prior to the issuance of a building permit.
- **(b)** The CC&Rs shall be in a form and contain provisions satisfactory to the City. The articles of incorporation for the property owners association and the CC&Rs shall be reviewed and approved by the City.
 - (c) CC&Rs shall ensure reciprocal parking and access between parcels.
- (d) CC&Rs shall ensure reciprocal parking and access between parcels, and common maintenance of:
 - (i) Landscaping and irrigation systems within common areas;
- (ii) Landscaping and irrigation systems within parkways adjacent to the project site, including that portion of any public highway right-of-way between the property line or right-of-way boundary line and the curb line and also the area enclosed within the curb lines of a median divider (Ontario Municipal Code Section 7-3.03), pursuant to Ontario Municipal Code Section 5-22-02;
 - (iii) Shared parking facilities and access drives; and
 - (iv) Utility and drainage easements.
- **(e)** CC&Rs shall include authorization for the City's local law enforcement officers to enforce City and State traffic and penal codes within the project area.
- (f) The CC&Rs shall grant the City of Ontario the right of enforcement of the CC&R provisions.
- **(g)** A specific methodology/procedure shall be established within the CC&Rs for enforcement of its provisions by the City of Ontario, if adequate maintenance of the development does not occur, such as, but not limited to, provisions that would grant the City the right of access to correct maintenance issues and assess the property owner's association for all costs incurred.

2.11 Disclosure Statements.

- (a) A copy of the Public Report from the Department of Real Estate, prepared for the subdivision pursuant to Business and Professions Code Section 11000 et seq., shall be provided to each prospective buyer of the residential units and shall include a statement to the effect that:
- (i) This tract is subject to noise from the Ontario International Airport and may be more severely impacted in the future.
- **2.12** <u>Indemnification</u>. The applicant shall agree to defend, indemnify and hold harmless, the City of Ontario or its agents, officers, and employees from any claim, action or proceeding against the City of Ontario or its agents, officers or employees to attack, set aside, void or annul any approval of the City of Ontario, whether by its City Council, Planning Commission or other authorized board or officer. The City of Ontario shall promptly notify the applicant of any such claim, action or proceeding, and the City of Ontario shall cooperate fully in the defense.

2.13 Additional Fees.

- ("NOE") filing fee shall be provided to the Planning Department. The fee shall be paid by check, made payable to the "Clerk of the Board of Supervisors", which shall be forwarded to the San Bernardino County Clerk of the Board of Supervisors, along with all applicable environmental forms/notices, pursuant to the requirements of the California Environmental Quality Act ("CEQA"). The filing of a NOE is voluntary; however, failure to provide said fee within the time specified will result in the extension of the statute of limitations for the filing of a CEQA lawsuit from 30 days to 180 days.
- **(b)** After the Project's entitlement approval, and prior to issuance of final building permits, the Planning Department's <u>Plan Check</u> and <u>Inspection</u> fees shall be paid at the rate established by resolution of the City Council.
- **2.14** Related Applications. Tentative Parcel Map and Development Plan approval shall not be final and complete until such time that related File No. PUD22-003 has been approved by the City Council.

2.15 Additional Requirements.

- (a) Siding shall be a smooth trowel stucco finish.
- **(b)** Windows shall be hung or fixed style.
- (c) Windows shall be recessed a minimum of 2 inches.
- (d) Windows shall have a wood or fiber cement sill. Foam shall not be used.
- (e) Garage doors shall be recessed a minimum of 6 inches.
- (f) Second story projections shall be cantilevered 1 foot 6 inches.



ENGINEERING DEPARTMENT CONDITIONS OF APPROVAL

(Engineering Services Division [Land Development Section and Environmental Section], Traffic & Transportation Division, Ontario Municipal Utilities Company and Broadband Operations & Investment and Revenue Resources Department Conditions incorporated)

□ DEVELOPMENT PLAN □ OTHER	⊠ PARCE	EL MAP TRA	CT MAP			
F	PROJECT FILE NO. PM-20554					
RELATED FILE NO	O(S). PUD22-	003, PMTT22-015, PDE	V22-024			
⊠ OR	RIGINAL 🗌	REVISED://				
CITY PROJECT ENGINEER &	& PHONE NO:	David Zurita (909) 395-215	5			
CITY PROJECT PLANNER &	PHONE NO:	Elly Antuna (909) 395-2414				
DAB MEETING DATE:		February 22, 2023				
PROJECT NAME / DESCRIPTION:		A Tentative Parcel Map for condominium purposes, s 0.09-acres of land into thre condominium units to faci development of three mult dwellings.	ubdividing ee residential litate the			
LOCATION:		213 N Fern Avenue (1048-	572-06)			
APPLICANT:		Tamara Soussan				
REVIEWED BY:		Raymond Lee, P.E.	2/2/23 Date			
APPROVED BY:		Assistant City-Engineer Khoi Do, P.E. City Engineer	2-2-23 Date			

Last Revised: 2/2/2023

Project File No. PUD22-003, PMTT22-015, PDEV22-024

Project Engineer: David Zurita DAB Date: February 22, 2023



THIS PROJECT SHALL COMPLY WITH THE REQUIREMENTS SET FORTH IN THE GENERAL STANDARD CONDITIONS OF APPROVAL ADOPTED BY THE CITY COUNCIL (RESOLUTION NO. 2017-027) AND THE PROJECT SPECIFIC CONDITIONS OF APPROVAL SPECIFIED HEREIN. ONLY APPLICABLE CONDITIONS OF APPROVAL ARE CHECKED. THE APPLICANT SHALL BE RESPONSIBLE FOR THE COMPLETION OF ALL APPLICABLE CONDITIONS OF APPROVAL PRIOR TO FINAL MAP OR PARCEL MAP APPROVAL, ISSUANCE OF PERMITS AND/OR OCCUPANCY CLEARANCE, AS SPECIFIED IN THIS REPORT.

1.	PRIC	OR TO FINAL MAP OR PARCEL MAP APPROVAL, APPLICANT SHALL: Check Whe Complete	n
	1.01	Dedicate to the City of Ontario, the right-of-way, described below: feet on	
		Property line corner 'cut-back' required at the intersection of	
	1.02	Dedicate to the City of Ontario, the following easement(s):	
	1.03	Restrict vehicular access to the site as follows:	
	1.04	Vacate the following street(s) and/or easement(s): A. All interfering on-site easements shall be quitclaimed, vacated, and/or submit non-interference letter from affected owner/utility company.	
	1.05	Submit a copy of a recorded private reciprocal use agreement or easement. The agreement or easement shall ensure, at a minimum, common ingress and egress and joint maintenance of all common access areas and drive aisles.	
	1.06	Provide (original document) Covenants, Conditions and Restrictions (CC&Rs) as applicable to the project and as approved by the City Attorney and the Engineering and Planning Departments, ready for recordation with the County of San Bernardino. The CC&Rs shall provide for, but not be limited to, common ingress and egress, joint maintenance responsibility for all common access improvements, common facilities, parking areas, utilities, median and landscaping improvements and drive approaches, in addition to maintenance requirements established in the Water Quality Management Plan (WQMP), as applicable to the project. The CC&Rs shall also address the maintenance and repair responsibility for public improvements/utilities (sewer, water, storm drain, recycled water, etc.) located within open space/easements. In the event of any maintenance or repair of these facilities, the City shall only restore disturbed areas to current City Standards.	
	1.07	For all development occurring south of the Pomona Freeway (60-Freeway) and within the specified boundary limits (per Boundary Map found at http://tceplumecleanup.com/), the property developer/owner is made aware of the South Archibald Trichloroethylene (TCE) Plume "Disclosure Letter". Property owner may wish to provide this Letter as part of the Real Estate Transfer Disclosure requirements under California Civil Code Section 1102 et seq. This may include notifications in the Covenants, Conditions and Restrictions (CC&Rs) or other documents related to property transfer and disclosures. Additional information on the plume is available from the Santa Ana Regional Water Quality Control Board at http://geotracker.waterboards.ca.gov/profile_report?global_id=T10000004658 .	
	1.08	File an application for Reapportionment of Assessment, together with payment of a reapportionment processing fee, for each existing assessment district listed below. Contact the Financial Services Department at (909) 395-2124 regarding this requirement.	
		(1)	
		(2)	

Last Revised 2/2/2023 Page 2 of 13



	1.09	Prepare a fully executed Subdivision Agreement (on City approved format and forms) with accompanying security as required, or complete all public improvements.	Ш
	1.10	Provide a monument bond (i.e. cash deposit) in an amount calculated by the City's approved cost estimate spreadsheet (available for download on the City's website: www.ontarioca.gov) or as specified in writing by the applicant's Registered Engineer or Licensed Land Surveyor of Record and approved by the City Engineer, whichever is greater.	
\boxtimes	1.11	Provide a preliminary title report current to within 30 days.	
	1.12	File an application, together with an initial deposit (if required), to establish a Community Facilities District (CFD) pursuant to the Mello-Roos Community Facilities District Act of 1982. The application and fee shall be submitted a minimum of four (4) months prior to final subdivision map approval, and the CFD shall be established prior to final subdivision map approval or issuance of building permits, whichever occurs first. The CFD shall be established upon the subject property to provide funding for various City services. An annual special tax shall be levied upon each parcel or lot in an amount to be determined. The special tax will be collected along with annual property taxes. The City shall be the sole lead agency in the formation of any CFD. Contact Investment and Revenue Resources at (909) 395-2341 to initiate the CFD application process.	
	1.13	Ontario Ranch Developments:	
		☐ 1) Provide evidence of final cancellation of Williamson Act contracts associated with this tract, prior to approval of any final subdivision map. Cancellation of contracts shall have been approved by the City Council.	
		☐ 2) Provide evidence of sufficient storm water capacity availability equivalents (Certificate of Storm Water Treatment Equivalents).	
		☐ 3) Provide evidence of sufficient water availability equivalents (Certificate of Net MDD Availability).	
	1.14	Other conditions:	
2.		R TO ISSUANCE OF ANY PERMITS, APPLICANT SHALL:	
2.	PRIO A. GE		
□2.⊠	PRIO A. GE	R TO ISSUANCE OF ANY PERMITS, APPLICANT SHALL: NERAL	
	PRIO A. GE (Perm	R TO ISSUANCE OF ANY PERMITS, APPLICANT SHALL: NERAL its includes Grading, Building, Demolition and Encroachment) Record Parcel Map No. 20554 pursuant to the Subdivision Map Act and in accordance with the	
	PRIO A. GE (Permi	R TO ISSUANCE OF ANY PERMITS, APPLICANT SHALL: NERAL Its includes Grading, Building, Demolition and Encroachment) Record Parcel Map No. 20554 pursuant to the Subdivision Map Act and in accordance with the City of Ontario Municipal Code.	
	PRIO A. GE (Permi 2.01 2.02	R TO ISSUANCE OF ANY PERMITS, APPLICANT SHALL: NERAL Its includes Grading, Building, Demolition and Encroachment) Record Parcel Map No. 20554 pursuant to the Subdivision Map Act and in accordance with the City of Ontario Municipal Code. Submit a PDF of the recorded map to the City Engineer's office.	
	PRIO A. GE (Permi 2.01 2.02 2.03	R TO ISSUANCE OF ANY PERMITS, APPLICANT SHALL: NERAL Its includes Grading, Building, Demolition and Encroachment) Record Parcel Map No. 20554 pursuant to the Subdivision Map Act and in accordance with the City of Ontario Municipal Code. Submit a PDF of the recorded map to the City Engineer's office. Note that the subject parcel is a recognized parcel in the City of Ontario per Note that the subject parcel is an 'unrecognized' parcel in the City of Ontario and shall require a Certificate of Compliance to be processed unless a deed is provided confirming the existence of the	
	PRIO A. GE (Permi 2.01 2.02 2.03 2.04	R TO ISSUANCE OF ANY PERMITS, APPLICANT SHALL: NERAL Its includes Grading, Building, Demolition and Encroachment) Record Parcel Map No. 20554 pursuant to the Subdivision Map Act and in accordance with the City of Ontario Municipal Code. Submit a PDF of the recorded map to the City Engineer's office. Note that the subject parcel is a recognized parcel in the City of Ontario per Note that the subject parcel is an 'unrecognized' parcel in the City of Ontario and shall require a Certificate of Compliance to be processed unless a deed is provided confirming the existence of the parcel prior to the date of March 4, 1972.	
	PRIO A. GE (Permi 2.01 2.02 2.03 2.04	R TO ISSUANCE OF ANY PERMITS, APPLICANT SHALL: NERAL Its includes Grading, Building, Demolition and Encroachment) Record Parcel Map No. 20554 pursuant to the Subdivision Map Act and in accordance with the City of Ontario Municipal Code. Submit a PDF of the recorded map to the City Engineer's office. Note that the subject parcel is a recognized parcel in the City of Ontario per Note that the subject parcel is an 'unrecognized' parcel in the City of Ontario and shall require a Certificate of Compliance to be processed unless a deed is provided confirming the existence of the parcel prior to the date of March 4, 1972. Apply for a:	

Page 3 of 13 Last Revised 2/2/2023



2.06	Provide (original document) Covenants, Conditions and Restrictions (CC&R's), as applicable to the project, and as approved by the City Attorney and the Engineering and Planning Departments, ready for recordation with the County of San Bernardino. The CC&R's shall provide for, but not be limited to, common ingress and egress, joint maintenance of all common access improvements, common facilities, parking areas, utilities and drive approaches in addition to maintenance requirements established in the Water Quality Management Plan (WQMP), as applicable to the project.	
2.07	For all development occurring south of the Pomona Freeway (60-Freeway) and within the specified boundary limits (per Boundary Map found at http://tceplumecleanup.com/), the property developer/owner is made aware of the South Archibald Trichloroethylene (TCE) Plume "Disclosure Letter". Property owner may wish to provide this Letter as part of the Real Estate Transfer Disclosure requirements under California Civil Code Section 1102 et seq. This may include notifications in the Covenants, Conditions and Restrictions (CC&Rs) or other documents related to property transfer and disclosures. Additional information on the plume is available from the Santa Ana Regional Water Quality Control Board at http://geotracker.waterboards.ca.gov/profile_report?global_id=T10000004658 .	
2.08	Submit a soils/geology report.	
2.09	Other Agency Permit/Approval: Submit a copy of the approved permit and/or other form of approval of the project from the following agency or agencies:	
	State of California Department of Transportation (Caltrans) San Bernardino County Road Department (SBCRD) San Bernardino County Flood Control District (SBCFCD) Federal Emergency Management Agency (FEMA) Cucamonga Valley Water District (CVWD) for sewer/water service United States Army Corps of Engineers (USACE) California Department of Fish & Game Inland Empire Utilities Agency (IEUA) Other:	
2.10	Dedicate to the City of Ontario the right-of-way described below:	
	feet on	
	Property line corner 'cut-back' required at the intersection ofand	
2.11	Dedicate to the City of Ontario the following easement(s):	
2.12	Vacate the following street(s) and/or easement(s): A. All interfering on-site easements shall be quitclaimed, vacated, and/or submit non-interference letter from affected owner/utility company.	
2.13	Ontario Ranch Developments:	
	☐ 1) Submit a copy of the permit from the San Bernardino County Health Department to the Engineering Department and the Ontario Municipal Utilities Company (OMUC) for the destruction/abandonment of the on-site water well. The well shall be destroyed/abandoned in accordance with the San Bernardino County Health Department guidelines.	
	☐ 2) Make a formal request to the City of Ontario Engineering Department for the proposed temporary use of an existing agricultural water well for purposes other than agriculture, such as grading, dust control, etc. Upon approval, the Applicant shall enter into an agreement with the City of Ontario and pay any applicable fees as set forth by said agreement.	
	☐ 3) Design proposed retaining walls to retain up to a maximum of three (3) feet of earth. In no case	

Page 4 of 13 Last Revised 2/2/2023

Project File No. PUD22-003, PMTT22-015, PDEV22-024

Project Engineer: David Zurita DAB Date: February 22, 2023



		shall a wall exceed an overall height of nine (9) feet (i.e. maximum 6-foot high wall on top of a maximum 3-foot high retaining wall.	
	2.14	Submit a security deposit to the Engineering Department to guarantee construction of the public improvements required herein valued at 100% of the approved construction cost estimate. Security deposit shall be in accordance with the City of Ontario Municipal Code. Security deposit will be eligible for release, in accordance with City procedure, upon completion and acceptance of said public improvements.	
	2.15	The applicant/developer shall submit all necessary survey documents prepared by a Licensed Surveyor registered in the State of California detailing all existing survey monuments in and around the project site. These documents are to be reviewed and approved by the City Survey Office.	
	2.16	Pay all Development Impact Fees (DIF) to the Building Department. Storm Drain Development Impact Fee shall be paid to the Building Department. Final fee shall be determined based on the approved site plan and the DIF rate at the time of payment.	
\boxtimes	2.17	Other conditions:	
		A. <u>Final Utilities Systems Map (USM):</u> Submit a Final Utilities Systems Map (USM) as part of the precise grading plan submittal that meets all the City's USM requirements. These requirements include to show and label all existing and proposed utilities (including all appurtenances such as backflow devices DCDAs etc.) sizes points of connection	

Requirements document for details.
 Note the following definitions and concepts for Public Utility Improvements and Private
 Utility Improvements: Public Improvements shall be designed per City Public Design
 Guidelines and City Standards and constructed through a City Encroachment Permit;
 and Private Onsite Improvements shall be designed per Building Code and Plumbing
 Code and constructed through a City Building Permit.

and any easements. The final utility design shall comply with all Division of Drinking Water (CCR §64572) Separation Requirements. See Utility Systems Map (USM)

- a. Public Utility Improvements include the following: water main pipelines and sewer main pipelines; sewer laterals connecting to a Public Sewer Main up to the Cleanout (or Manhole) at PL/ROW; water services and connected appurtenances (Meters/Meter Boxes, Fire Hydrants, Airvacs, Blowoffs, etc.) connecting to a Public Water Main per City of Ontario Standards; and Fire Services connecting to a Public Water Main from the Main up to the DCDA. Public Water Improvements and Public Sewer Improvements are required to be designed and constructed through Public Improvement Plans with Plan View and Profile View per City of Ontario Standards, Design Guidelines, and Requirements.
- b. Private Utility Improvements include the following: onsite water plumbing lines after a Public Meter, or after the Fire DCDA and including the DCDA; Backflow Devices and other Cross-Connection Prevention; onsite sewer upstream of the Public Sewer Lateral, including the Cleanout (or Manhole) at PL/ROW/PUE Edge; Monitoring Manholes and other Wastewater Pretreatment Facilities. Private Onsite Utility Improvements are required to be designed and constructed per Building and Plumbing Plans with the Backflows, DCDAs, Cleanout (or Manhole) at PL/ROW/PUE Edge, and Monitoring Manholes being designed and constructed through a Precise Grading Plan; and the other Pretreatment Devices (Grease Interceptor, Sand, Oil Interceptors, etc.) and the connections to the buildings and structures through a building Plumbing Plan.

Last Revised 2/2/2023 Page 5 of 13



B. PUBLIC IMPROVEMENTS	
(See attached Exhibit 'A' for plan check submittal requi	irements.)

\boxtimes	2.18	Design and construct full public improvements in accordance with the City of Ontario Municipal
		Code, current City standards and specifications, master plans and the adopted specific plan for
		the area, if any. These public improvements shall include, but not be limited to, the following
		(checked boxes):

Improvement	Fern Avenue	Vesta Street (alley)	Street 3	Street 4
Curb and Gutter	New; ft. from C/L Replace damaged Remove and replace	New; ft. from C/L Replace damaged Remove and replace	New; ft. from C/L Replace damaged Remove and replace	New; ft. from C/L Replace damaged Remove and replace
AC Pavement	Replacement Widen additional feet along frontage, including pavm't transitions	Replacement Widen additional feet along frontage, including pavm't transitions	Replacement Widen additional feet along frontage, including pavm't transitions	Replacement Widen additional feet along frontage, including pavm't transitions
PCC Pavement (Truck Route Only)	New Modify existing	New Modify existing	New Modify existing	New Modify existing
Drive Approach	New Remove and replace			
Sidewalk	New Replace damaged	New Remove and replace	New Remove and replace	New Remove and replace
ADA Access Ramp	New Remove and replace			
Parkway	Trees Landscaping (w/irrigation)	Trees Landscaping (w/irrigation)	Trees Landscaping (w/irrigation)	Trees Landscaping (w/irrigation)
Raised Landscaped Median	New Remove and replace			
Fire Hydrant (See Sec. 2.D)	New / Upgrade Relocation			

Page 6 of 13 Last Revised 2/2/2023



	Sewer (see Sec. 2.C)	Main Lateral	Main Laterals	Main Lateral	Main Lateral
	Water (see Sec. 2.D)	Main Service	Main Service	Main Service	Main Service
	Recycled Water (see Sec. 2.E)	Main Service	Main Service	Main Service	Main Service
	Traffic Signal System (see Sec. 2.F)	New Modify existing	New Modify existing	New Modify existing	New Modify existing
	Traffic Signing and Striping (see Sec. 2.F)	New Modify existing	New Modify existing	New Modify existing	New Modify existing
	Street Light (see Sec. 2.F)	New / Upgrade Relocation	New / Upgrade Relocation	New / Upgrade Relocation	New / Upgrade Relocation
	Bus Stop Pad or Turn-out (see Sec. 2.F)	New Modify existing	New Modify existing	New Modify existing	New Modify existing
	Storm Drain (see Sec. 2G)	Main Lateral	Main Lateral	Main Lateral	Main Lateral
	Fiber Optics (see Sec. 2K)	Conduit / Appurtenances	Conduit / Appurtenances	Conduit / Appurtenances	Conduit / Appurtenances
	Overhead Utilities (See Sec. 2.23)	Underground Relocate	Underground Remove/ Relocate	Underground Relocate	Underground Relocate
	Removal of Improvements				
	Other Improvements				
2.19	2" asphalt	alt concrete (AC) g int/developer shall i concrete (AC) grind	rind and overlay on pay a fee (approxim I and overlay along	the following stree ately \$60,000) in-lie	eu of constructing a ges on Vesta Street
2.20	Reconstruction of the 1011, may be require limits of reconstructio	d based on the exist	ing pavement conditi	on and final street de	esign. Minimum

Page 7 of 13 Last Revised 2/2/2023



2.21	Make arrangements with the Cucamonga Valley Water District (CVWD) to provide water service sewer service to the site. This property is within the area served by the CVWD and Applicant shall provide documentation to the City verifying that all required CVWD fees have been paid.	
2.22	Overhead utilities shall be under-grounded, in accordance with Title 7 of the City's Municipal Code (Ordinance No. 2804 and 2892). Developer may pay in-lieu fee, approximately, for undergrounding of utilities in accordance with Section 7-7.302.e of the City's Municipal Code.	
2.23	Other conditions: A. The existing power pole on Vesta Street is in the proposed driveway approach location and shall be removed or relocated.	
C. SE	WER	
2.24	An 8-inch sewer main is available for connection by this project in Vesta Street. (Ref: Sewer Atlas Sheet J13)	
2.25	Design and construct a sewer main extension. A sewer main is not available for direct connection. The closest main is approximately feet away.	
2.26	Submit documentation that shows expected peak loading values for modeling the impact of the subject project to the existing sewer system. The project site is within a deficient public sewer system area. Applicant shall be responsible for all costs associated with the preparation of the model. Based on the results of the analysis, Applicant may be required to mitigate the project impact to the deficient public sewer system, including, but not limited to, upgrading of existing sewer main(s), construction of new sewer main(s) or diversion of sewer discharge to another sewer.	
2.27	Other conditions: A. Sewer Laterals: Install a separate sewer lateral for each unit connected to the existing 8-inch sewer main in the adjacent alley per City of Ontario Standard Drawing No.2003. B. Closed Circuit Television (CCTV) Sewer Main Inspection: The existing sewer main being connected to shall be CCTV Inspected between the upstream and downstream manholes of the connection(s), once before and once after the Sewer Lateral connections are made. Any damage to the sewer main resulting from the installation of the Sewer Laterals shall be repaired, inspected, and approved in accordance with City of Ontario Standards prior to placing the Sewer Laterals in service.	
D. W	ATER	
2.28	An 8-inch water main is available for connection by this project in Fern Avenue. (Ref: Water Drawing Number: W15567)	
2.29	Design and construct a water main extension. A water main is not available for direct connection. The closest main is approximately feet away.	
2.30	Other conditions: A. Potable Water Services: Install a potable water service with meter connected to the existing 8-inch water main in Fern Avenue for each unit, per City of Ontario Standards. The connections shall be south of the existing fire hydrant located along the frontage of Fern Avenue. The meters shall be located within the Public ROW.	
	B. Fire Water Service: If an onsite private fire system is required, then a separate Fire Service with Double Check Detector Assembly (DCDA) per City of Ontario Standard Drawing No.4208 connected to the Public Potable Water System is required. The onsite fire system and onsite domestic water plumbing system shall be separate. If a fire system is required, the potable water services shall be equipped with backflow prevention devices per City of Ontario Standards.	
	C. Irrigation Service: Install a separate irrigation water service and meter with a backflow prevention device connected to the existing 8-inch water main in Fern Avenue per City of Ontario Standards. The water meter shall be located in the Public ROW. The backflow prevention device shall be located behind the PL on private property.	

Page 8 of 13 Last Revised 2/2/2023

Project File No. PUD22-003, PMTT22-015, PDEV22-024

Project Engineer: David Zurita DAB Date: February 22, 2023



D. Fire Hydrant: Relocate the existing fire hydrant to be a minimum of 5-feet from the ECR in accordance with the City of Ontario Standard Drawing No.4101. Install a new fire hydrant water line connected to the existing 8-inch water main in Fern Avenue for the relocation, and abandon the entire used fire hydrant water line to the main connection.

	E. RE	CYCLED WATER	
	2.31	Ainch recycled water main is available for connection by this project in (Ref: Recycled Water Drawing Number:)	
	2.32	Design and construct an on-site recycled water system for this project. A recycled water main does exist in the vicinity of this project.	
	2.33	Design and construct an on-site recycled water ready system for this project. A recycled water main does not currently exist in the vicinity of this project, but is planned for the near future. If Applicant would like to connect to this recycled water main when it becomes available, the cost for the connection shall be borne solely by the Applicant.	
	2.34	Submit two (2) hard copies and one (1) electronic copy, in PDF format, of the Engineering Report (ER), for the use of recycled water, to the OMUC for review and subsequent submittal to the California Department of Public Health (CDPH) for final approval.	
	2.25	Note: The OMUC and the CDPH review and approval process will be approximately three (3) months. Contact the Ontario Municipal Utilities Company at (909) 395-2647 regarding this requirement.	
Ш	2.35	Other conditions:	Ш
	F. TR	AFFIC / TRANSPORTATION	
	2.36	Submit a focused traffic impact study, prepared and signed by a Traffic/Civil Engineer registered in the State of California. The study shall address, but not be limited to, the following issues as required by the City Engineer: 1. On-site and off-site circulation 2. Traffic level of service (LOS) at 'build-out' and future years 3. Impact at specific intersections as selected by the City Engineer	
	2.37	New traffic signal installations shall be added to Southern California Edison (SCE) customer account number # 2-20-044-3877.	
	2.38	Other conditions:	
	G. DR	AINAGE / HYDROLOGY	
	2.39	Ainch storm drain main is available to accept flows from this project in (Ref: Storm Drain Drawing Number:)	
	2.40	Submit a hydrology study and drainage analysis, prepared and signed by a Civil Engineer registered in the State of California. The study shall be prepared in accordance with the San Bernardino County Hydrology Manual and City of Ontario standards and guidelines. Additional drainage facilities, including, but not limited to, improvements beyond the project frontage, may be required to be designed and constructed, by Applicant, as a result of the findings of this study.	
	2.41	An adequate drainage facility to accept additional runoff from the site does not currently exist downstream of the project. Design and construct a storm water detention facility on the project site. 100-year post-development peak flow shall be attenuated such that it does not exceed 80% of pre-development peak flows, in accordance with the approved hydrology study and improvement plans.	
	2.42	Submit a copy of a recorded private drainage easement or drainage acceptance agreement to the Engineering Department for the acceptance of any increase to volume and/or concentration of historical drainage flows onto adjacent property, prior to approval of the grading plan for the project.	

Last Revised 2/2/2023 Page 9 of 13



	2.43	Comply with the City of Ontario Flood Damage Prevention Ordinance (Ordinance No. 2409). The project site or a portion of the project site is within the Special Flood Hazard Area (SFHA) as indicated on the Flood Insurance Rate Map (FIRM) and is subject to flooding during a 100-year frequency storm. The site plan shall be subject to the provisions of the National Flood Insurance Program.		
	2.44	Other conditions: A. The applicant/developer shall pay a fee (approximately \$45,219.48) in-lieu of constructing the 96-inch storm drain line in Fern Avenue along the project frontage (B-5, VINE-V-1a). The final fee shall be determined by the City Engineer.		
	H. STORM WATER QUALITY / NATIONAL POLLUTANT DISCHARGE AND ELIMINATION SYSTEM (NPDES)			
	2.45	401 Water Quality Certification/404 Permit – Submit a copy of any applicable 401 Certification or 404 Permit for the subject project to the City project engineer. Development that will affect any body of surface water (i.e. lake, creek, open drainage channel, etc.) may require a 401 Water Quality Certification from the California Regional Water Quality Control Board, Santa Ana Region (RWQCB) and a 404 Permit from the United States Army Corps of Engineers (USACE). The groups of water bodies classified in these requirements are perennial (flow year round) and ephemeral (flow during rain conditions, only) and include, but are not limited to, direct connections into San Bernardino County Flood Control District (SBCFCD) channels. If a 401 Certification and/or a 404 Permit are not required, a letter confirming this from Applicant's engineer shall be submitted. Contact information: USACE (Los Angeles District) (213) 452-3414; RWQCB (951) 782-4130.		
	2.46	Submit a Water Quality Management Plan (WQMP). This plan shall be approved by the Engineering Department prior to approval of any grading plan. The WQMP shall be submitted, utilizing the current San Bernardino County Stormwater Program template, available at: http://www.sbcounty.gov/dpw/land/npdes.asp .		
	2.47	Design and construct a Connector Pipe Trash Screen or equivalent Trash Treatment Control Device, per catch basin located within or accepting flows tributary of a Priority Land Use (PLU) area that meets the Full Capture System definition and specifications, and is on the Certified List of the State Water Resources Control Board. The device shall be adequately sized per catch basin and include a deflector screen with vector control access for abatement application, vertical support bars, and removable component to facilitate maintenance and cleaning.		
	2.48	Other conditions:		
J. SPECIAL DISTRICTS				
	2.49	File an application, together with an initial deposit (if required), to establish a Community Facilities District (CFD) pursuant to the Mello-Roos Community Facilities District Act of 1982. The application and fee shall be submitted a minimum of four (4) months prior to final subdivision map approval, and the CFD shall be established prior to final subdivision map approval or issuance of building permits, whichever occurs first. The CFD shall be established upon the subject property to provide funding for various City services. An annual special tax shall be levied upon each parcel or lot in an amount to be determined. The special tax will be collected along with annual property taxes. The City shall be the sole lead agency in the formation of any CFD. Contact Investment and Revenue Resources at (909) 395-2341 to initiate the CFD application process.		
	2.50	Other conditions:		
	K. FIE	BER OPTIC		
	2.51	A fiber optic line is available for connection by this project in (Ref: Fiber Optic Drawing Number:)		
	2.52	Design and construct fiber optic system to provide access to the City's conduit and fiber optic system per the City's Fiber Optic Master Plan. Building entrance conduits shall start from the closest OntarioNet hand hole constructed along the project frontage in the ROW and shall terminate in the main telecommunications room for each building. Conduit infrastructure shall interconnect with the primary and/or secondary backbone fiber optic conduit system at the nearest OntarioNet hand hole. Generally located along the frontage on Fern, see Fiber Optic Exhibit herein.		
\boxtimes	2.53	Refer to the City's Fiber Optic Master Plan for design and layout guidelines. Contact the Broadband Operations Department at (909) 395-2000, regarding this requirement		

Page 10 of 13 Last Revised 2/2/2023

Project File No. PUD22-003, PMTT22-015, PDEV22-024 Project Engineer: David Zurita DAB Date: February 22, 2023



3.	PRIO	R TO ISSUANCE OF A CERTIFICATE OF OCCUPANCY, APPLICANT SHALL:	
	3.01	Set new monuments in place of any monuments that have been damaged or destroyed as a result of construction of the subject project. Monuments shall be set in accordance with City of Ontario standards and to the satisfaction of the City Engineer.	
	3.02	Complete all requirements for recycled water usage.	
		☐ 1) Procure from the OMUC a copy of the letter of confirmation from the California Department of Public Health (CDPH) that the Engineering Report (ER) has been reviewed and the subject site is approved for the use of recycled water.	
		☐ 2) Obtain clearance from the OMUC confirming completion of recycled water improvements and passing of shutdown tests and cross connection inspection, upon availability/usage of recycled water.	
		☐ 3) Complete education training of on-site personnel in the use of recycled water, in accordance with the ER, upon availability/usage of recycled water.	
	3.03	The applicant/developer shall submit all final survey documents prepared by a Licensed Surveyor registered in the State of California detailing all survey monuments that have been preserved, revised, adjusted or set along with any maps, corner records or Records of Survey needed to comply with these Conditions of Approvals and the latest edition of the California Professional Land Survey Act. These documents are to be reviewed and approved by the City Survey Office.	
	3.04	Ontario Ranch Projects: For developments located at an intersection of any two collector or arterial streets, the applicant/developer shall set a monument if one does not already exist at that intersection. Contact the City Survey office for information on reference benchmarks, acceptable methodology and required submittals.	
\boxtimes	3.05	Confirm payment of all Development Impact Fees (DIF) to the Building Department.	
	3.06	Submit electronic copies (PDF and Auto CAD format) of all approved improvement plans, studies and reports (i.e. hydrology, traffic, WQMP, etc.).	
4.	PRIC	R TO FINAL ACCEPTANCE, APPLICANT SHALL:	
\boxtimes	4.01	Complete all Conditions of Approval listed under Sections 1-3 above.	
	4.02	Pay all outstanding fees pursuant to the City of Ontario Municipal Code, including but not limited to, plan check fees, inspection fees and Development Impact Fees.	
	4.03	The applicant/developer shall submit a written request for the City's final acceptance of the project addressed to the City Project Engineer. The request shall include a completed Acceptance and Bond Release Checklist, state that all Conditions of Approval have been completed and shall be signed by the applicant/developer. Upon receipt of the request, review of the request shall be a minimum of 10 business days. Conditions of Approval that are deemed incomplete by the City will cause delays in the acceptance process.	
	4.04	Submit record drawings (PDF) for all public improvements identified within Section 2 of these Conditions of Approval.	

Last Revised 2/2/2023 Page 11 of 13 Project File No. PUD22-003, PMTT22-015, PDEV22-024 Project Engineer: David Zurita

DAB Date: February 22, 2023



EXHIBIT 'A'

ENGINEERING DEPARTMENTFirst Plan Check Submittal Checklist

Project Number: PDEV22-024, and/or Parcel Map No. 20554

The following items are required to be included with the first plan check submittal:

1.	\boxtimes	A copy of this check list
2.		Payment of fee for Plan Checking
3.		One (1) copy of Engineering Cost Estimate (on City form) with engineer's wet signature and stamp.
4.	\boxtimes	One (1) copy of project Conditions of Approval
5.	\boxtimes	Include a PDF (electronic submittal) of each required improvement plan at every submittal.
6.	sho	Two (2) sets of Potable and Recycled Water demand calculations (include water demand calculations wing low, average and peak water demand in GPM for the proposed development and proposed water er size).
7.		Three (3) sets of Public Street improvement plan with street cross-sections
8.		Four (4) sets of Public Water improvement plan (include water demand calculations showing low, average peak water demand in GPM for the proposed development and proposed water meter size)
9.	low,	Four (4) sets of Recycled Water improvement plan (include recycled water demand calculations showing average and peak water demand in GPM for the proposed development and proposed water meter size an exhibit showing the limits of areas being irrigated by each recycled water meter)
10.		Four (4) sets of Public Sewer improvement plan
11.		Five (5) sets of Public Storm Drain improvement plan
12.		Three (3) sets of Public Street Light improvement plan
13.		Three (3) sets of Signing and Striping improvement plan
14.	\boxtimes	Three (3) sets of Fiber Optic plan (include Auto CAD electronic submittal)
15.		Three (3) sets of HOA Landscape improvement plans. Show corner sight line distance per engineering dard drawing 1309.
16.		Five (5) sets of CFD Landscape improvement plans. Show corner sight line distance per engineering idard drawing 1309.
17.	exis	Three (3) sets of Dry Utility plans within public right-of-way (at a minimum the plans must show sting and ultimate right-of-way, curb and gutter, proposed utility location including centerline ensions, wall to wall clearances between proposed utility and adjacent public line, street work aired per Standard Drawing No. 1306. Include Auto CAD electronic submittal)
18.	mod	Three (3) sets of Traffic Signal improvement plan and One (1) copy of Traffic Signal Specifications with lified Special Provisions. Please contact the Traffic Division at (909) 395-2154 to obtain Traffic Signal cifications.
19.		Two (2) copies of Water Quality Management Plan (WQMP), including one (1) copy of the approved iminary WQMP (PWQMP).

Last Revised 2/2/2023 Page 12 of 13

Project File No. PUD22-003, PMTT22-015, PDEV22-024

29. Other: Final USM per OMUC Requirements

Project Engineer: David Zurita DAB Date: February 22, 2023



20. ☐ One (1) copy of Hydrology/Drainage study
21. ☐ One (1) copy of Soils/Geology report
22. ☐ Payment for Final Map/Parcel Map processing fee
23. ☐ Three (3) copies of Final Map/Parcel Map
24. ☐ One (1) copy of approved Tentative Map
25. ☐ One (1) copy of Preliminary Title Report (current within 30 days)
26. ☐ One (1) copy of Traverse Closure Calculations
27. ☐ One (1) set of supporting documents and maps (legible copies): referenced improvement plans (full size), referenced record final maps/parcel maps (full size, 18"x26"), Assessor's Parcel map (full size, 11"x17"), recorded documents such as deeds, lot line adjustments, easements, etc.
28. ☐ Two (2) copies of Engineering Report and an electronic file (include PDF format electronic submittal) for recycled water—use

Last Revised 2/2/2023 Page 13 of 13

CITY OF ONTARIO LANDSCAPE PLANNING DIVISION

Sign Off

12/1/22

Jamie Richardson, Sr. Landscape Planner Date

CONDITIONS OF APPROVAL

303 East "B" Street, Ontario, CA 91764

Reviewer's Name: Phone: Jamie Richardson, Sr. Landscape Planner (909) 395-2615 D.A.B. File No.: Case Planner: PDEV22-024, PMTT22-015, related PUD-22-003 Elly Antuna Project Name and Location: New Multi-Plex 213. N Fern Street Applicant/Representative: Tamara Soussan tsoussan@cox.net (949) 857-4763 4501 Elm Tree Lane Irvine, CA 92612 Preliminary Plans (10/31/2022) meet the Standard Conditions for New Development X and have been approved considering that the following conditions below be met upon submittal of the landscape construction documents. Preliminary Plans (dated) have not been approved. Corrections noted below are required before Preliminary Landscape Plan approval. A RESPONSE SHEET IS REQUIRED WITH RESUBMITTAL OR PLANS WILL BE RETURNED AS INCOMPLETE. Landscape construction plans with plan check number may be emailed to:

Civil/Site Plans/Tract Map

landscapeplancheck@ontarioca.gov

- 1. Show transformers set back 5' from paying all sides. Coordinate with landscape plans.
- 2. Show backflow devices set back 4' from paying on all sides. Locate on level grade.
- 3. Locate utilities including light standards, fire hydrants, water, drain, and sewer lines to not conflict with required tree locations—coordinate civil plans with landscape plans.
- 4. Note for compaction to be no greater than 85% in landscape areas. All finished grades at 1 ½" below finished surfaces. Slopes to be maximum 3:1.
- 5. Add Note to Grading and Landscape Plans: Landscape areas where compaction has occurred due to grading activities and where trees or stormwater infiltration areas are located shall be loosened by soil fracturing. For trees, a 12'x12'x18" deep area; for stormwater infiltration, the entire area shall be loosened. Add the following information on the plans: The backhoe method of soil fracturing shall be used to break up compaction. A 4" layer of Compost is spread over the soil surface before fracturing is begun. The backhoe shall dig into the soil lifting and then drop the soil immediately back into the hole. The bucket then moves to the adjacent soil and repeats. The Compost falls into the spaces between the soil chunks created. Fracturing shall leave the soil surface quite rough with large soil clods. These must be broken by additional tilling. Tilling in more Compost to the surface after fracturing per the soil report will help create an A horizon soil. Imported or reused Topsoil can be added on top of the fractured soil as needed for grading. The Landscape Architect shall be present during this process and provide certification of the soil fracturing. For additional reference, see Urban Tree Foundation Planting Soil Specifications.

Landscape Plans

- 6. Locate light standards, fire hydrants, water, and sewer lines to not conflict with required tree locations. Coordinate civil plans with landscape plans. Show utilities on landscape plans.
- 7. Show all utilities on the landscape plans. Coordinate so utilities are clear of tree locations.

- 8. Note on landscape plans: Compaction to be no greater than 85% at landscape areas. All finished grades at 1 ½" below finished surfaces. Slopes to be maximum 3:1.
- 9. Plant material shall be designed and installed at 2/3 mature diameter. Planters shall be planted to fill in 100% at maturity.
- 10. Show 8' diameter of mulch only at new trees. Detail irrigation dripline outside of mulched root zone.
- 11. Designer or developer to provide agronomical soil testing and include a report on landscape construction plans.
- 12. Call out all fences and walls, materials proposed, and heights.
- 13. Show 25% of trees as California native (Platanus racemosa, Quercus agrifolia, Quercus wislizenii, Quercus douglasii, Cercis occidentalis, etc.) in appropriate locations.
- 14. Landscape construction plans shall meet the requirements of the Landscape Development Guidelines. See http://www.ontarioca.gov/landscape-planning/standards
- 15. After a project's entitlement approval, the applicant shall pay all applicable fees for landscape plan check and inspections at a rate established by resolution of the City Council. Landscape construction plans with building permit number for plan check may be emailed to: landscapeplancheck@ontarioca.gov



CITY OF ONTARIO MEMORANDUM

TO: Elly Antuna, Associate Planner

Planning Department

FROM: Paul Ehrman, Sr. Deputy Fire Chief/Fire Marshal

Fire Department

DATE: May 23, 2022

SUBJECT: PDEV22-024 - A Development Plan to construct three multiple-family

dwellings on 0.09-acre of land located at 213 North Fern Street, within the Holt Boulevard District (LUA-3) of the Downtown Mixed Use (MU-1) zoning district (APN: 1048-572-06). Related Files: PUD-22-003 and

PMTT22-015.

☐ The plan <u>does</u> adequately address Fire Department requirements at this time.

SITE AND BUILDING FEATURES:

A. 2019 CBC Type of Construction: Type V-B

B. Type of Roof Materials: Ordinary

C. Ground Floor Area(s): 4,242 Sq. Ft.

D. Number of Stories: 2

E. Total Square Footage: Approximately 8,500 Sq. Ft.

F. 2019 CBC Occupancy Classification(s): R-2

CONDITIONS OF APPROVAL:

1.0 GENERAL

- I.1 The following are the Ontario Fire Department ("Fire Department") requirements for this development project, based on the current edition of the California Fire Code (CFC), and the current versions of the Fire Prevention Standards ("Standards.") It is recommended that the applicant or developer transmit a copy of these requirements to the on-site contractor(s) and that all questions or concerns be directed to the Bureau of Fire Prevention, at (909) 395-2029. For copies of Ontario Fire Department Standards please access the City of Ontario web site at www.ontarioca.gov/Fire/Prevention.

2.0 FIRE DEPARTMENT ACCESS

- ∑ 2.1 Fire Department vehicle access roadways shall be provided to within 150 ft. of all portions of the exterior walls of the first story of any building, unless specifically approved. Roadways shall be paved with an all-weather surface and shall be a minimum of twenty-four (24) ft. wide. See Standard #B-004.

- ∑ 2.6 Security gates or other barriers on fire access roadways shall be provided with a Knox brand key switch or padlock to allow Fire Department access. See <u>Standards #B-003</u>, <u>B-004</u> and <u>H-001</u>.

3.0 WATER SUPPLY

4.0 FIRE PROTECTION SYSTEMS

- ☑ 4.2 Underground fire mains which cross property lines shall be provided with CC & R, easements, or reciprocating agreements, and shall be recorded on the titles of affected properties, and copies of same shall be provided at the time of fire department plan check. The shared use of private fire mains or fire pumps is allowable only between immediately adjacent properties and shall not cross any public street.
- 4.3 An automatic fire sprinkler system is required. The system design shall be in accordance with National Fire Protection Association (NFPA) Standard 13. All new fire sprinkler systems, except those in single family dwellings, which contain twenty (20) sprinkler heads or more shall be monitored by an approved listed supervising station. An application along with detailed plans shall be submitted, and a construction permit shall be issued by the Fire Department, prior to any work being done.

- △ 4.6 A fire alarm system is required. The system design shall be in accordance with National Fire Protection Association (NFPA) Standard 72. An application along with detailed plans shall be submitted, and a construction permit shall be issued by the Fire Department, prior to any work being done.

5.0 BUILDING CONSTRUCTION FEATURES

- ∑ 5.1 The developer/general contractor is to be responsible for reasonable periodic cleanup of the development during construction to avoid hazardous accumulations of combustible trash and debris both on and off the site.
- ∑ 5.3 Single station smoke alarms and carbon monoxide alarms are required to be installed per the California Building Code and the California Fire Code.
- ∑ 5.5 All residential chimneys shall be equipped with an approved spark arrester meeting the requirements of the California Building Code.



CITY OF ONTARIO MEMORANDUM

TO: Elly Antuna, Associate Planner

Planning Department

FROM: Paul Ehrman, Sr. Deputy Fire Chief/Fire Marshal

Fire Department

DATE: May 23, 2022

SUBJECT: PMTT22-015 - A Tentative Tract Map for condominium purposes,

subdividing approximately 0.09-acre of land into three residential condominium units/lots to facilitate the development of three multiple-family dwellings located at 213 North Fern Street, within the Holt Population of the Downtown Mixed Use (MIL 1) repring

Boulevard District (LUA-3) of the Downtown Mixed Use (MU-1) zoning district (APN: 1048-572-06). Related Files: PUD-22-003 and PDEV22-

024.

☐ The plan <u>does</u> adequately address Fire Department requirements at this time.

No comments. See PDEV22-024)



CITY OF ONTARIO MEMORANDUM

TO: Elly Antuna, Associate Planner

FROM: Officer Tony Galban, Police Department

DATE: May 17, 2022

SUBJECT: PDEV22-024: A DEVELOPMENT PLAN APPROVAL TO A CONSTRUCT

3 MULTIPLE-FAMILY DWELLINGS AT 213 N FERN STREET.

RELATED FILE: PMTT22-015.

The "Standard Conditions of Approval" contained in Resolution No. 2017-027 apply. The applicant shall read and be thoroughly familiar with these conditions, including but not limited to, the requirements listed below.

- Areas outside apartments, duplexes, and condominiums, are to be provided with a photocell operated exterior lighting system, which switches on at sunset and switches off at sunrise. This is to include walkways, doorways, and other areas used by the public and common areas. Minimum 0.5 foot-candle of light shall be maintained in all common areas. Planned landscaping shall not obstruct lighting.
- During hours of darkness, all parking lots and carports shall be provided with minimum one foot-candle of light, measured on the parking surface. Lighting devices shall be fully protected with weather and vandalism resistant covers.
- The Applicant shall comply with all construction site security requirements as stated in the Standard Conditions. This includes the provisions for perimeter lighting, site lighting, fencing and/or uniformed security.
- Maintain all landscaping on property to a standard that all ground covering shrubbery and hedges are no taller than 2 feet (24") and the lower canopy of all trees is no lower than 6 feet (72").

The Applicant is invited to call Tony Galban at (909) 408-1006 with any questions regarding these conditions.

AIRPORT LAND USE COMPATIBILITY PLANNING CONSISTENCY DETERMINATION REPORT



Project File No.:	PDEV22-024, P	UD-22-003 & PMTT22-015		Reviewed By:	
Address: 213 North Fern St				Lorena Mejia	
APN: 1048-572-06				Contact Info:	
Existing Land Use:	909-395-2276				
				Project Planner:	
Proposed Land Use:		h development standards, Development its & Tentative Parcel Map for condo p		Elly Antuna	
Site Acreage:	0.09	Proposed Structure Heig	ht: 26 FT	Date: 6/9/2022	
ONT-IAC Projec	t Review: n	u/a		CD No.: 2022-025	
Airport Influence	Area:	ONT		PALU No.: n/a	
TI	ne project i	s impacted by the follow	ing ONT ALUCP Compa	tibility Zones:	
Safe	ty	Noise Impact	Airspace Protection	Overflight Notification	
Zone 1 Zone 1A Zone 2 Zone 3 Zone 4 Zone 5 Zone 1	Zo	75+ dB CNEL 70 - 75 dB CNEL 65 - 70 dB CNEL √ 60 - 65 dB CNEL ct is impacted by the followe 2 Zone 3	High Terrain Zone FAA Notification Surfaces Airspace Obstruction Surfaces Airspace Avigation Easement Area Allowable Height: 95 FT owing Chino ALUCP Sate		
Allowable Heig	int:				
		CONSISTENCY	DETERMINATION		
This proposed Project is:					
The proposed project is located within the Airport Influence Area of Ontario International Airport (ONT) and was evaluated and found to be consistent with the policies and criteria of the Airport Land Use Compatibility Plan (ALUCP) for ONT.					
Airport Planner Signature:					

AIRPORT LAND USE COMPATIBILITY PLANNING CONSISTENCY DETERMINATION REPORT

CD No.:	2022-025
PALU No.:	

PROJECT CONDITIONS

New Residential land uses are required to have a Recorded Overflight Notification appearing on the Property Deed and Title incorporating the following language:

(NOTICE OF AIRPORT IN VICINITY: This property is presently located in the vicinity of an airport, within what is known as an airport influence area. For that reason, the property may be subject to some of the annoyances or inconveniences associated with proximity to airport operations (for example: noise, vibration, or odors). Individual sensitivities to those annoyances can vary from person to person. You may wish to consider what airport annoyances, if any, are associated with the property before you complete your purchase and determine whether they are acceptable to you.)



DEVELOPMENT ADVISORY BOARD DECISION

February 22, 2023

303 East B Street, Ontario, California 91764 Phone: 909.395.2036 / Fax: 909.395.2420

DECISION NO.: [insert #]

FILE NO.: PDEV22-030

DESCRIPTION: A hearing to consider a Development Plan to construct a wireless telecommunication facility (Dish Wireless, LLC) consisting of a non-stealth antenna array installed on an existing SCE transmission tower, and a 150-square-foot ground-mounted equipment enclosure on 15.4 acres of land located on the east side of Deer Creek Loop, approximately 200 feet south of Elsinore Way, within the Non-Recreational Open Space land use district of the Creekside Specific Plan (APN: 1083-281-01); submitted by Dish Wireless, LLC. Planning Commission action is required.

PART 1: BACKGROUND & ANALYSIS

DISH WIRELESS, LLC. (herein after referred to as "Applicant") has filed an application requesting approval of a Development Plan, File No. PDEV22-030, as described in the subject of this Decision (herein after referred to as "Application" or "Project").

PROJECT SETTING: The Project site is comprised of 15.4 acres of land, owned by Southern California Edison ("SCE"), and located between Deer Creek Loop to the west and South Haven Avenue to the east, as depicted in Exhibit A: Project Location Map, attached. The Project site is presently being utilized as a plant nursery (CalMex Nursey) and the properties to the north and south are developed with residential subdivisions. Existing land uses, Policy Plan (general plan) and zoning designations, and specific plan land uses on and surrounding the Project site are as follows:

	Existing Land Use	Policy Plan Land Use Designation	Zoning Designation	Specific Plan Land Use Designation
Site:	SCE Easement/Plant Nursery	OS-NR (Open Space – Non-Recreation)	Creekside Specific Plan	Non-Recreational Open Space
North:	Single Family Residential	LDR Low Density Residential (2.1 – 5.0 du/ac)	Creekside Specific Plan	Single Family Residential
South:	Single Family Residential	LDR Low Density Residential (2.1 – 5.0 du/ac)	Creekside Specific Plan	Single Family Residential
East:	SCE Easement	OS-NR (Open Space – Non-Recreation)	Creekside Specific Plan	Non-Recreational Open Space
West:	Single Family Residential, SCE	LDR Low Density Residential (2.1 – 5.0	Creekside Specific Plan	Single Family Residential, Non-

Existing Land Use	Policy Plan Land Use Designation	Zoning Designation	Specific Plan Land Use Designation
	du/ac), OS-NR (Open Space – Non- Recreation)		Recreational Open Space

(1) <u>Background</u> — On June 10, 2022, the Applicant submitted a Development Plan application (File No. PDEV22-030) requesting to construct a wireless telecommunications facility consisting of a non-stealth antenna array installed on an existing SCE transmission tower and a 150-square-foot ground-mounted equipment enclosure. The proposed wireless telecommunications facility will help improve the wireless telecommunications services to the surrounding area (see Exhibit F: Propagation Maps).

The Development Code establishes a 3-tier review process for all wireless telecommunications facilities. The proposed Project is a non-stealth wireless telecommunication facility located less than 500 feet from existing residential properties and falls under the Tier 3 Review category. Tier 3 reviews require a Development Plan review, Development Advisory Board recommendation, and Planning Commission project approval.

- (2) <u>Site Design/Layout</u> The proposed non-stealth wireless telecommunication facility and equipment enclosure area will be located within the northwest quadrant of the Project site, approximately 80 feet south of the north property line and 65 feet east of Deer Creek Loop (west property line). The 150-square-foot (15 feet by 10 feet) equipment enclosure area will be located underneath the northeast riser-leg of the transmission tower and contain the wireless facility's operating equipment. The equipment enclosure will be screened from public view by a decorative masonry block wall and landscaping (see Exhibit B: Site Plan).
- (3) <u>Site Access/Parking</u> The wireless telecommunications facility would be accessed from Deer Creek Loop, via an existing 15-foot-wide driveway centrally located along the western property line. The Project is proposing a 12-foot-wide dirt road that connects the existing driveway to the SCE transmission tower for on-site access to the wireless facility. The Project has been conditioned for the dirt road to be paved with asphalt or other all-weather surface material. The Development Code requires one parking space and the Project is providing one parking space south of the transmission tower. A proposed 5-foot-wide walkway will connect the parking space to the south entrance of the equipment enclosure (see Exhibit C: Enlarged Site Plan). Wireless facilities are typically accessed one to two times per month for facility maintenance.
- (4) <u>Wireless Facility Design</u> The Applicant has proposed to mount three Dish Wireless antennas onto the existing 130-foot-tall SCE transmission tower, on the west, east, and north tower legs, at a proposed height of 69 feet measured to the top of the antenna array, as shown in the elevations (Exhibit D: Proposed Elevations). The equipment enclosure will be constructed of split-face masonry block, 8-feet-high, with a matching decorative cap designed to be complementary to the existing surrounding structures.

The proposed Project is consistent with the design guidelines set forth in the Ontario Development Code. The proposed non-stealth telecommunications facility meets the City's design guidelines and the proposed equipment will blend in with the existing SCE transmission tower.

- (5) <u>Landscaping</u> The Development Code requires wireless telecommunications facilities to be landscaped and provide appropriate screening trees and plantings. The existing plant nursery (CalMex Nursery) operating within the SCE Easement has improved the Project site with a 7-foot-wide landscape planter with mature shrubs and a 6-foot-high wrought iron fence along Deer Creek Loop (western street frontage). Also, the nursery provides an on-going inventory of plants and trees on-site that provides additional screening from the public street (See Exhibit E: Existing Landscape Photo). However, the Project has been conditioned to maintain the landscape planter and plant material along the western property line should the plant nursery cease to operate on the Project site.
- (6) <u>Signage</u> All Project signage is required to comply with sign regulations provided in Ontario Development Code Division 8.1. Prior to the issuance of a Building Permit for the installation of any new on-site signage, the Applicant is required to submit Sign Plans for Planning Department review and approval.

PUBLIC NOTIFICATION: Public notification is not required, as the Development Advisory Board is acting in its capacity as an advisory board to the Planning Commission. Public notification is required prior to the Planning Commission hearing on the Project.

CORRESPONDENCE: As of the preparation of this Decision, Planning Department staff has not received any written or verbal communications from the owners of properties surrounding the Project site or from the public in general, regarding the subject application.

DEPARTMENT REVIEWS: Each City department has been provided the opportunity to review and comment on the subject application and recommend conditions of approval to be imposed upon the application. At the time of the Decision preparation, recommended conditions of approval were provided and are attached to this report.

AlrPORT LAND USE COMPATIBILITY PLAN (ALUCP) COMPLIANCE: The California State Aeronautics Act (Public Utilities Code Section 21670 et seq.) requires that an Airport Land Use Compatibility Plan be prepared for all public use airports in the State; and requires that local land use plans and individual development proposals must be consistent with the policies set forth in the adopted Airport Land Use Compatibility Plan. On April 19, 2011, the City Council of the City of Ontario approved and adopted the ONT ALUCP, establishing the Airport Influence Area for Ontario International Airport, which encompasses lands within parts of San Bernardino, Riverside, and Los Angeles Counties, and limits future land uses and development within the Airport Influence Area, as they relate to noise, safety, airspace protection, and overflight impacts of current and future airport activity. As the recommending body for the Project, the Development Advisory

Board has reviewed and considered the facts and information contained in the Application and supporting documentation against the ONT ALUCP compatibility factors, including [1] Safety Criteria (ONT ALUCP Table 2-2) and Safety Zones (ONT ALUCP Map 2-2), [2] Noise Criteria (ONT ALUCP Table 2-3) and Noise Impact Zones (ONT ALUCP Map 2-3), [3] Airspace protection Zones (ONT ALUCP Map 2-4), and [4] Overflight Notification Zones (ONT ALUCP Map 2-5). As a result, the Development Advisory Board, therefore, finds and determines that the Project, when implemented in conjunction with the conditions of approval, will be consistent with the policies and criteria set forth within the ONT ALUCP.

COMPLIANCE WITH THE ONTARIO PLAN: The proposed Project is consistent with the principles, goals and policies contained within the Vision, Governance, Policy Plan (general plan), and City Council Priorities components of The Ontario Plan ("TOP"). More specifically, the goals and policies of TOP that are furthered by the proposed Project are as follows:

(1) City Council Goals.

- Invest in the Growth and Evolution of the City's Economy
- Operate in a Businesslike Manner
- Focus Resources in Ontario's Commercial and Residential Neighborhoods
- Invest in the City's Infrastructure (Water, Streets, Sewers, Parks, Storm Drains and Public Facilities)

(2) <u>Governance</u>.

Decision Making:

- <u>Goal G1</u>: Sustained decision-making that consistently moves Ontario towards its Vision by using The Ontario Plan as a framework for assessing choices.
- ➤ <u>G 1-2. Long-term Benefit</u>. We require decisions to demonstrate and document how they add value to the community and support the Ontario Vision.

(3) Policy Plan (General Plan)

Land Use Element:

- Goal LU-2 Compatibility: Compatibility between a wide range of uses and a resultant urban patterns and forms.
- ➤ <u>LU-2.6 Infrastructure Compatibility</u>. We require infrastructure to be aesthetically pleasing and in context with the community character.

Community Economics Element:

- ➤ <u>CE-2.1 Development Projects</u>. We require new development and redevelopment to create unique, high-quality places that add value to the community.
- ➤ <u>CE-2.2 Development Review</u>. We require those proposing new development and redevelopment to demonstrate how their Projects will create appropriately unique, functional, and sustainable places that will compete well with their competition within the region.
- ➤ <u>CE-2.4 Protection of Investment</u>. We require that new development and redevelopment protect existing investment by providing architecture and urban design of equal or greater quality.
- ➤ <u>CE-2.5 Private Maintenance</u>. We require adequate maintenance, upkeep, and investment in private property because proper maintenance on private property protects property values.

Community Design Element:

- ➤ <u>CD-1.3 Existing Neighborhoods</u>. We require the existing character of viable residential and non-residential neighborhoods be preserved, protected, and enhanced.
- <u>Goal CD-2 Design Quality</u>: A high level of design quality resulting in neighborhoods, public spaces, parks, and streetscapes that are attractive, safe, functional, human-scale, and distinct.
- ➤ <u>CD-2.13 Entitlement Process</u>. We work collaboratively with all stakeholders to ensure a high degree of certainty in the efficient review and timely processing of all development plans and permits.
- <u>Goal CD-5 Protection of Investment</u>: A sustained level of maintenance and improvement of properties, buildings, and infrastructure that protects the property values and encourages additional public and private investments.
- ➤ <u>CD-5.1 Maintenance of Buildings and Property</u>. We require all public and privately-owned buildings and property (including trails and easements) to be properly and consistently maintained.
- ➤ <u>CD-5.2 Maintenance of Infrastructure</u>. We require the continual maintenance of infrastructure.

HOUSING ELEMENT COMPLIANCE: The Project is consistent with the Housing Element of the Policy Plan (general plan) component of The Ontario Plan, as the Project site is not one of the properties in the Housing Element Sites contained in Tables B-1 and B-2 (Housing Element Sites Inventory) of the Housing Element Technical Report.

PART 2: RECITALS

WHEREAS, the Application is a Project pursuant to the California Environmental Quality Act, commencing with Public Resources Code Section 21000 (hereinafter referred to as "CEQA"); and

WHEREAS, the Project is exempt from CEQA pursuant to a categorical exemption (listed in CEQA Guidelines Article 19, commencing with Section 15300) and the application of that categorical exemption is not barred by one of the exceptions set forth in CEQA Guidelines Section 15300.2; and

WHEREAS, Ontario Development Code Table 2.02-1 (Review Matrix) grants the Development Advisory Board ("DAB") the responsibility and authority to review and make recommendation to the Planning Commission on the subject Application; and

WHEREAS, all members of the DAB of the City of Ontario were provided the opportunity to review and comment on the Application, and no comments were received opposing the proposed development; and

WHEREAS, the Project has been reviewed for consistency with the Housing Element of the Policy Plan component of The Ontario Plan, as State Housing Element law (as prescribed in Government Code Sections 65580 through 65589.8) requires that development Projects must be consistent with the Housing Element, if upon consideration of all its aspects, it is found to further the purposes, principals, goals, and policies of the Housing Element; and

WHEREAS, the Project is located within the Airport Influence Area of Ontario International Airport, which encompasses lands within parts of San Bernardino, Riverside, and Los Angeles Counties, and is subject to, and must be consistent with, the policies and criteria set forth in the Ontario International Airport Land Use Compatibility Plan (hereinafter referred to as "ONT ALUCP"), which applies only to jurisdictions within San Bernardino County, and addresses the noise, safety, airspace protection, and overflight impacts of current and future airport activity; and

WHEREAS, City of Ontario Development Code Division 2.03 (Public Hearings) prescribes the manner in which public notification shall be provided and hearing procedures to be followed, and all such notifications and procedures have been completed; and

WHEREAS, on February 22, 2023, the DAB of the City of Ontario conducted a hearing on the Application and concluded said hearing on that date; and

WHEREAS, all legal prerequisites to the adoption of this Decision have occurred.

PART 3: THE DECISION

NOW, THEREFORE, IT IS HEREBY FOUND, DETERMINED AND DECIDED by the Development Advisory Board of the City of Ontario as follows:

<u>SECTION 1</u>: <u>Environmental Determination and Findings</u>. As the recommending body for the Project, the DAB has reviewed and considered the information contained in the administrative record for the Project, including all written and oral evidence provided during the comment period. Based upon the facts and information contained in the administrative record, including all written and oral evidence presented to the DAB, the DAB finds as follows:

- (1) The Project is categorically exempt from the requirements of the California Environmental Quality Act (CEQA) pursuant to Section 15303 (Class 3, New Construction or Conversion of Small Structures) of the CEQA Guidelines, which consists of the construction and location of limited numbers of new, small facilities or structure; installation of small new structures from one use to another where only minor modifications are made in the exterior of the structure.
- (2) The application of the categorical exemption is not barred by one of the exceptions set forth in CEQA Guidelines Section 15300.2; and
- (3) The determination of CEQA exemption reflects the independent judgment of the DAB.

<u>SECTION 2</u>: <u>Concluding Facts and Reasons</u>. Based upon the substantial evidence presented to the DAB during the above-referenced hearing and upon the facts and information set forth in Parts I (Background and Analysis) and II (Recitals), above, and the determinations set forth in Sections 1, above, the DAB hereby concludes as follows:

- (1) The proposed development at the proposed location is consistent with the goals, policies, plans and exhibits of the Vision, Policy Plan (General Plan), and City Council Priorities components of The Ontario Plan. The proposed Project is located within the Non-Recreational Open Space land use district of the TOP 2050 Policy Plan Land Use Map, and the Non-Recreational Open Space land use district of the Creekside Specific Plan. The development standards and conditions under which the proposed Project will be constructed and maintained, is consistent with the goals, policies, plans, and exhibits of the Vision, Policy Plan (General Plan), and City Council Priorities components of The Ontario Plan; and
- (2) The proposed development is compatible with those on adjoining sites in relation to location of buildings, with particular attention to privacy, views, any physical constraint identified on the site and the characteristics of the area in which the site is located. The Project has been designed consistent with the requirements of the City of Ontario Development Code and the Non-Recreational Open Space land use district of the Creekside Specific Plan, including standards relative to the particular land use proposed (non-stealth wireless communication facility), as well as building intensity, building and

parking setbacks, building height, number of off-street parking and loading spaces, onsite and off-site landscaping, and fences, walls and obstructions; and

- (3) The proposed development will complement and/or improve upon the quality of existing development in the vicinity of the Project and the minimum safeguards necessary to protect the public health, safety and general welfare have been required of the proposed Project. The Development Advisory Board has required certain safeguards, and impose certain conditions of approval, which have been established to ensure that: [i] the purposes of the Creekside Specific Plan are maintained; [ii] the Project will not endanger the public health, safety or general welfare; [iii] the Project will not result in any significant environmental impacts; [iv] the Project will be in harmony with the area in which it is located; and [v] the Project will be in full conformity with the Vision, City Council Priorities and Policy Plan components of The Ontario Plan, and the Creekside Specific Plan; and
- (4) The proposed development is consistent with the development standards and design guidelines set forth in the Development Code, or applicable specific plan or planned unit development. The proposed Project has been reviewed for consistency with the general development standards and guidelines of the Creekside Specific Plan and Development Code that are applicable to the proposed Project, including building intensity, building and parking setbacks, building height, amount of off-street parking and loading spaces, parking lot dimensions, design and landscaping, on-site landscaping, and fences and walls, as well as those development standards and guidelines specifically related to the particular land use being proposed (non-stealth wireless communication facility). As a result of this review, the Development Advisory Board has determined that the Project, when implemented in conjunction with the conditions of approval, will be consistent with the development standards and guidelines described in the Creekside Specific Plan and Development Code.
- <u>SECTION 3</u>: <u>Development Advisory Board Action</u>. Based on the findings and conclusions set forth in Sections 1 through 2, above, the DAB hereby recommends the Planning Commission APPROVES the Application subject to each and every condition set forth in the Conditions of Approval included as Attachment A of this Decision and incorporated herein by this reference.
- <u>SECTION 4</u>: <u>Indemnification</u>. The Applicant shall agree to defend, indemnify, and hold harmless, the City of Ontario or its agents, officers, and employees from any claim, action or proceeding against the City of Ontario or its agents, officers or employees to attack, set aside, void or annul this approval. The City of Ontario shall promptly notify the applicant of any such claim, action or proceeding, and the City of Ontario shall cooperate fully in the defense.
- <u>SECTION 5</u>: <u>Custodian of Records</u>. The documents and materials that constitute the record of proceedings on which these findings have been based are located at the City of Ontario City Hall, 303 East "B" Street, Ontario, California 91764. The custodian for

Development Advisory Board Decision File No. PDEV22-030 February 22, 2023

these records is the City Clerk of the City of Ontario. The rinspection by any interested person, upon request.	ecords are available for
APPROVED AND ADOPTED this 22nd day of February 202	23.
Development /	Advisory Board Chairman
Development 7	Advisory bodia Chairman

Exhibit A: PROJECT LOCATION MAP



Exhibit B: SITE PLAN

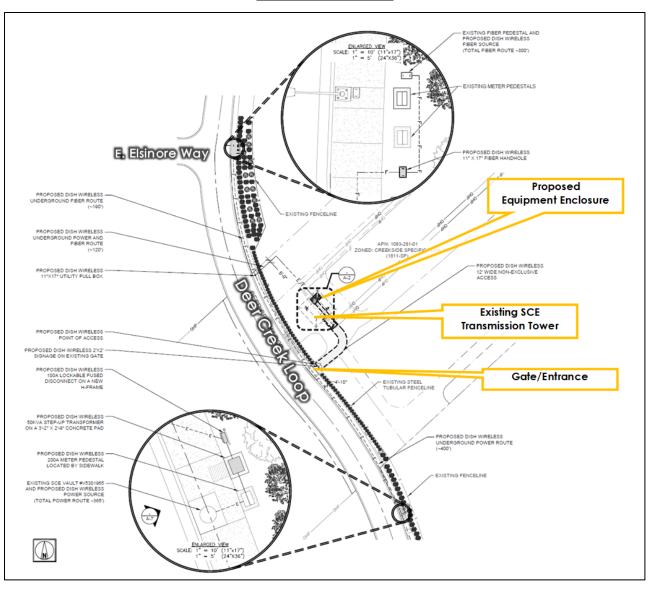


Exhibit C: ENLARGED SITE PLAN

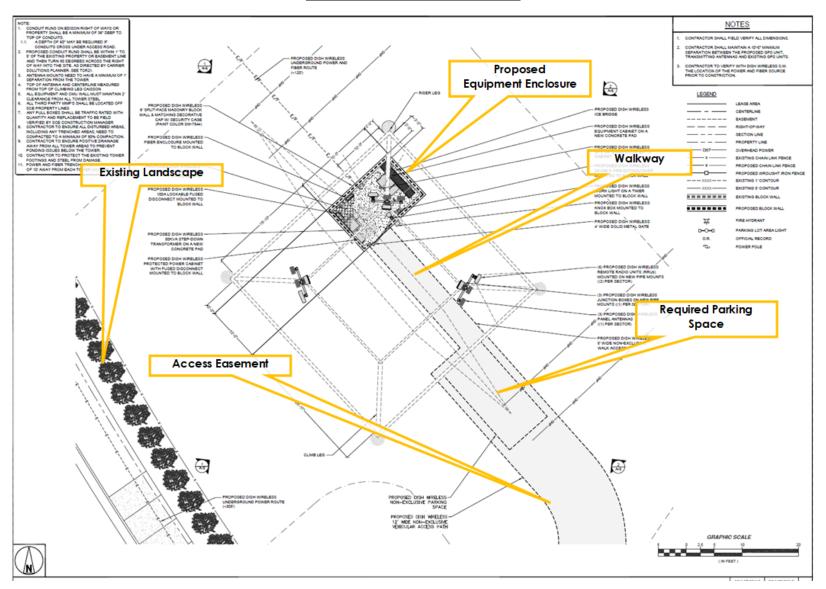


Exhibit C: ENLARGED SITE PLAN CONTINUED

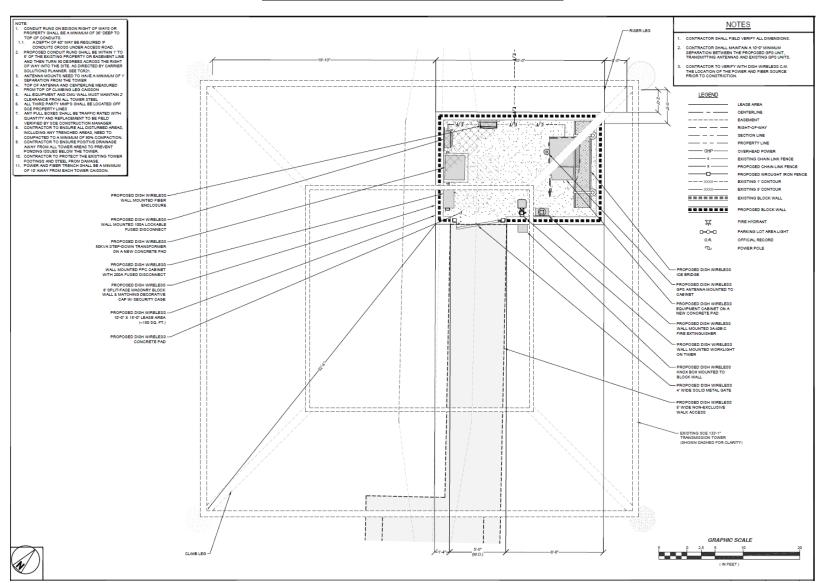
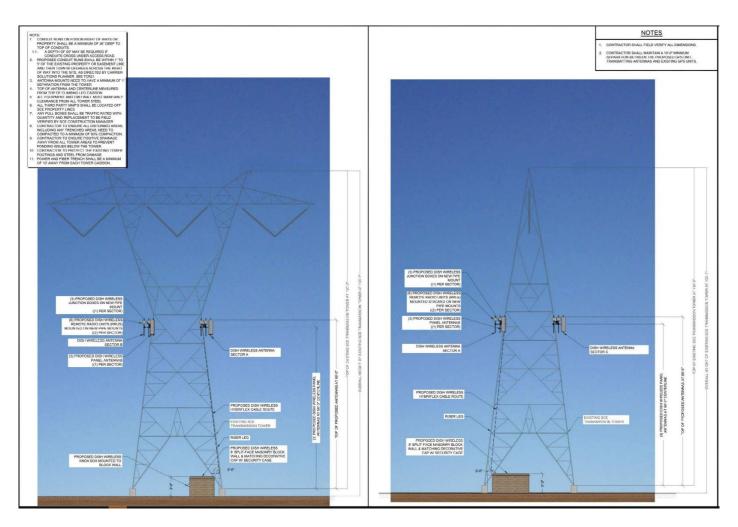


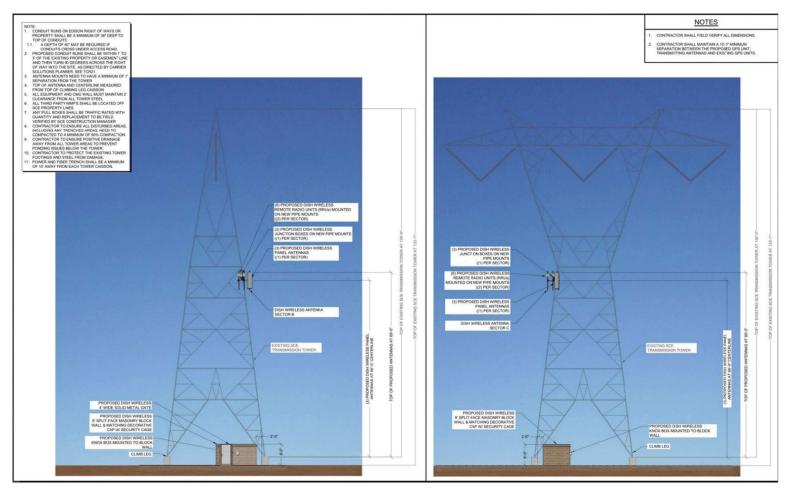
Exhibit D: PROPOSED ELEVATIONS



Proposed Northeast Elevations

Proposed Northwest Elevations

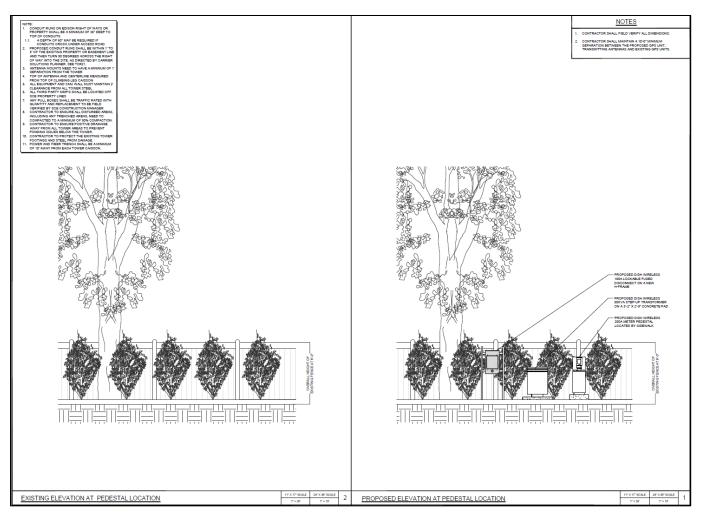
Exhibit D: PROPOSED ELEVATIONS CONTINUED



Proposed Southeast Elevations

Proposed Southwest Elevations

Exhibit D: PROPOSED ELEVATIONS CONTINUED



Existing Elevation at Pedestal Location

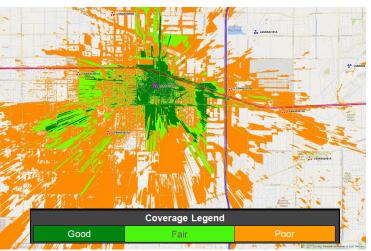
Proposed Elevation at Pedestal Location

Exhibit E: EXISTING LANDSCAPE PHOTO




Exhibit F: PROPAGATION MAPS


Individual Contribution



Network Included Without the Site



Network Included With the Site



Attachment A: Conditions of Approval

(Conditions of Approval follow this page)



LAND DEVELOPMENT DIVISION CONDITIONS OF APPROVAL

303 East B Street, Ontario, California 91764 Phone: 909.395.2036 / Fax: 909.395.2420

Date Prepared: 1/30/2023

File No: PDEV22-030

Project Description: A hearing to consider a Development Plan to construct a wireless telecommunication facility (Dish Wireless, LLC) consisting of a non-stealth antenna array installed on an existing SCE transmission tower, and a 150-square-foot ground-mounted equipment enclosure on 15.4 acres of land located on the east side of Deer Creek Loop, approximately 200 feet south of Elsinore Way, within the Non-Recreational Open Space land use district of the Creekside Specific Plan (APN: 1083-281-01); **submitted by Dish Wireless, LLC. Planning Commission action is required.**

Prepared By: Cristal Nava, Administrative Intern - Planning

<u>Phone</u>: 909.395.2421 (direct) <u>Email</u>: Cnava@ontarioca.gov

The Planning Department, Land Development Section, conditions of approval applicable to the above-described Project, are listed below. The Project shall comply with each condition of approval listed below:

- **1.0 Standard Conditions of Approval.** The project shall comply with the *Standard Conditions* for New Development, adopted by City Council Resolution No. 2017-027 on April 18, 2017. A copy of the *Standard Conditions* for New Development may be obtained from the Planning Department or City Clerk/Records Management Department.
- **2.0 Special Conditions of Approval.** In addition to the *Standard Conditions for New Development* identified in condition no. 1.0, above, the project shall comply with the following special conditions of approval:

2.1 Time Limits.

- (a) Development Plan approval shall become null and void 2 years following the effective date of application approval, unless a building permit is issued and construction is commenced, and diligently pursued toward completion, or a time extension has been approved by the Planning Director. This condition does not supersede any individual time limits specified herein, or any other departmental conditions of approval applicable to the Project, for the performance of specific conditions or improvements.
- **2.2** <u>General Requirements.</u> The Project shall comply with the following general requirements:
- (a) All construction documentation shall be coordinated for consistency, including, but not limited to, architectural, structural, mechanical, electrical, plumbing, landscape

File No.: PDEV22-030

and irrigation, grading, utility and street improvement plans. All such plans shall be consistent with the approved entitlement plans on file with the Planning Department.

- **(b)** The project site shall be developed in conformance with the approved plans on file with the City. Any variation from the approved plans must be reviewed and approved by the Planning Department prior to building permit issuance.
- **(c)** The herein-listed conditions of approval from all City departments shall be included in the construction plan set for project, which shall be maintained on site during project construction.

2.3 <u>Landscaping</u>.

- (a) The Project shall comply with the conditions of approval of the Planning Department; Landscape Planning Division.
- **2.4** <u>Walls and Fences</u>. All Project walls and fences shall comply with the requirements of Ontario Development Code Division 6.02 (Walls, Fences and Obstructions).

2.5 Parking, Circulation and Access.

- (a) The Project shall comply with the applicable off-street parking, loading and lighting requirements of City of Ontario Development Code Division 6.03 (Off-Street Parking and Loading).
- **(b)** Areas provided to meet the City's parking requirements, including off-street parking and loading spaces, access drives, and maneuvering areas, shall not be used for the outdoor storage of materials and equipment, nor shall it be used for any other purpose than parking.

2.6 <u>Site Lighting.</u>

- (a) All off-street parking facilities shall be provided with nighttime security lighting pursuant to Ontario Municipal Code Section 4-11.08 (Special Residential Building Provisions) and Section 4-11.09 (Special Commercial/Industrial Building Provisions), designed to confine emitted light to the parking areas. Parking facilities shall be lighted from sunset until sunrise, daily, and shall be operated by a photocell switch.
- **(b)** Unless intended as part of a master lighting program, no operation, activity, or lighting fixture shall create illumination on any adjacent property.
- **2.7** <u>Security Standards</u>. The Project shall comply with all applicable requirements of Ontario Municipal Code Title 4 (Public Safety), Chapter 11 (Security Standards for Buildings).

2.8 Signs.

(a) All Project signage shall comply with the requirements of Ontario Development Code Division 8.1 (Sign Regulations).

File No.: PDEV22-030

2.9 <u>Sound Attenuation</u>. The Project shall be constructed and operated in a manner so as not to exceed the maximum interior and exterior noised levels set forth in Ontario Municipal Code Title 5 (Public Welfare, Morals, and Conduct), Chapter 29 (Noise).

2.10 Environmental Requirements.

- (a) If human remains are found during project grading/excavation/construction activities, the area shall not be disturbed until any required investigation is completed by the County Coroner and Native American consultation has been completed (if deemed applicable).
- **(b)** If any archeological or paleontological resources are found during project grading/excavation/construction, the area shall not be disturbed until the significance of the resource is determined. If determined to be significant, the resource shall be recovered by a qualified archeologist or paleontologist consistent with current standards and guidelines, or other appropriate measures implemented.
- **2.11** Indemnification. The applicant shall agree to defend, indemnify and hold harmless, the City of Ontario or its agents, officers, and employees from any claim, action or proceeding against the City of Ontario or its agents, officers or employees to attack, set aside, void or annul any approval of the City of Ontario, whether by its City Council, Planning Commission or other authorized board or officer. The City of Ontario shall promptly notify the applicant of any such claim, action or proceeding, and the City of Ontario shall cooperate fully in the defense.

2.12 Additional Fees.

- ("NOE") filing fee shall be provided to the Planning Department. The fee shall be paid by check, made payable to the "Clerk of the Board of Supervisors", which shall be forwarded to the San Bernardino County Clerk of the Board of Supervisors, along with all applicable environmental forms/notices, pursuant to the requirements of the California Environmental Quality Act ("CEQA"). The filing of a NOE is voluntary; however, failure to provide said fee within the time specified will result in the extension of the statute of limitations for the filing of a CEQA lawsuit from 30 days to 180 days.
- **(b)** After the Project's entitlement approval, and prior to issuance of final building permits, the Planning Department's <u>Plan Check</u> and <u>Inspection</u> fees shall be paid at the rate established by resolution of the City Council.

2.13 Additional Requirements.

- (a) Access road shall be paved with asphalt or another type of all-weather surface material per Planning Director approval.
- **(b)** The telecommunication facility antennas color to be compatible with the existing SCE transmission tower.
- (c) All cables, wires, and connectors shall be located out of public view or shall be shrouded by covers painted to match the building/SCE transmission tower.

- **(d)** No other equipment is to be installed to either the antennas or the equipment area without Planning Department approval.
 - **(e)** Site shall be continuously maintained, including landscaping.
- **(f)** The lockable fused disconnect on the H-frame shall be housed in an equipment box/enclosure that is compatible with the surrounding environment. Final mounting design and/or equipment enclosure subject to Planning Department approval.



CITY OF ONTARIO

MEMORANDUM

то:	Rudy Zeledon, Planning Director (Copy of memo only) Diane Ayala, Advanced Planning Division (Copy of memo only) Charity Hernandez, Economic Development James Caro, Building Department Raymond Lee, Engineering Department Jamie Richardson, Landscape Planning Division Dennis Mejia, Municipal Utility Company Jeremy Phillips, Police Department Paul Erhman, Deputy Fire Chief/Fire Marshal Jay Bautista, Traffic/Transportation Manager Lorena Mejia, Airport Planning Tricia Espinoza, Engineering/NPDES Angela Magana, Community Improvement (Copy of memo only) Jimmy Chang, IPA Department Ben Mayorga, Integrated Waste				
FROM:	Lorena Mejia, Senior Planner - Cristal Nava, Planning Intern				
DATE:	June 10, 2022				
SUBJECT:	FILE #: PDEV22-030 Finance Acct#:				
	g project has been submitted for review. Please send one (1) copy and email one (1) copy of port to the Planning Department by .				
Note:	Only DAB action is required				
	Both DAB and Planning Commission actions are required				
	Only Planning Commission action is required				
	DAB, Planning Commission and City Council actions are required				
	Only Zoning Administrator action is required				
PROJECT DESCRIPTION: A Development Plan to construct a non-stealth wireless telecommunications facility for Dish Wireless, LLC on an existing SCE transmission tower and approximately 150-square-foot equipment enclosure on 14.84 acres of land, located at the northeast corner of Deercreek Loop and southwest of South Haven Avenue, within the Non-Recreational Open Space land use district of the Creekside Specific Plan (APN: 1083-281-01).					
The pla	n does adequately address the departmental concerns at this time.				
	No comments				
×	Report attached (1 copy and email 1 copy)				
∇	7 Standard Conditions of Approval apply				
The pla	n does not adequately address the departmental concerns.				
	The conditions contained in the attached report must be met prior to scheduling for Development Advisory Board.				

CITY OF ONTARIO LANDSCAPE PLANNING DIVISION

CORRECTIONS OF APPROVAL				
Sign Off				
9:7	07/22/2022			
Jamie Richardson, Sr Landscape Planner	Date			

303 East "B" Street, Ontario, CA 91764 Reviewer's Name: Phone: Jamie Richardson, Sr. Landscape Planner (909) 395-2615 D.A.B. File No.: Case Planner: PDEV22-030 Cristal Nava Project Name and Location: Deercreek Non-Stealth Northeast corner of Deercreek Loop and southwest of Haven Avenue Applicant/Representative: Spectrum Services – Mitchell Yahata MYahata@spectrumse.com 4405 E Airport Drive, #100 Ontario, CA 91761 A Preliminary Plan (dated 06/14/2022) meets the Standard Conditions for New \boxtimes Development. Plans are approved with the consideration that the following conditions below be met upon submittal of the landscape construction documents. A Preliminary Plan (dated) has not been approved. Corrections noted below are required before Preliminary Landscape Plan approval.

Add tree protection notes to demo and construction plans (see attached).

A RESPONSE SHEET IS REQUIRED WITH RESUBMITTAL OR PLANS WILL BE RETURNED AS

- 2. Provide a tree inventory for existing trees, including genus, species, trunk diameter, canopy width, and condition. Show and note existing trees in good condition to remain and note trees proposed to be removed. Include existing trees within 15' of adjacent property that would be affected by new walls, footings, or on-site tree planting. Add tree protection notes on construction and demo plans to protect trees to remain. Replacement and mitigation for removed trees shall equal the trunk diameter of heritage trees removed per the Development Code Tree Preservation Policy and Protection Measures, section 6.05.020. Show on demo plans and landscape construction plans trees to be preserved, removed or mitigation measures for trees removed.
- 3. Re-route any new power lines and trenching to be a minimum of 15' clear of existing tree trunks.
- 4. After a project's entitlement approval, the applicant shall pay all applicable fees at a rate established by the resolution of the City Council.

Landscape construction plans with building permit number for plan check may be emailed to: landscapeplancheck@ontarioca.gov



CITY OF ONTARIO MEMORANDUM

TO: Lorena Mejia, Senior Planner – Cristal Nava, Planning Intern

Planning Department

FROM: Paul Ehrman, Sr. Deputy Fire Chief/Fire Marshal

Fire Department

DATE: June 23, 2022

SUBJECT: PDEV22-030 - A Development Plan to construct a non-stealth wireless

telecommunications facility for Dish Wireless, LLC on an existing SCE transmission tower and approximately 150-square-foot equipment enclosure on 14.84 acres of land, located at the northeast corner of Deercreek Loop and southwest of South Haven Avenue, within the Non-Recreational Open Space

land use district of the Creekside Specific Plan (APN: 1083-281-01).

☐ The plan does adequately address the departmental concerns at this time.

□ Report below. Standard Wireless Comments.

CONDITIONS OF APPROVAL:

- 8. Hand-portable fire extinguishers are required to be installed <u>PRIOR</u> to occupancy. Contact the Bureau of Fire Prevention Bureau during the latter stages of construction to determine the exact number, type and placement required per Ontario Fire Department Standard #C-001. (Available upon request from the Fire Department or on the internet at https://www.ontarioca.gov/Fire/Prevention, under Fire Extinguishing Systems Standards Files.)
- 9. "No Parking/Fire Lane" signs and /or Red Painted Curbs with lettering are required to be installed in interior access roadways, in locations where vehicle parking would encroach on the 24-foot clear width requirement per Ontario Fire Department. Install per Ontario Fire Department Standards #B-001 and #B-004. (Available upon request from the Fire Department or on the internet at https://www.ontarioca.gov/Fire/Prevention, under Fire Department Access Standards Files.)
- 10. Approved numbers or addresses shall be placed on all new and existing buildings in such a position as to be plainly visible and legible from the street or road fronting the property.

Multi-tenant or building projects shall have addresses and/or suite numbers provided on the rear of the building. Said numbers shall contrast with their background. (See Section 9-1 6.06 Street Naming and Street Address Numbering of the Ontario Municipal Code and Ontario Fire Department Standards #H-003 and #H-002, on the internet at https://www.ontarioca.gov/Fire/Prevention, under Development Standards Files.)

- 21. The developer/general contractor is to be responsible for reasonable periodic cleanup of the development during construction to avoid hazardous accumulations of combustible trash and debris both on and off the site.
- 28. The developer shall transmit a copy of these requirements to his on-site contractor to foster a mutual understanding between on-site personnel and the Fire Marshal's office. It is highly recommended that the developer and fire protection designer obtain a copy of the Ontario Fire Department Fire Protection System Information Checklist to aid in system design. Development Advisory Board comments are to be included on the construction drawing.

ADDITIONAL COMMENTS:

If the equipment cabinets are to contain any stationary storage battery systems, said systems shall comply with section 608 of the 2019 California Fire Code

For copies of Ontario Fire Department Standards please access the City of Ontario web site at www.ontarioca.gov/Fire/Prevention.



CITY OF ONTARIO

MEMORANDUM

TO:	Scott Murphy, Community Development Director (Copy of memo only) Rudy Zeledon, Planning Director (Copy of memo only) Diane Ayala, Advanced Planning Division (Copy of memo only) Charity Hernandez, Economic Development James Caro, Building Department Raymond Lee, Engineering Department Jamie Richardson, Landscape Planning Division Dennis Mejia, Municipal Utility Company Jeremy Phillips, Police Department Paul Erhman, Deputy Fire Chief/Fire Marshal Jay Bautista, Traffic/Transportation Manager Lorena Mejia, Airport Planning Tricia Espinoza, Engineering/NPDES Angela Magana, Community Improvement (Copy of memo only) Jimmy Chang, IPA Department Ben Mayorga, Integrated Waste
FROM:	Lorena Mejia, Senior Planner - Cristal Nava, Planning Intern
DATE:	June 10, 2022
SUBJECT:	FILE #: PDEV22-030 Finance Acct#:
	g project has been submitted for review. Please send one (1) copy and email one (1) copy of port to the Planning Department by .
Note:	Only DAB action is required
	Both DAB and Planning Commission actions are required
	Only Planning Commission action is required
	DAB, Planning Commission and City Council actions are required
	Only Zoning Administrator action is required
facility for Dis equipment er southwest of	ESCRIPTION: A Development Plan to construct a non-stealth wireless telecommunications sh Wireless, LLC on an existing SCE transmission tower and approximately 150-square-foot inclosure on 14.84 acres of land, located at the northeast corner of Deercreek Loop and South Haven Avenue, within the Non-Recreational Open Space land use district of the Decific Plan (APN: 1083-281-01).
The plan	does adequately address the departmental concerns at this time.
	No comments
, _	Report attached (1 copy and email 1 copy)
	Standard Conditions of Approval apply
The plan	does not adequately address the departmental concerns.
	The conditions contained in the attached report must be met prior to scheduling for Development Advisory Board.
ONTACZ Department	O POCTUE ANTONIO GALBAN POCTUE OFFICER 6/14/22 Signature Title Date



CITY OF ONTARIO

MEMORANDUM

TO:	Scott Murphy, Community Development Director (Copy of memo only) Rudy Zeledon, Planning Director (Copy of memo only) Diane Ayala, Advanced Planning Division (Copy of memo only) Charity Hernandez, Economic Development James Caro, Building Department Raymond Lee, Engineering Department Jamie Richardson, Landscape Planning Division Dennis Mejia, Municipal Utility Company Jeremy Phillips, Police Department Paul Erhman, Deputy Fire Chief/Fire Marshal Jay Bautista, Traffic/Transportation Manager Lorena Mejia, Airport Planning Tricia Espinoza, Engineering/NPDES Angela Magana, Community Improvement (Copy of memo only) Jimmy Chang, IPA Department Ben Mayorga, Integrated Waste				
FROM:	Lorena Mejia, Senior Planner				
DATE:	December 07, 2022				
SUBJEC	Finance Acct#:				
	owing project has been submitted for review. Please send one (1) copy and email one (1) copy of B report to the Planning Department by .				
Note:	Only DAB action is required				
	Both DAB and Planning Commission actions are required				
	Only Planning Commission action is required				
	DAB, Planning Commission and City Council actions are required				
	Only Zoning Administrator action is required				
PROJECT DESCRIPTION: A Development Plan to construct a non-stealth wireless telecommunications facility for Dish Wireless, LLC on an existing SCE transmission tower and approximately 150-square-foot equipment enclosure on 14.84 acres of land, located at the northeast corner of Deercreek Loop and southwest of South Haven Avenue, within the Non-Recreational Open Space land use district of the Creekside Specific Plan (APN: 1083-281-01).					
X The	plan does adequately address the departmental concerns at this time.				
	No comments				
	Report attached (1 copy and email 1 copy)				
	Standard Conditions of Approval apply				
The	plan does not adequately address the departmental concerns.				
	The conditions contained in the attached report must be met prior to scheduling for Development Advisory Board.				

AIRPORT LAND USE COMPATIBILITY PLANNING CONSISTENCY DETERMINATION REPORT



Project File No.:	PDEV22-030			Reviewed By:		
Address:		cated btwn Deercreek Loop & Haven	Lorena Mejia			
APN:	1083-281-01	•	Contact Info:			
Existing Land Use:	909-395-2276					
Proposed Land Use:		n to construct a non-stealth Dish Wire asmission tower (133 FT)	eless facility (69 FT) to an	Project Planner: Cristal Nava		
Site Acreage:	14.84	Proposed Structure Heig		Date: 1/30/2023		
ONT-IAC Project		<u> </u>		CD No.: 2022-050		
Airport Influence			_	PALU No.: N/A		
•						
Th	ne project is	impacted by the follow	ing ONT ALUCP Compa	tibility Zones:		
Safe	ty	Noise Impact	Airspace Protection	Overflight Notification		
Zone 1 Zone 1A Zone 2 Zone 3 Zone 4 Zone 5 Zone 1 Allowable Heigh	Zon		High Terrain Zone FAA Notification Surfaces Airspace Obstruction Surfaces Airspace Avigation Easement Area Allowable Height: 200 FT+ Towing Chino ALUCP Sa Zone 4 Zone 4			
Allowable Heig	Jiii					
		CONSISTENCY	DETERMINATION			
This proposed Project is:						
The proposed project is located within the Airport Influence Area of Ontario International Airport (ONT) was evaluated and found to be consistent with the policies and criteria of the Airport Land Use Compatibility Plan (ALUCP) for ONT.						
The project applicant is required to file a FAA Form 7460-1 due to potential electronic interference to aircraft in flight and receive a determination of "No Hazard" from FAA prior to project approval.						
Hanner Signature:						