

CITY OF ONTARIO DEVELOPMENT ADVISORY BOARD

AGENDA

May 1, 2023

► All documents for public review are on file in the Planning Department located in City Hall at 303 East "B" St., Ontario, CA 91764 and on the city's website at ontarioca.gov/Agendas/DAB

MEETING WILL BE HELD AT 1:30 PM IN ONTARIO CITY COUNCIL CHAMBERS LOCATED AT 303 East "B" St.

Scott Ochoa, City Manager
Scott Murphy, Executive Director, Community Development Agency
Jennifer McLain Hiramoto, Economic Development Director
James Caro, Building Official
Rudy Zeledon, Planning Director
Khoi Do, City Engineer
Chief Michael Lorenz, Police Department
Fire Marshal Paul Ehrman, Fire Department
Scott Burton, Utilities General Manager
Angela Magana, Community Improvement Manager

PUBLIC COMMENTS

Citizens wishing to address the Development Advisory Board on any matter that is not on the agenda may do so at this time. Please state your name and address clearly for the record and limit your remarks to five minutes.

Please note that while the Development Advisory Board values your comments, the members cannot respond nor take action until such time as the matter may appear on the forthcoming agenda.

AGENDA ITEMS

For each of the items listed below the public will be provided an opportunity to speak. After a staff report is provided, the chairperson will open the public hearing. At that time the applicant will be allowed five (5) minutes to make a presentation on the case. Members of the public will then be allowed five (5) minutes each to speak. The Development Advisory Board may ask the speakers questions relative to the case and the testimony provided. The question period will not count against your time limit. After all persons have spoken, the applicant will be allowed three minutes to summarize or rebut any public testimony. The chairperson will then close the public hearing portion of the hearing and deliberate the matter.

CONSENT CALENDAR ITEMS

A. MINUTES APPROVAL

Development Advisory Board Minutes of April 17, 2023, approved as written.

PUBLIC HEARING ITEMS

В. ASSESSMENT, **TENTATIVE AND** ENVIRONMENTAL **PARCEL** DEVELOPMENT PLAN REVIEW FOR FILE NOS. PMTT22-005 AND PDEV22-008: A public hearing to consider Parcel Map No. 20517 (File No. PMTT22-005) to subdivide 80 acres of land into six parcels to facilitate a Development Plan (File No. PDEV22-008) to construct six industrial buildings totaling 1,559,204 square feet. The Project site is bordered by Eucalyptus, Campus, Merrill, and Sultana Avenues, and is located within the BP (Business Park) and IG (Industrial General) land use districts of the Ontario Ranch Business Park Specific Plan. The environmental impacts of this project were previously reviewed in conjunction with The Ontario Ranch Business Park Specific Plan Amendment (File No. PSPA21-002), for which a Final Subsequent Environmental Impact Report (State Clearinghouse No. 2019050018) was certified by the City Council on October 18, 2022. This application introduces no new significant environmental impacts. The proposed project is located within the Airport Influence Area of Ontario International Airport and was evaluated and found to be consistent with the policies and criteria of the Ontario International Airport Land Use Compatibility Plan. The project site is also located within the Airport Influence area of Chino Airport and was evaluated and found to be consistent with the policies and criteria of the Chino Airport Land Use Compatibility Plan; (APNs: 1054-041-01, 1054-041-02, 1054-031-01, 1054-031-02, 1054-261-01, 1054-261-02, 1054-291-01, 1054-291-02) submitted by Euclid Land Ventures, LLC. Planning Commission action is required for File No. PMTT22-005.

1. CEQA Determination

No action necessary – use of previous EIR

2. File No. PMTT22-005 (TPM 20517) (Tentative Parcel Map)

Motion to recommend Approval/Denial

3. File No. PDEV22-008 (Development Plan)

Motion to Approve/Deny

C. ENVIRONMENTAL ASSESSMENT AND TENTATIVE TRACT MAP REVIEW FOR FILE NO. PMTT22-021: A public hearing to consider Tentative Tract Map No. 20536, subdividing 23.2 acres of land for condominium purposes, into 141 numbered lots and 27 lettered lots to facilitate the development of 265 dwellings, located approximately 875 feet south of the intersection of Riverside Drive and Archibald Avenue, within the Planning Area 1 Neighborhood 2 of the Countryside Specific Plan. An Addendum to the Countryside Specific Plan Environmental

Impact Report (State Clearinghouse No. 2004071001), which was certified by the City Council on April 18, 2006, was prepared to be consistent with The Ontario Plan 2050 and associated Supplemental Environmental Impact Report (SEIR) (State Clearinghouse No. 2021070364), which was certified by the City Council on August 16, 2022. This application introduces no new significant environmental impacts. The proposed project is located within the Airport Influence Area of Ontario International Airport and was evaluated and found to be consistent with the policies and criteria of the Ontario International Airport Land Use Compatibility Plan; (APNs: 0218-111-60, 0218-111-61) submitted by RB Ontario LLC. Planning Commission action is required.

1. CEQA Determination

Motion to recommend Approval/Denial of the use of an Addendum to a previous EIR

2. File No. PMTT22-021 (TTM) (Tentative Tract Map)

Motion to recommend Approval/Denial

D. ENVIRONMENTAL ASSESSMENT AND DEVELOPMENT PLAN REVIEW FOR FILE NO. PDEV22-022: A public hearing to consider a Development Plan to construct a monopine wireless telecommunications facility (AT&T) and a 660 square foot ground-mounted equipment enclosure on 4.46 acres of land, located at 648 West D Street (James R. Bryant Park), within the OS-R (Open Space-Recreation) zoning district. The project is categorically exempt from the requirements of the California Environmental Quality Act (CEQA) pursuant to Section 15303 (Class 3, New Construction or Conversion of Small Structures) of the CEQA Guidelines. The proposed project is located within the Airport Influence Area of Ontario International Airport and was evaluated and found to be consistent with the policies and criteria of the Ontario International Airport Land Use Compatibility Plan; (APNs: 1048-331-13 and 1048-331-14) submitted by New Cingular Wireless PCS, LLC dba AT&T Mobility. Planning Commission action is required.

1. CEQA Determination

No action necessary – Exempt: CEQA Guidelines Section § 15303

2. File No. PDEV22-022 (Development Plan)

Motion to recommend Approval/Denial

If you wish to appeal a decision of the **Development Advisory Board**, you must do so within ten (10) days of the **Development Advisory Board** action. Please contact the **Planning Department** for information regarding the appeal process.

If you challenge any action of the **Development Advisory Board** in court, you may be limited to raising only those issues you or someone else raised at the public hearing described in this notice, or in written correspondence delivered to the **Development Advisory Board** at, or prior to, the public hearing.

The next Development Advisory Board meets on May 15, 2023.

I, Gwen Berendsen, Administrative Assistant of the City of Ontario, or my designee, hereby certify that a true, accurate copy of the foregoing agenda was posted on or before **April 27, 2023**, at least 72 hours prior to the meeting per Government Code Section 54954.2 at 303 East "B" Street, Ontario.

Administrative Assistant

CITY OF ONTARIO

Development Advisory Board

Minutes

April 17, 2023

BOARD MEMBERS PRESENT

Rudy Zeledon, Chairman, Planning Department Miguel Jimenez, Community Improvement Charity Hernandez, Economic Development Agency Khoi Do, Engineering Department Michelle Starkey, Fire Department Christy Stevens, Municipal Utilities Company Heather Lugo, Police Department

BOARD MEMBERS ABSENT

James Caro, Building Department

STAFF MEMBERS PRESENT

Gwen Berendsen, Planning Department Kim Ruddins, Planning Department Raymond Lee, Engineering Department

PUBLIC COMMENTS

No person from the public wished to speak.

CONSENT CALENDAR ITEMS

A. <u>APPROVAL OF MINUTES</u>: Motion to approve the minutes of the April 3, 2023 meeting of the Development Advisory Board was made by Ms. Stevens; seconded by Mr. Do; and approved unanimously by those present (5-0). Mr. Jimenez and Ms. Starkey recused themselves as they were not at this meeting.

PUBLIC HEARING ITEMS

B. ENVIRONMENTAL ASSESSMENT, TENTATIVE TRACT MAP, AND DEVELOPMENT PLAN REVIEW FOR FILE NOS. PMTT22-002 AND PDEV22-007: A hearing to consider Tentative Tract Map No. 20522 (File No. PMTT22-002) for common interest subdivision purposes, subdividing 1.08 acres of land into common and private areas, and a Development Plan (File No. PDEV22-007) for the construction of 28 residential condominium units (4 buildings total), located at 1411 North Grove Avenue, within the HDR-45 (High Density Residential – 25.1 to 45.0 du/ac) zoning district. The Project is categorically exempt from the requirements of the California Environmental Quality Act (CEQA) pursuant to Section 15332 (Class 32, In-fill Development Projects) of the CEQA Guidelines. The proposed Project is located within the Airport Influence

Development Advisory Board Minutes April 17, 2023

Area of Ontario International Airport and was evaluated and found to be consistent with the policies and criteria of the Ontario International Airport Land Use Compatibility Plan (ALUCP); (APN: 1047-433-16) submitted by The Hale Corporation. Planning Commission action is required.

Mr. Zeledon opened the public hearing.

Glenn Weissman, the property owner, was present and spoke in favor of the project.

Mr. Zeledon asked if he had reviewed all the Conditions of Approval.

Mr. Weissman stated yes, and he had no questions or comments.

As there was no one else wishing to speak on this item, Mr. Zeledon closed the public hearing.

Motion to recommend approval of File Nos. PMTT22-002 and PDEV22-007, was made by Mr. Do; seconded by Ms. Stevens; and approved unanimously by those present (7-0).

There being no further business, the meeting was adjourned to the next meeting on May 1, 2023.

Respectfully submitted,

Gwen Berendsen Recording Secretary



DEVELOPMENT ADVISORY BOARD DECISION

May 1, 2023

303 East B Street, Ontario, California 91764 Phone: 909.395.2036 / Fax: 909.395.2420

DECISION NO.: [insert #]

DECISION NO.: [insert #]

FILE NO.: PMTT22-005 (TPM 20517) & PDEV22-008

DESCRIPTION: A public hearing to consider a Tentative Parcel Map No. 20517 (File No. PMTT22-005) to subdivide 80 acres of land into six parcels to facilitate a Development Plan (File No. PDEV22-008) to construct six industrial buildings totaling 1,559,204 square feet. The Project site is bordered by Eucalyptus, Campus, Merrill, and Sultana Avenues, and is located within the BP (Business Park) and IG (Industrial General) land use districts of the Ontario Ranch Business Park Specific Plan. (APNs: 1054-041-01, 1054-041-02, 1054-031-01, 1054-031-02, 1054-261-01, 1054-261-02, 1054-291-01, 1054-291-02); submitted by Euclid Land Ventures, LLC. Planning Commission action is required for File No. PMTT22-005.

PART 1: BACKGROUND & ANALYSIS

EUCLID LAND VENTURES, LLC, (herein after referred to as "Applicant") has filed an application requesting approval of a Tentative Parcel Map No. 20517 (File No. PMTT22-005), and Development Plan (File No. PDEV22-008), as described in the subject of this Decision (herein after referred to as "Application" or "Project").

PROJECT SETTING: The project site is comprised of 80 acres of land bordered by Eucalyptus Avenue to the north, Campus Avenue to the east, Merrill Avenue to the south, and Sultana Avenue to the west, and is depicted in Exhibit A: Project Location Map, attached. Existing land uses, Policy Plan (general plan) and zoning designations, and specific plan land uses on and surrounding the project site are as follows:

	Existing Land Use	Policy Plan Land Use Designation	Zoning Designation	Specific Plan Land Use Designation
Site:	Vacant	Business Park (BP): 0.60 FAR; Industrial (IND): 0.55 FAR	Ontario Ranch Business Park Specific Plan	Business Park, Industrial General
North:	Dairy	Mixed Use – Great Park (MU-Great Park): 14.0 – Specific Plan 65.0 du/ac; 1.5 FAR office; (Agriculture) 1.0 FAR retail		N/A
South:	Chino Airport (City of Chino)	Public (City of Chino)	Airport Development (City of Chino)	N/A

	Existing Land Use	Policy Plan Land Use Designation	Zoning Designation	Specific Plan Land Use Designation
East:	Agriculture, Dairy	Business Park (BP): 0.60 FAR; Industrial)IND): 0.55 FAR	Specific Plan (Agriculture) (pending PSPA22-008)	N/A (pending PZC23-001)
West:	Business Park, Industrial (under construction)	Business Park (BP): 0.60 FAR; Industrial (IND): 0.55 FAR	Ontario Ranch Business Park Specific Plan	Business Park, Industrial

PROJECT ANALYSIS:

(1) <u>Background</u> — The Ontario Ranch Business Park Specific Plan (File No. PSP18-002) ("ORBPSP") was approved, and the related Environmental Impact Report ("Certified EIR"; State Clearinghouse No. 2019050018) was certified by the City Council on September 15, 2020.

On October 4, 2022, the City Council approved Ontario Ranch Business Park Specific Plan Amendment (File No. PSPA21-002), which revised ORBPSP to include and assign land use designations to the Project site, and adopted the related Subsequent Environmental Impact Report for the Certified EIR.

On February 17, 2022, the Applicant submitted the subject Tentative Parcel Map (File No. PMTT22-005) in conjunction with a Development Plan (File No. PDEV22-008) to facilitate the construction of Planning Areas 3 and 4 of the ORBPSP, consisting of three business park buildings totaling 218,104 square feet and three industrial buildings totaling 1,341,100 square feet respectively.

(2) Tentative Parcel Map No. 20536 (File No. PMTT22-005) — The proposed Tentative Parcel Map will subdivide the Project site into six parcels of land to accommodate the proposed construction of industrial buildings (see Exhibit B: Tentative Parcel Map). The ORBPSP requires minimum lot sizes of 10,000 square feet for Business Park and 20,000 square feet for Industrial – General parcels, with both land uses requiring minimum dimensions of 100 feet for the lot width and lot depth. The proposed parcels exceed these minimum standards in that the lot areas range from 151,433 square feet (3.5 acres) to 1,065,355 square feet (24.5 acres) in net lot area. The minimum lot dimensions proposed is 380 feet for the lot width and lot depth.

(3) Development Plan (File No. PDEV22-008)

(a) <u>Site Design/Building Layout</u> — The overall floor area ratio ("FAR") for the proposed Business Park land use is 0.36, which is below the maximum 0.60 FAR allowed by the Ontario Plan ("TOP") Policy Plan Official Land Use Plan. Additionally, the overall FAR for the proposed Industrial land use is 0.47, which is below the maximum 0.55 FAR allowed by the Policy Plan Official Land Use Plan. The overall FAR for the Project is 0.45. The Project site is rectangular shaped, with the existing and future perimeter streets providing access to the Project site (see Exhibit C: Site Plan).

Proposed Business Park Buildings 8 through 10 are located along Eucalyptus Avenue and oriented in an east-west direction, with 70,912 square feet, 63,867 square feet and 83,325 square feet, respectively. All the buildings are designed with front entries and future office areas located along the Eucalyptus Avenue frontage. Each building is also designed with truck yards that are oriented interior to the Project site and would be fully screened from public view.

Proposed industrial Buildings 11 through 13 are located along Campus Avenue, Merrill Avenue and Sultana Avenue with 344,662 square feet, 526,984 square feet and 421,454 square feet, respectively. The industrial buildings are designed with future office areas at the building corners and with the truck yard areas oriented towards the Project interior to screen the areas from public view and includes 14 FT high screen tilt-up walls.

(b) <u>Site Access/Circulation</u> — The Project site will be access from the surrounding and future public streets. Eucalyptus Avenue will have two access drives to provide passenger vehicle access to the Project. Campus and Sultana Avenues will have a total of seven access drives, and Merrill Avenue is designed with two. The Project provides truck access along Campus, Merrill and Sultana Avenues.

Common internal circulation is provided for Buildings 8 through 11. Buildings 12 and 13 are designed to function as stand-alone building sites that are independently accessed from the public streets.

- (c) <u>Parking</u> The Project has provided off-street parking pursuant to the warehouse and distribution parking standards specified in the Development Code and ORBPSP. The conceptual parking plan has been calculated under the "Warehouse/Distribution" rate, per Table 4.4 of the ORBPSP as follow:
 - One space per 1,000 square feet of gross floor area for first 20,000 square feet; 0.5 spaces per 1,000 square feet of additional gross floor area, plus one tractor trailer parking space per 4 dock-high loading doors.
 - Required parking for "general business offices" (four spaces per 1,000 square feet
 of gross floor area) and other associated uses, when those uses exceed ten
 percent of the building gross floor area.

As proposed and conditioned, the number of off-street parking spaces provided meets and/or exceeds the minimum parking requirement for the Project. The off-street parking calculations for the Project are summarized in the table below:

Table A: Parking Summary						
Bldg.	Type of Use	Building Area	Trailer Parking		Vehicle Spaces	
No.			Required	Provided	Required	Provided
8	Warehouse / Distribution	70,912 SF	3	3	68	74

9	Warehouse / Distribution	63,867 SF	2	2	83	91
10	Warehouse / Distribution	83,325 SF	3	3	81	88
11	Warehouse / Distribution	360,662 SF	15	67 (*47)	190	134 (*190)
12	Warehouse / Distribution	542,984 SF	28	132 (*91)	281	184 (*282)
13	Warehouse / Distribution	437,454 SF	14	65 (*39)	229	162 (*229)
Parking Totals: (*Alternate Parking Plan providing additional vehicular parking spaces within trailer courtyard area)				933	732 (*954)	

- (d) <u>Architecture</u> The architectural theme of the ORBPSP area as a whole incorporates a Contemporary Architectural style, and each planning area (business park and industrial park) will be complementary of one another. The proposed buildings are of concrete tilt-up construction, and all six buildings incorporate a common architectural design theme, with enhanced elements and treatments located at office entries and along street-facing elevations (see Exhibit F Building Elevations). Architectural elements for all buildings include smooth-painted concrete in white and gray tones, with horizontal and vertical reveals, storefronts with clear anodized mullions and blue reflective glazing, form liners with random plank vertical panels, and metal canopies. Mechanical equipment will be roof-mounted and obscured from public view by parapet walls. Loading/dock areas will be screened from public view by 14-foot high concrete tilt-up screen walls that have been designed to be complementary to the building architecture.
- (e) <u>Landscaping</u> The ORBPSP requires minimum 10 percent landscape coverage be provided for buildings with the Industrial land use district, and minimum 15 percent landscape coverage be provided for buildings within the Business Park land use district. The proposed landscape design incorporates a variety of water efficient and drought tolerant plant material. The Project landscape improvements will include a several tree species such as Desert Willow, Coast Live Oak, Chinese Pistache, California Sycamore and Brisbane Box. These trees will be installed in sizes ranging from 15 gallon to 48-inch box trees. The Project proposes shrub varieties including Strawberry Tree, Texas Privet, Stone Aloe, and Blue Glow Agave, and ground cover material such as Deer Grass, and Coyote Brush.
- (f) <u>Signage</u> All project signage is required to comply with sign regulations provided in Ontario Development Code Division 8.1. Prior to the issuance of a Building Permit for the installation of any new on-site signage, the Applicant is required to submit Sign Plans for Planning Department review and approval.
- (g) <u>Utilities (drainage, sewer)</u> Public utilities (water and sewer) are available to serve the Project. Furthermore, the Applicant has submitted a Preliminary Water Quality Management Plan ("PWQMP"), which establishes the Project's compliance with

storm water discharge/water quality requirements. The PWQMP includes site design measures that capture runoff and pollutant transport by minimizing impervious surfaces and maximizes low impact development ("LID") best management practices ("BMPs"), such as retention and infiltration, biotreatment, and evapotranspiration. The PWQMP proposes the use of infiltration and biotreatment. Any overflow drainage will be conveyed to the public street by way of parkway drains and culverts.

PUBLIC NOTIFICATION: The subject application was advertised as a hearing in at least one newspaper of general circulation in the City of Ontario (the <u>Inland Valley Daily Bulletin</u> newspaper).

CORRESPONDENCE: As of the preparation of this Decision, Planning Department staff has not received any written or verbal communications from the owners of properties surrounding the project site or from the public in general, regarding the subject application.

AGENCY/DEPARTMENT REVIEWS: Each City agency/department has been provided the opportunity to review and comment on the subject application and recommend conditions of approval to be imposed upon the application. At the time of the Decision preparation, recommended conditions of approval were provided and are included with this Decision.

AlrPORT LAND USE COMPATIBILITY PLAN (ALUCP) COMPLIANCE: The California State Aeronautics Act (Public Utilities Code Section 21670 et seq.) requires that an Airport Land Use Compatibility Plan be prepared for all public use airports in the State; and requires that local land use plans and individual development proposals must be consistent with the policies set forth in the adopted Airport Land Use Compatibility Plan.

On April 19, 2011, the City Council of the City of Ontario approved and adopted the ONT ALUCP, establishing the Airport Influence Area for Ontario International Airport, which encompasses lands within parts of San Bernardino, Riverside, and Los Angeles Counties, and limits future land uses and development within the Airport Influence Area, as they relate to noise, safety, airspace protection, and overflight impacts of current and future airport activity. As the decision-making body for the Development Plan application and the recommending body for the Subdivision application, the Development Advisory Board has reviewed and considered the facts and information contained in the Application and supporting documentation against the ONT ALUCP compatibility factors, including [1] Safety Criteria (ONT ALUCP Table 2-2) and Safety Zones (ONT ALUCP Map 2-2), [2] Noise Criteria (ONT ALUCP Table 2-3) and Noise Impact Zones (ONT ALUCP Map 2-3), [3] Airspace protection Zones (ONT ALUCP Map 2-4), and [4] Overflight Notification Zones (ONT ALUCP Map 2-5). As a result, the Development Advisory Board, therefore, finds and determines that the Project, when implemented in conjunction with the conditions of approval, will be consistent with the policies and criteria set forth within the ONT ALUCP.

On August 2, 2022, the City Council of the City of Ontario approved and adopted a Development Code Amendment to establish the Chino Airport ("CNO") Overlay Zoning District ("OZD") and Reference I, Chino Airport Land Use Compatibility Plan ("CNO ALUCP"). The CNO OZD and CNO ALUCP established the Airport Influence Area for Chino Airport, solely within the City of Ontario, and limits future land uses and development within the Airport Influence Area, as they relate to safety, airspace protection, and overflight impacts of current and future airport activity. The CNO ALUCP is consistent with policies and criteria set forth within the Caltrans 2011 California Airport Land Use Planning Handbook. The proposed Project is located within the Airport Influence Area of Chino Airport and was evaluated and found to be consistent with the California Airport Land Use Planning Handbook and the CNO ALUCP. As the decision-making body for the Development Plan application and the recommending body for the Subdivision application, the Development Advisory Board has reviewed and considered the facts and information contained in the Application and supporting documentation against the CNO ALUCP compatibility factors, including Safety, Airspace Protection, Overflight. As a result, the Development Advisory Board, therefore, finds and determines that the Project, when implemented in conjunction with the conditions of approval, will be consistent with the policies and criteria set forth within the California Airport Land Use Planning Handbook and the Chino ALUCP.

COMPLIANCE WITH THE ONTARIO PLAN: The proposed project is consistent with the principles, goals and policies contained within the Vision, Governance, Policy Plan (general plan), and City Council Priorities components of The Ontario Plan ("TOP"). More specifically, the goals and policies of TOP that are furthered by the proposed project are as follows:

(1) City Council Goals.

- Invest in the Growth and Evolution of the City's Economy
- Maintain the Current High Level of Public Safety
- Operate in a Businesslike Manner
- Pursue City's Goals and Objectives by Working with Other Governmental

Agencies

- Focus Resources in Ontario's Commercial and Residential Neighborhoods
- Invest in the City's Infrastructure (Water, Streets, Sewers, Parks, Storm Drains and Public Facilities)
- Encourage, Provide or Support Enhanced Recreational, Educational, Cultural and Healthy City Programs, Policies and Activities
- Ensure the Development of a Well Planned, Balanced, and Self-Sustaining Community in the New Model Colony

(2) <u>Vision</u>.

Distinctive Development:

Commercial and Residential Development

> Development quality that is broadly recognized as distinctive and not exclusively tied to the general suburban character typical of much of Southern California.

(3) <u>Governance</u>.

Decision Making:

- <u>Goal G1</u>: Sustained decision-making that consistently moves Ontario towards its Vision by using The Ontario Plan as a framework for assessing choices.
- ➤ <u>G 1-2. Long-term Benefit</u>. We require decisions to demonstrate and document how they add value to the community and support the Ontario Vision.

(4) <u>Policy Plan (General Plan)</u>

Land Use Element:

- <u>Goal LU-1 Balance</u>: A community that has a spectrum of housing types and price ranges that match the jobs in the City and that make it possible for people to live and work in Ontario and maintain a quality of life.
- ➤ <u>LU-1.1 Strategic Growth</u>. We concentrate growth in strategic locations that help create place and identity, maximize available and planned infrastructure, foster the development of transit, and support the expansion of the active and multimodal transportation networks throughout the City.
- ➤ <u>LU-1.6 Complete Community</u>. We incorporate a variety of land uses and building types in our land use planning efforts that result in a complete community where residents at all stages of life, employers, workers, and visitors have a wide spectrum of choices of where they can live, work, shop and recreate within Ontario.
- Goal LU-2 Compatibility: Compatibility between a wide range of uses and a resultant urban patterns and forms.
- ➤ <u>LU-2.6 Infrastructure Compatibility</u>. We require infrastructure to be aesthetically pleasing and in context with the community character.

Community Economics Element:

- <u>Goal CE-2 Placemaking</u>: A City of distinctive neighborhoods, districts, corridors, and centers where people choose to be.
- ➤ <u>CE-2.1 Development Projects</u>. We require new development and redevelopment to create unique, high-quality places that add value to the community.

- ➤ <u>CE-2.2 Development Review</u>. We require those proposing new development and redevelopment to demonstrate how their projects will create appropriately unique, functional, and sustainable places that will compete well with their competition within the region.
- ➤ <u>CE-2.4 Protection of Investment</u>. We require that new development and redevelopment protect existing investment by providing architecture and urban design of equal or greater quality.
- ➤ <u>CE-2.5 Private Maintenance</u>. We require adequate maintenance, upkeep, and investment in private property because proper maintenance on private property protects property values.

Safety Element:

- Goal S-1 Seismic & Geologic Hazards: Minimized risk of injury, loss of life, property damage, and economic and social disruption caused by earthquake-induced and other geologic hazards.
- > <u>S-1.1 Implementation of Regulations and Standards</u>. We require that all new habitable structures be designed in accordance with the most recent California Building Code adopted by the City, including provisions regarding lateral forces and grading.

Community Design Element:

- Goal CD-1 Image & Identity: A dynamic, progressive city containing distinct and complete places that foster a positive sense of identity and belonging among residents, visitors, and businesses.
- ➤ <u>CD-1.1 City Identity</u>. We take actions that are consistent with the City being a leading urban center in Southern California while recognizing, enhancing, and preserving the character of our existing viable neighborhoods.
- <u>Goal CD-2 Design Quality</u>: A high level of design quality resulting in neighborhoods, public spaces, parks, and streetscapes that are attractive, safe, functional, human-scale, and distinct.
- ➤ <u>CD-2.1 Quality Building Design and Architecture</u>. We encourage all development projects to convey visual interest and character through:
- Building volume, massing, and height to provide context-appropriate scale and proportion;
- A true architectural style which is carried out in plan, section, and elevation through all aspects of the building and site design and appropriate for its setting; and

- Exterior building materials that are articulated, high quality, durable, and appropriate for the architectural style.
- ➤ <u>CD-2.7 Sustainability</u>. We collaborate with the development community to design and build neighborhoods, streetscapes, sites, outdoor spaces, landscaping, and buildings to reduce energy demand through solar orientation, maximum use of natural daylight, passive solar and natural ventilation, building form, mechanical and structural systems, building materials, and construction techniques.
- ➤ <u>CD-2.8 Safe Design</u>. We incorporate defensible space design into new and existing developments to ensure the maximum safe travel and visibility on pathways, corridors, and open space and at building entrances and parking areas by avoiding physically and visually isolated spaces, maintaining visibility and accessibility, and using lighting.
- ➤ <u>CD-2.9 Landscape Design</u>. We encourage durable, sustainable, and drought-tolerant landscaping materials and designs that enhance the aesthetics of structures, create and define public and private spaces, and provide shade and environmental benefits.
- ➤ <u>CD-2.10 Parking Areas.</u> We require all development, including single-family residential, to minimize the visual impact of surface, structured, and garage parking areas visible from the public realm in an aesthetically pleasing, safe and environmentally sensitive manner. Examples include:
- Surface parking: Shade trees, pervious surfaces, urban run-off capture and infiltration, and pedestrian paths to guide users through the parking field;
- ➤ <u>CD-2.11 Entry Statements</u>. We encourage the inclusion of amenities, signage, and landscaping at the entry to neighborhoods, commercial centers, mixed use areas, industrial developments, and public places that reinforce them as uniquely identifiable places.
- ➤ <u>CD-2.12 Site and Building Signage</u>. We encourage the use of sign programs that utilize complementary materials, colors, and themes. Project signage should be designed to effectively communicate and direct users to various aspects of the development and complement the character of the structures.
- ➤ <u>CD-2.13 Entitlement Process</u>. We work collaboratively with all stakeholders to ensure a high degree of certainty in the efficient review and timely processing of all development plans and permits.
- Goal CD-5 Protection of Investment: A sustained level of maintenance and improvement of properties, buildings, and infrastructure that protects the property values and encourages additional public and private investments.

- ➤ <u>CD-5.1 Maintenance of Buildings and Property</u>. We require all public and privately-owned buildings and property (including trails and easements) to be properly and consistently maintained.
- > <u>CD-5.2 Maintenance of Infrastructure</u>. We require the continual maintenance of infrastructure.

HOUSING ELEMENT COMPLIANCE: The project is consistent with the Housing Element of the Policy Plan (general plan) component of The Ontario Plan, as the project site is not one of the properties in the Housing Element Sites contained in Tables B-1 and B-2 (Housing Element Sites Inventory) of the Housing Element Technical Report.

PART 2: RECITALS

WHEREAS, the Application is a Project pursuant to the California Environmental Quality Act (Public Resources Code Section 21000 et seq.) ("CEQA") and an initial study has been prepared to determine possible environmental impacts; and

WHEREAS, the Ontario Ranch Business Park Specific Plan Environmental Impact Report (State Clearinghouse No. 2019050018) was certified by the City Council on September 15, 2020 (hereinafter referred to as "Certified EIR") in conjunction with File No. PSP18-002; and

WHEREAS, the Ontario Ranch Business Park Specific Plan Subsequent Environmental Impact Report (State Clearinghouse No. 2019050018) was certified by the City Council on October 4, 2022 (hereinafter referred to as "Subsequent Certified EIR") in conjunction with File No. PSPA21-002, in which development and use of the Project site was discussed; and

WHEREAS, the environmental impacts of this Project were thoroughly analyzed in the Certified EIR, which concluded that implementation of the Project could result in a number of significant effects on the environment and identified mitigation measures that would reduce each of those significant effects to a less-than-significant level; and

WHEREAS, the City's "Local Guidelines for the Implementation of the California Environmental Quality Act (CEQA)" provide for the use of a single environmental assessment in situations where the impacts of subsequent projects are adequately analyzed; and

WHEREAS, Ontario Development Code Table 2.02-1 (Review Matrix) grants the Development Advisory Board (hereinafter referred to as "DAB") the responsibility and authority to review and be the decision-making body for the Development Plan application and the recommending body for the Subdivision application; and

WHEREAS, all members of the DAB of the City of Ontario were provided the opportunity to review and comment on the Application, and no comments were received opposing the proposed development; and

WHEREAS, the Project has been reviewed for consistency with the Housing Element of the Policy Plan component of The Ontario Plan, as State Housing Element law (as prescribed in Government Code Sections 65580 through 65589.8) requires that development projects must be consistent with the Housing Element, if upon consideration of all its aspects, it is found to further the purposes, principals, goals, and policies of the Housing Element; and

WHEREAS, the Project is located within the Airport Influence Area of Ontario International Airport, which encompasses lands within parts of San Bernardino, Riverside, and Los Angeles Counties, and is subject to, and must be consistent with, the policies and criteria set forth in the Ontario International Airport Land Use Compatibility Plan (hereinafter referred to as "ONT ALUCP"), which applies only to jurisdictions within San Bernardino County, and addresses the noise, safety, airspace protection, and overflight impacts of current and future airport activity; and

The Project is also located within the Airport Influence Area of Chino Airport, pursuant to the Chino Airport Overlay Zoning District (hereinafter referred to as "CNO OZD") and Reference I, Chino Airport Land Use Compatibility Plan (hereinafter referred to as CNO ALUCP) established in the City of Ontario Development Code. As the decision-making body for the Development Plan application and the recommending body for the Subdivision application, the Development Advisory Board has reviewed and considered the facts and information contained in the Application and supporting documentation against the ONT ALUCP CNO ALUCP compatibility factors, including Safety, Airspace Protection, Overflight. As a result, the Development Advisory Board, therefore, finds and determines that the Project, when implemented in conjunction with the conditions of approval, will be consistent with the policies and criteria set forth within the ONT ALUCP and the CNO ALUCP; and

WHEREAS, City of Ontario Development Code Division 2.03 (Public Hearings) prescribes the manner in which public notification shall be provided and hearing procedures to be followed, and all such notifications and procedures have been completed; and

WHEREAS, on May 1, 2023, the DAB of the City of Ontario conducted a hearing on the Application and concluded said hearing on that date; and

WHEREAS, all legal prerequisites to the adoption of this Decision have occurred.

PART 3: THE DECISION

NOW, THEREFORE, IT IS HEREBY FOUND, DETERMINED AND DECIDED by the Development Advisory Board of the City of Ontario as follows:

- <u>SECTION 1</u>: <u>Environmental Determination and Findings</u>. As the decision-making body for the Development Plan application and recommending body for the Subdivision application, the DAB has reviewed and considered the information contained in the previous Certified EIR and supporting documentation. Based upon the facts and information contained in the previous Certified EIR and supporting documentation, the DAB finds as follows:
- (1) The environmental impacts of this Project were previously reviewed in conjunction with File No. PSPA21-002, a Specific Plan Amendment to include the Project site into the Ontario Ranch Business Park Specific Plan, for which a Subsequent Environmental Impact Report (State Clearinghouse No. 2019050018) was adopted by the City Council on October 4, 2022.
- (2) The previous Certified EIR contains a complete and accurate reporting of the environmental impacts associated with the Project; and
- (3) The previous Certified EIR was completed in compliance with CEQA and the Guidelines promulgated thereunder, and the City of Ontario Local CEQA Guidelines; and
- (4) The previous Certified EIR reflects the independent judgment of the Planning Commission; and
- (5) The proposed Project will introduce no new significant environmental impacts beyond those previously analyzed in the previous Certified EIR, and all mitigation measures previously adopted with the Certified EIR, are incorporated herein by this reference.
- <u>SECTION 2</u>: <u>Subsequent or Supplemental Environmental Review Not Required.</u>
 Based on the information presented to the DAB, and the specific findings set forth in Section 1, above, the DAB finds that the preparation of a subsequent or supplemental Certified EIR is not required for the Project, as the Project:
- (1) Does not constitute substantial changes to the Certified EIR that will require major revisions to the Certified EIR due to the involvement of new significant environmental effects or a substantial increase in the severity of previously identified significant effects; and
- (2) Does not constitute substantial changes with respect to the circumstances under which the Certified EIR was prepared, that will require major revisions to the Certified EIR due to the involvement of new significant environmental effects or a substantial increase in the severity of the previously identified significant effects; and

- (3) Does not constitute substantial changes with respect to the circumstances under which the Certified EIR was prepared, that will require major revisions to the Certified EIR due to the involvement of new significant environmental effects or a substantial increase in the severity of the previously identified significant effects; and
- (4) Does not contain new information of substantial importance that was not known and could not have been known with the exercise of reasonable diligence at the time the Certified EIR was certified/adopted, that shows any of the following:
- (a) The Project will have one or more significant effects not discussed in the Certified EIR; or
- (b) Significant effects previously examined will be substantially more severe than shown in the Certified EIR; or
- (c) Mitigation measures or alternatives previously found not to be feasible would in fact be feasible and would substantially reduce one or more significant effects of the Project, but the City declined to adopt such measures; or
- (d) Mitigation measures or alternatives considerably different from those analyzed in the Certified EIR would substantially reduce one or more significant effects on the environment, but which the City declined to adopt.
- <u>SECTION 3</u>: <u>Concluding Facts and Reasons</u>. Based upon the substantial evidence presented to the DAB during the above-referenced hearing and upon the facts and information set forth in Parts I (Background and Analysis) and II (Recitals), above, and the determinations set forth in Sections 1 and 2, above, the DAB hereby concludes as follows:

<u>Development Plan</u>

- (1) The proposed development at the proposed location is consistent with the goals, policies, plans and exhibits of the Vision, Policy Plan (General Plan), and City Council Priorities components of The Ontario Plan. The proposed Project is located within the Business Park and Industrial land use districts of the Policy Plan Land Use Map, and the Ontario Ranch Business Park Specific Plan. The development standards and conditions under which the proposed Project will be constructed and maintained, is consistent with the goals, policies, plans, and exhibits of the Vision, Policy Plan (General Plan), and City Council Priorities components of The Ontario Plan; and
- (2) The proposed development is compatible with those on adjoining sites in relation to location of buildings, with particular attention to privacy, views, any physical constraint identified on the site and the characteristics of the area in which the site is located. The Project has been designed consistent with the requirements of the City of Ontario Development Code and the Ontario Ranch Business Park Specific Plan, including standards relative to the particular land use proposed (warehouse, distribution), as-well-

as building intensity, building and parking setbacks, building height, number of off-street parking and loading spaces, on-site and off-site landscaping, and fences, walls and obstructions; and

- (3) The proposed development will complement and/or improve upon the quality of existing development in the vicinity of the Project and the minimum safeguards necessary to protect the public health, safety and general welfare have been required of the proposed Project. The Development Advisory Board has required certain safeguards, and impose certain conditions of approval, which have been established to ensure that: [i] the purposes of the Ontario Ranch Business Park Specific Plan are maintained; [ii] the Project will not endanger the public health, safety or general welfare; [iii] the Project will not result in any significant environmental impacts; [iv] the Project will be in harmony with the area in which it is located; and [v] the Project will be in full conformity with the Vision, City Council Priorities and Policy Plan components of The Ontario Plan, and the Ontario Ranch Business Park Specific Plan; and
- (4) The proposed development is consistent with the development standards and design guidelines set forth in the Development Code, or applicable specific plan or planned unit development. The proposed Project has been reviewed for consistency with the general development standards and guidelines of the Ontario Ranch Business Park Specific Plan that are applicable to the proposed Project, including building intensity, building and parking setbacks, building height, amount of off-street parking and loading spaces, parking lot dimensions, design and landscaping, bicycle parking, on-site landscaping, and fences and walls, as-well-as those development standards and guidelines specifically related to the particular land use being proposed (warehouse, distribution). As a result of this review, the Development Advisory Board has determined that the Project, when implemented in conjunction with the conditions of approval, will be consistent with the development standards and guidelines described in the Ontario Ranch Business Park Specific Plan.

Tentative Parcel or Tract Maps

(1) The proposed Tentative Tract/Parcel Map is consistent with the goals, policies, plans, and exhibits of the Vision, Policy Plan (General Plan), and City Council Priorities components of The Ontario Plan, and applicable area and specific plans, and planned unit developments. The proposed Tentative Tract/Parcel Map is located within the Business Park and Industrial land use districts of the Policy Plan Land Use Map, and the Ontario Ranch Business Park Specific Plan. The proposed subdivision is consistent with the goals, policies, plans, and exhibits of the Vision, Policy Plan (General Plan), and City Council Priorities components of The Ontario Plan, as the Project will contribute to the establishment of "[a] dynamic, progressive city containing distinct and complete places that foster a positive sense of identity and belonging among residents, visitors, and businesses" (Goal CD-1). Furthermore, the Project will promote the City's policy to "take actions that are consistent with the City being a leading urban center in Southern California while recognizing, enhancing, and preserving the character of our existing viable neighborhoods" (Policy CD-1.1 City Identity).

- The design or improvement of the proposed Tentative Tract/Parcel Map is (2)consistent with the goals, policies, plans and exhibits of the Vision, Policy Plan (General Plan), and City Council Priorities components of The Ontario Plan, and applicable specific plans and planned unit developments. The proposed Tentative Tract/Parcel Map is located within the Business Park and Industrial land use districts of the Policy Plan Land Use Map, and the Ontario Ranch Business Park Specific Plan. The proposed design or improvement of the subdivision is consistent with the goals, policies, plans, and exhibits of the Vision, Policy Plan (General Plan), and City Council Priorities components of The Ontario Plan, as the Project will provide "[a] high level of design quality resulting in neighborhoods, commercial areas, public spaces, parks, and streetscapes that are attractive, safe, functional, human-scale, and distinct" (Goal CD-2). Furthermore, the Project will promote the City's policy to "collaborate with the development community to design and build neighborhoods, streetscapes, sites, outdoor spaces, landscaping, and buildings to reduce energy demand through solar orientation, maximum use of natural daylight, passive solar and natural ventilation, building form, mechanical and structural systems, building materials, and construction techniques" (Policy CD-2.7 Sustainability).
- (3) The site is physically suitable for the type of development proposed. The Project site meets the minimum lot area and dimensions of the Ontario Ranch Business Park Specific Plan, and is physically suitable for the type of industrial development proposed in terms of zoning, land use and development activity proposed, and existing and proposed site conditions.
- (4) The site is physically suitable for the density/intensity of development proposed. The Project site is proposed for industrial development at a floor area ratio of 0.45. The Project site meets the minimum lot area and dimensions of the Ontario Ranch Business Park Specific Plan district and is physically suitable for this proposed density / intensity of development.
- (5) The design of the subdivision or the proposed improvements thereon, are not likely to cause substantial environmental damage, or substantially and avoidably injure fish or wildlife, or their habitat. The Project site is not located in an area that has been identified as containing species identified as a candidate, sensitive, or special status species in local or regional plans, policies or regulations or by the California Department of Fish and Wildlife or the U.S. Fish and Wildlife Service, nor does the site contain any riparian habitat or other sensitive natural community, and no wetland habitat is present on site; therefore, the design of the subdivision, or improvements proposed thereon, are not likely to cause substantial environmental damage, or substantially and avoidably injure fish or wildlife, or their habitat.
- (6) The design of the subdivision, or the type of improvements thereon, are not likely to cause serious public health problems. The design of the proposed subdivision, and the industrial improvements existing or proposed on the Project site, are not likely to cause serious public health problems, as the Project is not anticipated to involve the transport, use, or disposal of hazardous materials during either construction or Project

implementation, include the use of hazardous materials or volatile fuels, nor are there any known stationary commercial or industrial land uses within close proximity to the subject site that use/store hazardous materials to the extent that they would pose a significant hazard to visitors or occupants to the Project site.

(7) The design of the subdivision, or the type of improvements thereon, will not conflict with easements acquired by the public at large for access through, or use of property within, the proposed subdivision. The proposed subdivision has provided for all necessary public easements and dedications for access through, or use of property within, the proposed subdivision. Furthermore, all such public easements and dedications have been designed pursuant to: (a) the requirements of the Policy Plan component of The Ontario Plan and applicable area plans; (b) applicable specific plans or planned unit developments; (c) applicable provisions of the City of Ontario Development Code; (d) applicable master plans and design guidelines of the City; and (e) applicable Standard Drawings of the City.

<u>SECTION 4</u>: <u>Development Advisory Board Action</u>. Based on the findings and conclusions set forth in Sections 1 through 3, above, the DAB hereby APPROVES the Development Plan (File No. PDEV22-008) and recommends the Planning Commission APPROVES the Tentative Parcel Map No. 20517 (File No. PMTT22-005). Applications subject to each and every condition set forth in the Conditions of Approval included as Attachment A of this Decision, and incorporated herein by this reference.

<u>SECTION 5</u>: <u>Indemnification</u>. The Applicant shall agree to defend, indemnify and hold harmless, the City of Ontario or its agents, officers, and employees from any claim, action or proceeding against the City of Ontario or its agents, officers or employees to attack, set aside, void or annul this approval. The City of Ontario shall promptly notify the applicant of any such claim, action or proceeding, and the City of Ontario shall cooperate fully in the defense.

<u>SECTION 6</u>: <u>Custodian of Records</u>. The documents and materials that constitute the record of proceedings on which these findings have been based are located at the City of Ontario City Hall, 303 East "B" Street, Ontario, California 91764. The custodian for these records is the City Clerk of the City of Ontario. The records are available for inspection by any interested person, upon request.

APPROVED AND ADOPTED this 1st day of May 2023.

Development Advisory Board Chairman

Exhibit A: PROJECT LOCATION MAP

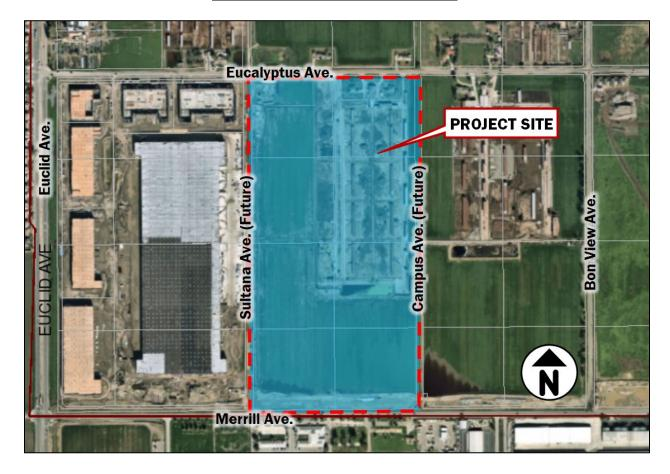


Exhibit B: TENTATIVE PARCEL MAP NO. 20517

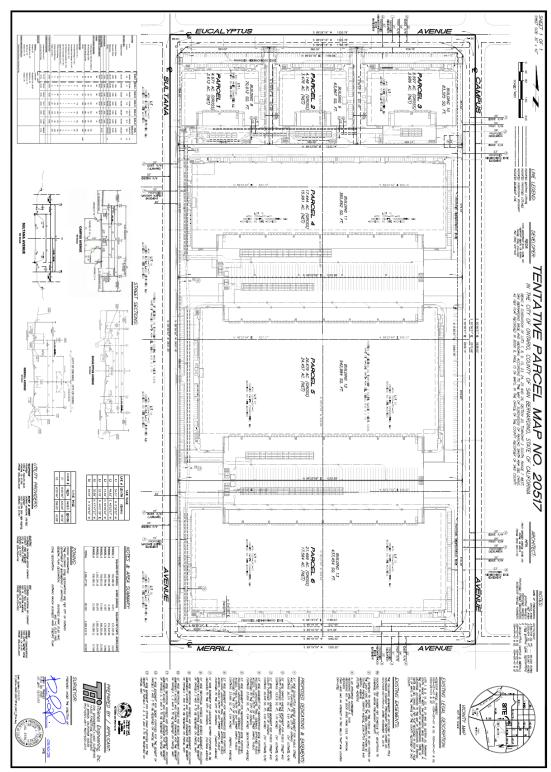




Exhibit C: SITE PLAN

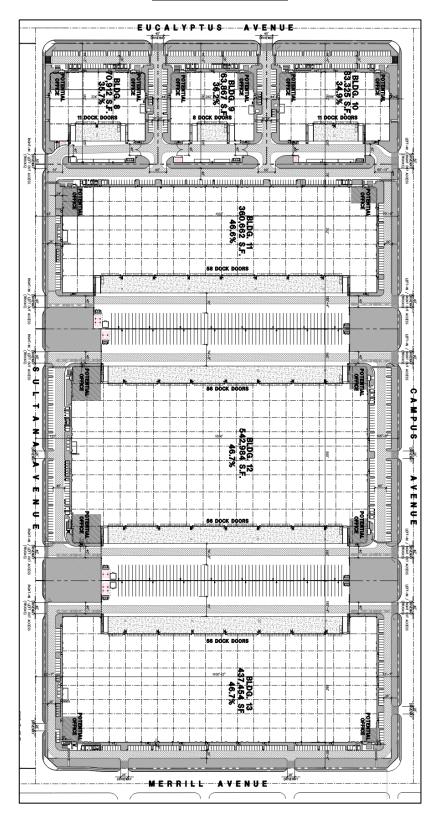




Exhibit D: CONCEPTUAL LANDSCAPE PLAN

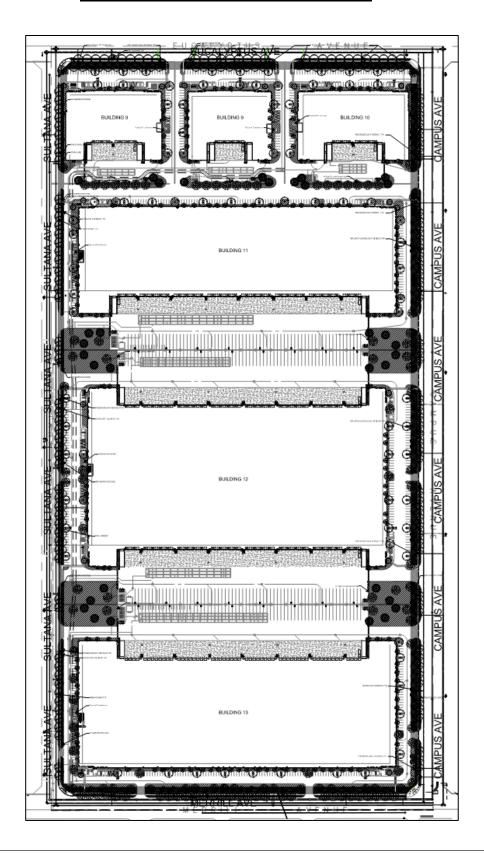
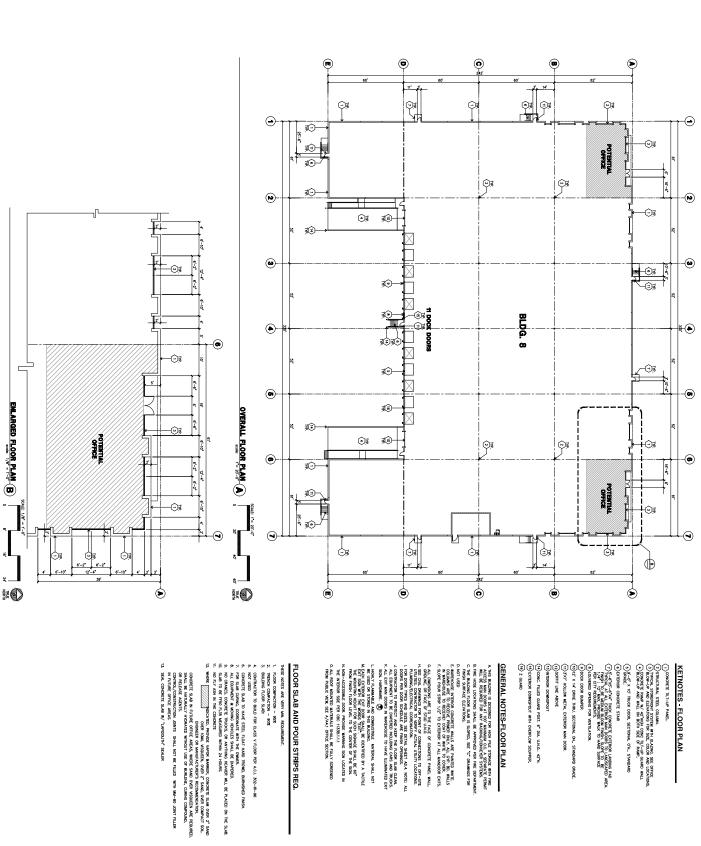


Exhibit E: FLOOR PLAN

(Building Floor Plans to follow this page.)



KETNOTES - FLOOR PLAN

(\$) STRUCTURAL STEEL COLUMN

(\$) CONCETE RAND RATINGS FOR BZZ. COLOR AND LOCATIONS.

(\$) CONCETE RAND RATINGS FOR BZZ. COLOR AND LOCATIONS.

(\$) CONCETE RAND RATINGS FOR BZZ. COLOR AND LOCATIONS.

(\$) CONCETE RAND RATINGS FOR BZZ. COLOR AND LOCATIONS.

(2) 5"-6"X5"-6"X4" PHOX CONDETE EXTENDS LANDING PAD THROAL AT ALL EXTENDS WAS DODES TO LANDISHED AREA FINES TO REMEMBER TO A READING BOAR THROAT SACRE TO BE 1/4": 1"2" MAX. PRODES MAX. TO HARD SURFACE FOR THE CONDENSIONS.

(1) 3'X7' HOLLOW METAL EXTERIOR MAN DOOR. DOCK DOOR BUMPER

(D)12' X 14' DRIVE THRU. SECTIONAL OH., STANDARD GRADE

SENERAL NOTES-FLOOR PLAN

A THIS BRUDNE IS DESIGNED FOR HIGH PILE STROAGE WITH FIRE ACCESS MAN DOORS AT FOOT WANNING LOK, AS SEPACITE FERMING THE MET ACCESS MAY DOADNING/CHAPTERS STSTUMS.

JUST HER LINES LICATIONS STALL BE APPROVED FOR FIRE EXPANDENT.

THE BRUDNED FLOOR SLAP IS SLAPED, SEE "C" DRAINNESS FOR PINESS LIGHTED SEE "C" DRAINNESS FOR PINESS LIGHTED.

WAREHOUSE INTERIOR CONCRETE WALLS ARE PAINTED WHITE. COLUMNS ARE TO RECEIVE POWER OHLY, ALL GIP: BD. WALLS IN WAREHOUSE TO DECEIVE! COACH OF WHITE TO COKER. SLOPE POUR STRIP 1/2" TO EXTERIOR AT ALL MANDOOR EXITS.

THIENES DFA RPM RPM RPM HUNTER SHAMBAUGH SCG

DOCT 124 N FIRST DEATH OF SHEET, CONSTITUAN OR 2540 OPEN TO THE SHEET OF SH

8-DAB-A2.1

CALIFORNIA, ONTARIO

ONTARIO RANCH BUSINESS PARK PHASE II BUILDING 8

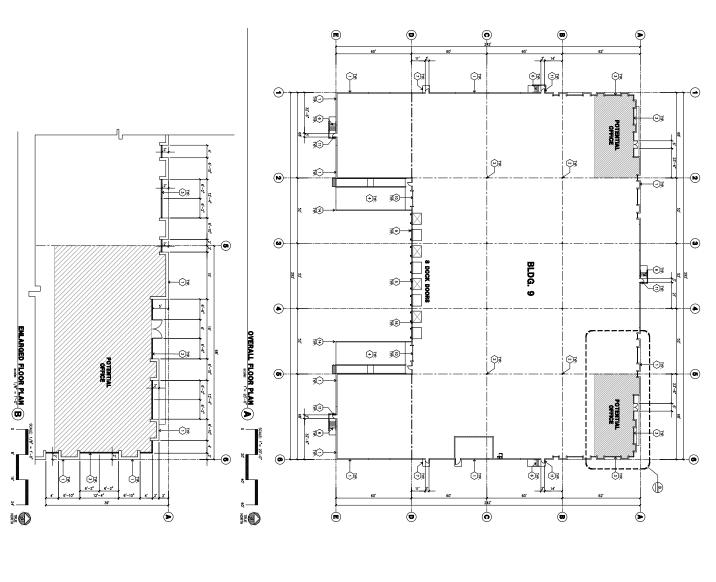
Project:

ess: 4450 MacArthur Blvd #100 Newport Beach, CA 92660 e: (949)216-7300

Owner:

ELV PHASE 2, LLC

irvine, ca 92612 tel: 949-963-1770 fax: 949-863-0851 email: hpa@hparchs, con



KETNOTES - FLOOR PLAN

OONCRETE TILT-UP PANEL.

(2) STRUCTURAL STEEL COLUMN.

(3) STRUCTURAL STEEL COLUMN.

(3) BLOW-LD AND ELEVATIONS FOR SIZE, COLOR AND LOCATIONS.

(4) BLOW-LD AND WILL ON BOTH SIZE OF RAMP, AND WALL ON BOTH SIZE OF RAMP.

(6)EXTERIOR CONCRETE STAIR (5)9"-0" x 10" TRUCK DOOR, SECTIONAL O'H., STANDARD GRADE.

(9)DOCK DOOR BUMPER (10)12' X 14' DRIVE THRU. SECTIONAL OH., STANDARD GRADE.

T) 3'X7' HOLLOW METAL EXTERIOR MAN DOOR. SOFFIT LINE ABOVE

(4) CONC. FILED GUMED POST. 6" DIA. UN.O.. 42"H.
(15) EXTERIOR DOWNSPOUT WITH OVERSLOW SCUPPER,
(16) Z GUMED

GENERAL NOTES-FLOOR PLAN

THIS BULDON IS DESIDED FOR HIGH HILE STROAGE WITH FIRE ACCESS WIN DOORS AT FOUR MANNIN OA. A SEPARATE FERRING WILL BE REQUIRED FOR ANY BADONS/CHWETER STEELS.
FIRE HOUSE CUCNINGS WALL BE APPROVED FOR FIRE DEPARTMENT.
THE BULDON O FLORE SAUB IS SLOPED. SET "C" DHAINNES FOR THEMS! SERVE ELECTRICAL SET "C" DHAINNES FOR THEMS! SERVE ELECTR

. WAREHOUSE INTERIOR CONCRETE WALLS ARE PAINTED WHITE.
COLUMNS ARE TO RECEIVE PRIMER ONLY, ALL GIP: 80, WALLS
IN WAREHOUSE TO RECEIVE! COAT OF WHITE TO COME.
SLOPE POUR STRIP 1/2" TO EXTERIOR AT ALL MANDOOR ENTS.

A CHARLES STATES OF THE LANG OF CONDITIE PARE, WALL
MEST CHARLES FOR PORT OF CONSISTIONS TO GFT-SIT
UNITED, COMPANION TO WORTH CANADA
UNITED, COMPANION TO WORTH CANADA
UNITED, COMPANION TO WORTH CANADA
UNITED COMPANION TO WORTH CANADA
UNITED COMPANION TO WORTH CANADA
A COMPANION TO PROTECT AND SETS THE LOOK SA GLUAN
A COMPANION TO WORTH THE MOST THE LOOK SA GLUAN
A LOOKANOON TO WORTH THE MOST THE LOOK SA GLUAN
A LOOKANOON TO WORTH THE MOST THE LOOK SA GLUAN
A LOOKANOON TO WORTH THE MOST THE LOOK SA GLUAN
A LOOKANOON TO WORTH THE MOST THE LOOK SA GLUAN
A LOOKANOON TO WORTH THE MOST THE MOST

L LAGRA Y LAMMARE AND COMMITTINE MATERIA, SHALL HOT RE LOSDI DE STORM IN THIS RELLING. MLCHI CHERGRE EDIT DOOR SHALL BE COMMITTINE OF A FACILIE FOR MINISH THE MATERIA COMMITTINE OF THE SHALL MLCHI CHERGRE EDIT OF SHALL BE SHALL BE SHALL MLCHI CHERGRE SEE FIRE COS LIABAND SHALL LOCATED IN ML MINISHOO SEE FIRE COS LIABAND.

FLOOR SLAB AND POUR STRIPS REQ. THESE NOTES ARE VERY MIN. REQUIREMENT.

I. FLOOR COMPACTION - 95%
2. TRENCH COMPACTION - 90%
3. BUILDING FLOOR SLAB:

CONTRACTOR TO BUILD FOR CLASS Y FLOOR FOR ACL. 302-16-36

NOT USED

CONCRETE ALS TO HAVE STEEL FLOAT HADD TROME. BERNESSED PHISE.

FOR SLAG CLOSING, COORDINATE WITH THE CONTROL.

NO CAMESE, COMPACTE TROMES, ON ANYTHING FACURE WILL BE FLACED ON THE SLAG.

JUL 10 BE FIND FLOS AND MEND AT HADDE.

NO FLOAT HAD BUILD SECREDIE.

THIENES DFA RPM RPM RPM HUNTER SHAMBAUGH SCG

WORT SAME REPORT WORK BARRES, CONSETT SAME OVER 2" SAME OVER STATES OF COMPANY OF STATES OF COMPANY OF SAME OVER STATES OF COMPANY OF SAME OVER SA

ON TRACTOR OF THE PLED WITH MM-80 JOINT FILER ON THE OFFICE AREAS.

SEAL CONCRETE SLAB W/ "LAPIDOLITH" SEALER

3RD SUBMITTAL

CALIFORNIA, ONTARIO

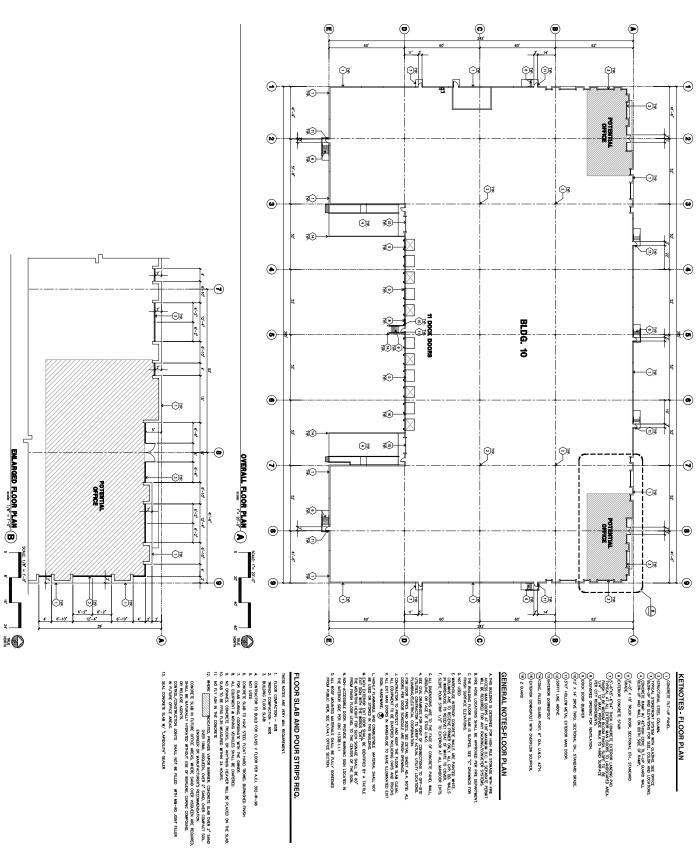
ONTARIO RANCH BUSINESS PARK PHASE II BUILDING 9 Project:

ess: 4450 MacArthur Blvd #100 Newport Beach, CA 92660 e: (949)216-7300

ELV PHASE 2, LLC Owner:

irvine, ca 92612 tel: 949-963-1770 fax: 949-863-0851 email: hpa@hparchs, con

9-DAB-A2.1



CALIFORNIA, ONTARIO

THIENES DFA RPM RPM RPM HUNTER SHAMBAUGH SCG

3RD SUBMITTAL

ONTARIO RANCH BUSINESS PARK PHASE II BUILDING 10

Project:


ess: 4450 MacArthur Blvd #100 Newport Beach, CA 92660 e: (949)216-7300

ELV PHASE 2, LLC




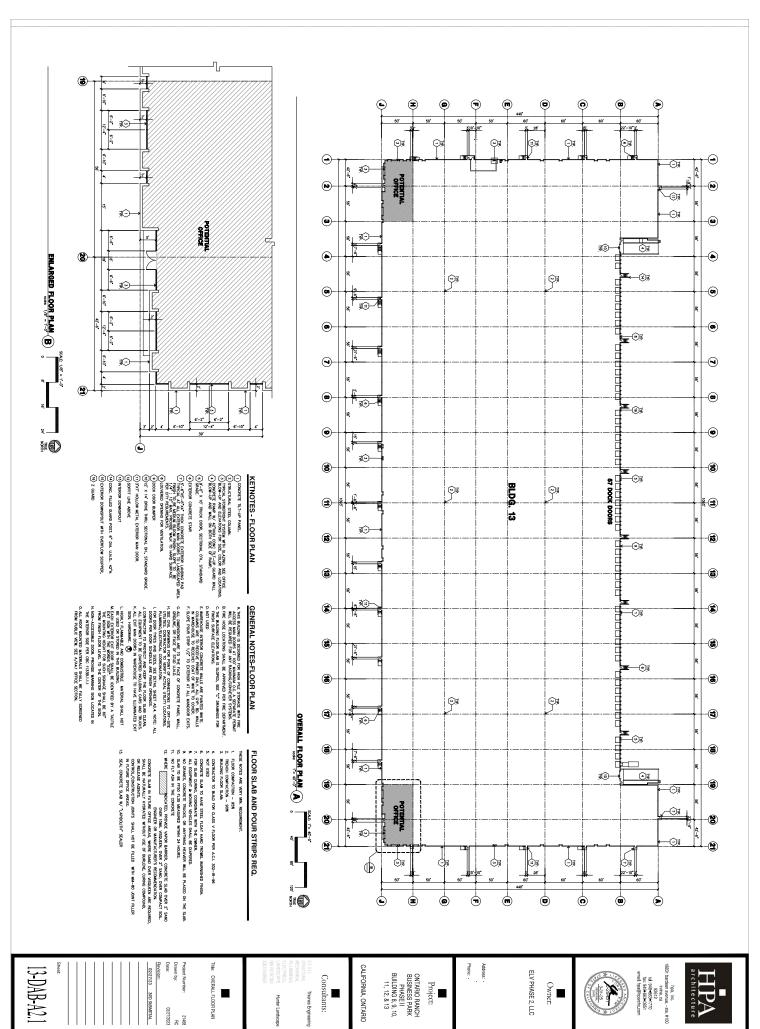
hpa, inc. 831 bardeen avenue, - ste. irvine, ca 92812 tel: 949-963-1770 fax: 949-963-1770 email: hpa@hparchs, con

ilem B - 24 01 121



11 IO C2 - d mail





11em B - 21 01 121

Exhibit F: ELEVATIONS

(Building Elevations to follow this page)



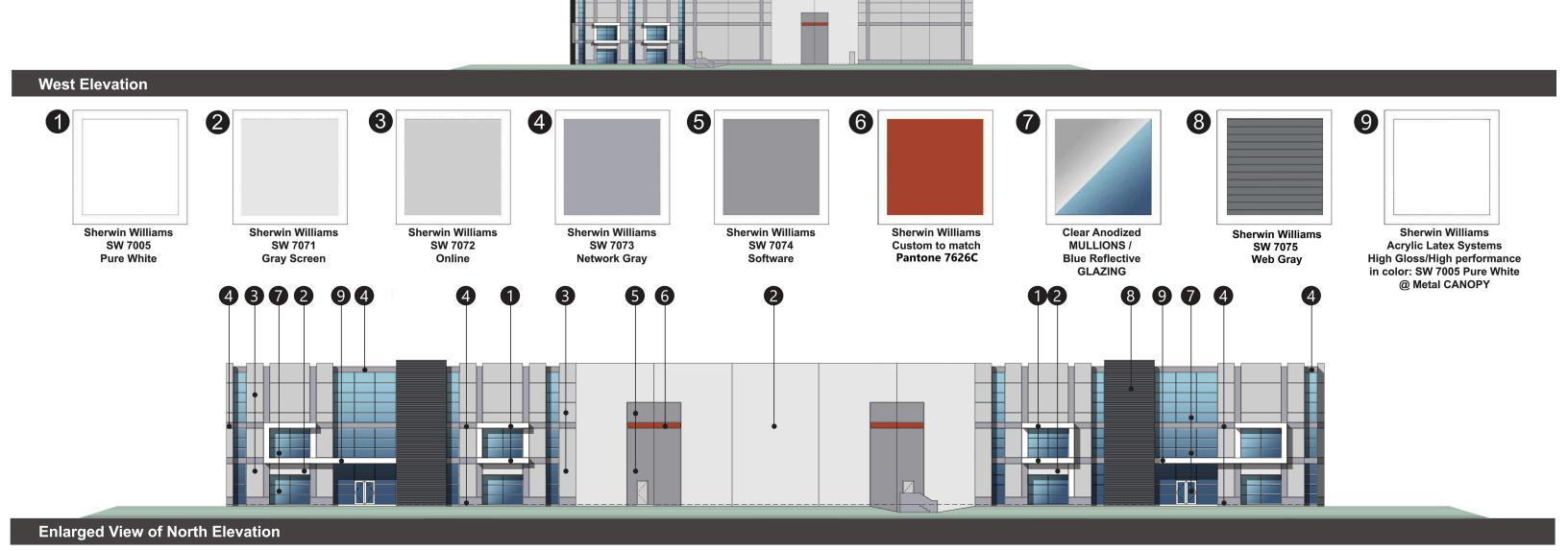








North Elevation





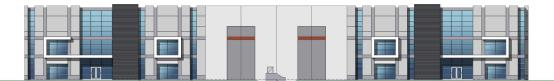


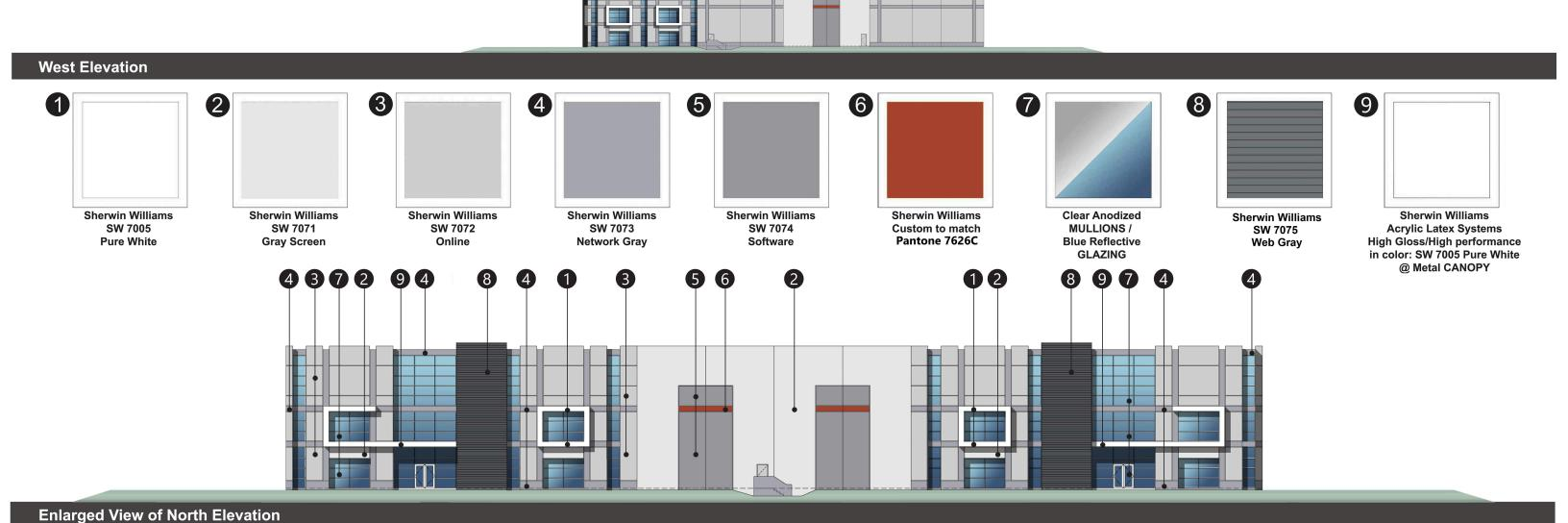
















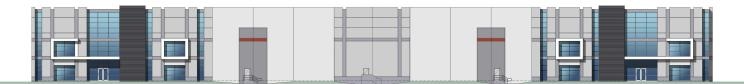


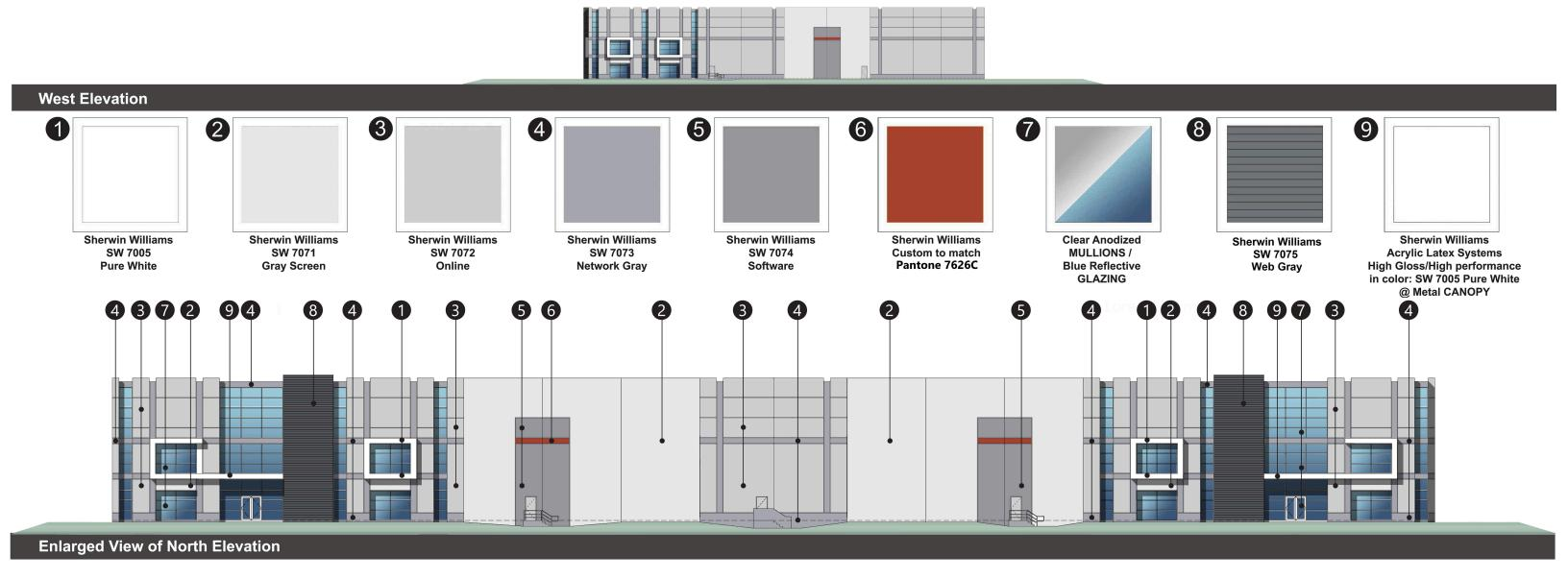

















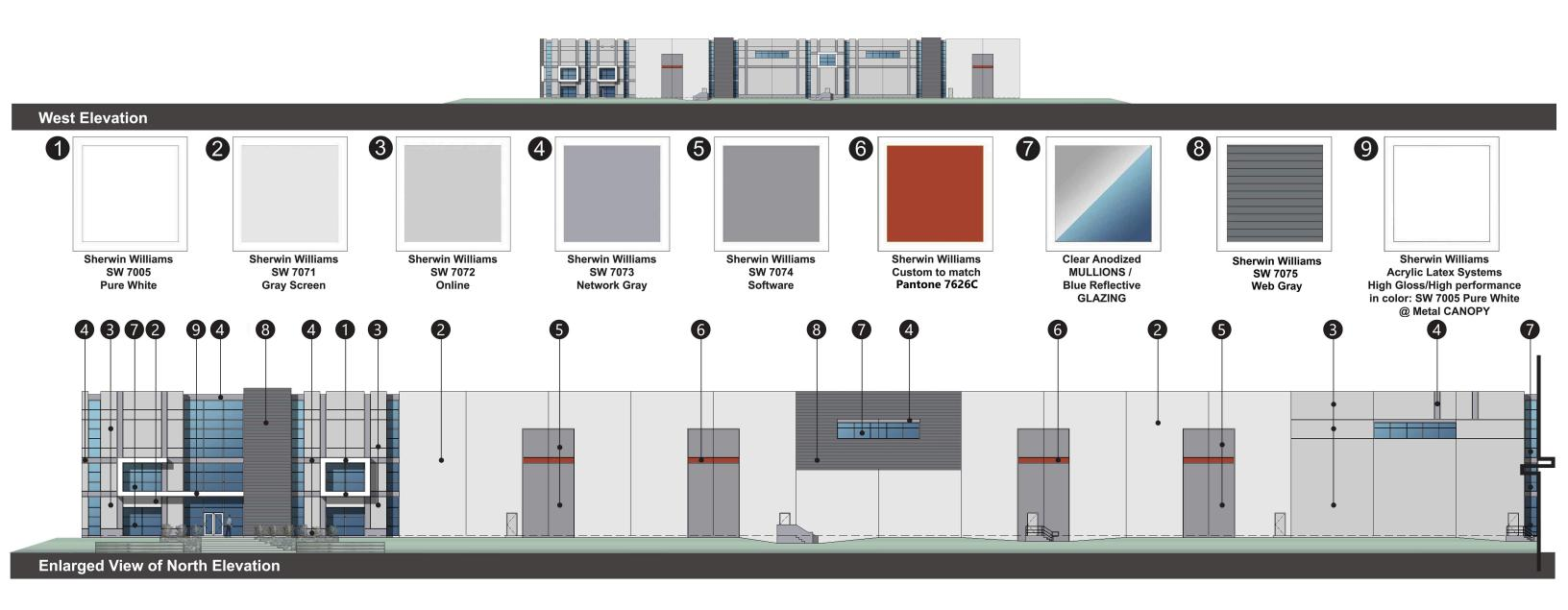
















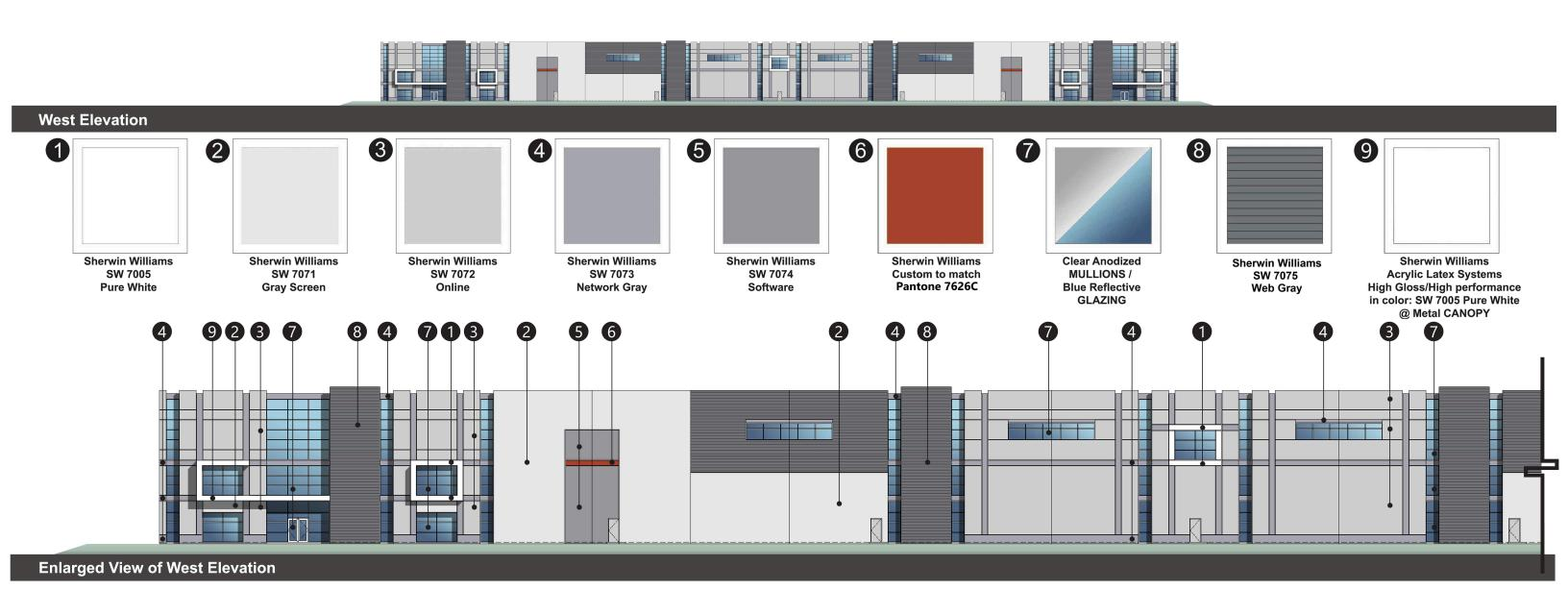


East Elevation







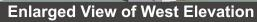








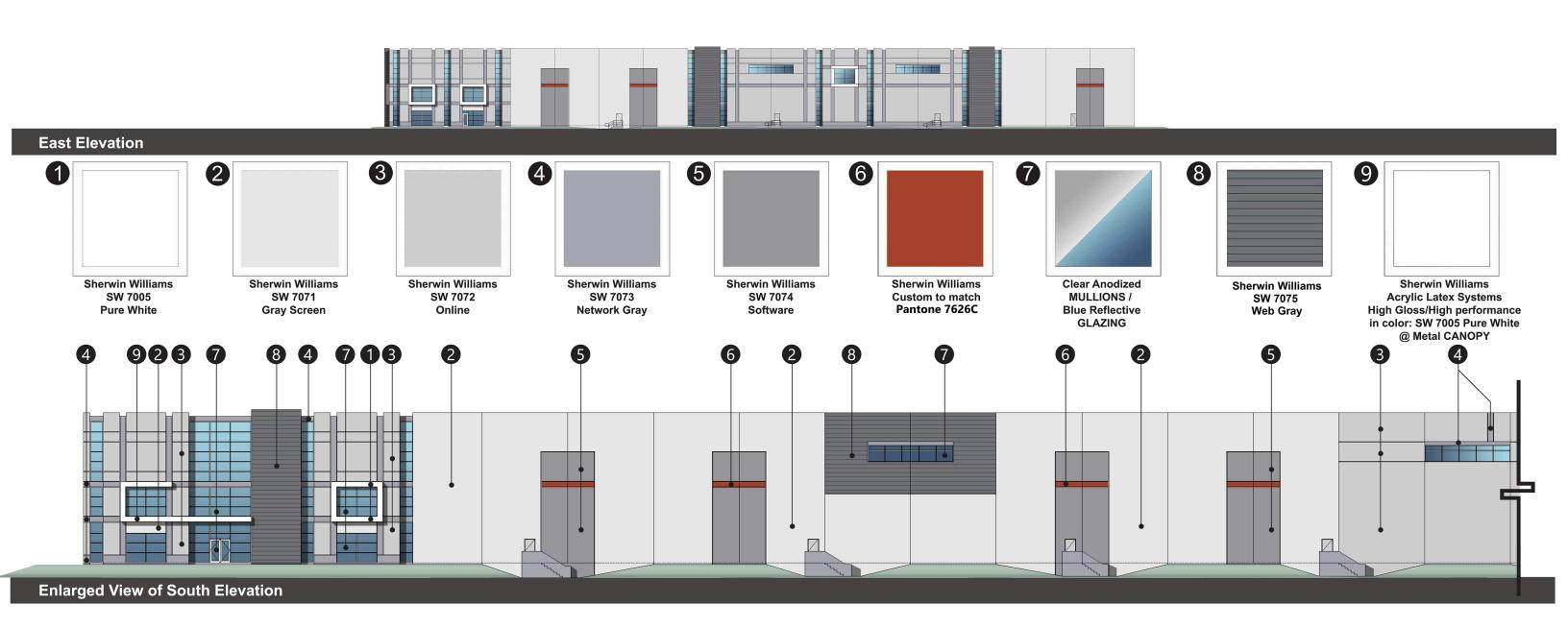








South Elevation







Attachment A: Conditions of Approval

(Conditions of Approval follow this page)



LAND DEVELOPMENT DIVISION CONDITIONS OF APPROVAL

303 East B Street, Ontario, California 91764 Phone: 909.395.2036 / Fax: 909.395.2420

Date Prepared: 4/18/2023

File No: PMTT22-005

Related Files: PDEV22-008

Project Description: A public hearing to consider Tentative Parcel Map No. _____ to subdivide the Project site to construct six industrial buildings totaling 1,559,204 square feet, on 80 acres of land bordered by Eucalyptus, Campus, Merrill, and Sultana Avenues, and located within the BP (Business Park) and IG (Industrial General) land use districts of the Ontario Ranch Business Park Specific Plan; (APN(s): 1054-041-01, 1054-041-02, 1054-031-01, 1054-031-02, 1054-261-01, 1054-261-02, 1054-291-01, 1054-291-02); **submitted by Euclid Land Ventures, LLC.**

Prepared By: Alexis Vaughn, Associate Planner

<u>Phone</u>: 909.395.2416 (direct) <u>Email</u>: avaughn@ontarioca.gov

The Planning Department, Land Development Section, conditions of approval applicable to the above-described Project, are listed below. The Project shall comply with each condition of approval listed below:

- **1.0 Standard Conditions of Approval.** The project shall comply with the *Standard Conditions* for New Development, adopted by City Council Resolution No. 2017-027 on April 18, 2017. A copy of the *Standard Conditions* for New Development may be obtained from the Planning Department or City Clerk/Records Management Department.
- **2.0 Special Conditions of Approval.** In addition to the *Standard Conditions for New Development* identified in condition no. 1.0, above, the project shall comply with the following special conditions of approval:

2.1 Time Limits.

(a) Tentative Parcel Map approval shall become null and void 2 years following the effective date of application approval, unless the final parcel map has been recorded, or a time extension has been approved by the Planning Commission pursuant to Development Code Section 2.02.025 (Time Limits and Extensions). This Permit does not supersede any individual time limits specified herein for performance of specific conditions or improvements.

2.2 Subdivision Map.

(a) The Final Parcel Map shall be in conformance with the approved Tentative Parcel Map on file with the City. Variations rom the approved Tentative Parcel Map may be reviewed and approved by the Planning Department. A substantial variation from the approved

Tentative Parcel Map may require review and approval by the Planning Commission, as determined by the Planning Director.

- **(b)** Tentative Parcel Map approval shall be subject to all conditions, requirements and recommendations from all other departments/agencies provided on the attached reports/memorandums.
- (c) Pursuant to California Government Section 66474.9, the subdivider agrees that it will defend, indemnify, and hold harmless the City of Ontario or its agents, officers and employees from any claim, action or proceeding against the City of Ontario or its agents, officers or employees to attack, set aside, void or annul any approval of the City of Ontario, whether by its City Council, Planning Commission or other authorized board or officer of this subdivision, which action is brought within the time period provided for in Government Code Section 66499.37. The City of Ontario shall promptly notify the subdivider of any such claim, action or proceeding and the City of Ontario shall cooperate fully in the defense.
- **2.3** <u>General Requirements.</u> The Project shall comply with the following general requirements:
- (a) All construction documentation shall be coordinated for consistency, including, but not limited to, architectural, structural, mechanical, electrical, plumbing, landscape and irrigation, grading, utility and street improvement plans. All such plans shall be consistent with the approved entitlement plans on file with the Planning Department.
- **(b)** The project site shall be developed in conformance with the approved plans on file with the City. Any variation from the approved plans must be reviewed and approved by the Planning Department prior to building permit issuance.
- **(c)** The herein-listed conditions of approval from all City departments shall be included in the construction plan set for project, which shall be maintained on site during project construction.

2.4 Landscaping.

- (a) The Project shall provide and continuously maintain landscaping and irrigation systems in compliance with the provisions of Ontario Development Code Division 6.05 (Landscaping).
- **(b)** Comply with the conditions of approval of the Planning Department; Landscape Planning Division.
- **(c)** Landscaping shall not be installed until the Landscape and Irrigation Construction Documentation Plans required by Ontario Development Code Division 6.05 (Landscaping) have been approved by the Landscape Planning Division.
- **(d)** Changes to approved Landscape and Irrigation Construction Documentation Plans, which affect the character or quantity of the plant material or irrigation system design, shall be resubmitted for approval of the revision by the Landscape Planning Division, prior to the commencement of the changes.

2.5 Walls and Fences.

- (a) All Project walls and fences shall comply with the requirements of Ontario Development Code Division 6.02 (Walls, Fences and Obstructions).
- **(b)** Final design and wall locations shall be subject to review and approval by the Planning Department during plan check review.

2.6 Parking, Circulation and Access.

- (a) The Project shall comply with the applicable off-street parking, loading and lighting requirements of City of Ontario Development Code Division 6.03 (Off-Street Parking and Loading).
- **(b)** All drive approaches shall be provided with an enhanced pavement treatment. The enhanced paving shall extend from the back of the approach apron, into the site, to the first intersecting drive aisle or parking space. Final design shall be subject to review and approval by the Planning Department during plan check review.
- **(c)** Areas provided to meet the City's parking requirements, including off-street parking and loading spaces, access drives, and maneuvering areas, shall not be used for the outdoor storage of materials and equipment, nor shall it be used for any other purpose than parking.
- **(d)** The required number of off-street parking spaces and/or loading spaces shall be provided at the time of site and/or building occupancy. All parking and loading spaces shall be maintained in good condition for the duration of the building or use.
- **(e)** Parking spaces specifically designated and conveniently located for use by the physically disabled shall be provided pursuant to current accessibility regulations contained in State law (CCR Title 24, Part 2, Chapters 2B71, and CVC Section 22507.8).
- (f) Bicycle parking facilities, including bicycle racks, lockers, and other secure facilities, shall be provided in conjunction with development projects pursuant to current regulations contained in CALGreen (CAC Title 24, Part 11). Final design and placement of bicycle parking facilities shall be subject to Planning Department review and approval.

2.7 Outdoor Loading and Storage Areas.

- (a) Loading facilities shall be designed and constructed pursuant to Development Code Division 6.03 (Off-Street Parking and Loading).
- **(b)** Areas designated for off-street parking, loading, and vehicular circulation and maneuvering, shall not be used for the outdoor storage of materials or equipment.
- **(c)** Outdoor loading and storage areas, and loading doors, shall be screened from public view pursuant to the requirements of Development Code Paragraph 6.02.025.A.2 (Screening of Outdoor Loading and Storage Areas, and Loading Doors) Et Seq.

File No.: PMTT22-005

- **(d)** Outdoor loading and storage areas shall be provided with gates that are view-obstructing by one of the following methods:
- (i) Construct gates with a perforated metal sheet affixed to the inside of the gate surface (50 percent screen); or
- (ii) Construct gates with minimum one-inch square tube steel pickets spaced at maximum 2-inches apart.
- **(e)** The minimum gate height for screen wall openings shall be established based upon the corresponding wall height, as follows:

Screen Wall Height	Minimum Gate Height
14 feet:	10 feet
12 feet:	9 feet
10 feet:	8 feet
8 feet:	8 feet
6 feet:	6 feet

2.8 Site Lighting.

- (a) All off-street parking facilities shall be provided with nighttime security lighting pursuant to Ontario Municipal Code Section 4-11.08 (Special Residential Building Provisions) and Section 4-11.09 (Special Commercial/Industrial Building Provisions), designed to confine emitted light to the parking areas. Parking facilities shall be lighted from sunset until sunrise, daily, and shall be operated by a photocell switch.
- **(b)** Unless intended as part of a master lighting program, no operation, activity, or lighting fixture shall create illumination on any adjacent property.

2.9 Mechanical and Rooftop Equipment.

- (a) All exterior roof-mounted mechanical, heating and air conditioning equipment, and all appurtenances thereto, shall be completely screened from public view by parapet walls or roof screens that are architecturally treated so as to be consistent with the building architecture.
- **(b)** All ground-mounted utility equipment and structures, such as tanks, transformers, HVAC equipment, and backflow prevention devices, shall be located out of view from a public street, or adequately screened through the use of landscaping and/or decorative low garden walls.
- **2.10** <u>Security Standards</u>. The Project shall comply with all applicable requirements of Ontario Municipal Code Title 4 (Public Safety), Chapter 11 (Security Standards for Buildings).

2.11 Signs.

- (a) All Project signage shall comply with the requirements of Ontario Development Code Division 8.1 (Sign Regulations).
- **2.12** <u>Sound Attenuation</u>. The Project shall be constructed and operated in a manner so as not to exceed the maximum interior and exterior noised levels set forth in Ontario Municipal Code Title 5 (Public Welfare, Morals, and Conduct), Chapter 29 (Noise).
- 2.13 <u>Covenants, Conditions and Restrictions (CC&Rs)/Mutual Access and Maintenance</u>
 Agreements.
- (a) CC&Rs shall be prepared for the Project and shall be recorded prior to the issuance of a building permit.
- **(b)** The CC&Rs shall be in a form and contain provisions satisfactory to the City. The articles of incorporation for the property owners association and the CC&Rs shall be reviewed and approved by the City.
- **(c)** CC&Rs shall ensure reciprocal parking and access between parcels, and common maintenance of:
 - (i) Landscaping and irrigation systems within common areas;
- (ii) Landscaping and irrigation systems within parkways adjacent to the project site, including that portion of any public highway right-of-way between the property line or right-of-way boundary line and the curb line and also the area enclosed within the curb lines of a median divider (Ontario Municipal Code Section 7-3.03), pursuant to Ontario Municipal Code Section 5-22-02;
 - (iii) Shared parking facilities and access drives; and
 - (iv) Utility and drainage easements.
- (d) CC&Rs shall include authorization for the City's local law enforcement officers to enforce City and State traffic and penal codes within the project area.
- **(e)** The CC&Rs shall grant the City of Ontario the right of enforcement of the CC&R provisions.
- **(f)** A specific methodology/procedure shall be established within the CC&Rs for enforcement of its provisions by the City of Ontario, if adequate maintenance of the development does not occur, such as, but not limited to, provisions that would grant the City the right of access to correct maintenance issues and assess the property owners association for all costs incurred.

2.14 Environmental Requirements.

(a) The environmental impacts of this Project were previously reviewed in conjunction with Subsequent Environmental Impact Report (State Clearinghouse No. 2019050018) for the Ontario Ranch Business Park Specific Plan in association with File No. PSPA21-002, an amendment to the Ontario Ranch Business Park Specific Plan to include and assign land use designations to the Project site. The Project is subject to the mitigation measures provided in the Ontario Ranch Business Park Specific Plan Environmental Impact Report.

- **(b)** If human remains are found during project grading/excavation/construction activities, the area shall not be disturbed until any required investigation is completed by the County Coroner and Native American consultation has been completed (if deemed applicable).
- (c) If any archeological or paleontological resources are found during project grading/excavation/construction, the area shall not be disturbed until the significance of the resource is determined. If determined to be significant, the resource shall be recovered by a qualified archeologist or paleontologist consistent with current standards and guidelines, or other appropriate measures implemented.
- **2.15** Indemnification. The applicant shall agree to defend, indemnify and hold harmless, the City of Ontario or its agents, officers, and employees from any claim, action or proceeding against the City of Ontario or its agents, officers or employees to attack, set aside, void or annul any approval of the City of Ontario, whether by its City Council, Planning Commission or other authorized board or officer. The City of Ontario shall promptly notify the applicant of any such claim, action or proceeding, and the City of Ontario shall cooperate fully in the defense.

2.16 Additional Fees.

- (a) Within 5 days following final application approval, the Notice of Determination ("NOD") filing fee shall be provided to the Planning Department. The fee shall be paid by check, made payable to the "Clerk of the Board of Supervisors", which shall be forwarded to the San Bernardino County Clerk of the Board of Supervisors, along with all applicable environmental forms/notices, pursuant to the requirements of the California Environmental Quality Act ("CEQA"). Failure to provide said fee within the time specified will result in the extension of the statute of limitations for the filing of a CEQA lawsuit from 30 days to 180 days.
- **(b)** After the Project's entitlement approval, and prior to issuance of final building permits, the Planning Department's <u>Plan Check</u> and <u>Inspection</u> fees shall be paid at the rate established by resolution of the City Council.

2.17 Related Applications.

- (a) Tentative Parcel Map No. 20517 (File No. PMTT22-005) approval shall not be final and complete until such time that related File No. PDEV22-008 has been approved by the Development Advisory Board.
- **(b)** Tentative Parcel Map No. 20517 (File No. PMTT22-005) approval shall not be final and complete until such time that related File No. PDA21-006 has been approved by the City council.
- **2.18** <u>Public Art</u>. The Project is subject to the requirements of the City's Public Art Ordinance (Ontario Municipal Code Section 5-33.05. Private Art for Public Enjoyment in Commercial and Industrial Development Projects).
- **2.19** <u>Final Occupancy</u>. The Project Architect of record will certify that construction of each building site and the exterior elevations of each structure shall be completed in compliance with the approved plans. Any deviation to approved plans shall require a resubmittal to the Planning Department for review and approval prior to construction. The Occupancy Release

Planning Department – Land Development Division Conditions of Approval File No.: PMTT22-005

Request Form/Architect Certificate of Compliance shall be provided prior to final occupancy. After the receipt of this Certification, the Planning Department will conduct a final site and exterior elevations inspection. The Owner's Representative and Contractor shall be present.

CITY OF ONTARIO LANDSCAPE PLANNING DIVISION

303 East "B" Street, Ontario, CA 91764

CONDITIONS OF APPROVAL				
Sign Off				
9.7	4/14/2023			
Jamie Richardson, Sr. Landscape Planner	Date			

		Jamie Richardson, Sr. Landscape F	ranner	Date
	wer's Name: ie Richardson, Sr. Landscape Planno	er	Phone: (909) 395	-2615
	•			
	. File No.:		Case Planner	
	V22-008 (PMTT22-005)		Alexis Vau	ghn
	et Name and Location:			
6 Inc	lustrial Building			
SW (Corner of Merrill Ave and Campus Ave			
Applic	ant/Representative:			
Eucli	d Land Ventures LLC. (949) 945-6809 jjoh	nston@redallc.com		
2355	Main Street Suite 100			
Irvine	e, CA 92614			
\boxtimes	Preliminary Plans (dated 3/31/2023) me Development and have been approved below be met upon submittal of the lan	considering that the follow	ving condi	tions
	Preliminary Plans (dated) have not bee required before Preliminary Landscape	• •	oted below	v are
A RE	SPONSE SHEET IS REQUIRED WITH RESUBN	NITTAL OR PLANS WILL BE RE	TURNED AS	3
	MPLETE.			
	scape construction plans with plan check number	er may be emailed to:		
iands	capeplancheck@ontarioca.gov			

Civil/Site Plans

- 1. Provide an arborist report and tree inventory for existing trees, include genus, species, trunk diameter, canopy width, and condition. Show and note existing trees in good condition to remain and note trees proposed to be removed. Include existing trees within 15' of adjacent property that would be affected by new walls, footings, or onsite tree planting. Add tree protection notes on construction and demo plans to protect trees to remain. Replacement and mitigation for removed trees shall equal the trunk diameter of heritage trees removed per the Development Code Tree Preservation Policy and Protection Measures, section 6.05.020.
- 2. Show on demo plans and landscape construction plans trees to be preserved, removed or mitigation measures for trees removed, such as:
 - a. New 15-gallon trees min 1" diameter trunk, in addition to trees required.
 - b. New 24" box trees min 1.5" diameter trunk, in addition to trees required.
 - c. Upsizing trees on the plan one size larger such as 15 gallon to 24" box, or 24" to 36" box size.
 - d. Monetary value of the trees removed as identified in the "Guide for Plant Appraisal," approved certified arborist plant appraiser, or may be equal to the value of the installation cost of planting, fertilizing, staking, and irrigating 15-gallon trees (100\$ each) to the City of Ontario Historic Preservation Fund for city tree planting or city approved combination of the above items.
- 3. Locate any underground stormwater chamber systems away from landscape and island planters; show under paving and reconfigure around islands. Locate behind screen walls and enclosures; provide details for any fencing, walls, and doors associated with the enclosure areas.
- 4. Before permit issuance, stormwater infiltration devices located in landscape areas shall be reviewed and plans approved by the Landscape Planning Division. Any stormwater devices in parkway areas shall not displace street trees.
- 5. Show transformers set back 5' from paving all sides. Coordinate with landscape plans.

- 6. Show backflow devices set back 4' from paving all sides. Locate on level grade.
- 7. Show street sections, including the parkways, sidewalks, multipurpose trails, and neighborhood edges.
 - The east side of Grove includes a 20' ROW a 7' parkway, 5' sidewalk, 5' landscape buffer, and an 8' multipurpose trail within the 40' neighborhood edge.
 - The east side of Walker includes a 12' ROW a 7' parkway, 5' sidewalk, an 8' multipurpose trail within a 30' neighborhood edge.
 - The east side of Euclid Ave shall dimension a 35' landscape buffer...
- 8. Dimension all planters to have a minimum 5' wide inside dimension.

COMMENTS dated 2/21/2023

 Show the correct dimensions of street sections and landscape areas. See all "greenline" clouds. See all "green lines," conceptual grading/street improvement, and utility plans. See comment above.

Landscape Plans

- 10. Provide an arborist report and tree inventory, as noted in #1.
- 11. During plan check, coordinate with Ontario Municipal Utilities Company (OMUC) to submit irrigation plans for recycled water systems to omucwaterquality@ontarioca.gov. OMUC shall review and approve irrigation systems utilizing recycled water prior to final landscape approval. Submit an electronic approval letter or memo from OMUC with resubmittal of the landscape package.
- 12. Locate light standards, fire hydrants, water, and sewer lines to not conflict with required tree locations. Coordinate civil plans with landscape plans.
- 13. Show all utilities on the landscape plans. Coordinate so utilities are clear of tree locations.
- 14. Show corner ramp and sidewalk per city standard drawing 1213.
- 15. Show a row of trees within the neighborhood edge along Sultana Avenue; consider something small like Cercis, Lagertroemia, Pineapple Guava.
- 16. Landscape construction plans shall meet the requirements of the Landscape Development Guidelines. See http://www.ontarioca.gov/landscape-planning/standards
- 17. After a project's entitlement approval, the applicant shall pay all applicable fees for landscape plan check and inspections at a rate established by resolution of the City Council. Landscape construction plans with building permit number for plan check may be emailed to: landscapeplancheck@ontarioca.gov

AIRPORT LAND USE COMPATIBILITY PLANNING CONSISTENCY DETERMINATION REPORT



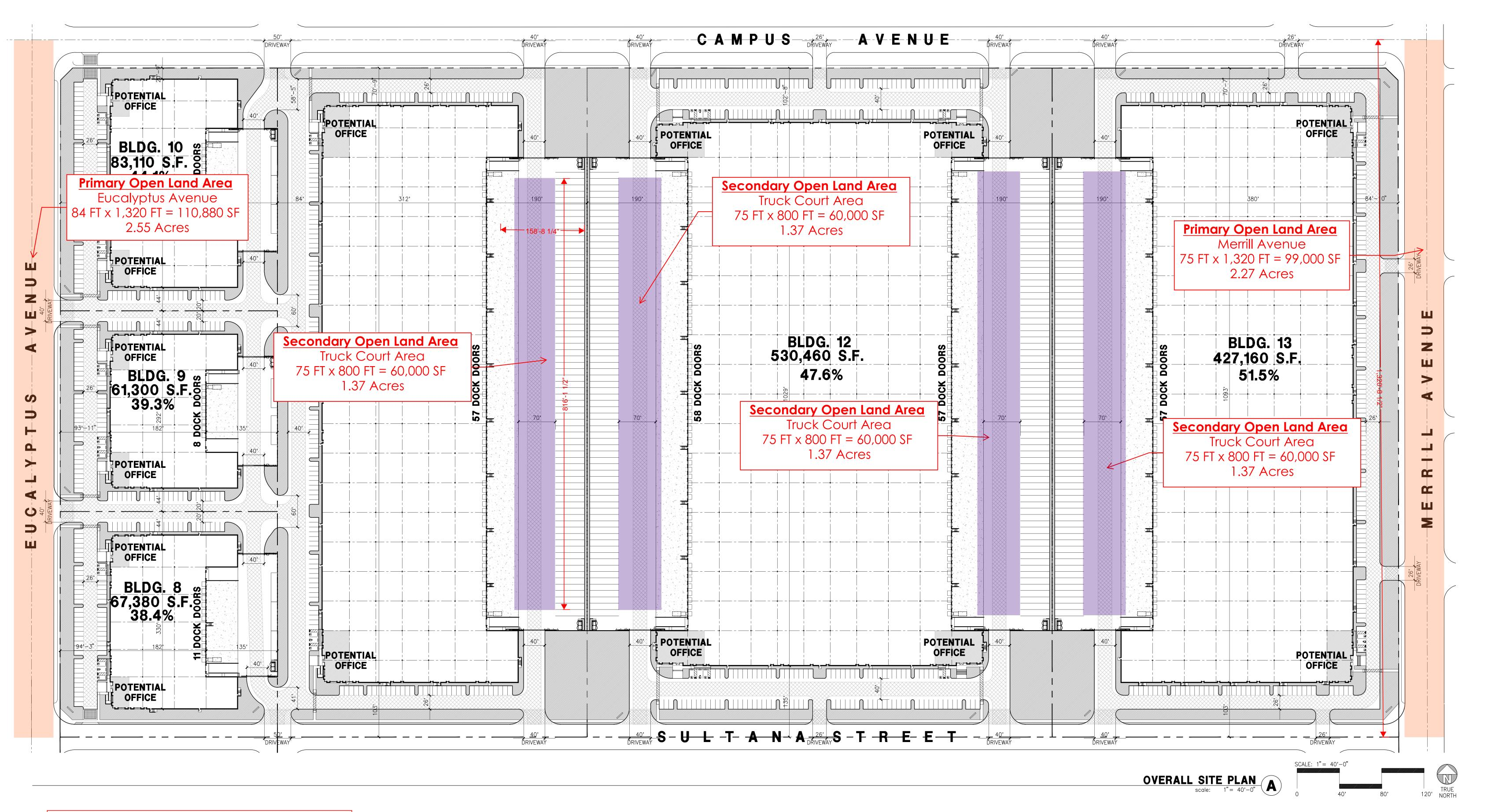
Project File No.:	PDEV22-008 &	PMTT22-005		Reviewed By:
Address:	SWC of Merrill	Ave and Campus Ave		Lorena Mejia
APN:	1054-041-01, 02	2, 1054-031-01, 02, 1054-261-01, 02,	1054-291-01 & 02	Contact Info:
Existing Land Use:	Vacant		909-395-2276	
	Project Planner:			
Proposed Land Use:	Development Pl	lan to construct 6 industrial buildings t	otaling 1,522,240 SF	Alexis Vaughn
Site Acreage:	73.6	Proposed Structure Hei	ght: 43 FT	Date: 6/8/2022
ONT-IAC Projec	t Review: r	<u></u> n/a		CD No.: 2022-012
Airport Influence	Area:	ONT and Chino		PALU No.: n/a
Ti	ne project i	s impacted by the follow	ving ONT ALUCP Compa	tibility Zones:
Safe	ty	Noise Impact	Airspace Protection	Overflight Notification
Zone 1		75+ dB CNEL	High Terrain Zone	Avigation Easement Dedication
Zone 1A		70 - 75 dB CNEL	FAA Notification Surfaces	Recorded Overflight
Zone 2		65 - 70 dB CNEL	Airspace Obstruction	Notification
Zone 3		60 - 65 dB CNEL	L Surfaces	Real Estate Transaction Disclosure
Zone 4		00 00 dB 014EE	Airspace Avigation Easement Area	
Zone 5			Allowable Height:	
	The proje	ect is impacted by the fol		fety Zones:
Zone 1	Z	one 2 Zone 3	Zone 4 Zone	e 5 Zone 6
Allowable Heig	ght: 130 - 155 F	T		
		CONSISTENCY	DETERMINATION	
This proposed Pro	oject is: OEx	empt from the ALUCP Ocor	nsistent	nditions
evaluated and for ONT. The project is left forth within	found to be co located within the 2011 Cal	ted within the Airport Influence insistent with the policies and critical Chino Airport Influence Area a ifornia Airport Land Use Planni Aeronautics. See attached Condi	nd Safety Zone 6, and is consisting Handbook published by the	Compatibility Plan (ALUCP) tent with policies and criteria
Airport Planner S	Signature:	Lanen	Majre	

AIRPORT LAND USE COMPATIBILITY PLANNING CONSISTENCY DETERMINATION REPORT

CD No.:	2022-012
PALU No.:	

PROJECT CONDITIONS

- 1. The project will need to provide a minimum of 7.36 acres of open land and 10.3 acres of open land has been provided.
- 2. The attached open land exhibit identifies the interior truck yard as an acceptable location for meeting the open land requirements. The area within the truck yard designated for open land shall be remain free of permanent structures and other major obstacles such as walls, large trees or poles (greater than 4 inches in diameter, measured 4 feet above the ground), and overhead wires.
- 3. Project is located within Safety Zone 6 and above ground storage of hazardous materials greater than 6,000 gallons is not allowed.
- 4. The project site is located within an area where 130-155 foot building heights are allowed. Allowable building heights gradually increase from the northeast to the southwest corner of the project site. Given its close proximity to Chino Airport the applicant will be required to file for an FAA Obstruction Evaluation/Airport Airspace Analysis (FAA Form 7460-1) for any temporary construction equipment such as cranes and receive a Determination of No Hazard for any temporary structures/objects that are over 100 feet in height.
- 5. The planting palette will need to include tree species that will not grow to a mature height that would create future hazards to aircraft in flight and shall have a mature height of no more than 100 feet in height.
- 6. Attached is the land use intensity calculation for the proposed building. Future land uses that deviate from what is currently being approved must meet the policies and criteria of the 2011 California Airport Land Use Planning Handbook published by the California Department of Transportation, Division of Aeronautics and receive Planning Department approval prior to issuance of any business license.



Safety Zone Open Land Calculations

Project Site within Safety Zone 6 = 73.6 acres 10% Open Land required = 7.36 acres

Total Open Land Provided = 10.3 acres

1054-041-01 1054-041-02 1054-031-02 1054-261-01 1054-261-02 1054-291-01 1054-291-02

ZONING

IP- INDUSTRIAL PARK

LEGAL DESCRIPTION

THE LAND REFERRED TO HEREIN BELOW IS SITUATED IN THE CITY OF ONTARIO. IN THE COUNTY OF SAN BERNARDINO, STATE OF CALIFORNIA, AND IS DESCRIBED AS FOLLOWS: LOTS 7, 8, 9, 10, 23, 24, 25 AND 26, SECTION 20, TOWNSHIP 2 SOUTH, RANGE 7 WEST, SAN BERNARDINO BASE AND MERIDIAN, ACCORDING TO THE MAP OF SUBDIVISION OF RANCHO SANTA ANA DEL CHINO, AS PER PLAT RECORDED IN BOOK 6 OF MAPS, PAGE 15, RECORDS OF SAID COUNTY.

APPLICANT'S REPRESENTATIVE

EPD SOLUTIONS, INC. 2 PARK PLAZA SUITE 1120 IRVINE, CA 92614 CONTACT: 949-226-1854 EMAIL: NORAH@EPDSOLUTIONS.COM

SITE PLAN GENERAL NOTES

- 1. ALL LIGHTING SHALL CONFORM WITH MUNICIPAL STANDARDS.
- 2. SEE CIVIL AND STRUCTURAL FOR SITE CONCRETE. 3. ALL DIMENSIONS ARE TO THE FACE OF CONCRETE WALL, FACE OF
- 4. REFER TO CIVIL PLANS FOR ALL CONCRETE CURBS, GUTTERS AND SWALES. DETAILS ON SHEET AD.1 ARE MINIMUM STANDARDS.
- 5. THE ENTIRE PROJECT SHALL BE PERMANENTLY MAINTAINED WITH AN AUTOMATIC IRRIGATION SYSTEM.
- 6. REFER TO CIVIL DWGS FOR POINT OF CONNECTIONS TO OFF-SITE UTILITIES.
- CONTRACTOR SHALL VERIFY ACTUAL UTILITY LOCATIONS. 7. PROVIDE POSITIVE DRAINAGE AWAY FROM BLDG. REFER TO CIVIL DRAWINGS.
- 8. CONTRACTOR TO REFER TO CIVIL DRAWINGS FOR ALL HORIZONTAL CONTROL DIMENSIONS. SITE PLANS ARE FOR GUIDANCE AND STARTING LAYOUT POINTS.
- 9. REFER TO CIVIL DRAWINGS FOR FINISH GRADE ELEVATIONS. CONCRETE SIDEWALKS TO BE A MINIMUM OF 4" THICK W/ TOOLED JOINTS AT 'O.C. EXPANSION/CONSTRUCTION JOINTS SHALL BE A MAXIMUM 12'
- 11. ALL SIGNAGE SHALL CONFORM WITH THE MUNICIPAL STANDARD.

EA. WAY. EXPANSION JOINTS TO HAVE COMPRESSIVE EXPANSION FILLER MATERIAL OF 1/4". FINISH TO BE A MEDIUM BROOM

- 12. PAINT CURBS AND PROVIDE SIGNS TO INFORM OF FIRE LANES AS REQUIRED BY FIRE DEPARTMENT.
- 13. CONSTRUCTION DOCUMENTS PERTAINING TO THE LANDSCAPE AND IRRIGATION OF THE ENTIRE PROJECT SITE SHALL BE SUBMITTED TO THE BUILDING DEPARTMENT AND APPROVED BY PUBLIC FACILITIES DEVELOPMENT PRIOR TO ISSUANCE OF BUILDING PERMITS.
- 14. PRIOR TO FINAL CITY INSPECTION, THE LANDSCAPE ARCHITECT SHALL SUBMIT A CERTIFICATE OF COMPLETION TO PUBLIC FACILITIES
- 15. SITE PLAN SHALL MEET ALL ENGINEERING AND NPDES REQUIREMENT.
- 16. ALL LANDSCAPE AND IRRIGATION DESIGNS SHALL MEET CURRENT CITY STANDARDS AS LISTED IN GUIDELINES OR AS OBTAINED FROM PUBLIC FACILITIES DEVELOPMENT.
- 17. NOT USED.

DEVELOPMENT.

- 18. ALL VERTICAL MOUNTING POLES OF CHAIN LINK FENCING SHALL BE CAPPED.
- 19. LANDSCAPED AREAS SHALL BE DELINEATED WITH A MINIMUM SIX INCHES (6") HIGH CURB

SITE PLAN GENERAL NOTES

CONCRETE PAVING - RE: CIVIL DRAWINGS THICKNESS STANDARD PARKING STALL

ACCESSIBLE PARKING STALL, 9' X 18 + 5' W ACCESSIBLE AISLE

VAN ACCESSIBLE 12' X 18' + 5' W ACCESSIBLE AISLE

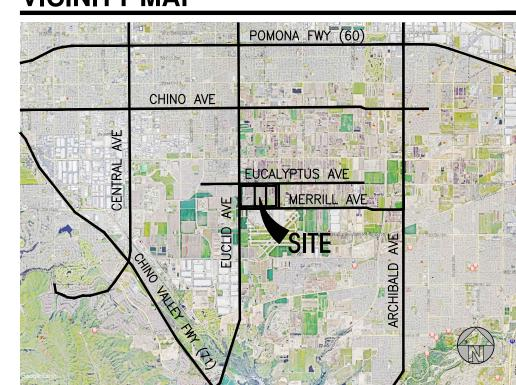
10% OF PARKING PROVIDED O- LIGHT STANDARD

CLEAN AIR

VANPOOL/EV

30' WIDE FIRE LANE. PROVIDE RED CURBS AND SIGNAGE PER FIRE DEPT REQUIREMENT

VICINITY MAP



PROJECT DATA

	BLDG. 8	BLDG. 9	BLDG. 10	BLDG. 11	BLDG. 12	BLDG. 13	TOTAL	
SITE AREA							BLDG. 1-8	
in s.f.	175,580	156,115	188,443	742,292	1,114,639	829,590	3,206,659	s.f.
in acres	4.0	3.6	4.3	17.0	25.6	19.0	73.6	ac
BUILDING AREA								
Building Footprint	67,380	61,300	83,110	352,830	530,460	427,160	1,522,240	s.f.
Ground Flr Office	10,000	10,000	10,000	10,000	10,000	10,000	60,000	
Second Flr Office	0	0	0	0	0	0	0	
Warehouse	57,380	51,300	73,110	342,830	520,460	417,160	1,462,240	
TOTAL	67,380	61,300	83,110	352,830	530,460	427,160	1,522,240	s.f.
COVERAGE	38.4%	39.3%	44.1%	47.5%	47.6%	51.5%	47.5%	
BUILDING INT. CLEAR HEIGHT	32'-0"	32'-0"	32'-0"	36'-0"	40'-0"	36'-0"		
ZONING	BP	BP	BP	IG	IG	IG		
AUTO PARKING REQUIRED								
Office <10% GFA - Not required	N/A	N/A	N/A	N/A	N/A	N/A	N/A	
(IG) Office @ Over 10% GFA: 4/1000 s.f.	N/A	N/A	N/A	N/A	N/A	N/A	N/A	
(BP) Office @ Over 10% GFA: 3/1000 s.f.	10	12	5	N/A	N/A	N/A	17	
WH First 20K @ 1/1000	21	22	20	20	20	20	123	
WH Over 20K @ 1/2,000	24	21	31	179	277	220	751	
TOTAL	45	43	51	199	297	240	874	stalls
PARKING PROVIDED								
Standard (9 'x 18')	74	90	87	158	198	174	781	
Accessible Parking (9' x 18')	3	3	3	3	6	3	21	
Accessible Van Parking(12' x 18')	2	2	2	2	4	2	14	
EV Parking (9' x 18')	0	0	0	0	0	0	0	
EV Standard Accessible (9' x 18')	0	0	0	0	0	0	0	
EV Van Accessible (12' x 18')	0	0	0	0	0	0	0	
Clean Air/Van pool (9' x 18')	0	0	0	0	0	0	0	
Total Auto Parking	79	95	92	163	208	179	816	
Trailer (12 'x 55')	3	2	3	70	140	70	288	
Trailer (10 'x 45')	0	0	0	0	0	0	0	
TOTAL	82	97	95	233	348	258	1,113	stalls
Parking Total Difference	37	54	44	34	51	18	239	
LANDSCAPE PROVIDED								
Landscape Area (s.f.)	29,429	20,652	29,868	91,575	112,922	117,480	401,926	
Landscape Percentage	16.8%	13.2%	15.8%	12.3%	10.1%	14.2%	12.5%	
MAXIMUM FLOOR AREA RATIO			·					
FAR55								
SETBACKS								
Building	Landscape							
Euclid - 35'	Eucalyptu	ıs Ave - BP 23'		Eucalyp	tus Ave - BP 23'			
Eucalyptus Ave - 23'	Merril A ve - IG 23	3'						
Merril Ave - 23'	Sultana Ave - 10)'						
Sultana A ve - 10'	Euclid Ave - 35'							
ZONING ORDINANCE FOR CITY								
New specific plan to be determined								

architecture

18831 bardeen avenue, - ste. #100 tel: 949 •863 •1770 fax: 949 • 863 • 0851

email: hpa@hparchs.com



Owner:



Address:

Phone: -

Project:

ONTARIO RANCH **BUSINESS PARK** PHASE II BUILDING 8, 9, 10, 11, 12, & 13

CALIFORNIA, ONTARIO

Consultants:

Thienes Engineering STRUCTURAL MECHANICAL

PLUMBING ELECTRICAL LANDSCAPE **Hunter Landscape** FIRE PROTECTION

SOILS ENGINEER

MASTER SITE PLAN

17534 Project Number: Drawn by 7/01/21 Date: Revision:

Sheet:

OFFICIAL USE ONLY

Item B - 53 of 121

Intensity Calculations for PDEV22-008

CD No. 2022-012

				Load Factors	Sitewide Average Calculations (Zone 6 = 300 P/AC max)	Single Acre SF	Single Acre Intensity Calculations (Zone 6 = 1,200P/AC max)
Proposed Land Use	Land Use SF	Acreage	Safety Zone	ALUCP Load Factor	ALUCP Load Factor	Land Use SF	ALUCP Load Factor
Warehouse	1,462,240		6	1,000	1462	10,000	10
Office	60,000		6	215	279	33,560	156
Totals	1,522,240	73.6			24		160
	Sitewide Av	verage		Single Acre	Intensity		
	Calculat	ion		Calculation			
	24			160	6		
ite Wide Average Calcul vide average of 24 people				llows a maximum of	300 people. The	proposed projec	ct would generate a site
ingle Acre Intensity Calc enerate a single acre into		_			maximum of 1,20	0 people. The p	roposed project would



ENGINEERING DEPARTMENT CONDITIONS OF APPROVAL

(Engineering Services Division [Land Development Section and Environmental Section], Traffic & Transportation Division, Ontario Municipal Utilities Company and Broadband Operations & Investment and Revenue Resources Department Conditions incorporated)

□ DEVELOPMENT PLAN □ OTHER	⊠ PARCE		☐ TRACT MAP					
PROJECT FILE NO. PM-20517								
RELATED F	ILE NO(S). PN	MTT22-005,	PDEV22-008					
⊠ OR	RIGINAL 🗌 I	REVISED: _	_//					
CITY PROJECT ENGINEER &	R PHONE NO:	Michael Bhat	anawin, P.E. (909) 395-2130					
CITY PROJECT PLANNER &	PHONE NO:	Alexis Vaughn (909) 395-2416						
DAB MEETING DATE:		May 1, 2023						
PROJECT NAME / DESCRIP	TION:	subdivide 73 parcels withi land use dist	Tentative Parcel Map to .6 acres of land into six (6) n the Industrial General rrict of the Ontario Ranch rk Specific Plan					
LOCATION:		Northwest corner of Merrill Avenue and Campus Avenue						
APPLICANT:		Real Estate Development Associates,						
REVIEWED BY:		Days.	hu 4/25/23	3				
APPROVED BY:		Raymond Le Assistant Cit Khoi Do, P.E City Enginee	ty Engineer 4-25-2 Date	23				

Last Revised: 4/25/2023

DAB Date: May 1, 2023



THIS PROJECT SHALL COMPLY WITH THE REQUIREMENTS SET FORTH IN THE GENERAL STANDARD CONDITIONS OF APPROVAL ADOPTED BY THE CITY COUNCIL (RESOLUTION NO. 2017-027) AND THE PROJECT SPECIFIC CONDITIONS OF APPROVAL SPECIFIED HEREIN. ONLY APPLICABLE CONDITIONS OF APPROVAL ARE CHECKED. THE APPLICANT SHALL BE RESPONSIBLE FOR THE COMPLETION OF ALL APPLICABLE CONDITIONS OF APPROVAL PRIOR TO PARCEL MAP APPROVAL, ISSUANCE OF PERMITS AND/OR OCCUPANCY CLEARANCE, AS SPECIFIED IN THIS REPORT.

1	PRIC	R TO PARCEL MAP APPROVAL, APPLICANT SHALL: Check Who Complete	en
\boxtimes	1.01	Dedicate to the City of Ontario, the right-of-way, described below:	
		Merrill Ave to the ultimate north half street right-of-way width of 54 feet along the project frontage	
		B. Eucalyptus Ave to the ultimate south half street right-of-way width of 54 feet along the project frontage	
		C. Campus Ave to the ultimate west half street right-of-way width of 54 feet along the project frontage	
		Property line corner 'cut-back' required at the intersection of:	
		 A. Sultana Ave & Merrill Ave B. Sultana Ave & Eucalyptus Ave C. Campus Ave & Merrill Ave D. Campus Ave & Eucalyptus Ave 	
\boxtimes	1.02	Dedicate to the City of Ontario, the following easement(s):	
		 A. 10 feet wide easement for landscape buffer purposes on the east side of Sultana Ave from the ultimate right-of-way along the project frontage B. 23 feet wide easement for neighborhood edge and trail purposes on the north side of Merrill Ave from the ultimate right-of-way along the project frontage for a 35 feet neighborhood edge C. 23 feet wide easement for neighborhood edge and trail purposes on the south side of Eucalyptus Ave along the project frontage for a 35 feet neighborhood edge D. 23 feet wide easement for neighborhood edge and trail purposes on the west side of Campus Ave along the project frontage for a 35 feet neighborhood edge 	
	1.03	Restrict vehicular access to the site as follows:	
\boxtimes	1.04	Vacate the following street(s) and/or easement(s):	
		A. All interfering on-site easements shall be quitclaimed, vacated, and/or submit non-interference letter from affected owner/utility company.	
	1.05	Submit a copy of a recorded private reciprocal use agreement or easement. The agreement or easement shall ensure, at a minimum, common ingress and egress and joint maintenance of all common access areas and drive aisles.	
	1.06	Provide (original document) Covenants, Conditions and Restrictions (CC&Rs) as applicable to the project and as approved by the City Attorney and the Engineering and Planning Departments, ready for recordation with the County of San Bernardino. The CC&Rs shall provide for, but not be limited to, common ingress and egress, joint maintenance responsibility for all common access improvements, common facilities, parking areas, utilities, median and landscaping improvements and drive approaches, in addition to maintenance requirements established in the Water Quality Management Plan (WQMP), as applicable to the project. The CC&Rs shall also address the maintenance and repair responsibility for public improvements/utilities (sewer, water, storm drain, recycled water, etc.) located within open space/easements. In the event of any maintenance or repair of these facilities, the City shall only restore disturbed areas to current City Standards.	



	1.07	For all development occurring south of the Pomona Freeway (60-Freeway) and within the specified boundary limits (per Boundary Map found at http://tceplumecleanup.com/), the property developer/owner is made aware of the South Archibald Trichloroethylene (TCE) Plume "Disclosure Letter". Property owner may wish to provide this Letter as part of the Real Estate Transfer Disclosure requirements under California Civil Code Section 1102 et seq. This may include notifications in the Covenants, Conditions and Restrictions (CC&Rs) or other documents related to property transfer and disclosures. Additional information on the plume is available from the Santa Ana Regional Water Quality Control Board at http://geotracker.waterboards.ca.gov/profile_report?global_id=T10000004658 .	
	1.08	File an application for Reapportionment of Assessment, together with payment of a reapportionment processing fee, for each existing assessment district listed below. Contact the Financial Services Department at (909) 395-2124 regarding this requirement.	
		(1)	
		(2)	
\boxtimes	1.09	Prepare a fully executed Subdivision Agreement (on City approved format and forms) with accompanying security as required, or complete all public improvements.	
\boxtimes	1.10	Provide a monument bond (i.e. cash deposit) in an amount calculated by the City's approved cost estimate spreadsheet (available for download on the City's website: www.ontarioca.gov) or as specified in writing by the applicant's Registered Engineer or Licensed Land Surveyor of Record and approved by the City Engineer, whichever is greater.	
\boxtimes	1.11	Provide a preliminary title report current to within 30 days.	
	1.12	File an application, together with an initial deposit (if required), to establish a Community Facilities District (CFD) pursuant to the Mello-Roos Community Facilities District Act of 1982. The application and fee shall be submitted a minimum of four (4) months prior to final subdivision map approval, and the CFD shall be established prior to final subdivision map approval or issuance of building permits, whichever occurs first. The CFD shall be established upon the subject property to provide funding for various City services. An annual special tax shall be levied upon each parcel or lot in an amount to be determined. The special tax will be collected along with annual property taxes. The City shall be the sole lead agency in the formation of any CFD. Contact Investment and Revenue Resources at (909) 395-2341 to initiate the CFD application process.	
	1.13	Ontario Ranch Developments:	
		☐ 1) Provide evidence of final cancellation of Williamson Act contracts associated with this tract, prior to approval of any final subdivision map. Cancellation of contracts shall have been approved by the City Council.	
		 2) Provide evidence of sufficient storm water capacity availability equivalents (Certificate of Storm Water Treatment Equivalents). 	
		3) Provide evidence of sufficient water availability equivalents (Certificate of Net MDD Availability).	
\boxtimes	1.14	Other conditions:	
		 A. Provide private easements for utilities, cross lot drainage, blanket emergency access and reciprocal access across all parcels in favor of all parcels (as needed). B. The Parcel Map shall comply with the approved Ontario Ranch Business Park Specific Plan, the Development Agreement and the Conditions of Approval for this Tentative Parcel Map. C. Applicant/developer shall obtain all off-site right-of-way/easements necessary to construct the required public improvements identified within Section 2 of these Conditions of Approval 	



2.	PRIO	R TO ISSUANCE OF ANY PERMITS, APPLICANT SHALL:	
		NERAL its includes Grading, Building, Demolition and Encroachment)	
\boxtimes	2.01	Record Parcel Map No. 20517 pursuant to the Subdivision Map Act and in accordance with the City of Ontario Municipal Code.	
\boxtimes	2.02	Submit a PDF of the recorded map to the City Engineer's office.	
	2.03	Note that the subject parcel is a recognized parcel in the City of Ontario per	
	2.04	Note that the subject parcel is an 'unrecognized' parcel in the City of Ontario and shall require a Certificate of Compliance to be processed unless a deed is provided confirming the existence of the parcel prior to the date of March 4, 1972.	
	2.05	Apply for a:	
		☐ Certificate of Compliance with a Record of Survey;	
		Lot Line Adjustment (Record a Conforming Deed with the County of San Bernardino within six months of the recordation of the Lot Line Adjustment to conform the new LLA legal description. Submit a copy of the recorded Conforming Deed to the Engineering Department.);	
		☐ Make a Dedication of Easement.	
	2.06	Provide (original document) Covenants, Conditions and Restrictions (CC&R's), as applicable to the project, and as approved by the City Attorney and the Engineering and Planning Departments, ready for recordation with the County of San Bernardino. The CC&R's shall provide for, but not be limited to, common ingress and egress, joint maintenance of all common access improvements, common facilities, parking areas, utilities and drive approaches in addition to maintenance requirements established in the Water Quality Management Plan (WQMP), as applicable to the project.	
	2.07	For all development occurring south of the Pomona Freeway (60-Freeway) and within the specified boundary limits (per Boundary Map found at http://tceplumecleanup.com/), the property developer/owner is made aware of the South Archibald Trichloroethylene (TCE) Plume "Disclosure Letter". Property owner may wish to provide this Letter as part of the Real Estate Transfer Disclosure requirements under California Civil Code Section 1102 et seq. This may include notifications in the Covenants, Conditions and Restrictions (CC&Rs) or other documents related to property transfer and disclosures. Additional information on the plume is available from the Santa Ana Regional Water Quality Control Board at http://geotracker.waterboards.ca.gov/profile_report?global_id=T10000004658 .	
\boxtimes	2.08	Submit a soils/geology report.	

Page 4 of 18 Last Revised 4/25/2023



M	2.09	approval of the project from the following agency or agencies:	Ш
		State of California Department of Transportation (Caltrans) – for any improvements encroaching into their right-of-way on Euclid Ave (State Route 83) San Bernardino County Road Department (SBCRD) San Bernardino County Flood Control District (SBCFCD) Federal Emergency Management Agency (FEMA) Cucamonga Valley Water District (CVWD) for sewer/water service United States Army Corps of Engineers (USACE) California Department of Fish & Game Inland Empire Utilities Agency (IEUA) – for recycled water connections at the intersections of Sultana Ave & Eucalyptus Ave and Campus Ave & Eucalyptus Ave Other: San Bernardino County Department of Airports – for any improvements encroaching into their property City of Chino – for any improvements encroaching into their right-of-way	
	2.10	Dedicate to the City of Ontario the right-of-way described below:	
		feet on	
		Property line corner 'cut-back' required at the intersection of	
	2.11	Dedicate to the City of Ontario the following easement(s):	
	2.12	Vacate the following street(s) and/or easement(s):	
		 All interfering on-site easements shall be quitclaimed, vacated, and/or submit non-interference letter from affected owner/utility company. 	
\boxtimes	2.13	Ontario Ranch Developments:	
		☐ 1) Submit a copy of the permit from the San Bernardino County Health Department to the Engineering Department and the Ontario Municipal Utilities Company (OMUC) for the destruction/abandonment of the on-site water well. The well shall be destroyed/abandoned in accordance with the San Bernardino County Health Department guidelines.	
		☐ 2) Make a formal request to the City of Ontario Engineering Department for the proposed temporary use of an existing agricultural water well for purposes other than agriculture, such as grading, dust control, etc. Upon approval, the Applicant shall enter into an agreement with the City of Ontario and pay any applicable fees as set forth by said agreement.	
		☑ 3) Design proposed retaining walls to retain up to a maximum of three (3) feet of earth. In no case shall a wall exceed an overall height of 14 feet.	
	2.14	Submit a security deposit to the Engineering Department to guarantee construction of the public improvements required herein valued at% of the approved construction cost estimate. Security deposit shall be in accordance with the City of Ontario Municipal Code. Security deposit will be eligible for release, in accordance with City procedure, upon completion and acceptance of said public improvements.	
\boxtimes	2.15	The applicant/developer shall submit all necessary survey documents prepared by a Licensed Surveyor registered in the State of California detailing all existing survey monuments in and around the project site. These documents are to be reviewed and approved by the City Survey Office.	



\boxtimes	2.16	Pay all Development Impact Fees (DIF) to the Building Department. Storm Drain Development Impact Fee, approximately \$3,016,482, shall be paid to the Building Department. Final fee shall be determined based on the approved site plan and the DIF rate at the time of payment.	
	2.17	Other conditions:	

Page 6 of 18 Last Revised 4/25/2023



B. PUBLIC IMPROVEMENTS	
(See attached Exhibit 'A' for plan check submittal requirements.)	

\boxtimes	2.18	Code, current City	standards and sp	provements in accordant ecifications, master pla ents shall include, but r	ans and the adopted	specific plan for the
		Improvement	Merrill Ave	Eucalyptus Ave	Sultana Ave	Campus Ave

Improvement	Merrill Ave	Eucalyptus Ave	Sultana Ave	Campus Ave
Curb and Gutter	New; 42 ft. from C/L (A) Replace damaged Remove and replace	New; 42 ft. from C/L (E) Replace damaged Remove and replace	New; 24 ft. from C/L (G) Replace damaged Remove and replace	New; 42 ft. from C/L (I) Replace damaged Remove and replace
AC Pavement	Replacement New; 40 ft. from C/L, including pavm't transitions (A, B)	Replacement New; 40 ft. from C/L along frontage, including pavm't transitions (E, F)	Replacement New; 22 ft. from C/L along frontage, including pavm't transitions (G, H)	Replacement New; 40 ft. from C/L along frontage, including pavm't transitions (I, J)
PCC Pavement (Truck Route Only) (see Sec. 2.F, 2.38F)	New (C) Modify existing	New Modify existing	New Modify existing	New Modify existing
Drive Approach	New Remove and replace	New Remove and replace	New Remove and replace	New Remove and replace
Sidewalk	New (A) Remove and replace	New (E) Remove and replace	New (G) Remove and replace	New (I) Remove and replace
ADA Access Ramp	New Remove and replace	New Remove and replace	New Remove and replace	New Remove and replace
Parkway	 ✓ Trees (A, D) ✓ Landscaping (w/irrigation) (A, D) ✓ Neighborhood edge (A, D) 	 ✓ Trees (E) ✓ Landscaping (w/irrigation) (E) ✓ Neighborhood edge (E) 	Trees (G) Landscaping (w/irrigation) (G)	 ✓ Trees (I) ✓ Landscaping (w/irrigation) (I) ✓ Neighborhood edge (I)
Raised Landscaped Median	New Remove and replace	New Remove and replace	New Remove and replace	New Remove and replace

Last Revised 4/25/2023 Page 7 of 18



Fire Hydrant	New (A) Relocation	New (E) Relocation	New (G) Relocation	New (I) Relocation
Sewer (see Sec. 2.C)	Main Lateral	Main Lateral	Main Lateral	Main Lateral
Water (see Sec. 2.D)	Main Service	Main Service	Main Service	Main Service
Recycled Water (see Sec. 2.E)	Main Service	Main Service	Main Service	Main Service
Traffic Signal System (see Sec. 2.F, 2.38D & E)	New Modify existing at Euclid Ave	New Modify existing at Euclid Ave	New Modify existing	New Modify existing
Traffic Signing and Striping (see Sec. 2.F)	New (A) Modify existing	New (E) Modify existing	New (G) Modify existing	New (I) Modify existing
Street Light (see Sec. 2.F)	New (A) Relocation	New (E) Relocation	New (G) Relocation	New (I) Relocation
Bus Stop Pad or Turn-out (see Sec. 2.F, 2.38H & I)	New Modify existing	New Modify existing	New Modify existing	New Modify existing
Storm Drain (see Sec. 2G)	Main Lateral	Main Lateral	Main Lateral	Main Lateral
Fiber Optics (see Sec. 2K)	Conduit / Appurtenances	Conduit / Appurtenances	Conduit / Appurtenances	Conduit / Appurtenances
Overhead Utilities	Underground Relocate	Underground Relocate	Underground Relocate	Underground Relocate
Removal of Improvements				
Other Improvements	2			

Last Revised 4/25/2023 Page 8 of 18



Improvement	Euclid Ave
Curb and Gutter	New; ft. from C/L Replace damaged Remove and replace
AC Pavement	Replacement Widen additional feet along frontage, including pavm't transitions
PCC Pavement (Truck Route Only) (see Sec. 2.F, 2.38F)	New Modify existing
Drive Approach	New Remove and replace
Sidewalk	New Remove and replace
ADA Access Ramp	New Remove and replace
Parkway	Trees Landscaping (w/irrigation)
Raised Landscaped Median	New Remove and replace
Fire Hydrant	New / Upgrade Relocation
Sewer (see Sec. 2.C)	Main Lateral
Water (see Sec. 2.D)	Main Service

Last Revised 4/25/2023 Page 9 of 18 Project File No. PM-20517 (PMTT22-005), PDEV22-008

Project Engineer: Michael Bhatanawin, P.E.

DAB Date: May 1, 2023



Recycled Water (see Sec. 2.E)	Main Service
Traffic Signal System (see Sec. 2.F, 2.38D & E)	New Modify existing at Merrill Ave and Eucalyptus Ave
Traffic Signing and Striping (see Sec. 2.F)	New Modify existing
Street Light (see Sec. 2.F)	New / Upgrade Relocation
Bus Stop Pad or Turn-out (see Sec. 2.F)	New Modify existing
Storm Drain (see Sec. 2G)	Main Lateral
Fiber Optics (see Sec. 2K)	Conduit / Appurtenances
Overhead Utilities	Underground Relocate
Removal of Improvements	
Other Improvements	

Specific notes for improvements listed in item no. 2.17, above:

- A. North side from Euclid Ave to Carpenter Ave. Improvements beyond the project frontage are limited to curb, gutter and pavement widening only.
- B. Pavement widening will be required on the south side within the City of Chino. Coordinate with the City on those requirements.
- C. For the following new signalized intersections:
 - i. Sultana Ave & Merrill Ave
 - ii. Campus Ave & Merrill Ave
- D. Parkway improvements will not be required along frontage of County owned parcels (APN: 1054-301-01 and 1054-301-02).
- E. South side from Sultana Ave to Campus Ave
- F. A 14' circulation lane and a 5' paved shoulder are required on the north side
- G. East side from Eucalyptus Ave to Merrill Ave
- H. A 14' circulation lane and a 5' paved shoulder are required on the west side
- I. West side from Eucalyptus Ave to Merrill Ave
- J. A 14' circulation lane and a 5' paved shoulder are required on the east side

Last Revised 4/25/2023 Page 10 of 18



	2.19	Construct a 2" asphalt concrete (AC) grind and overlay on the following street(s):			
	2.20	Reconstruction of the full pavement structural section, per City of Ontario Standard Drawing number 1011, may be required based on the existing pavement condition and final street design. Minimum limits of reconstruction shall be along property frontage, from street centerline to curb/gutter.			
	2.21	Make arrangements with the Cucamonga Valley Water District (CVWD) to provide \square water service \square sewer service to the site. This property is within the area served by the CVWD and Applicant shall provide documentation to the City verifying that all required CVWD fees have been paid.			
\boxtimes	2.22	Overhead utilities shall be under-grounded, in accordance with Title 7 of the City's Municipal Code (Ordinance No. 2804 and 2892).			
	2.23	Other conditions:			
	C. SE	WER			
\boxtimes	2.24	A 36 inch sewer main is available for connection by this project in Merrill Ave (Ref: Sewer Drawing Number: \$16634)			
	2.25	Design and construct a sewer main extension. A sewer main is not available for direct connection. The closest main is approximately feet away.			
	2.26	Submit documentation that shows expected peak loading values for modeling the impact of the subject project to the existing sewer system. The project site is within a deficient public sewer system area. Applicant shall be responsible for all costs associated with the preparation of the model. Based on the results of the analysis, Applicant may be required to mitigate the project impact to the deficient public sewer system, including, but not limited to, upgrading of existing sewer main(s), construction of new sewer main(s) or diversion of sewer discharge to another sewer.			
\boxtimes	2.27	Other conditions:			
		See OMUC Conditions of Approval attached.			
D. WATER					
	2.28	A 16 inch water main is available for connection by this project in Eucalyptus Ave (Ref: Water Drawing Number: W16783)			
	2.29	Design and construct a water main extension. A water main is not available for direct connection. The closest main is approximately feet away.			
\boxtimes	2.30	Other conditions:			
		See OMUC Conditions of Approval attached.			
	E. RE	CYCLED WATER			
\boxtimes	2.31	A 30 inch recycled water main is available for connection by this project at the intersections of Sultana Ave & Eucalyptus Ave and Campus Ave & Eucalyptus Ave. Please note that this main is owned and maintained by Inland Empire Utilities Agency (IEUA). See COA 2.09.			
\boxtimes	2.32	Design and construct an on-site recycled water system for this project. A recycled water main does exist in the vicinity of this project.			
	2.33	Design and construct an on-site recycled water ready system for this project. A recycled water main does not currently exist in the vicinity of this project, but is planned for the near future. If Applicant would like to			

Last Revised 4/25/2023 Page 11 of 18 Project Engineer: Michael Bhatanawin, P.E.

DAB Date: May 1, 2023



\boxtimes	2.34	Submit two (2) hard copies and one (1) electronic copy, in PDF format, of the Engineering Report (ER), for the use of recycled water, to the OMUC for review and subsequent submittal to the California Department of Public Health (CDPH) for final approval.	
		Note: The OMUC and the CDPH review and approval process will be approximately three (3) months. Contact the Ontario Municipal Utilities Company at (909) 395-2647 regarding this requirement.	
	2.35	Other conditions: See OMUC Conditions of Approval attached.	
	F TR	AFFIC / TRANSPORTATION	
	2.36	Submit a focused traffic impact study, prepared and signed by a Traffic/Civil Engineer registered in the State of California. The study shall address, but not be limited to, the following issues as required by the City Engineer: 1. On-site and off-site circulation 2. Traffic level of service (LOS) at 'build-out' and future years	
		3. Impact at specific intersections as selected by the City Engineer	
	2.37	New traffic signal installations shall be added to Southern California Edison (SCE) customer account number # 2-20-044-3877.	
\boxtimes	2.38	Other conditions:	
		 A. The Applicant/Developer shall be responsible to perform all mitigation measures and operational improvements in accordance with the Ontario Ranch Business Park Specific Plan Traffic Analysis by Urban Crossroads, and to the satisfaction of the City Engineer. B. The Applicant/Developer shall be responsible to design and construct the necessary pavement and striping transitions from existing roadway conditions to the widened roadway portions along all project frontages. Striping improvements shall include the removal existing interim signing and striping beyond the project frontage limits and the installation of ultimate signing and striping necessary to accommodate fully widened street improvements. Provide conceptual layouts with lane widths for the signalized intersections to determine lane alignment between widened and existing roadways. C. Additional R/W shall be provided to accommodate additional left turn and right turn lanes at intersections based on required queue lengths per the Ontario Ranch Business Park Specific Plan Traffic Analysis by Urban Crossroads. Improvements shall include, but not be limited to concrete curb and gutter, sidewalk, LED street lights, landscaped parkways, signing & striping, and necessary pavement transitions. 	

- D. The Applicant/Developer shall be responsible to design and construct modifications to the existing traffic signal on Euclid Avenue at Merrill Avenue and Eucalyptus Avenue per the mitigation measures and operational improvements listed in the Ontario Ranch Business Park Traffic Analysis by Urban Crossroads. The traffic signal modification shall address relocation of any equipment including video detection, CCTV, interconnect cable and conduit, emergency vehicle preemption systems, and bicycle detection to the satisfaction of the City Engineer. All new signal equipment shall be installed at its ultimate location, unless precluded by right-of-way limitations.
- E. The Applicant/Developer shall be responsible to design and construct traffic signals at the following intersections:
 - i. Merrill Avenue at Campus Avenue
 - ii. Merrill Avenue at Sultana Avenue
 - iii. Eucalyptus Avenue at Campus Avenue
 - iv. Eucalyptus Avenue at Sultana Avenue

The new traffic signal shall include video detection, CCTV, interconnect cable and conduit, emergency vehicle preemption systems and bicycle detection to the satisfaction of the City Engineer. All new signal equipment shall be installed at its ultimate location, unless precluded by right-of-way limitations.

F. Merrill Avenue is designated truck route in the City of Ontario. The Applicant/Developer shall be responsible to design and construct concrete pavement at the following intersections in accordance with City of Ontario Standard Drawing No. 1207:

Last Revised 4/25/2023 Page 12 of 18

Project File No. PM-20517 (PMTT22-005), PDEV22-008

Project Engineer: Michael Bhatanawin, P.E.

DAB Date: May 1, 2023



- i. Merrill Avenue at Campus Avenue
- ii. Merrill Avenue at Sultana Avenue
- G. The Applicant/Developer shall be responsible to design and construct in-fill public street lights and potential new service pedestals along its project frontage on Merrill Avenue, Eucalyptus Avenue, Campus Avenue and Sultana Avenue. Street lighting shall be LED-type and in accordance with City's Approved Material List LED Luminaires. The Applicant/Developer shall also install smart nodes on all new street light fixtures.
- H. The Applicant/Developer shall be responsible to design and construct a bus pad to serve future bus stop on the south side of Eucalyptus Avenue, east of Sultana Avenue. The bus pad shall be designed in accordance with Omnitrans requirements and to the satisfaction of the City Engineer.
- I. The Applicant Developer shall be responsible to design and construct a bus pad to serve future bus stop on the north side of Merrill Avenue, west of Campus Avenue. The bus pad shall be designed in accordance with Omnitrans requirements and to the satisfaction of the City Engineer.
- J. All property frontage streets shall be signed as either "No Parking Any Time" or "No Stopping Any Time".
- K. All landscaping, block walls, and other obstructions shall be compatible with the stopping sight distance requirements per City of Ontario Standard Drawing No. 1309.
- L. The Applicant/Developer's engineer-of-record shall meet with City Engineering staff prior to start of signing and striping, traffic signal, and street lighting design, and develop an interim striping plan that includes any necessary pavement transitions in preparation for the plan check stage.

G. DR	AINAGE / HYDROLOGY	
2.39	Ainch storm drain main is available to accept flows from this project in (Ref: Storm Drain Drawing Number:)	
2.40	Submit a hydrology study and drainage analysis, prepared and signed by a Civil Engineer registered in the State of California. The study shall be prepared in accordance with the San Bernardino County Hydrology Manual and City of Ontario standards and guidelines. Additional drainage facilities, including, but not limited to, improvements beyond the project frontage, may be required to be designed and constructed, by Applicant, as a result of the findings of this study.	
2.41	An adequate drainage facility to accept additional runoff from the site does not currently exist downstream of the project. Design and construct a storm water detention facility on the project site. 100-year post-development peak flow shall be attenuated such that it does not exceed 80% of pre-development peak flows, in accordance with the approved hydrology study and improvement plans.	
2.42	Submit a copy of a recorded private drainage easement or drainage acceptance agreement to the Engineering Department for the acceptance of any increase to volume and/or concentration of historical drainage flows onto adjacent property, prior to approval of the grading plan for the project.	
2.43	Comply with the City of Ontario Flood Damage Prevention Ordinance (Ordinance No. 2409). The project site or a portion of the project site is within the Special Flood Hazard Area (SFHA) as indicated on the Flood Insurance Rate Map (FIRM) and is subject to flooding during a 100-year frequency storm. The site plan shall be subject to the provisions of the National Flood Insurance Program.	



\boxtimes	2.44	Other conditions:	Ш
		Design and construct storm drain improvements along the following segments per the Master Plan of Drainage. Pipe sizes shall be based on the final City approved technical studies.	
		 A. 54" RCP on Campus Ave from Eucalyptus Ave to Merrill Ave B. 30" RCP on Sultana Ave from Eucalyptus Ave to Merrill Ave C. 9.5' x 9.5' RCB on Merrill Ave from Euclid Ave to Campus Ave D. Pay an in-lieu fee of \$2,880,450 for the construction of the ultimate storm drain improvements on Euclid Ave south of Merrill Ave E. Design and construct storm drain bleeder line or alternative interim connection at the discretion of the City on Euclid Ave south of Merrill Ave. This shall connect to the storm drain lines on Merrill Ave e/o Euclid Ave and Euclid Ave n/o Merrill Ave. 	
	H. ST	ORM WATER QUALITY / NATIONAL POLLUTANT DISCHARGE AND ELIMINATION SYSTEM (NPDES)	
	2.45	401 Water Quality Certification/404 Permit — Submit a copy of any applicable 401 Certification or 404 Permit for the subject project to the City project engineer. Development that will affect any body of surface water (i.e. lake, creek, open drainage channel, etc.) may require a 401 Water Quality Certification from the California Regional Water Quality Control Board, Santa Ana Region (RWQCB) and a 404 Permit from the United States Army Corps of Engineers (USACE). The groups of water bodies classified in these requirements are perennial (flow year round) and ephemeral (flow during rain conditions, only) and include, but are not limited to, direct connections into San Bernardino County Flood Control District (SBCFCD) channels.	
		If a 401 Certification and/or a 404 Permit are not required, a letter confirming this from Applicant's engineer shall be submitted.	
		Contact information: USACE (Los Angeles District) (213) 452-3414; RWQCB (951) 782-4130.	
	2.46	Submit a Water Quality Management Plan (WQMP). This plan shall be approved by the Engineering Department prior to approval of any grading plan. The WQMP shall be submitted, utilizing the current San Bernardino County Stormwater Program template, available at: http://www.sbcounty.gov/dpw/land/npdes.asp .	
	2.47	Design and construct a Connector Pipe Trash Screen or equivalent Trash Treatment Control Device, per catch basin located within or accepting flows tributary of a Priority Land Use (PLU) area that meets the Full Capture System definition and specifications, and is on the Certified List of the State Water Resources Control Board. The device shall be adequately sized per catch basin and include a deflector screen with vector control access for abatement application, vertical support bars, and removable component to facilitate maintenance and cleaning.	
\boxtimes	2.48	Other conditions:	
		A. Design and a debris separation baffle box or equivalent alternative approved device to satisfy the statewide trash mandate at the intersection of Euclid Ave and Merrill Ave.	
	J. SPI	ECIAL DISTRICTS	
	2.49	File an application, together with an initial deposit (if required), to establish a Community Facilities District (CFD) pursuant to the Mello-Roos Community Facilities District Act of 1982. The application and fee shall be submitted a minimum of four (4) months prior to final subdivision map approval, and the CFD shall be established prior to final subdivision map approval or issuance of building permits, whichever occurs first. The CFD shall be established upon the subject property to provide funding for various City services. An annual special tax shall be levied upon each parcel or lot in an amount to be determined. The special tax will be collected along with annual property taxes. The City shall be the sole lead agency in the formation of any CFD. Contact Investment and Revenue Resources at (909) 395-2341 to initiate the CFD application process.	
	2.50	Other conditions:	
	K. FIE	SER OPTIC	
	2.51	A fiber optic line is available for connection by this project in (Ref: Fiber Optic Drawing Number:)	

Last Revised 4/25/2023 Page 14 of 18



	2.52	Design and construct fiber optic system to provide access to the City's conduit and fiber opt system per the City's Fiber Optic Master Plan. Building entrance conduits shall start from the closest OntarioNet hand hole constructed along the project frontage in the ROW and shatterminate in the main telecommunications room for each building. Conduit infrastructure shatinterconnect with the primary and/or secondary backbone fiber optic conduit system at the nearest OntarioNet hand hole. Limits of work are generally located along the project frontages of Merra Ave, Eucalyptus Ave, Sultana Ave and Campus Ave. Additionally, see Broadband Conditions of Approval attached.	ne all all st
\boxtimes	2.53	Refer to the City's Fiber Optic Master Plan for design and layout guidelines. Contact the Broadban Operations Department at (909) 395-2000, regarding this requirement.	nd 🔲
3.	PRIO	R TO ISSUANCE OF A CERTIFICATE OF OCCUPANCY, APPLICANT SHALL:	
	3.01	Set new monuments in place of any monuments that have been damaged or destroyed as a result of construction of the subject project. Monuments shall be set in accordance with City of Ontario standards and to the satisfaction of the City Engineer.	
\boxtimes	3.02	Complete all requirements for recycled water usage.	
		☑ 1) Procure from the OMUC a copy of the letter of confirmation from the California Department of Public Health (CDPH) that the Engineering Report (ER) has been reviewed and the subject site is approved for the use of recycled water.	
		☑ 2) Obtain clearance from the OMUC confirming completion of recycled water improvements and passing of shutdown tests and cross connection inspection, upon availability/usage of recycled water.	
		☑ 3) Complete education training of on-site personnel in the use of recycled water, in accordance with the ER, upon availability/usage of recycled water.	
	3.03	The applicant/developer shall submit all final survey documents prepared by a Licensed Surveyor registered in the State of California detailing all survey monuments that have been preserved, revised, adjusted or set along with any maps, corner records or Records of Survey needed to comply with these Conditions of Approvals and the latest edition of the California Professional Land Survey Act. These documents are to be reviewed and approved by the City Survey Office.	
	3.04	Ontario Ranch Projects: For developments located at an intersection of any two collector or arterial streets, the applicant/developer shall set a monument if one does not already exist at that intersection. Contact the City Survey office for information on reference benchmarks, acceptable methodology and required submittals.	
\boxtimes	3.05	Confirm payment of all Development Impact Fees (DIF) to the Building Department.	
\boxtimes	3.06	Submit electronic copies (PDF and Auto CAD format) of all approved improvement plans, studies and reports (i.e. hydrology, traffic, WQMP, etc.).	
4.	PRIO	R TO FINAL ACCEPTANCE, APPLICANT SHALL:	
\boxtimes	4.01	Complete all Conditions of Approval listed under Sections 1-3 above.	
\boxtimes	4.02	Pay all outstanding fees pursuant to the City of Ontario Municipal Code, including but not limited to, plan check fees, inspection fees and Development Impact Fees.	

Last Revised 4/25/2023 Page 15 of 18



\boxtimes	4.03	The applicant/developer shall submit a written request for the City's final acceptance of the project addressed to the City Project Engineer. The request shall include a completed Acceptance and Bond Release Checklist, state that all Conditions of Approval have been completed and shall be signed by the applicant/developer. Upon receipt of the request, review of the request shall be a minimum of 10 business days. Conditions of Approval that are deemed incomplete by the City will cause delays in the acceptance process.	
\boxtimes	4.04	Submit record drawings (PDF) for all public improvements identified within Section 2 of these Conditions of Approval.	

Last Revised 4/25/2023 Page 16 of 18 DAB Date: May 1, 2023

ONTARIO

EXHIBIT 'A'

ENGINEERING DEPARTMENT First Plan Check Submittal Checklist

Project Number: PDEV22-008, PMTT22-005 and/or Parcel Map No. 20517

The following items are required to be included with the first plan check submittal:

- 1. A copy of this check list
- 2.

 Payment of fee for Plan Checking
- 3. 🛛 One (1) copy of Engineering Cost Estimate (on City form) with engineer's wet signature and stamp.
- 5. Include a PDF (electronic submittal) of each required improvement plan at every submittal.

- 10. Four (4) sets of Public Sewer improvement plan
- 11. X Five (5) sets of Public Storm Drain improvement plan
- 12. Mark Three (3) sets of Public Street Light improvement plan
- 13. Mark Three (3) sets of Signing and Striping improvement plan
- 14.

 Three (3) sets of Fiber Optic plan (include Auto CAD electronic submittal)
- 15. Three (3) sets of HOA Landscape improvement plans. Show corner sight line distance per engineering standard drawing 1309.
- 16. Five (5) sets of CFD Landscape improvement plans. Show corner sight line distance per engineering standard drawing 1309.
- 17. A Three (3) sets of Dry Utility plans within public right-of-way (at a minimum the plans must show existing and uitimate right-of-way, curb and gutter, proposed utility location including centerline dimensions, wall to wall clearances between proposed utility and adjacent public line, street work repaired per Standard Drawing No. 1306. Include Auto CAD electronic submittal)
- 18. Three (3) sets of Traffic Signal improvement plan and One (1) copy of Traffic Signal Specifications with modified Special Provisions. Please contact the Traffic Division at (909) 395-2154 to obtain Traffic Signal Specifications.
- 19. A Two (2) copies of Water Quality Management Plan (WQMP), including one (1) copy of the approved Preliminary WQMP (PWQMP).

Last Revised 4/25/2023 Page 17 of 18



20.	∠ One (1) copy of Hydrology/Drainage study	
21.	☑ One (1) copy of Soils/Geology report	
22.	☑ Payment for Final Map/Parcel Map processing fee	
23.	☑ Three (3) copies of Final Parcel Map	
24.	☑ One (1) copy of approved Tentative Map	
25.	☑ One (1) copy of Preliminary Title Report (current within 30 days)	
26.	☑ One (1) copy of Traverse Closure Calculations	
27.	☑ One (1) set of supporting documents and maps (legible copies): referenced improvement plans (ize), referenced record final maps/parcel maps (full size, 18"x26"), Assessor's Parcel map (full size, 1"x17"), recorded documents such as deeds, lot line adjustments, easements, etc.	full
28.	☑ Two (2) copies of Engineering Report and an electronic file (include PDF format electronic ubmittal) for recycled water use	
29.	Other:	

Page 18 of 18 Last Revised 4/25/2023



CITY OF ONTARIO MEMORANDUM



DATE: April 20, 2023

TO: Michael Bhatanawin, Engineering Department

CC: Alexis Vaughn, Planning Department FROM: Eric Woosley, Utilities Engineering

SUBJECT: DPR#3- Utilities Engineering Condtions of Approval (#9164/9165)

PROJECT NO.: PM-20517 (PMTT22-05)/PDEV22-008

BRIEF DESCRIPTION

A Tentative Parcel Map (TPM 20517) to subdivide 73.6 acres of land into six (6) parcels bordered by Eucalyptus Avenue to the north, Sultana Avenue to the west, Merrill Avenue to the south, and Campus Avenue to the east, and a Development Plan to construct six (6) industrial buildings, within the Industrial and Business Park land use zoning districts of the Ontario Ranch Business Park Specific Plan. Related files: PSPA21-002. APNs: (1054-041-01,02, 1054-031-01,02, 1054-261-01,02, 1054-291-01, & 02).

OMUC UTILITIES ENGINEERING DIVISION CONDITIONS OF APPROVAL

CONDITIONS OF APPROVAL: The Ontario Municipal Utilities Company (OMUC) Utilities Engineering Division recommends this application for approval subject to the Conditions of Approval outlined below and compliance with the City's Design Development Guidelines, Specifications Design Criteria, and City Standards. The Applicant shall be responsible for the compliance with and the completion of all the following applicable Conditions of Approval prior to the following milestones and subject to compliance with City's Design Development Guidelines, Specifications Design Criteria, and City Standards:

 Standard Conditions of Approval: Project shall comply with the requirements as set forth in the Amendment to the Standard Conditions of Approval for New Development Projects adopted by the City Council (Resolution No. 2017-027) on April 18, 2017, or as amended or superseded by Council Resolution; as well as the project-specific conditions/requirements as outlined below.

Prior to Issuance of Any Permits (Grading, Building, Demolition and Encroachment), unless other timeline milestones are specified by individual conditions below, the Applicant Shall:

General Conditions (Section 2.A, Other conditions): The Applicant shall comply with the following:

- Inherited Requirements and Conditions of Approval: This project is subject to all the Requirements and Conditions of Approval of the Ontario Ranch Business Park Specific Plan (PSPA-21-002) and the Development Agreement (DA21-006).
- 3. Final Utilities Systems Map (USM): Submit a Final Utilities Systems Map (USM) as part of the precise grading plan submittal that meets all the City's USM requirements. These requirements include to show and label all existing and proposed utilities (including all appurtenances such as backflow devices, DCDAs, etc.), sizes, points of connection, and any easements. The final utility design shall comply with all Division of Drinking Water (CCR §64572) Separation Requirements. See Utility Systems Map (USM) Requirements document for details.
 - a. The proposed utilities, utility alignments, and Public Rights-of-Way(ROW)/Public Utility Easements (PUE) shown on the Conceptual Utilities Systems Map (CUSM) and other Entitlement documents are not considered final and shall be revised during Final Design to meet all City Design Guidelines, Standards, City Requirements, and all the Conditions of Approval contained in this document.
- 4. Note the following definitions and concepts for Public Utility Improvements and Private Utility Improvements: Public Improvements shall be designed per City Public Design Guidelines and City Standards and constructed through a City

Encroachment Permit; and Private Onsite Improvements shall be designed per Building Code and Plumbing Code and constructed through a City Building Permit.

- a. Public Utility Improvements include the following: water main pipelines and sewer main pipelines; sewer laterals connecting to a Public Sewer Main up to the Cleanout (or Manhole) at PL/ROW; water services and connected appurtenances (Meters/Meter Boxes, Fire Hydrants, Airvacs, Blowoffs, etc.) connecting to a Public Water Main per City Standards; and Fire Services connecting to a Public Water Main from the Main up to the DCDA. Public Water Improvements and Public Sewer Improvements are required to be designed and constructed through Public Improvement Plans with Plan View and Profile View per City Standards, Guidelines, and Requirements.
- b. Private Utility Improvements include the following: onsite water plumbing lines after a Public Meter, or after the Fire DCDA and including the DCDA; Backflow Devices and other Cross-Connection Prevention; onsite sewer upstream of the Public Sewer Lateral, including the Cleanout (or Manhole) at PL/ROW/PUE Edge; Monitoring Manholes and other Wastewater Pretreatment Facilities. Private Onsite Utility Improvements are required to be designed and constructed per Building and Plumbing Plans with: the Backflows, DCDAs, Cleanout (or Manhole) at PL/ROW/PUE Edge, and Monitoring Manholes being designed and constructed through a Precise Grading Plan; and, the other Pretreatment Devices (Grease Interceptor, Sand, Oil Interceptors, etc.) and the connections to the buildings and structures through a building Plumbing Plan.
- 5. <u>Public Utility Easements</u>: Any City of Ontario Public Utilities that will not be installed within the public Right-of-Way (ROW), shall be installed within a Public Utility Easement (PUE) and shall comply with the following requirements (as applicable, these requirements also apply to utilities in Public ROW and Public ROW/PUE combinations):
 - The PUE shall be a minimum of 20 feet wide, centered on the utility main contained within it with 10 feet of PUE on each side of each main;
 - b. The PUE shall be a minimum of 10 feet wide, centered on the utility services/laterals contained within it with 5 feet of PUE on each side of each service/lateral;
 - c. The PUE shall be a minimum of 5 feet behind and 5 feet on each side of a water meter box, and 5 feet on each side of water apparatuses (fire hydrants, blowoffs, airvacs, etc.);
 - d. The PUE shall not contain any storm water improvements (infiltration, detention, retention, bioswale, etc.), landscaping with thick or intrusive root structures, or any permanent structures or overhangs of permanent structures;
 - e. The PUE surface shall be improved and shall be designed to allow vehicle access over and along the full length and width of the utility main by any City maintenance vehicle.
- 6. <u>Existing Groundwater Wells:</u> Existing groundwater wells shall be abandoned per County of San Bernardino and State of California Requirements prior to grading.

Sewer Conditions (Section 2.C): The Applicant shall comply with the following:

- 7. <u>Public Sewer Improvements:</u> Design and construct the following required public sewer mains in accordance with City of Ontario Standards and Design Guidelines and Specifications:
 - a. A 36-inch sewer main on Euclid Avenue between Kimball Avenue and Merrill Avenue; connected to the existing Inland Empire Utilities Agency (IEUA) 60-inch sewer main in Kimball Avenue.
 - b. A 36-inch sewer main on Merrill Avenue between Euclid Avenue and Campus Avenue.
 - A 16-inch sewer main on Sultana Avenue between Merrill Avenue and Eucalyptus Avenue; including a stubnortherly for a future connection on Sultana Avenue.
 - d. A 16-inch sewer main on Campus Avenue, between Merrill Avenue and Eucalyptus Avenue; including a stub northerly for a future connection on Campus Avenue.
- 8. Sewer Laterals: Per City of Ontario Standard Drawing No. 2003:
 - a. Install a sewer lateral connected to the new 16-inch sewer main in Sultana Avenue for Buildings 8 and 9.
 - b. Install a sewer lateral connected to the new 16-inch sewer main in Sultana Avenue for Building 11.
 - c. Install a sewer lateral connected to the new 16-inch sewer main in Sultana Avenue for Building 12.
 - d. Install a sewer lateral connected to the new 16-inch sewer main in Sultana Avenue for Building 13.

- e. Install a sewer lateral connected to the new 16-inch sewer main in Campus Avenue for Building 10.
- 9. On-Site Sewer System: Each building shall have an onsite monitoring manhole prior to the point of connection with the Public Sewer System designed and constructed per City of Ontario Standard Drawing Nos. 2201 & 2203.

Potable Water Conditions (Section 2.D): The Applicant shall comply with the following:

- 10. <u>Public Water Improvements:</u> Design and construct the following required public potable water mains in accordance with City of Ontario Standards and Design Guidelines and Specifications:
 - a. A 24-inch potable water main on Eucalyptus Avenue between Carpenter Avenue and Grove Avenue; connected to the existing 24-inch potable water main in Eucalyptus Avenue east of Carpenter Avenue.
 - b. A 16-inch potable water main on Eucalyptus Avenue between Grove Avenue and Sultana Avenue; connected to the required 24-inch potable water main on Eucalyptus Avenue.
 - c. A 16-inch potable water main on Merrill Avenue between Carpenter Avenue and Sultana Avenue; connected to the existing 12-inch potable water main in Merrill Avenue east of Carpenter Avenue.
 - d. A 12-inch potable water main on Campus Avenue between Merrill Avenue and Eucalyptus Avenue.
 - e. A 12-inch potable water main on Sultana Avenue between Merrill Avenue and Eucalyptus Avenue.
- 11. <u>Fire Hydrants:</u> Install fire hydrants along all frontages connected to the new respective potable water main per City of Ontario Standards. Fire hydrants connected to potable water mains shall be spaced a maximum of 300 feet apart or per Fire Department Standards/Requirements.
- 12. <u>Fire Service with Fire System Double Check Detector Assembly (DCDA):</u> Per City of Ontario Standard Drawing No. 4208:
 - a. Install two (2) fire services each equipped with a DCDA for Building 8. Install one (1) connected to the new 16-inch water main in Eucalyptus Avenue, and one (1) connected to the new 12-inch water main in Sultana Avenue. The on-site fire system downstream of the DCDAs shall be designed as a looped fire system.
 - b. Install two (2) fire services each equipped with a DCDA for Building 9, both connected to the new 16-inch water main in Eucalyptus Avenue. The on-site fire system downstream of the DCDAs shall be designed as a looped fire system.
 - c. Install two (2) fire services each equipped with a DCDA for Building 10. Install one (1) connected to the new 16-inch water main in Eucalyptus Avenue, and one (1) connected to the new 12-inch water main in Campus Avenue. The on-site fire system downstream of the DCDAs shall be designed as a looped fire system.
 - d. Install two (2) fire services each equipped with a DCDA for Building 11. Install one (1) connected to the new 12-inch water main in Sultana Avenue, and one (1) connected to the new 12-inch water main in Campus Avenue. The on-site fire system downstream of the DCDAs shall be designed as a looped fire system.
 - e. Install two (2) fire services each equipped with a DCDA for Building 12. Install one (1) connected to the new 12-inch water main in Sultana Avenue, and one (1) connected to the new 12-inch water main in Campus Avenue. The on-site fire system downstream of the DCDAs shall be designed as a looped fire system.
 - f. Install two (2) fire services each equipped with a DCDA for Building 13. Install one (1) connected to the new 12-inch water main in Sultana Avenue, and one (1) connected to the new 12-inch water main in Campus Avenue. The on-site fire system downstream of the DCDAs shall be designed as a looped fire system.
- 13. <u>Water Service with Meter and Backflow Prevention Assembly Reduced Pressure Device:</u> Install a water service and meter connected to the respective potable water main per City of Ontario Standards. The water service shall be equipped with a backflow prevention device. The water meter shall be located within the ROW:
 - a. Buildings 8, 9, & 10 shall connect separately to the new 16-inch potable water main in Eucalyptus Avenue.
 - b. Buildings 11, 12, & 13 shall connect separately to the new 12-inch potable water main in Sultana Avenue.
- 14. <u>Phase 2 Water Improvements:</u> Phase 2 Water Improvement payments shall be made by the Owner as described in the Development Agreement (DA21-006).

Recycled Water Conditions (Section 2.E): The Applicant shall comply with the following:

- 15. <u>Public Recycled Water Improvements:</u> Design and construct the following required public recycled water mains in accordance with City of Ontario Standards and Design Guidelines and Specifications:
 - a. An 8-inch recycled water main on Sultana Avenue between Merrill Avenue and Eucalyptus Avenue; connected to the existing 30-inch IEUA recycled water main in Eucalyptus Avenue.
 - b. An 8-inch recycled water main on Merrill Avenue between Sultana Avenue and Campus Avenue.
 - c. An 8-inch recycled water main on Campus Avenue between Merrill Avenue and Eucalyptus Avenue; connected to the existing 30-inch IEUA recycled water main in Eucalyptus Avenue.
- 16. <u>City Ordinance 2689</u>: This development shall comply with City Ordinance 2689 and make use of recycled water for all approved uses, including but not limited to landscaping irrigation. This includes:
 - a. Separate recycled water irrigation service and meter for each building's private landscape areas.
 - b. Separate recycled water irrigation services for the city-maintained neighborhood edges and medians.
- 17. Recycled Water Irrigation Service and Meter: Install a separate recycled water irrigation service with a meter for each building connected to the respective recycled water main per City of Ontario Standards. The irrigation meter shall be located within the ROW:
 - a. Building 8 shall connect separately to the new 8-inch recycled water main in Sultana Avenue.
 - b. Building 9 shall connect separately to the existing 30-inch IEUA recycled water main in Eucalyptus Avenue.
 - c. Buildings 10 through 13 shall connect separately to the new 8-inch recycled water main in Campus Avenue.
 - d. Two (2) separate connections shall be made for the city-maintained neighborhood edges. One (1) irrigation service shall be connected to the new 8-inch recycled water main in Merrill Avenue along the frontage of Building 13, and one (1) irrigation service shall be connected to the new 8-inch recycled water main in Campus Avenue along the frontage of Building 10.
- 18. <u>Engineering Report:</u> Submit one (1) electronic copy, in PDF format, of the Engineering Report (ER), for the use of recycled water, to the OMUC for review and subsequent submittal to the California Department of Public Health (CDPH) for final approval. Note: The OMUC and the CDPH review and approval process will be approximately three (3) months. Contact the Ontario Municipal Utilities Company regarding this requirement.

Recycled Water Conditions (Section 3): The Applicant shall comply with the following:

- 19. Recycled Water Requirements: Complete all requirements for recycled water usage.
 - a. Procure from the OMUC a copy of the letter of confirmation from the California Department of Public Health (CDPH) that the Engineering Report (ER) has been reviewed and the subject site is approved for the use of recycled water.
 - b. Obtain clearance from the OMUC confirming completion of recycled water improvements and passing of shutdown tests and cross connection inspection, upon availability/usage of recycled water.
 - c. Complete education training of on-site personnel in the use of recycled water, in accordance with the ER, upon availability/usage of recycled water.

CITY OF ONTARIO BROADBAND OPERATIONS

303 East "B" Street, Ontario, CA 91764

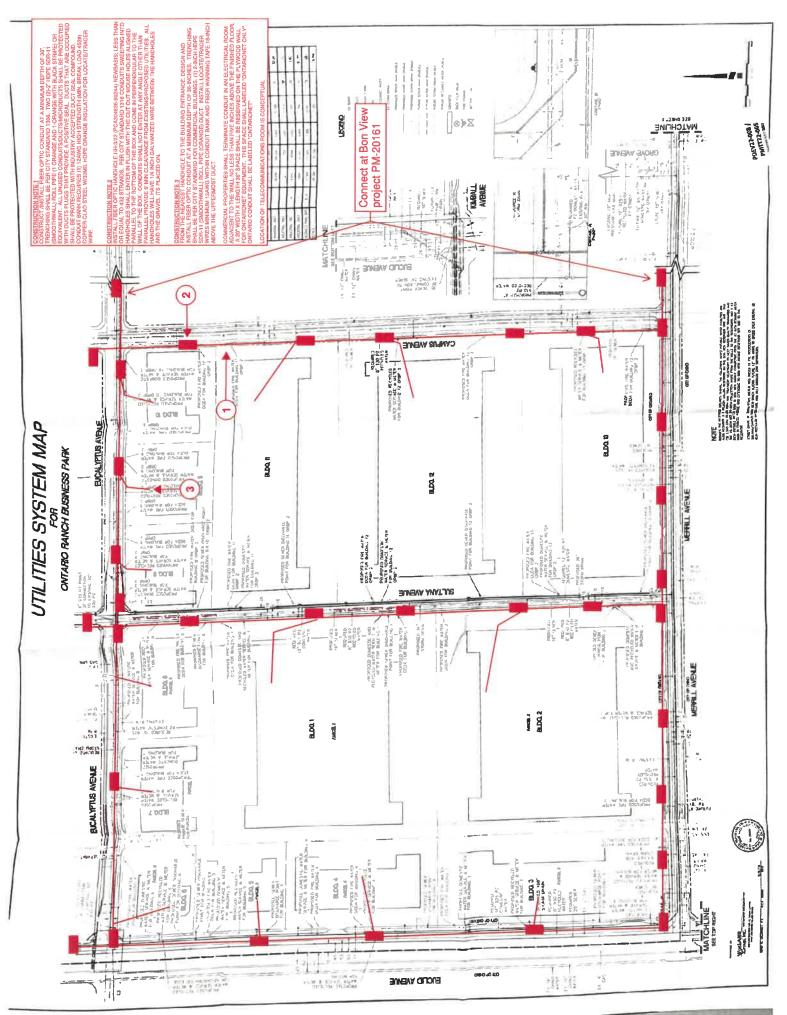
CONDITIONS OF AP	PROVAL
Sign Off	
annevan Cell	
Broadband Operations	3/08/22

Review	ver's N	lame			Phone
Can	nero	on C	hadw	ick	909-395-2090
File#	P	DEV	22-00	8	Project Engineer:
Project Sent to		e and L	ocation:		
	Pla	an do	oes ad	lequately address the departmental concerns at this time.	No Comments.
\boxtimes	Pla	an do	oes ad	equately address the departmental concerns at this time.	Report below.
				adequately address the departmental concerns. The corprior to scheduling for Development Advisory Board.	nditions contained below
Req for Proj	ect	CON	4	NS OF APPROVAL -	
			1.	Project shall be designed and constructed to provide access to the City's Fiber Optic Master Plan. Building entrance conduits shall	

Req'd for Project	CON	CONDITIONS OF APPROVAL -		
		1.	Project shall be designed and constructed to provide access to the City's conduit and fiber optic system per the City's Fiber Optic Master Plan. Building entrance conduits shall start from the closest OntarioNet hand hole in the Right-of-Way (ROW) and shall terminate in the main telecommunications room for each building. Conduit infrastructure shall interconnect with the primary and/or secondary backbone fiber optic conduit system at the nearest OntarioNet hand hole.	
\boxtimes		2.	Contractor is responsible for locating and connecting conduit to existing OntarioNet hand holes on adjacent properties within a reasonable distance. There should be no "Gaps" in conduit between the contractor's development and the adjacent property. OntarioNet hand holes are typically located in the ROW at the extreme edge of a property.	
		3.	Where a joint telcom or street light street crossing is required, include (2) 2" hdpe sdr-11 conduits or (1) 4" schedule 80 conduit sleeve. Terminate the street crossing conduit(s) in a new HH-3/22 ontarionet hand hole in the right of way	
		4.	The City requires a public utility easement for fiber optics on all private aisles/alley ways.	
		5.	Hand holes - Design and install OntarioNet fiber optic hand hole HH-2 (17x30x24), HH-2A (24x36x30), HH-3 (30x48x36) and/or HH-4 (36x60x36) as needed. Respectively Newbasis Part # PCA-173024-90116, PCA-243630-90064, PCA-304836-90244 and PCA-366036-90146 per City Standard 1316. Conduits sweeping into hand holes shall enter in flush with the cut-out mouse holes aligned parallel to the bottom of the box and come in perpendicular to the wall of the box. Conduits shall not enter at any angle other than parallel. Provide 5 foot minimum clearance from existing/proposed utilities. All hand holes will have ¼-inch galvanized wire between the hand holes and the gravel it is placed on.	
		6.	ROW Conduit Design and install fiber optic conduit at a minimum depth of 36-inch. Trenching shall be per City Standard 1306. Install (1) 2-inch HDPE SDR-11 (Smoothwall) roll pipe (Orange) duct and (1) 2-inch HDPE SDR-11 (Smoothwall) roll pipe (Orange with Black Stripe) duct. Conduit(s) between ROW hand holes and hand holes on private property shall be 2-inch HDPE SDR-11 (Smoothwall) roll pipe (Orange) duct.	
		7.	Building Entrance (Single Family) – Design and install 0.75-inch HDPE SDR-11 (Smoothwall) roll pipe (Orange) duct from hand holes on property or hand holes in the ROW. Consult City's Fiber Team for design assistance.	
		8.	Building Entrance (Multi-family and Commercial) - From the nearest handhole to the building entrance, design and install fiber optic conduit at a minimum depth of 36-inches. Trenching shall be per City Standard for Commercial Buildings. (1) 2-inch HDPE SDR-11 (Smoothwall) roll pipe (Orange) duct. Install locate/tracer wires minimum 12AWG within conduit bank and fiber warning tape 18-inch above the uppermost duct	

Req'd for Project					
\boxtimes		9.	Multi-family and commercial properties shall terminate conduit in an electrical room adjacent to the wall no less than five inches above the finished floor. A 20" width X length 36" space shall be reserved on the plywood wall for OntarioNet equipment. This space shall labeled "OntarioNet Only". Ontario Conduit shall be labeled "OntarioNet"		
\boxtimes					
			Warning Tape - Contractor shall supply and install an approved non-detectable warning tape 18-inch above the uppermost conduit when backfilling trenches, pits or excavations greater than 10' in length. Warning Tape shall be non-detectable, Orange in color, 4-inch minimum width, 4 mil, 500% minimum elongation, with bold printed black letters "CAUTION - BURIED FIBER OPTIC CABLE BELOW" printed in bold black lettering no less than 2-inch high.		
			All hand holes, conduits, conduit banks, materials and installations are per the City's Fiber Optic Master Plan and City Fiber Optic Cable and Duct Standards. All hand holes, conduits and ducts shall be placed in the public right of way.		
			All unused conduits/ducts/microducts shall be protected with duct plugs that provide a positive seal. Ducts that are occupied shall be protected with industry accepted duct seal compound.		
		14.	Locate/Tracer Wire - Conduit bank requires (1) 12AWG high strength (minimum break load 452#) copper-clad steel with 30mil HDPE orange insulation for locate/tracer wire. Contact City's Fiber Team for tracer wire specifications and see note 8.		
		15.	Developer to install 3 inch SCE conduit stub for future City fiber optic meter pedestal within an 8-foot wide, 5-foot deep reserved area for City fiber optic network cabinet. A 3-foot clearance must be maintained around the cabinet and the meter. HH4 shall be placed near the reserved area for cable entrance to network cabinet. The pedestal and network cabinet will be supplied and installed by the City. The service submittal to SCE will be coordinated by the City.		
\boxtimes		16.	Multi-family dwellings are considered commercial property.		
\boxtimes		17.	Refer to the In-tract Fiber Network Design guideline on the City's website for additional in-tract conduit guidelines.		
		18.	Please contact City's Fiber Team at OntarioNet@ontarioca.gov for conduit design assistance.		
\boxtimes		19.	For additional information please refer to the City's Fiber Optic Master Plan.		
		20.	Please see attached corrections.		
\boxtimes		21.	Please provide plans in digital format (PDF) on future revisions.		

Page | 2 Rev. 1/30/2020 4:51 PM





LAND DEVELOPMENT DIVISION CONDITIONS OF APPROVAL

303 East B Street, Ontario, California 91764 Phone: 909.395.2036 / Fax: 909.395.2420

Date Prepared: 4/18/2023

File No: PDEV22-008

Related Files: PMTT22-005

Project Description: A public hearing to consider a Development Plan to construct six industrial buildings totaling 1,559,204 square feet, on 80 acres of land bordered by Eucalyptus, Campus, Merrill, and Sultana Avenues, and located within the BP (Business Park) and IG (Industrial General) land use districts of the Ontario Ranch Business Park Specific Plan; (APN(s): 1054-041-01, 1054-041-02, 1054-031-01, 1054-031-02, 1054-261-01, 1054-261-02, 1054-291-01, 1054-291-02); **submitted by Euclid Land Ventures, LLC.**

Prepared By: Alexis Vaughn, Associate Planner

<u>Phone</u>: 909.395.2416 (direct) <u>Email</u>: avaughn@ontarioca.gov

The Planning Department, Land Development Section, conditions of approval applicable to the above-described Project, are listed below. The Project shall comply with each condition of approval listed below:

- **1.0 Standard Conditions of Approval.** The project shall comply with the *Standard Conditions* for New Development, adopted by City Council Resolution No. 2017-027 on April 18, 2017. A copy of the *Standard Conditions* for New Development may be obtained from the Planning Department or City Clerk/Records Management Department.
- **2.0 Special Conditions of Approval.** In addition to the *Standard Conditions for New Development* identified in condition no. 1.0, above, the project shall comply with the following special conditions of approval:

2.1 Time Limits.

- (a) Development Plan approval shall become null and void 2 years following the effective date of application approval, unless a building permit is issued and construction is commenced, and diligently pursued toward completion, or a time extension has been approved by the Planning Director. This condition does not supersede any individual time limits specified herein, or any other departmental conditions of approval applicable to the Project, for the performance of specific conditions or improvements.
- **2.2** <u>General Requirements.</u> The Project shall comply with the following general requirements:
- (a) All construction documentation shall be coordinated for consistency, including, but not limited to, architectural, structural, mechanical, electrical, plumbing, landscape

File No.: PDEV22-008

and irrigation, grading, utility and street improvement plans. All such plans shall be consistent with the deemed-final approved entitlement plans on file with the Planning Department. The entitlement plans shall be updated by the applicant to address all departmental comments and conditions, to the satisfaction of the Planning Director.

- (i) Planning Department updates to reflect accurate project information on the plan set include, but are not limited to, revised data tables, street and landscape cross-sections, site plan call-outs, site plan materials legend, enhanced entryway paving details, drive aprons, minimum landscape dimensions, and screening of exterior stairwells.
- **(b)** The project site shall be developed in conformance with the deemed final approved plans on file with the City, per the details of line item 2.2(a) (i), above. Any variation from the approved plans must be reviewed and approved by the Planning Department prior to building permit issuance.
- **(c)** The herein-listed conditions of approval from all City departments shall be included in the construction plan set for project, which shall be maintained on site during project construction.

2.3 Landscaping.

- (a) The Project shall provide and continuously maintain landscaping and irrigation systems in compliance with the provisions of Ontario Development Code Division 6.05 (Landscaping).
- **(b)** Comply with the conditions of approval of the Planning Department; Landscape Planning Division.
- **(c)** Landscaping shall not be installed until the Landscape and Irrigation Construction Documentation Plans required by Ontario Development Code Division 6.05 (Landscaping) have been approved by the Landscape Planning Division.
- **(d)** Changes to approved Landscape and Irrigation Construction Documentation Plans, which affect the character or quantity of the plant material or irrigation system design, shall be resubmitted for approval of the revision by the Landscape Planning Division, prior to the commencement of the changes.
- **2.4** <u>Walls and Fences</u>. All Project walls and fences shall comply with the requirements of Ontario Development Code Division 6.02 (Walls, Fences and Obstructions).

2.5 Parking, Circulation and Access.

- (a) The Project shall comply with the applicable off-street parking, loading and lighting requirements of the Ontario Ranch Business Park Specific Plan parking requirements and City of Ontario Development Code Division 6.03 (Off-Street Parking and Loading).
- **(b)** All drive approaches shall be provided with an enhanced pavement treatment, including but not limited to colored concrete, score patterns, and decorative pavers. The enhanced paving shall extend from the back of the approach apron, into the site, to the first intersecting drive aisle or parking space. Enhanced paving at passenger vehicle entries shall be

provided with a contrasting color in addition to decorative scoring. Enhanced paving at truck trailer entries may remain natural gray with decorative scoring.

- (c) Areas provided to meet the City's parking requirements, including off-street parking and loading spaces, access drives, and maneuvering areas, shall not be used for the outdoor storage of materials and equipment, nor shall it be used for any other purpose than parking.
- **(d)** The required number of off-street parking spaces and/or loading spaces shall be provided at the time of site and/or building occupancy. All parking and loading spaces shall be maintained in good condition for the duration of the building or use.
- **(e)** Parking spaces specifically designated and conveniently located for use by the physically disabled shall be provided pursuant to current accessibility regulations contained in State law (CCR Title 24, Part 2, Chapters 2B71, and CVC Section 22507.8).
- **(f)** Bicycle parking facilities, including bicycle racks, lockers, and other secure facilities, shall be provided in conjunction with development projects pursuant to current regulations contained in CALGreen (CAC Title 24, Part 11). Final design and placement of bicycle parking facilities shall be subject to Planning Department review and approval.

2.6 Outdoor Loading and Storage Areas.

- (a) Loading facilities shall be designed and constructed pursuant to Development Code Division 6.03 (Off-Street Parking and Loading).
- **(b)** Areas designated for off-street parking, loading, and vehicular circulation and maneuvering, shall not be used for the outdoor storage of materials or equipment.
- **(c)** Outdoor loading and storage areas, and loading doors, shall be screened from public view pursuant to the requirements of Development Code Paragraph 6.02.025.A.2 (Screening of Outdoor Loading and Storage Areas, and Loading Doors) Et Seq.
- **(d)** Outdoor loading and storage areas shall be provided with gates that are view-obstructing by one of the following methods:
- (i) Construct gates with a perforated metal sheet affixed to the inside of the gate surface (50 percent screen); or
- (ii) Construct gates with minimum one-inch square tube steel pickets spaced at maximum 2-inches apart.
- **(e)** The minimum gate height for screen wall openings shall be established based upon the corresponding wall height, as follows:

Screen Wall Height	Minimum Gate Height
14 feet:	10 feet
12 feet:	9 feet
10 feet:	8 feet

Screen Wall Height	Minimum Gate Height
8 feet:	8 feet
6 feet:	6 feet

2.7 <u>Site Lighting</u>.

- (a) All off-street parking facilities shall be provided with nighttime security lighting pursuant to Ontario Municipal Code Section 4-11.08 (Special Residential Building Provisions) and Section 4-11.09 (Special Commercial/Industrial Building Provisions), designed to confine emitted light to the parking areas. Parking facilities shall be lighted from sunset until sunrise, daily, and shall be operated by a photocell switch.
- **(b)** Unless intended as part of a master lighting program, no operation, activity, or lighting fixture shall create illumination on any adjacent property.

2.8 <u>Mechanical and Rooftop Equipment.</u>

- (a) All exterior roof-mounted mechanical, heating and air conditioning equipment, and all appurtenances thereto, shall be completely screened from public view by parapet walls or roof screens that are architecturally treated so as to be consistent with the building architecture.
- **(b)** All ground-mounted utility equipment and structures, such as tanks, transformers, HVAC equipment, and backflow prevention devices, shall be located out of view from a public street, or adequately screened through the use of landscaping and/or decorative low garden walls.
- **2.9** <u>Security Standards</u>. The Project shall comply with all applicable requirements of Ontario Municipal Code Title 4 (Public Safety), Chapter 11 (Security Standards for Buildings).

2.10 Signs.

- (a) All Project signage shall comply with the requirements of Ontario Development Code Division 8.1 (Sign Regulations).
- **2.11** <u>Sound Attenuation</u>. The Project shall be constructed and operated in a manner so as not to exceed the maximum interior and exterior noised levels set forth in Ontario Municipal Code Title 5 (Public Welfare, Morals, and Conduct), Chapter 29 (Noise).
- **2.12** Covenants, Conditions and Restrictions (CC&Rs)/Mutual Access and Maintenance Agreements.
- (a) CC&Rs shall be prepared for the Project and shall be recorded prior to the issuance of a building permit.
- **(b)** The CC&Rs shall be in a form and contain provisions satisfactory to the City. The articles of incorporation for the property owners association and the CC&Rs shall be reviewed and approved by the City.

- **(c)** CC&Rs shall ensure reciprocal parking and access between parcels, and common maintenance of:
 - (i) Landscaping and irrigation systems within common areas;
- (ii) Landscaping and irrigation systems within parkways adjacent to the project site, including that portion of any public highway right-of-way between the property line or right-of-way boundary line and the curb line and also the area enclosed within the curb lines of a median divider (Ontario Municipal Code Section 7-3.03), pursuant to Ontario Municipal Code Section 5-22-02;
 - (iii) Shared parking facilities and access drives; and
 - (iv) Utility and drainage easements.
- (d) CC&Rs shall include authorization for the City's local law enforcement officers to enforce City and State traffic and penal codes within the project area.
- **(e)** The CC&Rs shall grant the City of Ontario the right of enforcement of the CC&R provisions.
- **(f)** A specific methodology/procedure shall be established within the CC&Rs for enforcement of its provisions by the City of Ontario, if adequate maintenance of the development does not occur, such as, but not limited to, provisions that would grant the City the right of access to correct maintenance issues and assess the property owners association for all costs incurred.

2.13 Environmental Requirements.

- (a) The environmental impacts of this Project were previously reviewed in conjunction with Subsequent Environmental Impact Report (State Clearinghouse No. 2019050018) for the Ontario Ranch Business Park Specific Plan in association with File No. PSPA21-002, an amendment to the Ontario Ranch Business Park Specific Plan to include and assign land use designations to the Project site. The Project is subject to the mitigation measures provided in the Ontario Ranch Business Park Specific Plan Environmental Impact Report.
- **(b)** If human remains are found during project grading/excavation/construction activities, the area shall not be disturbed until any required investigation is completed by the County Coroner and Native American consultation has been completed (if deemed applicable).
- **(c)** If any archeological or paleontological resources are found during project grading/excavation/construction, the area shall not be disturbed until the significance of the resource is determined. If determined to be significant, the resource shall be recovered by a qualified archeologist or paleontologist consistent with current standards and guidelines, or other appropriate measures implemented.
- **2.14** <u>Indemnification</u>. The applicant shall agree to defend, indemnify and hold harmless, the City of Ontario or its agents, officers, and employees from any claim, action or proceeding against the City of Ontario or its agents, officers or employees to attack, set aside, void or annul any approval of the City of Ontario, whether by its City Council, Planning Commission or other authorized board or officer. The City of Ontario shall promptly notify the applicant of any such claim, action or proceeding, and the City of Ontario shall cooperate fully in the defense.

2.15 Additional Fees.

- (a) Within 5 days following final application approval, the Notice of Determination ("NOD") filing fee shall be provided to the Planning Department. The fee shall be paid by check, made payable to the "Clerk of the Board of Supervisors", which shall be forwarded to the San Bernardino County Clerk of the Board of Supervisors, along with all applicable environmental forms/notices, pursuant to the requirements of the California Environmental Quality Act ("CEQA"). Failure to provide said fee within the time specified will result in the extension of the statute of limitations for the filing of a CEQA lawsuit from 30 days to 180 days.
- **(b)** After the Project's entitlement approval, and prior to issuance of final building permits, the Planning Department's <u>Plan Check</u> and <u>Inspection</u> fees shall be paid at the rate established by resolution of the City Council.

2.16 Related Applications.

2.17

- (a) Development Plan (File No. PDEV22-008) approval shall not be final and complete until such time that related Tentative Tract Map 20517, File No. PMTT22-005 has been approved by the Planning Commission.
- **(b)** Development Plan (File No. PDEV22-008) approval shall not be final and complete until such time that related Development Agreement, File No. PDA21-006 has been approved by the City Council.
- **2.18** <u>Public Art.</u> The Project is subject to the requirements of the City's Public Art Ordinance (Ontario Municipal Code Section 5-33.05. Private Art for Public Enjoyment in Commercial and Industrial Development Projects).
- **2.19** Final Occupancy. The Project Architect of record will certify that construction of each building site and the exterior elevations of each structure shall be completed in compliance with the approved plans. Any deviation to approved plans shall require a resubmittal to the Planning Department for review and approval prior to construction. The Occupancy Release Request Form/Architect Certificate of Compliance shall be provided prior to final occupancy. After the receipt of this Certification, the Planning Department will conduct a final site and exterior elevations inspection. The Owner's Representative and Contractor shall be present.

CITY OF ONTARIO LANDSCAPE PLANNING DIVISION

303 East "B" Street, Ontario, CA 91764

CONDITIONS OF APPROVAL					
Sign Off					
9.7	4/14/2023				
Jamie Richardson, Sr. Landscape Planner	Date				

		Jamie Richardson, Sr. Landscape F	lanner	Date			
Reviewer's Name:							
Jam	ie Richardson, Sr. Landscape Plann	er	(909) 395-2615				
D.A.B	. File No.:	Case Planner:					
	V22-008 (PMTT22-005)		Alexis Vaughn				
	et Name and Location:						
	lustrial Building						
	Corner of Merrill Ave and Campus Ave						
	ant/Representative:						
	d Land Ventures LLC. (949) 945-6809 jjoh	nston@redallc.com					
	Main Street Suite 100						
Irvine	Irvine, CA 92614						
\boxtimes	Preliminary Plans (dated 3/31/2023) meet the Standard Conditions for New Development and have been approved considering that the following conditions below be met upon submittal of the landscape construction documents.						
	Preliminary Plans (dated) have not been approved. Corrections noted below are required before Preliminary Landscape Plan approval.						
A RE	SPONSE SHEET IS REQUIRED WITH RESUBM	IITTAL OR PLANS WILL BE RE	TURNED AS				
INCO	MPLETE.						
	scape construction plans with plan check number	r may be emailed to:					
iande	landscapeplancheck@ontarioca.gov						

Civil/Site Plans

- 1. Provide an arborist report and tree inventory for existing trees, include genus, species, trunk diameter, canopy width, and condition. Show and note existing trees in good condition to remain and note trees proposed to be removed. Include existing trees within 15' of adjacent property that would be affected by new walls, footings, or onsite tree planting. Add tree protection notes on construction and demo plans to protect trees to remain. Replacement and mitigation for removed trees shall equal the trunk diameter of heritage trees removed per the Development Code Tree Preservation Policy and Protection Measures, section 6.05.020.
- 2. Show on demo plans and landscape construction plans trees to be preserved, removed or mitigation measures for trees removed, such as:
 - a. New 15-gallon trees min 1" diameter trunk, in addition to trees required.
 - b. New 24" box trees min 1.5" diameter trunk, in addition to trees required.
 - c. Upsizing trees on the plan one size larger such as 15 gallon to 24" box, or 24" to 36" box size.
 - d. Monetary value of the trees removed as identified in the "Guide for Plant Appraisal," approved certified arborist plant appraiser, or may be equal to the value of the installation cost of planting, fertilizing, staking, and irrigating 15-gallon trees (100\$ each) to the City of Ontario Historic Preservation Fund for city tree planting or city approved combination of the above items.
- 3. Locate any underground stormwater chamber systems away from landscape and island planters; show under paving and reconfigure around islands. Locate behind screen walls and enclosures; provide details for any fencing, walls, and doors associated with the enclosure areas.
- 4. Before permit issuance, stormwater infiltration devices located in landscape areas shall be reviewed and plans approved by the Landscape Planning Division. Any stormwater devices in parkway areas shall not displace street trees.
- 5. Show transformers set back 5' from paving all sides. Coordinate with landscape plans.

- 6. Show backflow devices set back 4' from paving all sides. Locate on level grade.
- 7. Show street sections, including the parkways, sidewalks, multipurpose trails, and neighborhood edges.
 - The east side of Grove includes a 20' ROW a 7' parkway, 5' sidewalk, 5' landscape buffer, and an 8' multipurpose trail within the 40' neighborhood edge.
 - The east side of Walker includes a 12' ROW a 7' parkway, 5' sidewalk, an 8' multipurpose trail within a 30' neighborhood edge.
 - The east side of Euclid Ave shall dimension a 35' landscape buffer...
- 8. Dimension all planters to have a minimum 5' wide inside dimension.

COMMENTS dated 2/21/2023

 Show the correct dimensions of street sections and landscape areas. See all "greenline" clouds. See all "green lines," conceptual grading/street improvement, and utility plans. See comment above.

Landscape Plans

- 10. Provide an arborist report and tree inventory, as noted in #1.
- 11. During plan check, coordinate with Ontario Municipal Utilities Company (OMUC) to submit irrigation plans for recycled water systems to omucwaterquality@ontarioca.gov. OMUC shall review and approve irrigation systems utilizing recycled water prior to final landscape approval. Submit an electronic approval letter or memo from OMUC with resubmittal of the landscape package.
- 12. Locate light standards, fire hydrants, water, and sewer lines to not conflict with required tree locations. Coordinate civil plans with landscape plans.
- 13. Show all utilities on the landscape plans. Coordinate so utilities are clear of tree locations.
- 14. Show corner ramp and sidewalk per city standard drawing 1213.
- 15. Show a row of trees within the neighborhood edge along Sultana Avenue; consider something small like Cercis, Lagertroemia, Pineapple Guava.
- 16. Landscape construction plans shall meet the requirements of the Landscape Development Guidelines. See http://www.ontarioca.gov/landscape-planning/standards
- 17. After a project's entitlement approval, the applicant shall pay all applicable fees for landscape plan check and inspections at a rate established by resolution of the City Council. Landscape construction plans with building permit number for plan check may be emailed to: landscapeplancheck@ontarioca.gov

AIRPORT LAND USE COMPATIBILITY PLANNING CONSISTENCY DETERMINATION REPORT



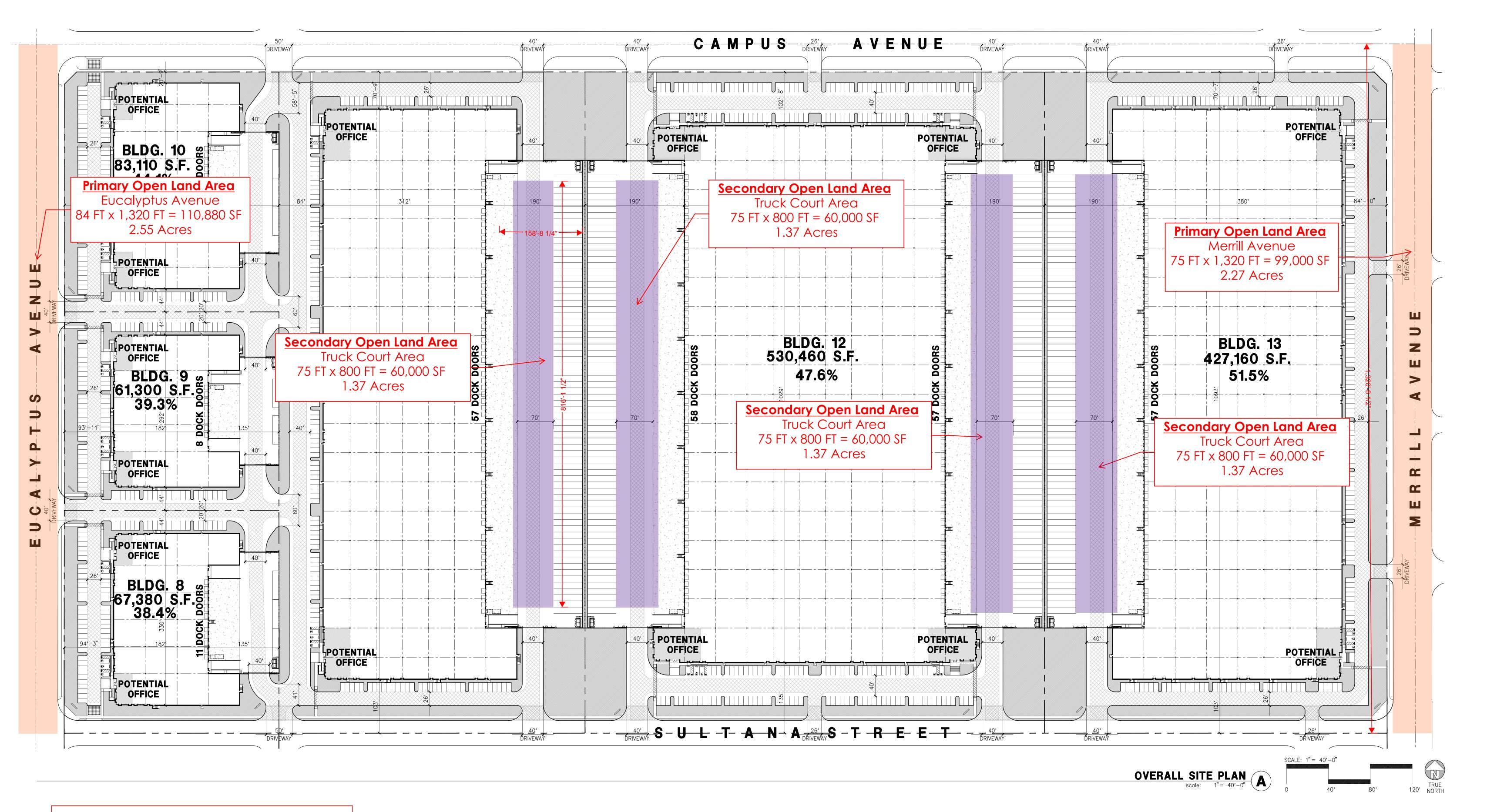
Project File No.:	PDEV22-008 &	PMTT22-005		Reviewed By:			
Address:	SWC of Merrill		Lorena Mejia				
APN:	1054-041-01, 02	1054-291-01 & 02	Contact Info:				
Existing Land Use:	Vacant			909-395-2276			
				Project Planner:			
Proposed Land Use:	Alexis Vaughn						
Site Acreage:	73.6	Proposed Structure Heig	ght: 43 FT	Date: 6/8/2022			
ONT-IAC Projec	t Review: n/	/a		CD No.: 2022-012			
Airport Influence	Area:	NT and Chino		PALU No.: n/a			
TI	ne project is	s impacted by the follow	ing ONT ALUCP Compa	tibility Zones:			
Safe	ty	Noise Impact	Airspace Protection	Overflight Notification			
Zone 1 Zone 1A		75+ dB CNEL 70 - 75 dB CNEL	High Terrain Zone FAA Notification Surfaces	Avigation Easement Dedication Recorded Overflight			
Zone 2		65 - 70 dB CNEL	Airspace Obstruction	Notification Real Estate Transaction			
Zone 3		60 - 65 dB CNEL	Surfaces	Disclosure			
Zone 4			Airspace Avigation Easement Area				
Zone 5			Allowable Height: 200 FT +				
	The project	ct is impacted by the fol	lowing Chino ALUCP Sat	fety Zones:			
Zone 1	Zo	ne 2 Zone 3	Zone 4 Zone	25 Zone 6			
Allowable Heig	ght: 130 - 155 F	Γ					
		CONSISTENCY	DETERMINATION				
This proposed Pr	oject is: OExe	empt from the ALUCP Cor	sistent	nditions			
	The proposed project is located within the Airport Influence Area of Ontario International Airport (ONT) and was evaluated and found to be consistent with the policies and criteria of the Airport Land Use Compatibility Plan (ALUCP) for ONT						
set forth within	the 2011 Cali		nd Safety Zone 6, and is consisting Handbook published by the cions				
Airport Planner S	Signature:	Lanur	effic				

AIRPORT LAND USE COMPATIBILITY PLANNING CONSISTENCY DETERMINATION REPORT

CD No.:	2022-012
PALU No.:	

PROJECT CONDITIONS

- 1. The project will need to provide a minimum of 7.36 acres of open land and 10.3 acres of open land has been provided.
- 2. The attached open land exhibit identifies the interior truck yard as an acceptable location for meeting the open land requirements. The area within the truck yard designated for open land shall be remain free of permanent structures and other major obstacles such as walls, large trees or poles (greater than 4 inches in diameter, measured 4 feet above the ground), and overhead wires.
- 3. Project is located within Safety Zone 6 and above ground storage of hazardous materials greater than 6,000 gallons is not allowed.
- 4. The project site is located within an area where 130-155 foot building heights are allowed. Allowable building heights gradually increase from the northeast to the southwest corner of the project site. Given its close proximity to Chino Airport the applicant will be required to file for an FAA Obstruction Evaluation/Airport Airspace Analysis (FAA Form 7460-1) for any temporary construction equipment such as cranes and receive a Determination of No Hazard for any temporary structures/objects that are over 100 feet in height.
- 5. The planting palette will need to include tree species that will not grow to a mature height that would create future hazards to aircraft in flight and shall have a mature height of no more than 100 feet in height.
- 6. Attached is the land use intensity calculation for the proposed building. Future land uses that deviate from what is currently being approved must meet the policies and criteria of the 2011 California Airport Land Use Planning Handbook published by the California Department of Transportation, Division of Aeronautics and receive Planning Department approval prior to issuance of any business license.



Safety Zone Open Land Calculations

Project Site within Safety Zone 6 = 73.6 acres 10% Open Land required = 7.36 acres

Total Open Land Provided = 10.3 acres

1054-041-01 1054-041-02 1054-031-02 1054-261-01 1054-261-02 1054-291-01 1054-291-02

ZONING

IP- INDUSTRIAL PARK

LEGAL DESCRIPTION

THE LAND REFERRED TO HEREIN BELOW IS SITUATED IN THE CITY OF ONTARIO, IN THE COUNTY OF SAN BERNARDINO, STATE OF CALIFORNIA, AND IS DESCRIBED AS FOLLOWS: LOTS 7, 8, 9, 10, 23, 24, 25 AND 26, SECTION 20, TOWNSHIP 2 SOUTH, RANGE 7 WEST, SAN BERNARDINO BASE AND MERIDIAN, ACCORDING TO THE MAP OF SUBDIVISION OF RANCHO SANTA ANA DEL CHINO, AS PER PLAT RECORDED IN BOOK 6 OF MAPS, PAGE 15, RECORDS OF SAID COUNTY.

APPLICANT'S REPRESENTATIVE

EPD SOLUTIONS, INC. 2 PARK PLAZA SUITE 1120 IRVINE, CA 92614 CONTACT: 949-226-1854 EMAIL: NORAH@EPDSOLUTIONS.COM

SITE PLAN GENERAL NOTES

- 1. ALL LIGHTING SHALL CONFORM WITH MUNICIPAL STANDARDS.
- 2. SEE CIVIL AND STRUCTURAL FOR SITE CONCRETE. 3. ALL DIMENSIONS ARE TO THE FACE OF CONCRETE WALL, FACE OF
- 4. REFER TO CIVIL PLANS FOR ALL CONCRETE CURBS, GUTTERS AND SWALES.
- DETAILS ON SHEET AD.1 ARE MINIMUM STANDARDS.
- 5. THE ENTIRE PROJECT SHALL BE PERMANENTLY MAINTAINED WITH AN AUTOMATIC IRRIGATION SYSTEM.
- 6. REFER TO CIVIL DWGS FOR POINT OF CONNECTIONS TO OFF-SITE UTILITIES. CONTRACTOR SHALL VERIFY ACTUAL UTILITY LOCATIONS.
- 7. PROVIDE POSITIVE DRAINAGE AWAY FROM BLDG. REFER TO CIVIL DRAWINGS.
- 8. CONTRACTOR TO REFER TO CIVIL DRAWINGS FOR ALL HORIZONTAL CONTROL DIMENSIONS. SITE PLANS ARE FOR GUIDANCE AND STARTING LAYOUT POINTS.
- 9. REFER TO CIVIL DRAWINGS FOR FINISH GRADE ELEVATIONS. CONCRETE SIDEWALKS TO BE A MINIMUM OF 4" THICK W/ TOOLED JOINTS AT 'O.C. EXPANSION/CONSTRUCTION JOINTS SHALL BE A MAXIMUM 12' EA. WAY. EXPANSION JOINTS TO HAVE COMPRESSIVE EXPANSION
- 11. ALL SIGNAGE SHALL CONFORM WITH THE MUNICIPAL STANDARD.

FILLER MATERIAL OF 1/4". FINISH TO BE A MEDIUM BROOM

- 12. PAINT CURBS AND PROVIDE SIGNS TO INFORM OF FIRE LANES AS REQUIRED BY FIRE DEPARTMENT.
- 13. CONSTRUCTION DOCUMENTS PERTAINING TO THE LANDSCAPE AND IRRIGATION OF THE ENTIRE PROJECT SITE SHALL BE SUBMITTED TO THE BUILDING DEPARTMENT AND APPROVED BY PUBLIC FACILITIES DEVELOPMENT PRIOR TO ISSUANCE OF BUILDING PERMITS.
- 14. PRIOR TO FINAL CITY INSPECTION, THE LANDSCAPE ARCHITECT SHALL SUBMIT A CERTIFICATE OF COMPLETION TO PUBLIC FACILITIES
- 15. SITE PLAN SHALL MEET ALL ENGINEERING AND NPDES REQUIREMENT.
- 16. ALL LANDSCAPE AND IRRIGATION DESIGNS SHALL MEET CURRENT CITY STANDARDS AS LISTED IN GUIDELINES OR AS OBTAINED FROM PUBLIC FACILITIES DEVELOPMENT.
- 17. NOT USED.

DEVELOPMENT.

- 18. ALL VERTICAL MOUNTING POLES OF CHAIN LINK FENCING SHALL BE CAPPED.
- 19. LANDSCAPED AREAS SHALL BE DELINEATED WITH A MINIMUM SIX INCHES (6") HIGH CURB

SITE PLAN GENERAL NOTES

CONCRETE PAVING - RE: CIVIL DRAWINGS THICKNESS STANDARD PARKING STALL

ACCESSIBLE PARKING STALL, 9' X 18 + 5' W ACCESSIBLE AISLE

VAN ACCESSIBLE 12' X 18' + 5' W ACCESSIBLE AISLE

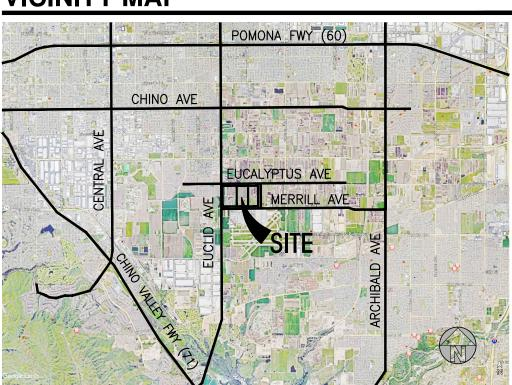
VANPOOL/EV 10% OF PARKING PROVIDED

O- LIGHT STANDARD

CLEAN AIR

30' WIDE FIRE LANE. PROVIDE RED CURBS AND SIGNAGE PER FIRE DEPT REQUIREMENT

VICINITY MAP



PROJECT DATA

	BLDG. 8	BLDG. 9	BLDG 10	BLDG. 11	BLDG. 12	BLDG. 13	TOTAL	
SITE AREA	<u> </u>	<u> </u>	<u> </u>	<u> </u>	<u>DEDO: 12</u>	<u>BEBO. 10</u>	BLDG. 1-8	
in s.f.	175,580	156,115	188,443	742,292	1,114,639	829,590	3,206,659	s.f.
in acres	4.0	3.6	4.3	17.0	25.6	19.0	73.6	ac
BUILDING AREA								
Building Footprint	67,380	61,300	83,110	352,830	530,460	427,160	1,522,240	s.f.
Ground Flr Office	10,000	10,000	10,000	10,000	10,000	10,000	60,000	
Second Flr Office	0	0	0	0	0	0	0	
Warehouse	57,380	51,300	73,110	342,830	520,460	417,160	1,462,240	
TOTAL	67,380	61,300	83,110	352,830	530,460	427,160	1,522,240	s.f.
COVERAGE	38.4%	39.3%	44.1%	47.5%	47.6%	51.5%	47.5%	
BUILDING INT. CLEAR HEIGHT	32'-0"	32'-0"	32'-0"	36'-0"	40'-0"	36'-0"		
ZONING	BP	BP	BP	IG	IG	IG		
AUTO PARKING REQUIRED								
Office <10% GFA - Not required	N/A	N/A	N/A	N/A	N/A	N/A	N/A	
(IG) Office @ Over 10% GFA: 4/1000 s.f.	N/A	N/A	N/A	N/A	N/A	N/A	N/A	
(BP) Office @ Over 10% GFA: 3/1000 s.f.	10	12	5	N/A	N/A	N/A	17	
WH First 20K @ 1/1000	21	22	20	20	20	20	123	
WH Over 20K @ 1/2,000	24	21	31	179	277	220	751	
TOTAL	45	43	51	199	297	240	874	stalls
PARKING PROVIDED								
Standard (9 'x 18')	74	90	87	158	198	174	781	
Accessible Parking(9' x 18')	3	3	3	3	6	3	21	
Accessible Van Parking (12' x 18')	2	2	2	2	4	2	14	
EV Parking (9' x 18')	0	0	0	0	0	0	0	
EV Standard Accessible (9' x 18')	0	0	0	0	0	0	0	
EV Van Accessible (12' x 18')	0	0	0	0	0	0	0	
Clean Air/Van pool (9' x 18')	0	0	0	0	0	0	0	
Total Auto Parking	79	95	92	163	208	179	816	
Trailer (12 'x 55')	3	2	3	70	140	70	288	
Trailer (10 'x 45')	0	0	0	0	0	0	0	
TOTAL	82	97	95	233	348	258	1,113	stalls
Parking Total Difference	37	54	44	34	51	18	239	
LANDSCAPE PROVIDED								
Landscape Area (s.f.)	29,429	20,652	29,868	91,575	112,922	117,480	401,926	
Landscape Percentage	16.8%	13.2%	15.8%	12.3%	10.1%	14.2%	12.5%	
MAXIMUM FLOOR AREA RATIO								
FAR55								
<u>SETBACKS</u>								
Building Euclid - 35'	Lands cape Eucalyptu	us A ve - BP 23'		Eucalyp	tus Ave - BP 23'			
Eucalyptus A ve - 23'	Merril Ave - IG 23	3'						
Merril Ave - 23'	Sultana Ave - 10)'						
Sultana A ve - 10'	Euclid Ave - 35'							
ZONING ORDINANCE FOR CITY								
New specific plan to be determined								

architecture

hpa, inc. 18831 bardeen avenue, - ste. #100 tel: 949 •863 •1770

fax: 949 • 863 • 0851

email: hpa@hparchs.com







Address:

Phone: -



ONTARIO RANCH **BUSINESS PARK** PHASE II BUILDING 8, 9, 10, 11, 12, & 13

CALIFORNIA, ONTARIO



Thienes Engineering

STRUCTURAL MECHANICAL **PLUMBING ELECTRICAL** LANDSCAPE **Hunter Landscape**

FIRE PROTECTION SOILS ENGINEER

MASTER SITE PLAN

17534 Project Number: Drawn by 7/01/21 Date:

Revision:

Sheet:

OFFICIAL USE ONLY

Intensity Calculations for PDEV22-008

CD No. 2022-012

				Load Factors	Sitewide Average Calculations (Zone 6 = 300 P/AC max)	Single Acre SF	Single Acre Intensity Calculations (Zone 6 = 1,200P/AC max)
Proposed Land Use	Land Use SF	Acreage	Safety Zone	ALUCP Load Factor	ALUCP Load Factor	Land Use SF	ALUCP Load Factor
Warehouse	1,462,240		6	1,000	1462	10,000	10
Office	60,000		6	215	279	33,560	156
Totals	1,522,240	73.6			24	l e	16
	Sitewide Av Calculat			Single Acre Calcula			
	24			166	5		
	ation is for Zone 6.			llows a maximum of	300 people. The	proposed projec	t would generate a site
ite Wide Average Calculation in the control of the control of 24 people in the control of the co	e as indicated in the	calculations	above.				
~	e as indicated in the	calculations	above.				



ENGINEERING DEPARTMENT CONDITIONS OF APPROVAL

(Engineering Services Division [Land Development Section and Environmental Section], Traffic & Transportation Division, Ontario Municipal Utilities Company and Broadband Operations & Investment and Revenue Resources Department Conditions incorporated)

□ DEVELOPMENT PLAN □ OTHER	⊠ PARCE		☐ TRACT MAP	
P	ROJECT FILI	E NO. PM-2	0517]
RELATED F	ILE NO(S). PN	MTT22-005,	PDEV22-008	
⊠ OR	RIGINAL 🗌 I	REVISED: _	_//	
CITY PROJECT ENGINEER &	R PHONE NO:	Michael Bhat	anawin, P.E. (909) 395-2130	
CITY PROJECT PLANNER &	PHONE NO:	Alexis Vaughn (909) 395-2416		
DAB MEETING DATE:		May 1, 2023		
PROJECT NAME / DESCRIP	TION:	PM-20517, a Tentative Parcel Map to subdivide 73.6 acres of land into six (6) parcels within the Industrial General land use district of the Ontario Ranch Business Park Specific Plan		
LOCATION:		Northwest corner of Merrill Avenue and Campus Avenue		
APPLICANT:		Real Estate Development Associates, LLC		
REVIEWED BY:		Daysle 4/25/23		
APPROVED BY:		Raymond Le Assistant Cit Khoi Do, P.E City Enginee	ty Engineer 4-25-2 Date	23

Last Revised: 4/25/2023

DAB Date: May 1, 2023



THIS PROJECT SHALL COMPLY WITH THE REQUIREMENTS SET FORTH IN THE GENERAL STANDARD CONDITIONS OF APPROVAL ADOPTED BY THE CITY COUNCIL (RESOLUTION NO. 2017-027) AND THE PROJECT SPECIFIC CONDITIONS OF APPROVAL SPECIFIED HEREIN. ONLY APPLICABLE CONDITIONS OF APPROVAL ARE CHECKED. THE APPLICANT SHALL BE RESPONSIBLE FOR THE COMPLETION OF ALL APPLICABLE CONDITIONS OF APPROVAL PRIOR TO PARCEL MAP APPROVAL, ISSUANCE OF PERMITS AND/OR OCCUPANCY CLEARANCE, AS SPECIFIED IN THIS REPORT.

1	PRIC	R TO PARCEL MAP APPROVAL, APPLICANT SHALL: Check Who Complete	en
\boxtimes	1.01	Dedicate to the City of Ontario, the right-of-way, described below:	
		Merrill Ave to the ultimate north half street right-of-way width of 54 feet along the project frontage	
		B. Eucalyptus Ave to the ultimate south half street right-of-way width of 54 feet along the project frontage	
		C. Campus Ave to the ultimate west half street right-of-way width of 54 feet along the project frontage	
		Property line corner 'cut-back' required at the intersection of:	
		 A. Sultana Ave & Merrill Ave B. Sultana Ave & Eucalyptus Ave C. Campus Ave & Merrill Ave D. Campus Ave & Eucalyptus Ave 	
\boxtimes	1.02	Dedicate to the City of Ontario, the following easement(s):	
		 A. 10 feet wide easement for landscape buffer purposes on the east side of Sultana Ave from the ultimate right-of-way along the project frontage B. 23 feet wide easement for neighborhood edge and trail purposes on the north side of Merrill Ave from the ultimate right-of-way along the project frontage for a 35 feet neighborhood edge C. 23 feet wide easement for neighborhood edge and trail purposes on the south side of Eucalyptus Ave along the project frontage for a 35 feet neighborhood edge D. 23 feet wide easement for neighborhood edge and trail purposes on the west side of Campus Ave along the project frontage for a 35 feet neighborhood edge 	
	1.03	Restrict vehicular access to the site as follows:	
\boxtimes	1.04	Vacate the following street(s) and/or easement(s):	
		A. All interfering on-site easements shall be quitclaimed, vacated, and/or submit non-interference letter from affected owner/utility company.	
	1.05	Submit a copy of a recorded private reciprocal use agreement or easement. The agreement or easement shall ensure, at a minimum, common ingress and egress and joint maintenance of all common access areas and drive aisles.	
	1.06	Provide (original document) Covenants, Conditions and Restrictions (CC&Rs) as applicable to the project and as approved by the City Attorney and the Engineering and Planning Departments, ready for recordation with the County of San Bernardino. The CC&Rs shall provide for, but not be limited to, common ingress and egress, joint maintenance responsibility for all common access improvements, common facilities, parking areas, utilities, median and landscaping improvements and drive approaches, in addition to maintenance requirements established in the Water Quality Management Plan (WQMP), as applicable to the project. The CC&Rs shall also address the maintenance and repair responsibility for public improvements/utilities (sewer, water, storm drain, recycled water, etc.) located within open space/easements. In the event of any maintenance or repair of these facilities, the City shall only restore disturbed areas to current City Standards.	



	1.07	For all development occurring south of the Pomona Freeway (60-Freeway) and within the specified boundary limits (per Boundary Map found at http://tceplumecleanup.com/), the property developer/owner is made aware of the South Archibald Trichloroethylene (TCE) Plume "Disclosure Letter". Property owner may wish to provide this Letter as part of the Real Estate Transfer Disclosure requirements under California Civil Code Section 1102 et seq. This may include notifications in the Covenants, Conditions and Restrictions (CC&Rs) or other documents related to property transfer and disclosures. Additional information on the plume is available from the Santa Ana Regional Water Quality Control Board at http://geotracker.waterboards.ca.gov/profile_report?global_id=T10000004658 .	
	1.08	File an application for Reapportionment of Assessment, together with payment of a reapportionment processing fee, for each existing assessment district listed below. Contact the Financial Services Department at (909) 395-2124 regarding this requirement.	
		(1)	
		(2)	
\boxtimes	1.09	Prepare a fully executed Subdivision Agreement (on City approved format and forms) with accompanying security as required, or complete all public improvements.	
	1.10	Provide a monument bond (i.e. cash deposit) in an amount calculated by the City's approved cost estimate spreadsheet (available for download on the City's website: www.ontarioca.gov) or as specified in writing by the applicant's Registered Engineer or Licensed Land Surveyor of Record and approved by the City Engineer, whichever is greater.	
\boxtimes	1.11	Provide a preliminary title report current to within 30 days.	
	1.12	File an application, together with an initial deposit (if required), to establish a Community Facilities District (CFD) pursuant to the Mello-Roos Community Facilities District Act of 1982. The application and fee shall be submitted a minimum of four (4) months prior to final subdivision map approval, and the CFD shall be established prior to final subdivision map approval or issuance of building permits, whichever occurs first. The CFD shall be established upon the subject property to provide funding for various City services. An annual special tax shall be levied upon each parcel or lot in an amount to be determined. The special tax will be collected along with annual property taxes. The City shall be the sole lead agency in the formation of any CFD. Contact Investment and Revenue Resources at (909) 395-2341 to initiate the CFD application process.	
	1.13	Ontario Ranch Developments:	
		☐ 1) Provide evidence of final cancellation of Williamson Act contracts associated with this tract, prior to approval of any final subdivision map. Cancellation of contracts shall have been approved by the City Council.	
		 2) Provide evidence of sufficient storm water capacity availability equivalents (Certificate of Storm Water Treatment Equivalents). 	
		3) Provide evidence of sufficient water availability equivalents (Certificate of Net MDD Availability).	
\boxtimes	1.14	Other conditions:	
		 A. Provide private easements for utilities, cross lot drainage, blanket emergency access and reciprocal access across all parcels in favor of all parcels (as needed). B. The Parcel Map shall comply with the approved Ontario Ranch Business Park Specific Plan, the Development Agreement and the Conditions of Approval for this Tentative Parcel Map. C. Applicant/developer shall obtain all off-site right-of-way/easements necessary to construct the required public improvements identified within Section 2 of these Conditions of Approval 	



2.	PRIO	R 10 ISSUANCE OF ANY PERMITS, APPLICANT SHALL:	
		NERAL its includes Grading, Building, Demolition and Encroachment)	
\boxtimes	2.01	Record Parcel Map No. 20517 pursuant to the Subdivision Map Act and in accordance with the City of Ontario Municipal Code.	
\boxtimes	2.02	Submit a PDF of the recorded map to the City Engineer's office.	
	2.03	Note that the subject parcel is a recognized parcel in the City of Ontario per	
	2.04	Note that the subject parcel is an 'unrecognized' parcel in the City of Ontario and shall require a Certificate of Compliance to be processed unless a deed is provided confirming the existence of the parcel prior to the date of March 4, 1972.	
	2.05	Apply for a:	
		☐ Certificate of Compliance with a Record of Survey;	
		☐ Lot Line Adjustment (Record a Conforming Deed with the County of San Bernardino within six months of the recordation of the Lot Line Adjustment to conform the new LLA legal description. Submit a copy of the recorded Conforming Deed to the Engineering Department.);	
		☐ Make a Dedication of Easement.	
	2.06	Provide (original document) Covenants, Conditions and Restrictions (CC&R's), as applicable to the project, and as approved by the City Attorney and the Engineering and Planning Departments, ready for recordation with the County of San Bernardino. The CC&R's shall provide for, but not be limited to, common ingress and egress, joint maintenance of all common access improvements, common facilities, parking areas, utilities and drive approaches in addition to maintenance requirements established in the Water Quality Management Plan (WQMP), as applicable to the project.	
	2.07	For all development occurring south of the Pomona Freeway (60-Freeway) and within the specified boundary limits (per Boundary Map found at http://tceplumecleanup.com/), the property developer/owner is made aware of the South Archibald Trichloroethylene (TCE) Plume "Disclosure Letter". Property owner may wish to provide this Letter as part of the Real Estate Transfer Disclosure requirements under California Civil Code Section 1102 et seq. This may include notifications in the Covenants, Conditions and Restrictions (CC&Rs) or other documents related to property transfer and disclosures. Additional information on the plume is available from the Santa Ana Regional Water Quality Control Board at http://geotracker.waterboards.ca.gov/profile_report?global_id=T10000004658 .	
\boxtimes	2.08	Submit a soils/geology report.	

Page 4 of 18 Last Revised 4/25/2023



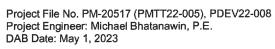
M	2.09	approval of the project from the following agency or agencies:	Ш
		State of California Department of Transportation (Caltrans) – for any improvements encroaching into their right-of-way on Euclid Ave (State Route 83) San Bernardino County Road Department (SBCRD) San Bernardino County Flood Control District (SBCFCD) Federal Emergency Management Agency (FEMA) Cucamonga Valley Water District (CVWD) for sewer/water service United States Army Corps of Engineers (USACE) California Department of Fish & Game Inland Empire Utilities Agency (IEUA) – for recycled water connections at the intersections of Sultana Ave & Eucalyptus Ave and Campus Ave & Eucalyptus Ave Other: San Bernardino County Department of Airports – for any improvements encroaching into their property City of Chino – for any improvements encroaching into their right-of-way	
	2.10	Dedicate to the City of Ontario the right-of-way described below:	
		feet on	
		Property line corner 'cut-back' required at the intersection of	
	2.11	Dedicate to the City of Ontario the following easement(s):	
	2.12	Vacate the following street(s) and/or easement(s):	
		 All interfering on-site easements shall be quitclaimed, vacated, and/or submit non-interference letter from affected owner/utility company. 	
\boxtimes	2.13	Ontario Ranch Developments:	
		☐ 1) Submit a copy of the permit from the San Bernardino County Health Department to the Engineering Department and the Ontario Municipal Utilities Company (OMUC) for the destruction/abandonment of the on-site water well. The well shall be destroyed/abandoned in accordance with the San Bernardino County Health Department guidelines.	
		☐ 2) Make a formal request to the City of Ontario Engineering Department for the proposed temporary use of an existing agricultural water well for purposes other than agriculture, such as grading, dust control, etc. Upon approval, the Applicant shall enter into an agreement with the City of Ontario and pay any applicable fees as set forth by said agreement.	
		☑ 3) Design proposed retaining walls to retain up to a maximum of three (3) feet of earth. In no case shall a wall exceed an overall height of 14 feet.	
	2.14	Submit a security deposit to the Engineering Department to guarantee construction of the public improvements required herein valued at% of the approved construction cost estimate. Security deposit shall be in accordance with the City of Ontario Municipal Code. Security deposit will be eligible for release, in accordance with City procedure, upon completion and acceptance of said public improvements.	
\boxtimes	2.15	The applicant/developer shall submit all necessary survey documents prepared by a Licensed Surveyor registered in the State of California detailing all existing survey monuments in and around the project site. These documents are to be reviewed and approved by the City Survey Office.	

Last Revised 4/25/2023 Page 5 of 18



\boxtimes	2.16	Pay all Development Impact Fees (DIF) to the Building Department. Storm Drain Development Impact Fee, approximately \$3,016,482, shall be paid to the Building Department. Final fee shall be determined based on the approved site plan and the DIF rate at the time of payment.	
	2.17	Other conditions:	

Page 6 of 18 Last Revised 4/25/2023





B. PUBLIC IMPROVEMENTS	
(See attached Exhibit 'A' for plan check submittal requirements.)	

2.18	Code, current Ci	ty standards and spe	ovements in accorda cifications, master pl nts shall include, but	ans and the adopted	specific plan for the
	Improvement	Merrill Ave	Eucalyptus Ave	Sultana Ave	Campus Ave
		New; 42 ft. from C/L (A)	New; 42 ft. from C/L (E)	New; 24 ft. from C/L (G)	New; 42 ft. from C/L (I)
	Curb and	Replace damaged	Replace damaged	Replace damaged	Replace damaged

Curb and Gutter	Replace damaged Remove and replace	Replace damaged Remove and replace	Replace damaged Remove and replace	Replace damaged Remove and replace
AC Pavement	Replacement New; 40 ft. from C/L, including pavm't transitions (A, B)	Replacement New; 40 ft. from C/L along frontage, including pavm't transitions (E, F)	Replacement New; 22 ft. from C/L along frontage, including pavm't transitions (G, H)	Replacement New; 40 ft. from C/L along frontage, including pavm't transitions (I, J)
PCC Pavement (Truck Route Only) (see Sec. 2.F, 2.38F)	New (C) Modify existing	New Modify existing	New Modify existing	New Modify existing
Drive Approach	New Remove and replace	New Remove and replace	New Remove and replace	New Remove and replace
Sidewalk	New (A) Remove and replace	New (E) Remove and replace	New (G) Remove and replace	New (I) Remove and replace
ADA Access Ramp	New Remove and replace	New Remove and replace	New Remove and replace	New Remove and replace
Parkway	Trees (A, D) Landscaping (w/irrigation) (A, D) Neighborhood edge (A, D)	☐ Trees (E) ☐ Landscaping (w/irrigation) (E) ☐ Neighborhood edge (E)	☐ Trees (G) ☐ Landscaping (w/irrigation) (G)	☐ Trees (I) ☐ Landscaping (w/irrigation) (I) ☐ Neighborhood edge (I)
Raised Landscaped Median	New Remove and replace	New Remove and replace	New Remove and replace	New Remove and replace

Last Revised 4/25/2023 Page 7 of 18



Fire Hydrant	New (A) Relocation	New (E) Relocation	New (G) Relocation	New (I) Relocation
Sewer (see Sec. 2.C)	Main Lateral	Main Lateral	Main Lateral	Main Lateral
Water (see Sec. 2.D)	Main Service	Main Service	Main Service	Main Service
Recycled Water (see Sec. 2.E)	Main Service	Main Service	Main Service	Main Service
Traffic Signal System (see Sec. 2.F, 2.38D & E)	New Modify existing at Euclid Ave	New Modify existing at Euclid Ave	New Modify existing	New Modify existing
Traffic Signing and Striping (see Sec. 2.F)	New (A) Modify existing	New (E) Modify existing	New (G) Modify existing	New (I) Modify existing
Street Light (see Sec. 2.F)	New (A) Relocation	New (E) Relocation	New (G) Relocation	New (I) Relocation
Bus Stop Pad or Turn-out (see Sec. 2.F, 2.38H & I)	New Modify existing	New Modify existing	New Modify existing	New Modify existing
Storm Drain (see Sec. 2G)	Main Lateral	Main Lateral	Main Lateral	Main Lateral
Fiber Optics (see Sec. 2K)	Conduit / Appurtenances	Conduit / Appurtenances	Conduit / Appurtenances	Conduit / Appurtenances
Overhead Utilities	Underground Relocate	Underground Relocate	Underground Relocate	Underground Relocate
Removal of Improvements				
Other Improvements				

Last Revised 4/25/2023 Page 8 of 18



Improvement	Euclid Ave
Curb and Gutter	New; ft. from C/L Replace damaged Remove and replace
AC Pavement	Replacement Widen additional feet along frontage, including pavm't transitions
PCC Pavement (Truck Route Only) (see Sec. 2.F, 2.38F)	New Modify existing
Drive Approach	New Remove and replace
Sidewalk	New Remove and replace
ADA Access Ramp	New Remove and replace
Parkway	Trees Landscaping (w/irrigation)
Raised Landscaped Median	New Remove and replace
Fire Hydrant	New / Upgrade Relocation
Sewer (see Sec. 2.C)	Main Lateral
Water (see Sec. 2.D)	Main Service

Last Revised 4/25/2023 Page 9 of 18 DAB Date: May 1, 2023



Recycled Water (see Sec. 2.E)	Main Service
Traffic Signal System (see Sec. 2.F, 2.38D & E)	New Modify existing at Merrill Ave and Eucalyptus Ave
Traffic Signing and Striping (see Sec. 2.F)	New Modify existing
Street Light (see Sec. 2.F)	New / Upgrade Relocation
Bus Stop Pad or Turn-out (see Sec. 2.F)	New Modify existing
Storm Drain (see Sec. 2G)	Main Lateral
Fiber Optics (see Sec. 2K)	Conduit / Appurtenances
Overhead Utilities	Underground Relocate
Removal of Improvements	
Other Improvements	

Specific notes for improvements listed in item no. 2.17, above:

- A. North side from Euclid Ave to Carpenter Ave. Improvements beyond the project frontage are limited to curb, gutter and pavement widening only.
- B. Pavement widening will be required on the south side within the City of Chino. Coordinate with the City on those requirements.
- C. For the following new signalized intersections:
 - i. Sultana Ave & Merrill Ave
 - ii. Campus Ave & Merrill Ave
- D. Parkway improvements will not be required along frontage of County owned parcels (APN: 1054-301-01 and 1054-301-02).
- E. South side from Sultana Ave to Campus Ave
- F. A 14' circulation lane and a 5' paved shoulder are required on the north side
- G. East side from Eucalyptus Ave to Merrill Ave
- H. A 14' circulation lane and a 5' paved shoulder are required on the west side
- I. West side from Eucalyptus Ave to Merrill Ave
- J. A 14' circulation lane and a 5' paved shoulder are required on the east side

Last Revised 4/25/2023 Page 10 of 18



	2.19	Construct a 2" asphalt concrete (AC) grind and overlay on the following street(s):	
	2.20	Reconstruction of the full pavement structural section, per City of Ontario Standard Drawing number 1011, may be required based on the existing pavement condition and final street design. Minimum limits of reconstruction shall be along property frontage, from street centerline to curb/gutter.	
	2.21	Make arrangements with the Cucamonga Valley Water District (CVWD) to provide water service sewer service to the site. This property is within the area served by the CVWD and Applicant shall provide documentation to the City verifying that all required CVWD fees have been paid.	
\boxtimes	2.22	Overhead utilities shall be under-grounded, in accordance with Title 7 of the City's Municipal Code (Ordinance No. 2804 and 2892).	
	2.23	Other conditions:	
	C. SE	WER	
\boxtimes	2.24	A 36 inch sewer main is available for connection by this project in Merrill Ave (Ref: Sewer Drawing Number: \$16634)	
	2.25	Design and construct a sewer main extension. A sewer main is not available for direct connection. The closest main is approximately feet away.	
	2.26	Submit documentation that shows expected peak loading values for modeling the impact of the subject project to the existing sewer system. The project site is within a deficient public sewer system area. Applicant shall be responsible for all costs associated with the preparation of the model. Based on the results of the analysis, Applicant may be required to mitigate the project impact to the deficient public sewer system, including, but not limited to, upgrading of existing sewer main(s), construction of new sewer main(s) or diversion of sewer discharge to another sewer.	
\boxtimes	2.27	Other conditions:	
		See OMUC Conditions of Approval attached.	
	D. WA	ATER CONTROL OF THE C	
	2.28	A 16 inch water main is available for connection by this project in Eucalyptus Ave (Ref: Water Drawing Number: W16783)	
	2.29	Design and construct a water main extension. A water main is not available for direct connection. The closest main is approximately feet away.	
\boxtimes	2.30	Other conditions:	
		See OMUC Conditions of Approval attached.	
	E. RE	CYCLED WATER	
	2.31	A 30 inch recycled water main is available for connection by this project at the intersections of Sultana Ave & Eucalyptus Ave and Campus Ave & Eucalyptus Ave. Please note that this main is owned and maintained by Inland Empire Utilities Agency (IEUA). See COA 2.09.	
	2.32	Design and construct an on-site recycled water system for this project. A recycled water main does exist in the vicinity of this project.	
	2.33	Design and construct an on-site recycled water ready system for this project. A recycled water main does not currently exist in the vicinity of this project, but is planned for the near future. If Applicant would like to connect to this recycled water main when it becomes available, the cost for the connection shall be borne	

Last Revised 4/25/2023 Page 11 of 18 Project Engineer: Michael Bhatanawin, P.E.

DAB Date: May 1, 2023



\boxtimes	2.34	(ER), for the use of recycled water, to the OMUC for review and subsequent submittal to the California Department of Public Health (CDPH) for final approval.		
		Note: The OMUC and the CDPH review and approval process will be approximately three (3) months. Contact the Ontario Municipal Utilities Company at (909) 395-2647 regarding this requirement.		
\boxtimes	2.35	Other conditions:		
		See OMUC Conditions of Approval attached.		
	F. TR	AFFIC / TRANSPORTATION		
	2.36	Submit a focused traffic impact study, prepared and signed by a Traffic/Civil Engineer registered in the State of California. The study shall address, but not be limited to, the following issues as required by the City Engineer: 1. On-site and off-site circulation 2. Traffic level of service (LOS) at 'build-out' and future years		
		Impact at specific intersections as selected by the City Engineer		
\boxtimes	2.37	New traffic signal installations shall be added to Southern California Edison (SCE) customer account number # 2-20-044-3877.		
\boxtimes	2.38	Other conditions:		
		 A. The Applicant/Developer shall be responsible to perform all mitigation measures and operational improvements in accordance with the Ontario Ranch Business Park Specific Plan Traffic Analysis by Urban Crossroads, and to the satisfaction of the City Engineer. B. The Applicant/Developer shall be responsible to design and construct the necessary pavement and striping transitions from existing roadway conditions to the widened roadway portions along all project frontages. Striping improvements shall include the removal existing interim signing and striping beyond the project frontage limits and the installation of ultimate signing and striping necessary to accommodate fully widened street improvements. Provide conceptual layouts with lane widths for the signalized intersections to determine lane alignment between widened and existing roadways. C. Additional R/W shall be provided to accommodate additional left turn and right turn lanes at intersections based on required queue lengths per the Ontario Ranch Business Park Specific Plan Traffic Analysis by Urban Crossroads. Improvements shall include, but not be limited to concrete curb and gutter, sidewalk, LED street lights, landscaped parkways, signing & striping, and necessary pavement transitions. D. The Applicant/Developer shall be responsible to design and construct modifications to the 		

unless precluded by right-of-way limitations.

E. The Applicant/Developer shall be responsible to design and construct traffic signals at the following intersections:

existing traffic signal on Euclid Avenue at Merrill Avenue and Eucalyptus Avenue per the mitigation measures and operational improvements listed in the Ontario Ranch Business Park Traffic Analysis by Urban Crossroads. The traffic signal modification shall address relocation of any equipment including video detection, CCTV, interconnect cable and conduit, emergency vehicle preemption systems, and bicycle detection to the satisfaction of the City Engineer. All new signal equipment shall be installed at its ultimate location.

- i. Merrill Avenue at Campus Avenue
- ii. Merrill Avenue at Sultana Avenue
- iii. Eucalyptus Avenue at Campus Avenue
- iv. Eucalyptus Avenue at Sultana Avenue

The new traffic signal shall include video detection, CCTV, interconnect cable and conduit, emergency vehicle preemption systems and bicycle detection to the satisfaction of the City Engineer. All new signal equipment shall be installed at its ultimate location, unless precluded by right-of-way limitations.

F. Merrill Avenue is designated truck route in the City of Ontario. The Applicant/Developer shall be responsible to design and construct concrete pavement at the following intersections in accordance with City of Ontario Standard Drawing No. 1207:

Last Revised 4/25/2023 Page 12 of 18

Project File No. PM-20517 (PMTT22-005), PDEV22-008

Project Engineer: Michael Bhatanawin, P.E.

DAB Date: May 1, 2023



- i. Merrill Avenue at Campus Avenue
- ii. Merrill Avenue at Sultana Avenue
- G. The Applicant/Developer shall be responsible to design and construct in-fill public street lights and potential new service pedestals along its project frontage on Merrill Avenue, Eucalyptus Avenue, Campus Avenue and Sultana Avenue. Street lighting shall be LED-type and in accordance with City's Approved Material List LED Luminaires. The Applicant/Developer shall also install smart nodes on all new street light fixtures.
- H. The Applicant/Developer shall be responsible to design and construct a bus pad to serve future bus stop on the south side of Eucalyptus Avenue, east of Sultana Avenue. The bus pad shall be designed in accordance with Omnitrans requirements and to the satisfaction of the City Engineer.
- The Applicant/Developer shall be responsible to design and construct a bus pad to serve future bus stop on the north side of Merrill Avenue, west of Campus Avenue. The bus pad shall be designed in accordance with Omnitrans requirements and to the satisfaction of the City Engineer.
- J. All property frontage streets shall be signed as either "No Parking Any Time" or "No Stopping Any Time".
- K. All landscaping, block walls, and other obstructions shall be compatible with the stopping sight distance requirements per City of Ontario Standard Drawing No. 1309.
- L. The Applicant/Developer's engineer-of-record shall meet with City Engineering staff prior to start of signing and striping, traffic signal, and street lighting design, and develop an interim striping plan that includes any necessary pavement transitions in preparation for the plan check stage.

	G. DR	AINAGE / HYDROLOGY	
	2.39	Ainch storm drain main is available to accept flows from this project in (Ref: Storm Drain Drawing Number:)	
\boxtimes	2.40	Submit a hydrology study and drainage analysis, prepared and signed by a Civil Engineer registered in the State of California. The study shall be prepared in accordance with the San Bernardino County Hydrology Manual and City of Ontario standards and guidelines. Additional drainage facilities, including, but not limited to, improvements beyond the project frontage, may be required to be designed and constructed, by Applicant, as a result of the findings of this study.	
	2.41	An adequate drainage facility to accept additional runoff from the site does not currently exist downstream of the project. Design and construct a storm water detention facility on the project site. 100-year post-development peak flow shall be attenuated such that it does not exceed 80% of pre-development peak flows, in accordance with the approved hydrology study and improvement plans.	
	2.42	Submit a copy of a recorded private drainage easement or drainage acceptance agreement to the Engineering Department for the acceptance of any increase to volume and/or concentration of historical drainage flows onto adjacent property, prior to approval of the grading plan for the project.	
	2.43	Comply with the City of Ontario Flood Damage Prevention Ordinance (Ordinance No. 2409). The project site or a portion of the project site is within the Special Flood Hazard Area (SFHA) as indicated on the Flood Insurance Rate Map (FIRM) and is subject to flooding during a 100-year frequency storm. The site plan shall be subject to the provisions of the National Flood Insurance Program.	



\boxtimes	2.44	Other conditions:				
		Design and construct storm drain improvements along the following segments per the Master Plan of Drainage. Pipe sizes shall be based on the final City approved technical studies.				
		 A. 54" RCP on Campus Ave from Eucalyptus Ave to Merrill Ave B. 30" RCP on Sultana Ave from Eucalyptus Ave to Merrill Ave C. 9.5' x 9.5' RCB on Merrill Ave from Euclid Ave to Campus Ave D. Pay an in-lieu fee of \$2,880,450 for the construction of the ultimate storm drain improvements on Euclid Ave south of Merrill Ave E. Design and construct storm drain bleeder line or alternative interim connection at the discretion of the City on Euclid Ave south of Merrill Ave. This shall connect to the storm drain lines on Merrill Ave e/o Euclid Ave and Euclid Ave n/o Merrill Ave. 				
	H. ST	ORM WATER QUALITY / NATIONAL POLLUTANT DISCHARGE AND ELIMINATION SYSTEM (NPDES)				
	2.45	401 Water Quality Certification/404 Permit – Submit a copy of any applicable 401 Certification or 404 Permit for the subject project to the City project engineer. Development that will affect any body of surface water (i.e. lake, creek, open drainage channel, etc.) may require a 401 Water Quality Certification from the California Regional Water Quality Control Board, Santa Ana Region (RWQCB) and a 404 Permit from the United States Army Corps of Engineers (USACE). The groups of water bodies classified in these requirements are perennial (flow year round) and ephemeral (flow during rain conditions, only) and include, but are not limited to, direct connections into San Bernardino County Flood Control District (SBCFCD) channels.				
		If a 401 Certification and/or a 404 Permit are not required, a letter confirming this from Applicant's engineer shall be submitted.				
		Contact information: USACE (Los Angeles District) (213) 452-3414; RWQCB (951) 782-4130.				
	2.46	Submit a Water Quality Management Plan (WQMP). This plan shall be approved by the Engineering Department prior to approval of any grading plan. The WQMP shall be submitted, utilizing the current San Bernardino County Stormwater Program template, available at: http://www.sbcounty.gov/dpw/land/npdes.asp .				
	2.47	Design and construct a Connector Pipe Trash Screen or equivalent Trash Treatment Control Device, per catch basin located within or accepting flows tributary of a Priority Land Use (PLU) area that meets the Full Capture System definition and specifications, and is on the Certified List of the State Water Resources Control Board. The device shall be adequately sized per catch basin and include a deflector screen with vector control access for abatement application, vertical support bars, and removable component to facilitate maintenance and cleaning.				
\boxtimes	2.48	Other conditions:				
		A. Design and a debris separation baffle box or equivalent alternative approved device to satisfy the statewide trash mandate at the intersection of Euclid Ave and Merrill Ave.				
	J. SP	ECIAL DISTRICTS				
	2.49	File an application, together with an initial deposit (if required), to establish a Community Facilities District (CFD) pursuant to the Mello-Roos Community Facilities District Act of 1982. The application and fee shall be submitted a minimum of four (4) months prior to final subdivision map approval, and the CFD shall be established prior to final subdivision map approval or issuance of building permits, whichever occurs first. The CFD shall be established upon the subject property to provide funding for various City services. An annual special tax shall be levied upon each parcel or lot in an amount to be determined. The special tax will be collected along with annual property taxes. The City shall be the sole lead agency in the formation of any CFD. Contact Investment and Revenue Resources at (909) 395-2341 to initiate the CFD application process.				
	2.50	Other conditions:				
	K. FIE	BER OPTIC				
	2.51	A fiber optic line is available for connection by this project in				
		(Ref: Fiber Optic Drawing Number:)				

Last Revised 4/25/2023 Page 14 of 18 Project File No. PM-20517 (PMTT22-005), PDEV22-008 Project Engineer: Michael Bhatanawin, P.E. DAB Date: May 1, 2023



	2.52	Design and construct fiber optic system to provide access to the City's conduit and fiber optic system per the City's Fiber Optic Master Plan. Building entrance conduits shall start from the closest OntarioNet hand hole constructed along the project frontage in the ROW and shatterminate in the main telecommunications room for each building. Conduit infrastructure shatinterconnect with the primary and/or secondary backbone fiber optic conduit system at the neared OntarioNet hand hole. Limits of work are generally located along the project frontages of Merrance, Eucalyptus Ave, Sultana Ave and Campus Ave. Additionally, see Broadband Conditions of Approval attached.	ne all all st ill
\boxtimes	2.53	Refer to the City's Fiber Optic Master Plan for design and layout guidelines. Contact the Broadbar Operations Department at (909) 395-2000, regarding this requirement.	nd 🔲
3.	PRIC	R TO ISSUANCE OF A CERTIFICATE OF OCCUPANCY, APPLICANT SHALL:	
	3.01	Set new monuments in place of any monuments that have been damaged or destroyed as a result of construction of the subject project. Monuments shall be set in accordance with City of Ontario standards and to the satisfaction of the City Engineer.	
\boxtimes	3.02	Complete all requirements for recycled water usage.	
		☑ 1) Procure from the OMUC a copy of the letter of confirmation from the California Department of Public Health (CDPH) that the Engineering Report (ER) has been reviewed and the subject site is approved for the use of recycled water.	
		☑ 2) Obtain clearance from the OMUC confirming completion of recycled water improvements and passing of shutdown tests and cross connection inspection, upon availability/usage of recycled water.	
		☑ 3) Complete education training of on-site personnel in the use of recycled water, in accordance with the ER, upon availability/usage of recycled water.	
	3.03	The applicant/developer shall submit all final survey documents prepared by a Licensed Surveyor registered in the State of California detailing all survey monuments that have been preserved, revised, adjusted or set along with any maps, corner records or Records of Survey needed to comply with these Conditions of Approvals and the latest edition of the California Professional Land Survey Act. These documents are to be reviewed and approved by the City Survey Office.	
	3.04	Ontario Ranch Projects: For developments located at an intersection of any two collector or arterial streets, the applicant/developer shall set a monument if one does not already exist at that intersection. Contact the City Survey office for information on reference benchmarks, acceptable methodology and required submittals.	
\boxtimes	3.05	Confirm payment of all Development Impact Fees (DIF) to the Building Department.	
\boxtimes	3.06	Submit electronic copies (PDF and Auto CAD format) of all approved improvement plans, studies and reports (i.e. hydrology, traffic, WQMP, etc.).	
4.	PRIC	R TO FINAL ACCEPTANCE, APPLICANT SHALL:	
\boxtimes	4.01	Complete all Conditions of Approval listed under Sections 1-3 above.	
\boxtimes	4.02	Pay all outstanding fees pursuant to the City of Ontario Municipal Code, including but not limited to, plan check fees, inspection fees and Development Impact Fees.	

Last Revised 4/25/2023 Page 15 of 18 Project File No. PM-20517 (PMTT22-005), PDEV22-008 Project Engineer: Michael Bhatanawin, P.E. DAB Date: May 1, 2023



\boxtimes	4.03	The applicant/developer shall submit a written request for the City's final acceptance of the project addressed to the City Project Engineer. The request shall include a completed Acceptance and Bond Release Checklist, state that all Conditions of Approval have been completed and shall be signed by the applicant/developer. Upon receipt of the request, review of the request shall be a minimum of 10 business days. Conditions of Approval that are deemed incomplete by the City will cause delays in the acceptance process.	
\boxtimes	4.04	Submit record drawings (PDF) for all public improvements identified within Section 2 of these Conditions of Approval.	

Last Revised 4/25/2023 Page 16 of 18 DAB Date: May 1, 2023



EXHIBIT 'A'

ENGINEERING DEPARTMENT First Plan Check Submittal Checklist

Project Number: PDEV22-008, PMTT22-005 and/or Parcel Map No. 20517

The following items are required to be included with the first plan check submittal:

- 1. A copy of this check list
- 2.

 Payment of fee for Plan Checking
- 3. 🛛 One (1) copy of Engineering Cost Estimate (on City form) with engineer's wet signature and stamp.
- 5. Include a PDF (electronic submittal) of each required improvement plan at every submittal.

- Sour (4) sets of Recycled Water improvement plan (include recycled water demand calculations showing low, average and peak water demand in GPM for the proposed development and proposed water meter size and an exhibit showing the limits of areas being irrigated by each recycled water meter)
- 10. Four (4) sets of Public Sewer improvement plan
- 11. X Five (5) sets of Public Storm Drain improvement plan
- 12. Mark Three (3) sets of Public Street Light improvement plan
- 13. X Three (3) sets of Signing and Striping improvement plan
- 14.

 Three (3) sets of Fiber Optic plan (include Auto CAD electronic submittal)
- 15. Three (3) sets of HOA Landscape improvement plans. Show corner sight line distance per engineering standard drawing 1309.
- 16. Five (5) sets of CFD Landscape improvement plans. Show corner sight line distance per engineering standard drawing 1309.
- 17. A Three (3) sets of Dry Utility plans within public right-of-way (at a minimum the plans must show existing and uitimate right-of-way, curb and gutter, proposed utility location including centerline dimensions, wall to wall clearances between proposed utility and adjacent public line, street work repaired per Standard Drawing No. 1306. Include Auto CAD electronic submittal)
- 18. Three (3) sets of Traffic Signal improvement plan and One (1) copy of Traffic Signal Specifications with modified Special Provisions. Please contact the Traffic Division at (909) 395-2154 to obtain Traffic Signal Specifications.
- 19. A Two (2) copies of Water Quality Management Plan (WQMP), including one (1) copy of the approved Preliminary WQMP (PWQMP).

Project File No. PM-20517 (PMTT22-005), PDEV22-008 Project Engineer: Michael Bhatanawin, P.E. DAB Date: May 1, 2023



20.		One (1) copy of Hydrology/Drainage study
21.	\boxtimes	One (1) copy of Soils/Geology report
22.	\boxtimes	Payment for Final Map/Parcel Map processing fee
23.	\boxtimes	Three (3) copies of Final Parcel Map
24.	\boxtimes	One (1) copy of approved Tentative Map
25.	\boxtimes	One (1) copy of Preliminary Title Report (current within 30 days)
26.	\boxtimes	One (1) copy of Traverse Closure Calculations
27.	size	One (1) set of supporting documents and maps (legible copies): referenced improvement plans (fule), referenced record final maps/parcel maps (full size, 18"x26"), Assessor's Parcel map (full size, x17"), recorded documents such as deeds, lot line adjustments, easements, etc.
28.		Two (2) copies of Engineering Report and an electronic file (include PDF format electronic mittal) for recycled water use
29.		Other:

Page 18 of 18 Last Revised 4/25/2023



CITY OF ONTARIO MEMORANDUM



DATE: April 20, 2023

TO: Michael Bhatanawin, Engineering Department

CC: Alexis Vaughn, Planning Department FROM: Eric Woosley, Utilities Engineering

SUBJECT: DPR#3- Utilities Engineering Condtions of Approval (#9164/9165)

PROJECT NO.: PM-20517 (PMTT22-05)/PDEV22-008

BRIEF DESCRIPTION

A Tentative Parcel Map (TPM 20517) to subdivide 73.6 acres of land into six (6) parcels bordered by Eucalyptus Avenue to the north, Sultana Avenue to the west, Merrill Avenue to the south, and Campus Avenue to the east, and a Development Plan to construct six (6) industrial buildings, within the Industrial and Business Park land use zoning districts of the Ontario Ranch Business Park Specific Plan. Related files: PSPA21-002. APNs: (1054-041-01,02, 1054-031-01,02, 1054-261-01,02, 1054-291-01, & 02).

OMUC UTILITIES ENGINEERING DIVISION CONDITIONS OF APPROVAL

CONDITIONS OF APPROVAL: The Ontario Municipal Utilities Company (OMUC) Utilities Engineering Division recommends this application for approval subject to the Conditions of Approval outlined below and compliance with the City's Design Development Guidelines, Specifications Design Criteria, and City Standards. The Applicant shall be responsible for the compliance with and the completion of all the following applicable Conditions of Approval prior to the following milestones and subject to compliance with City's Design Development Guidelines, Specifications Design Criteria, and City Standards:

 Standard Conditions of Approval: Project shall comply with the requirements as set forth in the Amendment to the Standard Conditions of Approval for New Development Projects adopted by the City Council (Resolution No. 2017-027) on April 18, 2017, or as amended or superseded by Council Resolution; as well as the project-specific conditions/requirements as outlined below.

Prior to Issuance of Any Permits (Grading, Building, Demolition and Encroachment), unless other timeline milestones are specified by individual conditions below, the Applicant Shall:

General Conditions (Section 2.A, Other conditions): The Applicant shall comply with the following:

- Inherited Requirements and Conditions of Approval: This project is subject to all the Requirements and Conditions of Approval of the Ontario Ranch Business Park Specific Plan (PSPA-21-002) and the Development Agreement (DA21-006).
- 3. Final Utilities Systems Map (USM): Submit a Final Utilities Systems Map (USM) as part of the precise grading plan submittal that meets all the City's USM requirements. These requirements include to show and label all existing and proposed utilities (including all appurtenances such as backflow devices, DCDAs, etc.), sizes, points of connection, and any easements. The final utility design shall comply with all Division of Drinking Water (CCR §64572) Separation Requirements. See Utility Systems Map (USM) Requirements document for details.
 - a. The proposed utilities, utility alignments, and Public Rights-of-Way(ROW)/Public Utility Easements (PUE) shown on the Conceptual Utilities Systems Map (CUSM) and other Entitlement documents are not considered final and shall be revised during Final Design to meet all City Design Guidelines, Standards, City Requirements, and all the Conditions of Approval contained in this document.
- 4. Note the following definitions and concepts for Public Utility Improvements and Private Utility Improvements: Public Improvements shall be designed per City Public Design Guidelines and City Standards and constructed through a City

Encroachment Permit; and Private Onsite Improvements shall be designed per Building Code and Plumbing Code and constructed through a City Building Permit.

- a. Public Utility Improvements include the following: water main pipelines and sewer main pipelines; sewer laterals connecting to a Public Sewer Main up to the Cleanout (or Manhole) at PL/ROW; water services and connected appurtenances (Meters/Meter Boxes, Fire Hydrants, Airvacs, Blowoffs, etc.) connecting to a Public Water Main per City Standards; and Fire Services connecting to a Public Water Main from the Main up to the DCDA. Public Water Improvements and Public Sewer Improvements are required to be designed and constructed through Public Improvement Plans with Plan View and Profile View per City Standards, Guidelines, and Requirements.
- b. Private Utility Improvements include the following: onsite water plumbing lines after a Public Meter, or after the Fire DCDA and including the DCDA; Backflow Devices and other Cross-Connection Prevention; onsite sewer upstream of the Public Sewer Lateral, including the Cleanout (or Manhole) at PL/ROW/PUE Edge; Monitoring Manholes and other Wastewater Pretreatment Facilities. Private Onsite Utility Improvements are required to be designed and constructed per Building and Plumbing Plans with: the Backflows, DCDAs, Cleanout (or Manhole) at PL/ROW/PUE Edge, and Monitoring Manholes being designed and constructed through a Precise Grading Plan; and, the other Pretreatment Devices (Grease Interceptor, Sand, Oil Interceptors, etc.) and the connections to the buildings and structures through a building Plumbing Plan.
- 5. <u>Public Utility Easements</u>: Any City of Ontario Public Utilities that will not be installed within the public Right-of-Way (ROW), shall be installed within a Public Utility Easement (PUE) and shall comply with the following requirements (as applicable, these requirements also apply to utilities in Public ROW and Public ROW/PUE combinations):
 - The PUE shall be a minimum of 20 feet wide, centered on the utility main contained within it with 10 feet of PUE on each side of each main;
 - b. The PUE shall be a minimum of 10 feet wide, centered on the utility services/laterals contained within it with 5 feet of PUE on each side of each service/lateral;
 - c. The PUE shall be a minimum of 5 feet behind and 5 feet on each side of a water meter box, and 5 feet on each side of water apparatuses (fire hydrants, blowoffs, airvacs, etc.);
 - d. The PUE shall not contain any storm water improvements (infiltration, detention, retention, bioswale, etc.), landscaping with thick or intrusive root structures, or any permanent structures or overhangs of permanent structures;
 - e. The PUE surface shall be improved and shall be designed to allow vehicle access over and along the full length and width of the utility main by any City maintenance vehicle.
- 6. <u>Existing Groundwater Wells:</u> Existing groundwater wells shall be abandoned per County of San Bernardino and State of California Requirements prior to grading.

Sewer Conditions (Section 2.C): The Applicant shall comply with the following:

- 7. <u>Public Sewer Improvements:</u> Design and construct the following required public sewer mains in accordance with City of Ontario Standards and Design Guidelines and Specifications:
 - a. A 36-inch sewer main on Euclid Avenue between Kimball Avenue and Merrill Avenue; connected to the existing Inland Empire Utilities Agency (IEUA) 60-inch sewer main in Kimball Avenue.
 - b. A 36-inch sewer main on Merrill Avenue between Euclid Avenue and Campus Avenue.
 - c. A 16-inch sewer main on Sultana Avenue between Merrill Avenue and Eucalyptus Avenue; including a stub northerly for a future connection on Sultana Avenue.
 - d. A 16-inch sewer main on Campus Avenue, between Merrill Avenue and Eucalyptus Avenue; including a stub northerly for a future connection on Campus Avenue.
- 8. Sewer Laterals: Per City of Ontario Standard Drawing No. 2003:
 - a. Install a sewer lateral connected to the new 16-inch sewer main in Sultana Avenue for Buildings 8 and 9.
 - b. Install a sewer lateral connected to the new 16-inch sewer main in Sultana Avenue for Building 11.
 - c. Install a sewer lateral connected to the new 16-inch sewer main in Sultana Avenue for Building 12.
 - d. Install a sewer lateral connected to the new 16-inch sewer main in Sultana Avenue for Building 13.

- e. Install a sewer lateral connected to the new 16-inch sewer main in Campus Avenue for Building 10.
- 9. On-Site Sewer System: Each building shall have an onsite monitoring manhole prior to the point of connection with the Public Sewer System designed and constructed per City of Ontario Standard Drawing Nos. 2201 & 2203.

Potable Water Conditions (Section 2.D): The Applicant shall comply with the following:

- 10. <u>Public Water Improvements:</u> Design and construct the following required public potable water mains in accordance with City of Ontario Standards and Design Guidelines and Specifications:
 - a. A 24-inch potable water main on Eucalyptus Avenue between Carpenter Avenue and Grove Avenue; connected to the existing 24-inch potable water main in Eucalyptus Avenue east of Carpenter Avenue.
 - b. A 16-inch potable water main on Eucalyptus Avenue between Grove Avenue and Sultana Avenue; connected to the required 24-inch potable water main on Eucalyptus Avenue.
 - c. A 16-inch potable water main on Merrill Avenue between Carpenter Avenue and Sultana Avenue; connected to the existing 12-inch potable water main in Merrill Avenue east of Carpenter Avenue.
 - d. A 12-inch potable water main on Campus Avenue between Merrill Avenue and Eucalyptus Avenue.
 - e. A 12-inch potable water main on Sultana Avenue between Merrill Avenue and Eucalyptus Avenue.
- 11. <u>Fire Hydrants:</u> Install fire hydrants along all frontages connected to the new respective potable water main per City of Ontario Standards. Fire hydrants connected to potable water mains shall be spaced a maximum of 300 feet apart or per Fire Department Standards/Requirements.
- 12. <u>Fire Service with Fire System Double Check Detector Assembly (DCDA):</u> Per City of Ontario Standard Drawing No. 4208:
 - a. Install two (2) fire services each equipped with a DCDA for Building 8. Install one (1) connected to the new 16-inch water main in Eucalyptus Avenue, and one (1) connected to the new 12-inch water main in Sultana Avenue. The on-site fire system downstream of the DCDAs shall be designed as a looped fire system.
 - b. Install two (2) fire services each equipped with a DCDA for Building 9, both connected to the new 16-inch water main in Eucalyptus Avenue. The on-site fire system downstream of the DCDAs shall be designed as a looped fire system.
 - c. Install two (2) fire services each equipped with a DCDA for Building 10. Install one (1) connected to the new 16-inch water main in Eucalyptus Avenue, and one (1) connected to the new 12-inch water main in Campus Avenue. The on-site fire system downstream of the DCDAs shall be designed as a looped fire system.
 - d. Install two (2) fire services each equipped with a DCDA for Building 11. Install one (1) connected to the new 12-inch water main in Sultana Avenue, and one (1) connected to the new 12-inch water main in Campus Avenue. The on-site fire system downstream of the DCDAs shall be designed as a looped fire system.
 - e. Install two (2) fire services each equipped with a DCDA for Building 12. Install one (1) connected to the new 12-inch water main in Sultana Avenue, and one (1) connected to the new 12-inch water main in Campus Avenue. The on-site fire system downstream of the DCDAs shall be designed as a looped fire system.
 - f. Install two (2) fire services each equipped with a DCDA for Building 13. Install one (1) connected to the new 12-inch water main in Sultana Avenue, and one (1) connected to the new 12-inch water main in Campus Avenue. The on-site fire system downstream of the DCDAs shall be designed as a looped fire system.
- 13. <u>Water Service with Meter and Backflow Prevention Assembly Reduced Pressure Device:</u> Install a water service and meter connected to the respective potable water main per City of Ontario Standards. The water service shall be equipped with a backflow prevention device. The water meter shall be located within the ROW:
 - a. Buildings 8, 9, & 10 shall connect separately to the new 16-inch potable water main in Eucalyptus Avenue.
 - b. Buildings 11, 12, & 13 shall connect separately to the new 12-inch potable water main in Sultana Avenue.
- 14. <u>Phase 2 Water Improvements:</u> Phase 2 Water Improvement payments shall be made by the Owner as described in the Development Agreement (DA21-006).

Recycled Water Conditions (Section 2.E): The Applicant shall comply with the following:

- 15. <u>Public Recycled Water Improvements:</u> Design and construct the following required public recycled water mains in accordance with City of Ontario Standards and Design Guidelines and Specifications:
 - a. An 8-inch recycled water main on Sultana Avenue between Merrill Avenue and Eucalyptus Avenue; connected to the existing 30-inch IEUA recycled water main in Eucalyptus Avenue.
 - b. An 8-inch recycled water main on Merrill Avenue between Sultana Avenue and Campus Avenue.
 - An 8-inch recycled water main on Campus Avenue between Merrill Avenue and Eucalyptus Avenue;
 connected to the existing 30-inch IEUA recycled water main in Eucalyptus Avenue.
- 16. <u>City Ordinance 2689</u>: This development shall comply with City Ordinance 2689 and make use of recycled water for all approved uses, including but not limited to landscaping irrigation. This includes:
 - a. Separate recycled water irrigation service and meter for each building's private landscape areas.
 - b. Separate recycled water irrigation services for the city-maintained neighborhood edges and medians.
- 17. Recycled Water Irrigation Service and Meter: Install a separate recycled water irrigation service with a meter for each building connected to the respective recycled water main per City of Ontario Standards. The irrigation meter shall be located within the ROW:
 - a. Building 8 shall connect separately to the new 8-inch recycled water main in Sultana Avenue.
 - b. Building 9 shall connect separately to the existing 30-inch IEUA recycled water main in Eucalyptus Avenue.
 - c. Buildings 10 through 13 shall connect separately to the new 8-inch recycled water main in Campus Avenue.
 - d. Two (2) separate connections shall be made for the city-maintained neighborhood edges. One (1) irrigation service shall be connected to the new 8-inch recycled water main in Merrill Avenue along the frontage of Building 13, and one (1) irrigation service shall be connected to the new 8-inch recycled water main in Campus Avenue along the frontage of Building 10.
- 18. <u>Engineering Report:</u> Submit one (1) electronic copy, in PDF format, of the Engineering Report (ER), for the use of recycled water, to the OMUC for review and subsequent submittal to the California Department of Public Health (CDPH) for final approval. Note: The OMUC and the CDPH review and approval process will be approximately three (3) months. Contact the Ontario Municipal Utilities Company regarding this requirement.

Recycled Water Conditions (Section 3): The Applicant shall comply with the following:

- 19. Recycled Water Requirements: Complete all requirements for recycled water usage.
 - a. Procure from the OMUC a copy of the letter of confirmation from the California Department of Public Health (CDPH) that the Engineering Report (ER) has been reviewed and the subject site is approved for the use of recycled water.
 - b. Obtain clearance from the OMUC confirming completion of recycled water improvements and passing of shutdown tests and cross connection inspection, upon availability/usage of recycled water.
 - c. Complete education training of on-site personnel in the use of recycled water, in accordance with the ER, upon availability/usage of recycled water.

CITY OF ONTARIO BROADBAND OPERATIONS

CONDITIONS C	F APPROVAL
Sign	Off /
(dunevan (all

	3	03 Ea	ast "B'	" Street, Ontario, CA 91764	Broadband Oper	ations	3/08/22
Revie	wer's l	Name				Phone	
Car	ner	on C	hadw	rick		909-39	5-2090
File #	Р	DEV	22-00	8		Project Engi	neer:
Project Sent t		e and L	ocation:				
	PI	an de	oes ac	dequately address the department	al concerns at this time.	No Com	ments.
\boxtimes	PI	an do	oes ac	dequately address the department	al concerns at this time.	Report b	elow.
				t adequately address the departm prior to scheduling for Develor			contained below
Red for Pro		CON	DITIOI	NS OF APPROVAL -			
	1. Project shall be designed and constructed to provide access to the City's conduit and fiber oping per the City's Fiber Optic Master Plan. Building entrance conduits shall start from the closest hand hole in the Right-of-Way (ROW) and shall terminate in the main telecommunications room building. Conduit infrastructure shall interconnect with the primary and/or secondary backbon optic conduit system at the nearest OntarioNet hand hole.					the closest OntarioNet lications room for each	
	2. Contractor is responsible for locating and connecting conduit to existing OntarioNet hand holes on adjacent properties within a reasonable distance. There should be no "Gaps" in conduit between the contractor's development and the adjacent property. OntarioNet hand holes are typically located in the ROW at the extreme edge of a property.						
	3. Where a joint telcom or street light street crossing is required, include (2) 2" hdpe sdr-11 conduits or (14" schedule 80 conduit sleeve. Terminate the street crossing conduit(s) in a new HH-3/22 ontarionet hand hole in the right of way						HH-3/22 ontarionet `´
D	☐ 4. The City requires a public utility easement for fiber optics on all private aisles/alley ways.						•
۵	5. Hand holes - Design and install OntarioNet fiber optic hand hole HH-2 (17x30x24), HH-2A (24x36x30) HH-3 (30x48x36) and/or HH-4 (36x60x36) as needed. Respectively Newbasis Part # PCA-173024-90116, PCA-243630-90064, PCA-304836-90244 and PCA-366036-90146 per City Standard 1316. Conduits sweeping into hand holes shall enter in flush with the cut-out mouse holes aligned parallel to the bottom of the box and come in perpendicular to the wall of the box. Conduits shall not enter at any angle other than parallel. Provide 5 foot minimum clearance from existing/proposed utilities. All hand						

holes will have ¼-inch galvanized wire between the hand holes and the gravel it is placed on.

ROW Conduit -- Design and install fiber optic conduit at a minimum depth of 36-inch. Trenching shall be

per City Standard 1306. Install (1) 2-inch HDPE SDR-11 (Smoothwall) roll pipe (Orange) duct and (1) 2inch HDPE SDR-11 (Smoothwall) roll pipe (Orange with Black Stripe) duct. Conduit(s) between ROW hand holes and hand holes on private property shall be 2-inch HDPE SDR-11 (Smoothwall) roll pipe

Building Entrance (Single Family) - Design and install 0.75-inch HDPE SDR-11 (Smoothwall) roll pipe

(Orange) duct from hand holes on property or hand holes in the ROW. Consult City's Fiber Team for

X

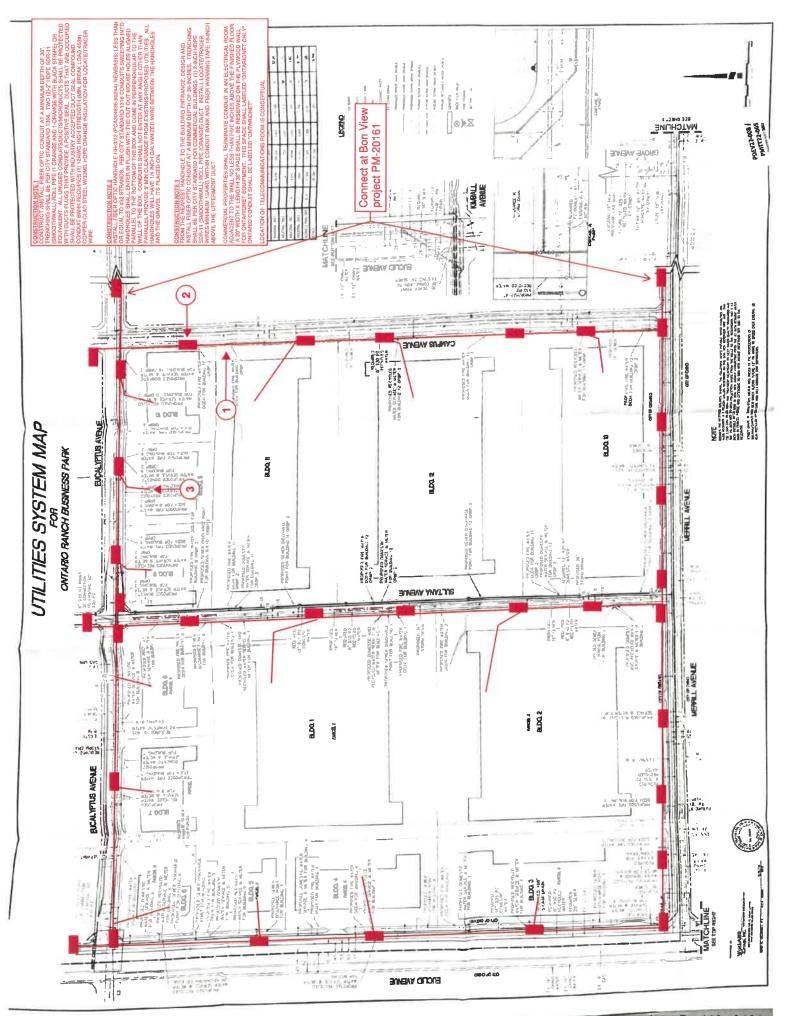
7.

(Orange) duct.

design assistance.

Req'd for Project	CONDITIONS OF APPROVAL -						
\boxtimes	9.	Multi-family and commercial properties shall terminate conduit in an electrical room adjacent to the wall no less than five inches above the finished floor. A 20" width X length 36" space shall be reserved on the plywood wall for OntarioNet equipment. This space shall labeled "OntarioNet Only". Ontario Conduit shall be labeled "OntarioNet"					
\boxtimes		A minimum 1.5-inch joint use telecommunications conduit with pull-rope from the multi-family or commercial building communal telecomm/electrical room/closet to each multi-family or commercial building unit shall be installed. See Structured Wiring Checklist on City's website for additional details.					
		Warning Tape - Contractor shall supply and install an approved non-detectable warning tape 18-inch above the uppermost conduit when backfilling trenches, pits or excavations greater than 10' in length. Warning Tape shall be non-detectable, Orange in color, 4-inch minimum width, 4 mil, 500% minimum elongation, with bold printed black letters "CAUTION - BURIED FIBER OPTIC CABLE BELOW" printed in bold black lettering no less than 2-inch high.					
		All hand holes, conduits, conduit banks, materials and installations are per the City's Fiber Optic Master Plan and City Fiber Optic Cable and Duct Standards. All hand holes, conduits and ducts shall be placed in the public right of way.					
		All unused conduits/ducts/microducts shall be protected with duct plugs that provide a positive seal. Ducts that are occupied shall be protected with industry accepted duct seal compound.					
	14.	Locate/Tracer Wire - Conduit bank requires (1) 12AWG high strength (minimum break load 452#) copper-clad steel with 30mil HDPE orange insulation for locate/tracer wire. Contact City's Fiber Team for tracer wire specifications and see note 8.					
	15.	Developer to install 3 inch SCE conduit stub for future City fiber optic meter pedestal within an 8-foot wide, 5-foot deep reserved area for City fiber optic network cabinet. A 3-foot clearance must be maintained around the cabinet and the meter. HH4 shall be placed near the reserved area for cable entrance to network cabinet. The pedestal and network cabinet will be supplied and installed by the City. The service submittal to SCE will be coordinated by the City.					
\boxtimes	16.	Multi-family dwellings are considered commercial property.					
\boxtimes	17.	Refer to the In-tract Fiber Network Design guideline on the City's website for additional in-tract conduit guidelines.					
	18.	Please contact City's Fiber Team at OntarioNet@ontarioca.gov for conduit design assistance.					
\boxtimes	19.	For additional information please refer to the City's Fiber Optic Master Plan.					
	20.	Please see attached corrections.					
\boxtimes	21.	Please provide plans in digital format (PDF) on future revisions.					

Page | 2 Rev. 1/30/2020 4:51 PM





CITY OF ONTARIO MEMORANDUM

TO: Alexis Vaughn, Assistant Planner

FROM: Tony Galban, Police Department

DATE: March 8, 2022

SUBJECT: PDEV22-008 A DEVELOPMENT PLAN TO CONSTRUCT SIX

INDUSTRIAL BUILDINGS TOTALING 1,522,240 SQUARE FEET, LOCATED AT THE SOUTHWEST CORNER OF MERRILL AVENUE

AND CAMPUS AVENUE.

The "Standard Conditions of Approval" contained in Resolution No. 2017-027 apply. The applicant shall read and be thoroughly familiar with these conditions, including, but not limited to, the requirements below.

- Required lighting for all walkways, driveways, doorways, parking lots, hallways and other
 areas used by the public shall be provided. Lights shall operate via photosensor.
 Photometrics shall be provided to the Police Department and include the types of fixtures
 proposed and demonstrate that such fixtures meet the vandal-resistant requirement.
 Planned landscaping shall not obstruct lighting.
- Rooftop addresses shall be installed on the buildings as stated in the Standard Conditions. The numbers shall be at a minimum 6 feet tall and 2 foot wide, in reflective white paint on a flat black background, and oriented with the bottom of the numbers towards the addressed street. Associated letters shall also be included.
- The Applicant shall comply with construction site security requirements as stated in the Standard Conditions.

The Applicant is invited to contact Officer Tony Galban at (909) 408-1006 with any questions or concerns regarding these conditions.



CITY OF ONTARIO MEMORANDUM

TO: Alexis Vaughn, Assistant Planner

Planning Department

FROM: Paul Ehrman, Sr. Deputy Fire Chief/Fire Marshal

Fire Department

DATE: March 10, 2022

SUBJECT: PDEV22-008 - A Development Plan to construct six (6) industrial buildings

totaling 1,522,240 square feet on 73.6 acres of land located at the southwest corner of Merrill Avenue and Campus Avenue, within the Industrial General land use district of the Ontario Ranch Business Park Specific Plan (APNs: 1054-041-01, 02,031-01, 02, 261-01, 02, 291-01, 02.) Related File:

PMTT22-005.

☐ The plan <u>does</u> adequately address Fire Department requirements at this time.

⊠ Standard Conditions of Approval apply, as stated below.

SITE AND BUILDING FEATURES:

A. 2019 CBC Type of Construction: 6 Buildings

B. Type of Roof Materials: Panelized

C. Ground Floor Area(s): Varies

D. Number of Stories: 1

E. Total Square Footage: Varies

F. 2019 CBC Occupancy Classification(s): S

CONDITIONS OF APPROVAL:

1.0 GENERAL

2.0 FIRE DEPARTMENT ACCESS

- ≥ 2.1 Fire Department vehicle access roadways shall be provided to within 150 ft. of all portions of the exterior walls of the first story of any building, unless specifically approved. Roadways shall be paved with an all-weather surface and shall be a minimum of twenty-four (24) ft. wide. See Standard #B-004.

- ∑ 2.6 Security gates or other barriers on fire access roadways shall be provided with a Knox brand key switch or padlock to allow Fire Department access. See <u>Standards #B-003</u>, <u>B-004</u> and <u>H-001</u>.

3.0 WATER SUPPLY

- ⊠ 3.3 Buildings that exceed 100,000 square feet in floor area shall provide an onsite looped fire protection water line around the building(s.) The loops shall be required to have two or more points of connection from a public circulating water main.

4.0 FIRE PROTECTION SYSTEMS

- ☑ 4.2 Underground fire mains which cross property lines shall be provided with CC & R, easements, or reciprocating agreements, and shall be recorded on the titles of affected properties, and copies of same shall be provided at the time of fire department plan check. The shared use of private fire mains or fire pumps is allowable only between immediately adjacent properties and shall not cross any public street.
- □ 4.3 An automatic fire sprinkler system is required. The system design shall be in accordance with National Fire Protection Association (NFPA) Standard 13. All new fire sprinkler systems, except those in single family dwellings, which contain twenty (20) sprinkler heads or more shall be monitored by an approved listed supervising station. An application along with detailed plans shall be submitted, and a construction permit shall be issued by the Fire Department, prior to any work being done.

✓ 4.7 Portable fire extinguishers are required to be installed prior to occupancy per <u>Standard #C-001</u>. Please contact the Fire Prevention Bureau to determine the exact number, type and placement required.

5.0 BUILDING CONSTRUCTION FEATURES

- ∑ 5.1 The developer/general contractor is to be responsible for reasonable periodic cleanup of the development during construction to avoid hazardous accumulations of combustible trash and debris both on and off the site.

- ∑ 5.7 Placards shall be installed in acceptable locations on buildings that store, use or handle hazardous materials in excess of the quantities specified in the CFC. Placards shall meet the requirements of National Fire Protection Association (NFPA) Standard 704.

6.0 OTHER SPECIAL USES



DEVELOPMENT ADVISORY BOARD DECISION

May 1, 2023

303 East B Street, Ontario, California 91764 Phone: 909.395.2036 / Fax: 909.395.2420

DECISION NO.: [insert #]

FILE NO.: PMTT22-021 (TTM 20536)

DESCRIPTION: A public hearing to consider an Addendum to the Countryside Specific Plan Environmental Impact Report (State Clearinghouse No. 200407100) certified by the City Council on April 18, 2006, for Tentative Tract Map No. 20536, subdividing 23.2 acres of land for condominium purposes, into 141 numbered lots and 27 lettered lots to facilitate the development of 265 dwellings, located approximately 875 feet south of the intersection of Riverside Drive and Archibald Avenue, within the Planning Area 1 Neighborhood 2 of the Countryside Specific Plan. (APNs: 0218-111-60 and 0218-111-61); submitted by RB Ontario LLC. Planning Commission action is required.

PART 1: BACKGROUND & ANALYSIS

RB ONTARIO LLC, (herein after referred to as "Applicant") has filed an application requesting approval of Tentative Tract Map No. 20536, File No. PMTT22-021, as described in the subject of this Decision (herein after referred to as "Application" or "Project").

PROJECT SETTING: The Project site is comprised of 23.2 acres of land located approximately 875 feet south of the intersection of Riverside Drive and Archibald Avenue, and is depicted in Exhibit A: Project Location Map, attached. Existing land uses, Policy Plan (general plan) and zoning designations, and specific plan land uses on and surrounding the project site are as follows:

	Existing Land Use	Policy Plan Zoning Land Use Designation Designation		Specific Plan Land Use Designation
Site:	Agriculture	Medium Density Residential (MDR; 11.1 – 25.0 du/ac); Low Medium Density Residential (LMDR; 5.1 – 11.0 du/ac)	Countryside Specific Plan (Planning Area 1)	Neighborhood 2 [RD-6,000]
North:	Multiple Family Residential	Medium Density Residential (MDR; 11.1 – 25.0 du/ac)	MDR-18 (Medium Density Residential - 11.1 – 18.0 du/ac)	N/A

	Existing Land Use	Policy Plan Land Use Designation	Zoning Designation	Specific Plan Land Use Designation	
South:	Single Family Residential, Agriculture	Low Density Residential (LDR; 2.1 – 5.0 du/ac)	Countryside Specific Plan (Planning Area 2)	Neighborhood 4 [RD-5,000]	
East:	Multiple Family Residential	Medium Density Residential (MDR; 11.1 – 25.0 du/ac)	MDR-18 (Medium Density Residential - 11.1 – 18.0 du/ac)	N/A	
West:	Single Family Residential, Recreation	Low Density Residential (LDR; 2.1 – 5.0 du/ac)	Countryside Specific Plan (Planning Area 1)	Neighborhood 1 [RD-5,500]	

PROJECT DESCRIPTION:

The Project analyzed under the Addendum to Countryside Specific Plan Environmental Impact Report (State Clearinghouse No. 2004071001, certified by the City Council on April 18, 2006) ("Certified EIR") consists of subdividing the Project site for condominium purposes and includes 141 numbered lots, 27 lettered lots, onsite and offsite improvements such as private streets, private drives, sidewalks, landscaping, utilities infrastructure and utilities connections.

The Application is a project pursuant to the California Environmental Quality Act (Public Resources Code Section 21000 et seq.) ("CEQA") and an Addendum has been prepared to determine possible environmental impacts. Although the proposed Project could have a significant effect on the environment, because all potentially significant effects have been analyzed adequately in an earlier Certified EIR, and have been avoided or mitigated pursuant to that earlier Certified EIR, including revisions or mitigation measures that are imposed on the proposed Project, nothing further is required. The Project will introduce no new significant environmental impacts beyond those previously analyzed in the Certified EIR, and all mitigation measures previously adopted by the Environmental Impact Report, are a condition of project approval and are incorporated in the Addendum (see Attachment A – Addendum, attached).

PART 2: RECITALS

WHEREAS, the Countryside Specific Plan Environmental Impact Report (State Clearinghouse No. 2004071001) was certified on April 18, 2006, (hereinafter referred to as "Certified EIR"), in which development and use of the Project site was discussed; and

WHEREAS, the Planning Director of the City of Ontario has prepared and approved for attachment to the certified Environmental Impact Report, an Addendum to the Certified EIR (hereinafter referred to as "EIR Addendum") in accordance with the requirements of the California Environmental Quality Act of 1970, together with State and

local guidelines implementing said Act, all as amended to date (collectively referred to as "CEQA"); and

WHEREAS, the EIR Addendum concluded that implementation of the Project could result in a number of significant effects on the environment that were previously analyzed in the Certified EIR, and that the Certified EIR identified mitigation measures that would reduce each of those significant effects to a less-than-significant level; and

WHEREAS, pursuant to State CEQA Guidelines Section 15164(a), a lead agency shall prepare an addendum to a previously certified EIR if some changes or additions are necessary to a project, but the preparation of a subsequent or supplemental EIR is not required; and

WHEREAS, the City determined that none of the conditions requiring preparation of a subsequent or supplemental EIR would occur from the Project, and that preparation of an Addendum to the Certified EIR was appropriate; and

WHEREAS, the City of Ontario is the lead agency on the Project, and the Development Advisory Board (hereinafter referred to as "DAB") is the recommending authority for the requested approval to construct and otherwise undertake the Project; and

WHEREAS, the DAB has reviewed and considered the EIR Addendum and related documents for the Project, and intends to take actions on the Project in compliance with CEQA and state and local guidelines implementing CEQA; and

WHEREAS, the EIR Addendum and related documents are on file in the City of Ontario Planning Department, located at 303 East B Street, Ontario, CA 91764, and are available for inspection by any interested person at that location and are, by this reference, incorporated into this Resolution as if fully set forth herein; and

WHEREAS, City of Ontario Development Code Table 2.02-1 (Review Matrix) grants the DAB the responsibility and authority to review and act, or make recommendation to the Planning Commission on the subject Application; and

WHEREAS, City of Ontario Development Code Division 2.03 (Public Hearings) prescribes the manner in which the public notification of environmental actions shall be provided and hearing procedures to be followed, and all such notifications and procedures have been accomplished pursuant to Development Code requirements; and

WHEREAS, approval of this Project is contingent upon the City Council approving a Specific Plan Amendment (File No. PSPA22-002), Development Agreement (File No. PDA22-005) and an EIR Addendum to the Countryside Specific Plan Environmental Impact Report (State Clearinghouse No. SCH# 2004071001), which was certified on April 18, 2006; and

WHEREAS, on May 1, 2023, the DAB of the City of Ontario conducted a hearing on the Project, and concluded said hearing on that date; and

WHEREAS, all legal prerequisites to the hearing and adoption of this Decision have occurred.

PART 3: THE DECISION

NOW, THEREFORE, IT IS HEREBY FOUND, DETERMINED AND DECIDED by the Development Advisory Board of the City of Ontario as follows:

<u>SECTION 1</u>: <u>Environmental Determination and Findings</u>. As the recommending body for the Project, the DAB has reviewed and considered the information contained in the Addendum, the initial study, and the administrative record for the Project, including all written and oral evidence provided during the comment period. Based upon the facts and information contained in the Addendum, the initial study, and the administrative record, including all written and oral evidence presented to the DAB, the DAB finds as follows:

- (1) The environmental impacts of the Project were reviewed in conjunction with an Addendum to Countryside Specific Plan Environmental Impact Report (State Clearinghouse No. 2004071001), certified by the Ontario City Council on April 18, 2006, in conjunction with File No. PSP04-001; and
- (2) The EIR Addendum and administrative record have been completed in compliance with CEQA, the State CEQA Guidelines, and the City of Ontario Local CEQA Guidelines; and
- (3) The City's "Guidelines for the Implementation of the California Environmental Quality Act (CEQA)" provide for the use of a single environmental assessment in situations where the impacts of subsequent projects are adequately analyzed. This Application introduces no new significant environmental impacts; and
- (4) All previously adopted mitigation measures shall be a condition of project approval, as they are applicable to the Project, and are incorporated herein by this reference; and
- (5) The EIR Addendum contains a complete and accurate reporting of the environmental impacts associated with the Project, and reflects the independent judgment of the Planning Commission; and
- (6) There is no substantial evidence in the administrative record supporting a fair argument that the Project may result in significant environmental impacts.

- <u>SECTION 2</u>: <u>Subsequent or Supplemental Environmental Review Not Required.</u> Based on the EIR Addendum, all related information presented to the DAB, and the specific findings set forth in Section 1, above, the DAB finds that the preparation of a subsequent or supplemental Certified EIR is not required for the Project, as the Project:
- (1) Does not constitute substantial changes to the Certified EIR that will require major revisions to the Certified EIR due to the involvement of new significant environmental effects or a substantial increase in the severity of previously identified significant effects; and
- (2) Does not constitute substantial changes with respect to the circumstances under which the Certified EIR was prepared, that will require major revisions to the Certified EIR due to the involvement of new significant environmental effects or a substantial increase in the severity of the previously identified significant effects; and
- (3) Does not contain new information of substantial importance that was not known and could not have been known with the exercise of reasonable diligence at the time the Certified EIR was certified/adopted, that shows any of the following:
- (a) The Project will have one or more significant effects not discussed in the Certified EIR; or
- (b) Significant effects previously examined will be substantially more severe than shown in the Certified EIR; or
- (c) Mitigation measures or alternatives previously found not to be feasible would in fact be feasible and would substantially reduce one or more significant effects of the Project, but the City declined to adopt such measures; or
- (d) Mitigation measures or alternatives considerably different from those analyzed in the Certified EIR would substantially reduce one or more significant effects on the environment, but which the City declined to adopt.
- SECTION 3: Housing Element Compliance. Pursuant to the requirements of California Government Code Chapter 3, Article 10.6, commencing with Section 65580, as the recommending body for the Project, the DAB finds that based on the facts and information contained in the Application and supporting documentation, at the time of Project implementation, the Project is consistent with the Housing Element of the Policy Plan (General Plan) component of The Ontario Plan, as the Project site is not one of the properties in the Housing Element Sites contained in Tables B-1 and B-2 (Housing Element Sites Inventory) of the Housing Element Technical Report.
- <u>SECTION 4</u>: <u>Airport Land Use Compatibility Plan ("ALUCP") Compliance</u>. The California State Aeronautics Act (Public Utilities Code Section 21670 et seq.) requires that an Airport Land Use Compatibility Plan be prepared for all public use airports in the State;

and requires that local land use plans and individual development proposals must be consistent with the policies set forth in the adopted Airport Land Use Compatibility Plan.

(1) On April 19, 2011, the City Council of the City of Ontario approved and adopted the ONT ALUCP, establishing the Airport Influence Area for Ontario International Airport, which encompasses lands within parts of San Bernardino, Riverside, and Los Angeles Counties, and limits future land uses and development within the Airport Influence Area, as they relate to noise, safety, airspace protection, and overflight impacts of current and future airport activity. As the recommending body for the Project, the DAB has reviewed and considered the facts and information contained in the Application and supporting documentation against the ONT ALUCP compatibility factors, including [1] Safety Criteria (ONT ALUCP Table 2-2) and Safety Zones (ONT ALUCP Map 2-2), [2] Noise Criteria (ONT ALUCP Table 2-3) and Noise Impact Zones (ONT ALUCP Map 2-3), [3] Airspace protection Zones (ONT ALUCP Map 2-4), and [4] Overflight Notification Zones (ONT ALUCP Map 2-5). As a result, the DAB, therefore, finds and determines that the Project, when implemented in conjunction with the conditions of approval, will be consistent with the policies and criteria set forth within the ONT ALUCP.

SECTION 5: Development Advisory Board Action. The DAB does hereby find that based upon the entire record of proceedings before it, and all information received, that there is no substantial evidence that the Project will constitute substantial changes to the Certified EIR, and does hereby recommend the Planning Commission APPROVE the adoption of the EIR Addendum to the Certified EIR, included as Attachment 1 of this Decision.

<u>SECTION 6</u>: <u>Indemnification</u>. The Applicant shall agree to defend, indemnify and hold harmless, the City of Ontario or its agents, officers, and employees from any claim, action or proceeding against the City of Ontario or its agents, officers or employees to attack, set aside, void or annul this approval. The City of Ontario shall promptly notify the applicant of any such claim, action or proceeding, and the City of Ontario shall cooperate fully in the defense.

<u>SECTION 7</u>: <u>Custodian of Records</u>. The documents and materials that constitute the record of proceedings on which these findings have been based are located at the City of Ontario City Hall, 303 East "B" Street, Ontario, California 91764. The custodian for these records is the City Clerk of the City of Ontario. The records are available for inspection by any interested person, upon request.

APPROVED AND ADOPTED this 1st day of May 2023.

Development Advisory Board Chairman

Exhibit A: PROJECT LOCATION MAP



Development Advisory Board Decision File No. PMTT22-021 (TTM 20536) May 1, 2023

Attachment A—Addendum to the Countryside Specific Plan Environmental Impact Report

(EIR Addendum follows this page)



Supplemental Environmental Checklist

303 East B Street, Ontario, California 91764 Phone: 909.395.2036 / Fax: 909.395.2420

- 1. Project Title/File No.: Barth Farms/PMTT22-021 & PSPA22-002
- 2. Lead Agency: City of Ontario, 303 East B Street, Ontario, California 91764, (909) 395-2036
- 3. Contact Person: Edmelynne Hutter, Senior Planner, 909-395-2429, ehutter@ontarioca.gov
- 4. Project Sponsor: The Landmark Company, 555 N. El Camino Real #A285, San Clemente California 92672, (858)610-0600
- 5. Project Location: The project site is located in southwestern San Bernardino County, within the City of Ontario. The City of Ontario is located approximately 40 miles from downtown Los Angeles, 20 miles from downtown San Bernardino, and 30 miles from Orange County. As illustrated on Figures 1 and 2, below, the project site is located on Assessor Parcel Numbers (APN): 0218-111-60 & 61, which is comprised of 23.1 acres of land generally located south of State Route 60 (SR-60), and west of Interstate 15 (I-15).



Figure 1: REGIONAL LOCATION MAP



Figure 2: Aerial Site Photograph

- 6. Policy Plan (General Plan) Designation: Existing: Countryside Specific Plan Residential Development (RD) 6,000 square foot lots. The Ontario Plan (TOP) Medium Density Residential (MDR; 11.1 to 25 du/ac) for northern parcel of project site and Low-Medium Density Residential (LMDR; 5.1-11.0 dwelling units/acre (du/ac)) for southern parcel of project site. Proposed: Medium Density Residential (MDR; 11.1 to 25 du/ac).
- 7. Zoning Designation: Existing: Countryside Specific Plan. Proposed: Countryside Specific Plan.
- 8. Description of Project: The project proposes the following entitlements:
 - Specific Plan Amendment (SPA, File No. PSPA22-002) to the Countryside SP Neighborhood 2 from RD – 6,000 (6,000 square foot lots) with 106 units to Neighborhood 2A Courtyard Townhomes (96 units), Neighborhood 2B Row Townhomes (96 units), and Neighborhood 2C (82 units) RD-3,000, for a combined total of 265 units. A private recreation area is proposed between Neighborhoods 2A, 2B, and 2C;
 - 2. Tentative Tract Map (File No. PMTT22-021) to subdivide a 23.1 acre site into 265 lots, for development of 83 cluster single family detached, 126 townhouses, and 56 single family detached houses.

- 9. Project Setting: The project site consists of approximately 23.1 acres of land within southern Ontario. The site is generally rectangular in shape and is surrounded by residential establishment. The vacant site was historically used for agriculture uses, including row crop production and a nursery. The site is surrounded to the north by medium density residential housing and neighborhood commercial development, low density residential development to the south, neighborhood commercial and medium density residential development to the east and low density residential units to the west.
- 10. Project Background: On April 18, 2006, the Ontario City Council adopted the Countryside Specific Plan (SP) and certified the Environmental Impact Report (EIR) (SCH number 2004071001). The Countryside SP is comprised of "Residential Low Density" land use designation and proposed a variety of housing types within a traditional neighborhood setting designed around a network of paseos, parks, and bicycle trails. The SP anticipated the development of approximately 819 residential units on approximately 178 acres and consists of eight neighborhoods of varying densities. Approximately 10.11 acres of the SP was proposed to be set aside as open space. The Countryside SP Certified EIR is incorporated by reference and available at the City of Ontario, 303 East B Street, Ontario, California 91764.

On August 16, 2022, the Ontario City Council adopted The Ontario Plan (TOP) 2050 and certified the Supplemental EIR (SEIR) (SCH Number 2021070364). TOP 2050 is an update to TOP to guide the City's development and conservation for the next 30 years through 2050 with particular emphasis on conducting technical refinements to the Policy Plan to comply with state-required mandates; bring long-term growth and fiscal projections into alignment with current economic conditions; and advance the Tracking and Feedback system and Implementation Plan. TOP 2050 Certified SEIR is incorporated by reference and available at the City of Ontario, 303 East B Street, Ontario, California 91764.

11. Surrounding Land Uses:

	Existing Land Use	General Plan Designation	Zoning Designation	Specific Plan Land <u>Use</u>
Site:	Farming/ Nursery	LMDR/ MDR	RD-6,000	RD-6,000
North:	Multi-Family Residential	NC/ MDR	MDR-18/CC	NA
South:	Single Family Detached Residential, Farming	LDR	RD-5,000	RD-5,000
East:	Multi-Family Residential	NC/LDR	MDR-18/CN	NA
West:	Single Family Detached Residential, Park	LDR	RD-5,500	RD-5,500

- 12. Other public agencies whose approval is required (e.g., permits, financing approval or participation agreement): State Water Resources Control Board for General Construction Stormwater Activity Permit.
- 13. Have California Native American tribes traditionally and culturally affiliated with the project

area requested consultation pursuant to Public Resources Code section 21080.3.1? $$\boxtimes Yes$$ \qed No								
	If "yes", has consultation begun? ☐ Yes ☐ No ☒ Completed							
	V SIGNIFICANT ENVIRONM /IRONMENTAL EFFECTS COM				MORE SEVERE SIGNIFICANT			
effe to a	The environmental factors checked below were determined to be new significant environmental effects or to be previously identified effects that have a substantial increase in severity either due to a change in project, change in circumstances or new information of substantial importance, as indicated by the checklist and discussion on the following pages.							
	Aesthetics		Agriculture/Forestry Resources		Air Quality			
	Biological Resources		Cultural Resources		Geology / Soils			
	Greenhouse Gas Emissions		Hazards & Hazardous Materials		Hydrology/Water Quality			
	Land Use / Planning		Mineral Resources		Noise			
	Population / Housing		Public Services		Recreation			
	Transportation		Utilities / Service Systems		Mandatory Findings of Significance			
	Tribal Cultural Resources		Wildfire		Energy			
DET	ERMINATION (To be comple	ted b	y the Lead Agency)					
On	the basis of this initial evalue	ation:						
	□ No substantial changes are proposed in the project and there are no substantial changes in the circumstances under which the project will be undertaken that will require major revisions to the previous approved ND or MND or certified EIR due to the involvement of new significant environmental effects or a substantial increase in the severity of previously identified significant effects. Also, there is no "new information of substantial importance" as that term is used in CEQA Guidelines Section 15162(a)(3). Therefore, the previously adopted ND or MND or previously certified EIR adequately discusses the potential impacts of the project without modification.							
	No substantial changes are proposed in the project and there are no substantial changes in the circumstances under which the project will be undertaken that will require major revisions to the previous approved ND or MND or certified EIR due to the involvement of new significant environmental effects or a substantial increase in the severity of previously identified significant effects. Also, there is no "new information of substantial importance" as that term is used in CEQA Guidelines Section 15162(a)(3). Therefore, the previously adopted ND, MND or previously certified EIR adequately discusses the potential impacts of the project; however, minor changes require the preparation of an ADDENDUM.							

	Substantial changes are proposed in the project or the circumstances under which the project will be undertaked the previous ND, MND or EIR due to the involvement of significant or a substantial increase in the severity of previously idea "new information of substantial importance," as that term 15162(a)(3). However, all new potentially significant experiences in the severity of previously identified significant a level of significance through the incorporation of mit project applicant. Therefore, a SUBSEQUENT MND is required.	en that will require major revisions to ignificant new environmental effects entified significant effects, or there is in is used in CEQA Guidelines Section environmental effects or substantial effects are clearly reduced to belowing the ignition measures agreed to by the
	Substantial changes are proposed in the project or the circumstances under which the project will be undertaked the previous environmental document due to the environmental effects or a substantial increase in the seven effects, or there is "new information of substantial import Guidelines Section 15162(a) (3). However, only minor chapter to make the previous EIR adequate for the Therefore, a SUPPLEMENTAL EIR is required.	en that will require major revisions to e involvement of significant new erity of previously identified significant cance," as that term is used in CEQA anges or additions or changes would
	Substantial changes are proposed in the project or the circumstances under which the project will be undertaked the previous environmental document due to the environmental effects or a substantial increase in the severeffects, or there is "new information of substantial import Guidelines Section 15162(a)(3). Therefore, a SUBSEQUENT	en that will require major revisions to e involvement of significant new crity of previously identified significan cance," as that term is used in CEQA
Si	gnature: Edmelynne V. Hutter	Date: April 3, 2023

EVALUATION OF ENVIRONMENTAL IMPACTS

Printed Name: Edmelynne V. Hutter

1. A finding of "No New Impact/No Impact" means that the potential impact was fully analyzed and/or mitigated in the prior CEQA document and no new or different impacts will result from the proposed activity. A brief explanation is required for all answers except "No New Impact/No Impact" answers that are adequately supported by the information sources a lead agency cites in the parentheses following each question. A "No New Impact/No Impact" answer is adequately supported if the referenced information sources show that the impact simply does not apply to projects like the one involved (e.g., the project falls outside a fault rupture zone). A "No New Impact/No Impact" answer should be explained where it is based on project-specific factors as well as general standards (e.g., the project will not expose sensitive receptors to pollutants, based on a project-specific screening analysis).

For: City of Ontario

2. A finding of "New Mitigation is Required" means that the project may have a new potentially significant impact on the environment or a substantially more severe impact than analyzed in the previously approved or certified CEQA document and that new mitigation is required to address the impact.

- 3. A finding of "New Potentially Significant Impact" means that the project may have a new potentially significant impact on the environment or a substantially more severe impact than analyzed in the previously approved or certified CEQA document that cannot be mitigated to below a level of significance or be avoided.
- 4. A finding of "Reduced Impact" means that a previously infeasible mitigation measure is now available, or a previously infeasible alternative is now available that will reduce a significant impact identified in the previously prepared environmental document.
- 5. All answers must take account of the whole action involved, including off-site as well as onsite, cumulative as well as project-level, indirect as well as direct, and construction as well as operational impacts.
- 6. Earlier analyses may be used where, pursuant to the tiering, program EIR, or other CEQA process, an effect has been adequately analyzed in an earlier EIR or negative declaration. Section 15063(c)(3)(D). In this case, a brief discussion should identify the following:
 - a. Earlier Analyses Used. Identify and state where they are available for review.
 - b. Impacts Adequately Addressed. Identify which effects from the above checklist were within the scope of and adequately analyzed in an earlier document pursuant to applicable legal standards, and state whether such effects were addressed by mitigation measures based on the earlier analysis. Describe the mitigation measures which were incorporated or refined from the earlier document and the extent to which they address site-specific conditions for the proposed action.
 - c. Infeasible Mitigation Measures. Since the previous EIR was certified or previous ND or MND was adopted, discuss any mitigation measures or alternatives previously found not to be feasible that would in fact be feasible or that are considerably different from those previously analyzed and would substantially reduce one or more significant effects of the project, but the project proponents decline to adopt the mitigation measures or alternatives.
 - d. Changes in Circumstances. Since the previous EIR was certified or previous ND or MND was adopted, discuss any changes in the project, changes in circumstances under which the project is undertaken and/or "new information of substantial importance" that cause a change in conclusion regarding one or more effects discussed in the original document.
- 7. Lead agencies are encouraged to incorporate into the checklist references to information sources for potential impacts (e.g., general plans, zoning ordinances). Reference to a previously prepared or outside document should, where appropriate, include a reference to the page or pages where the statement is substantiated.
- 8. Supporting Information Sources. A source list should be attached, and other sources used or individuals contacted should be cited in the discussion.
- 9. This is only a suggested form, and lead agencies are free to use different formats; however, lead agencies should normally address the questions from this checklist that are relevant to a project's environmental effects in whatever format is selected.
- 10. The explanation of each issue should identify:

- a. the significance criteria or threshold, if any, used to evaluate each question;
- b. differences between the proposed activity and the previously approved project described in the approved ND or MND or certified EIR; and
- c. the previously approved mitigation measure identified, if any, to reduce the impact to less than significance.

	Issues	New Potentially Significant Impact	New Mitigation is Required	No New Impact / No Impact	Reduced Impact
1.	AESTHETICS. Except as provided in Public Resources Code section 21099, would the project:				
	a) Have a substantial adverse effect on a scenic vista?			\boxtimes	
	b) Substantially damage scenic resources, including, but not limited to, trees, rock outcroppings, and historic buildings within a state scenic highway?			\boxtimes	
	c) In non-urbanized areas, substantially degrade the existing visual character or quality of public views of the site and its surroundings? (Public views are those that are experienced from publicly accessible vantage point). If the project is in an urbanized area, would the project conflict with applicable zoning and other regulations governing scenic quality?)				
	d) Create a new source of substantial light or glare which would adversely affect day or nighttime views in the area?			\boxtimes	
2.	AGRICULTURE AND FOREST RESOURCES. In determining whether impacts to agricultural resources are significant environmental effects, lead agencies may refer to the California Agricultural Land Evaluation and Site Assessment Model (1997) prepared by the California Dept. of Conservation as an optional model to use in assessing impacts on agriculture and farmland. In determining whether impacts to forest resources, including timberland, are significant environmental effects, lead agencies may refer to information compiled by the California Department of Forestry and Fire Protection regarding the state's inventory of forest land, including the Forest and Range Assessment Project and the Forest Legacy Assessment project; and forest carbon measurement methodology provided in Forest protocols adopted by the California Air Resources Board. Would the project:				
	a) Convert Prime Farmland, Unique Farmland, or Farmland of Statewide Importance (Farmland), as shown on the maps prepared pursuant to the Farmland Mapping and Monitoring Program of the California Resources Agency, to non-agricultural use?				
	b) Conflict with existing zoning for agricultural use, or a Williamson Act contract?			\boxtimes	
	c) Conflict with existing zoning for, or cause rezoning of, forest land (as defined in Public Resources Code section 12220(g)), timberland (as defined by Public Resources Code section 4526), or timberland zoned Timberland Production (as defined by Government			×	

			New			
		Issues	Potentially Significant Impact	New Mitigation is Required	No New Impact / No Impact	Reduced Impact
		Code section 51104(g))?				
	d)	Result in the loss of forest land or conversion of forest land to non-forest use?			\boxtimes	
	e)	Involve other changes in the existing environment which, due to their location or nature, could result in conversion of Farmland, to non-agricultural use or conversion of forest land to non-forest use?				
3.	estc distr	QUALITY. Where available, the significance criteria ablished by the applicable air quality management rict or air pollution control district may be relied upon to see the following determinations. Would the project:				
	a)	Conflict with or obstruct implementation of the applicable air quality plan?			\boxtimes	
	b)	Result in a cumulatively considerable net increase of any criteria pollutant for which the project region is non-attainment under an applicable federal or state ambient air quality standard?				
	c)	Expose sensitive receptors to substantial pollutant concentrations?				
	d)	Result in other emissions (such as those leading to odors) adversely affecting a substantial number of people?			\boxtimes	
4.	BIO	LOGICAL RESOURCES. Would the project:				
	a)	Have a substantial adverse effect, either directly or through habitat modifications, on any species identified as a candidate, sensitive, or special status species in local or regional plans, policies, or regulations, or by the California Department of Fish and Game or U.S. Fish and Wildlife Service?				
	b)	Have a substantial adverse effect on any riparian habitat or other sensitive natural community identified in local or regional plans, policies, regulations or by the California Department of Fish and Game or U.S. Fish and Wildlife Service?				
	c)	Have a substantial adverse effect on state or federally protected wetlands (including, but not limited to, marsh, vernal pool, coastal, etc.) through direct removal, filling, hydrological interruption, or other means?				
	d)	Interfere substantially with the movement of any native resident or migratory fish or wildlife species or with established native resident or migratory wildlife corridors, or impede the use of native wildlife nursery sites?				
	e)	Conflict with any local policies or ordinances protecting biological resources, such as a tree preservation policy or ordinance?			\boxtimes	
	f)	Conflict with the provisions of an adopted Habitat Conservation Plan, Natural Community Conservation Plan, or other approved local, regional, or state habitat conservation plan?			\boxtimes	
_						

			Now			
		Issues	New Potentially Significant Impact	New Mitigation is Required	No New Impact / No Impact	Reduced Impact
5.	CUL	TURAL RESOURCES. Would the project:				
	a)	Cause a substantial adverse change in the significance of a historical resource pursuant to § 15064.5?			\boxtimes	
	b)	Cause a substantial adverse change in the significance of an archaeological resource pursuant to § 15064.5?			\boxtimes	
	c)	Disturb any human remains, including those interred outside of dedicated cemeteries?			\boxtimes	
6.	ENE	RGY. Would the project:				
	a)	Result in potentially significant environmental impact due to wasteful, inefficient, or unnecessary consumption of energy resources, during project construction or operation?				
	b)	Conflict with or obstruct a state or local plan for renewable energy or energy efficiency?				
7.	GEO	DLOGY AND SOILS. Would the project:				
	a)	Directly or indirectly cause potential substantial adverse effects, including the risk of loss, injury or death involving:				
		i) Rupture of a known earthquake fault, as delineated on the most recent Alquist-Priolo Earthquake Fault Zoning Map issued by the State Geologist for the area or based on other substantial evidence of a known fault? Refer to Division of Mines and Geology Special Publication 42.				
		ii) Strong seismic ground shaking?			\boxtimes	
		iii) Seismic-related ground failure, including liquefaction?			\boxtimes	
		iv) Landslides?			\boxtimes	
	b)	Result in substantial soil erosion or the loss of topsoil?			\boxtimes	
	c)	Be located on a geologic unit or soil that is unstable, or that would become unstable as a result of the project, and potentially result in on- or off-site landslide, lateral spreading, subsidence, liquefaction or collapse?				
	d)	Be located on expansive soil, as defined in Table 18- 1-B of the Uniform Building Code, creating substantial direct or indirect risks to life or property?			\boxtimes	
	e)	Have soils incapable of adequately supporting the use of septic tanks or alternative wastewater disposal systems where sewers are not available for the disposal of wastewater?			\boxtimes	
	f)	Directly or indirectly destroy a unique paleontological resource or site or unique geologic feature?			\boxtimes	
8.	GRE	EENHOUSE GAS EMISSIONS. Would the project:				

Ssues Sues				Marri			
indirectly, that may have a significant impact on the environment? b) Conflict with an applicable plan, policy or regulation adopted for the purpose of reducing the emission of greenhouse gases? 9. HAZARDS AND HAZARDOUS MATERIALS. Would the project: a) Create a significant hazard to the public or the environment through the routine transport, use, or disposal of hazardous materials? b) Create a significant hazard to the public or the environment through reasonably foreseeable upset and accident conditions involving the release of hazardous materials usubstances or waste within one-quarter mile of an existing or proposed school? c) Emit hazardous emissions or handle hazardous or acutely hazardous materials usubstances or waste within one-quarter mile of an existing or proposed school? d) Be located on a site which is included on a list of hazardous materials usubstances or waste within one-quarter mile of an existing or proposed school? d) Be located on a site which is included on a list of hazardous materials substances or waste within one-quarter mile of an existing or proposed school? d) Be located on a site which is included on a list of hazardous materials substances or waste within one-quarter mile of an existing or proposed school? d) Be located on a site which is included on a list of hazardous materials substances or waste more than the project inscription that the public or the environment? e) For a project located within an airport land use plan or, where such a plan has not been adopted, within two miles of a public diaprot or public use airport, would the project result in a safety hazard or excessive noise for people restiling or working in the project area? f) Impair implementation of or physically intertere with an adopted emergency response plan or emergency evacuation plan? g) Expose people or structures, either directly or indirectly, to a significant risk of loss, injury or death involving wildland free? 10. HYDROLOGY AND WATER QUALITY. Would the project: a) Violate any water qu			Issues	Potentially Significant	Mitigation	Impact /	
adopted for the purpose of reducing the emission of greenhouse gases? 9. HAZARDS AND HAZARDOUS MATERIALS. Would the project: a) Create a significant hazard to the public or the environment through the routine transport, use, or disposal of hazardous materials? b) Create a significant hazard to the public or the environment through reducing to freeseable upset and accident conditions involving the release of hazardous materials into the environment? c) Emit hazardous emissions or handle hazardous or acutely hazardous materials, substances, or waste within one-quarter mile of an existing or proposed school? d) Be located on a site which is included on a list of hazardous materials sites compiled pursuant to Government Code section 65962.5 and, as a result, would it create a significant hazard to the public or the environment? e) For a project located within an airport land use plan or, where such a plan has not been adopted, within two miles of a public aliport or public use airport, would the project result in a safety hazard or excessive noise for people residing or working in the project area? f) Impair implementation of or physically interfere with an adopted emergency response plan or emergency execution plan? g) Expose people or structures, either directly or indirectly, to a significant isk of loss, injury or death involving wildland fires? 10. HYDROLOGY AND WATER QUALITY. Would the project: a) Violate any water quality standards or waste discharge requirements or otherwise substantially degrade surface or ground water quality? b) Substantially decrease groundwater supplies or inifieraler substantially with groundwater rechange such that the project may impede sustainable groundwater management of the basin? c) Substantially alter the existing drainage pattern of the stee or area, including through the adiention of the course of a stream or river or through the addition of impervious surfaces, in a manner which would: i) Result in substantial erosion or silitation on- or off-site;		a)	indirectly, that may have a significant impact on the			\boxtimes	
a) Create a significant hazard to the public or the environment through the routine transport, use, or disposal of hazardous materials? b) Create a significant hazard to the public or the environment through reasonably foreseeable upset and accident conditions involving the release of hazardous materials into the environment? c) Emit hazardous emissions or handle hazardous or acutely hazardous materials into the environment? c) Emit hazardous materials, substances, or waste within one-quarter mile of an existing or proposed schonol? d) Be located on a site which is included on a list of hazardous materials sites compiled pursuant to Government Code section 6594.2. and, as a result, would it create a significant hazard to the public or the environment? e) For a project located within an airport land use plan or, where such a plan has not been adopted, within two miles of a public alignent or public use alignof, would the project result in a safety hazard or excessive noise top people residing or working in the project area? f) Impair implementation of or physically interfere with an adopted emergency response plan or emergency evacuation plan? g) Expose people or structures, either directly or indirectly, to a significant risk of loss, injury or death involving wildland fires? 10. HYDROLOGY AND WATER QUALITY. Would the project: a) Violate any water quality standards or waste discharge requirements or otherwise substantially degrade surface or groundwater supplies or interfere substantially decrease groundwater recharge such that the project may impede sustainable groundwater management of the basin? c) Substantially alter the existing drainage pattern of the site or area, including through the addition of impervious surfaces, in a manner which would: i) Result in substantial erosion or siltation on- or off-site;		b)	adopted for the purpose of reducing the emission of				
environment through the routine transport, use, or disposal of hazardous materials? b) Create a significant hazard to the public or the environment through reasonably foreseeable upset and accident conditions involving the release of hazardous materials into the environment? c) Emit hazardous emissions or handle hazardous or acutely hazardous materials substances, or waste within one-quarter mile of an existing or proposed school? d) Be located on a site which is included on a list of hazardous materials sites compiled pursuant to Government Code section 65962.5 and, as a result, would it create a significant hazard to the public or the environment? e) For a project located within an airport land use plan or, where such a plan has not been adopted, within two miles of a public airport or public use airport, would the project result in a safety hazard or excessive noise for people residing or working in the project area? f) Impair implementation of or physically interfere with an adopted emergency response plan or emergency evacuation plan? g) Expose people or structures, either directly or indirectly, to a significant risk of loss, injury or death involving wildland fires? 10. HYDROLOGY AND WATER QUALITY. Would the project: a) Viclate any water quality standards or waste discharge requirements or otherwise substantially degrade surface or ground water supplies or interfere substantially with groundwater recharge such that the project may impede sustainable groundwater management of the basin? c) Substanticilly alter the existing drainage pattern of the site or orea, including through the alteration of the course of a stream or river or through the addition of impervious surfaces, in a manner which would: i) Result in substantial erosion or siltation on- or off-site;	9.	HAZ	ARDS AND HAZARDOUS MATERIALS. Would the project:				
environment through reasonably foreseeable upset and accident conditions involving the release of hazardous materials into the environment? c) Emit hazardous emissions or handle hazardous or acutely hazardous materials, substances, or waste within one-quarter mile of an existing or proposed school? d) Be located on a site which is included on a list of hazardous materials sites compiled pursuant to Government Code section 65962.5 and, as a result, would it create a significant hazard to the public or the environment? e) For a project located within an airport land use plan or, where such a plan has not been adopted, within two miles of a public airport or public use airport, would the project result in a safety hazard or excessive noise for people residing or working in the project area? f) Impair implementation of or physically interfere with an adopted emergency response plan or emergency evacuation plan? g) Expose people or structures, either directly or inclirectly, to a significant fisk of loss, injury or death involving wildland fires? 10. HYDROLOGY AND WATER QUALITY. Would the project: a) Violate any water quality standards or waste discharge requirements or otherwise substantially degrade surface or ground water quality? b) Substantially decrease groundwater supplies or interfere substantially with groundwater management of the basin? c) Substantially alter the existing drainage pattern of the site or area, including through the alteration of the course of a stream or inver or through the addition of impervious surfaces, in a manner which would: i) Result in substantial erosion or siltation on- or officiate; ii) Result in substantial erosion or siltation on- or officiate.		a)	environment through the routine transport, use, or				
acutely hazardous materials, substances, or waste within one-quarter mile of an existing or proposed school? d) Be located on a site which is included on a list of hazardous materials sites compiled pursuant to Government Code section 65962.5 and, as a result, would it create a significant hazard to the public or the environment? e) For a project located within an airport land use plan or, where such a plan has not been adopted, within two miles of a public airport or public use airport, would the project result in a safety hazard or excessive noise for people residing or working in the project area? f) Impair implementation of or physically interfere with an adopted emergency response plan or emergency evacuation plan? g) Expose people or structures, either directly or indirectly, to a significant risk of loss, injury or death involving wildland fires? 10. HYDROLOGY AND WATER QUALITY. Would the project: a) Violate any water quality standards or waste discharge requirements or otherwise substantially degrade surface or ground water quality? b) Substantially decrease groundwater supplies or interfere substantially with groundwater recharge such that the project may impede sustainable groundwater management of the basin? c) Substantially after the existing drainage pattern of the site or area, including through the alteration of the course of a stream or river or through the addition of impervious surfaces, in a manner which would: i) Result in substantial erosion or siltation on- or off-site:		b)	environment through reasonably foreseeable upset and accident conditions involving the release of			×	
hazardous materials sites compiled pursuant to Government Code section 65962.5 and, as a result, would it create a significant hazard to the public or the environment? e) For a project located within an airport land use plan or, where such a plan has not been adopted, within two miles of a public airport or public use airport, would the project result in a safety hazard or excessive noise for people residing or working in the project area? f) Impair implementation of or physically interfere with an adopted emergency response plan or emergency evacuation plan? g) Expose people or structures, either directly or indirectly, to a significant risk of loss, injury or death involving wildland fires? 10. HYDROLOGY AND WATER QUALITY. Would the project: a) Violate any water quality standards or waste discharge requirements or otherwise substantially degrade surface or ground water quality? b) Substantially decrease groundwater supplies or interfere substantially with groundwater recharge such that the project may impede sustainable groundwater management of the basin? c) Substantially alter the existing drainage pattern of the sife or area, including through the addition of impervious surfaces, in a manner which would: i) Result in substantial erosion or siltation on- or off-site;		c)	acutely hazardous materials, substances, or waste within one-quarter mile of an existing or proposed				
or, where such a plan has not been adopted, within two miles of a public airport or public use airport, would the project result in a safety hazard or excessive noise for people residing or working in the project area? f) Impair implementation of or physically interfere with an adopted emergency response plan or emergency evacuation plan? g) Expose people or structures, either directly or indirectly, to a significant risk of loss, injury or death involving wildland fires? 10. HYDROLOGY AND WATER QUALITY. Would the project: a) Violate any water quality standards or waste discharge requirements or otherwise substantially degrade surface or ground water quality? b) Substantially decrease groundwater supplies or interfere substantially with groundwater recharge such that the project may impede sustainable groundwater management of the basin? c) Substantially alter the existing drainage pattern of the site or area, including through the addition of impervious surfaces, in a manner which would: i) Result in substantial erosion or siltation on- or offsite;		d)	hazardous materials sites compiled pursuant to Government Code section 65962.5 and, as a result, would it create a significant hazard to the public or				
an adopted emergency response plan or emergency evacuation plan? g) Expose people or structures, either directly or indirectly, to a significant risk of loss, injury or death involving wildland fires? 10. HYDROLOGY AND WATER QUALITY. Would the project: a) Violate any water quality standards or waste discharge requirements or otherwise substantially degrade surface or ground water quality? b) Substantially decrease groundwater supplies or interfere substantially with groundwater recharge such that the project may impede sustainable groundwater management of the basin? c) Substantially alter the existing drainage pattern of the site or area, including through the alteration of the course of a stream or river or through the addition of impervious surfaces, in a manner which would: i) Result in substantial erosion or siltation on- or offsite;		e)	or, where such a plan has not been adopted, within two miles of a public airport or public use airport, would the project result in a safety hazard or excessive noise for people residing or working in the				
indirectly, to a significant risk of loss, injury or death involving wildland fires? 10. HYDROLOGY AND WATER QUALITY. Would the project: a) Violate any water quality standards or waste discharge requirements or otherwise substantially degrade surface or ground water quality? b) Substantially decrease groundwater supplies or interfere substantially with groundwater recharge such that the project may impede sustainable groundwater management of the basin? c) Substantially alter the existing drainage pattern of the site or area, including through the alteration of the course of a stream or river or through the addition of impervious surfaces, in a manner which would: i) Result in substantial erosion or siltation on- or offsite;		f)	an adopted emergency response plan or			\boxtimes	
a) Violate any water quality standards or waste discharge requirements or otherwise substantially degrade surface or ground water quality? b) Substantially decrease groundwater supplies or interfere substantially with groundwater recharge such that the project may impede sustainable groundwater management of the basin? c) Substantially alter the existing drainage pattern of the site or area, including through the alteration of the course of a stream or river or through the addition of impervious surfaces, in a manner which would: i) Result in substantial erosion or siltation on- or offsite;		g)	indirectly, to a significant risk of loss, injury or death			\boxtimes	
discharge requirements or otherwise substantially degrade surface or ground water quality? b) Substantially decrease groundwater supplies or interfere substantially with groundwater recharge such that the project may impede sustainable groundwater management of the basin? c) Substantially alter the existing drainage pattern of the site or area, including through the alteration of the course of a stream or river or through the addition of impervious surfaces, in a manner which would: i) Result in substantial erosion or siltation on- or offsite;	10.	HYD	DROLOGY AND WATER QUALITY. Would the project:				
interfere substantially with groundwater recharge such that the project may impede sustainable groundwater management of the basin? c) Substantially alter the existing drainage pattern of the site or area, including through the alteration of the course of a stream or river or through the addition of impervious surfaces, in a manner which would: i) Result in substantial erosion or siltation on- or off-site;		a)	discharge requirements or otherwise substantially			\boxtimes	
site or area, including through the alteration of the course of a stream or river or through the addition of impervious surfaces, in a manner which would: i) Result in substantial erosion or siltation on- or off-site;		b)	interfere substantially with groundwater recharge such that the project may impede sustainable			\boxtimes	
site;		c)	site or area, including through the alteration of the course of a stream or river or through the addition of				
ii) Substantially increase the rate or amount of \Box \Box \Box			•			\boxtimes	
			ii) Substantially increase the rate or amount of			\boxtimes	

			New			
		Issues	Potentially Significant Impact	New Mitigation is Required	No New Impact / No Impact	Reduced Impact
		surface runoff in a manner which would result in flooding on- or offsite;				
		iii) Create or contribute runoff water which would exceed the capacity of existing or planned stormwater drainage systems or provide substantial additional sources of polluted runoff; or				
		iv) Impede or redirect flood flows?			\boxtimes	
	d)	In flood hazard, tsunami, or seiche zones, risk release of pollutants due to project inundation?			\boxtimes	
	e)	Conflict with or obstruct implementation of a water quality control plan or sustainable groundwater management plan?			\boxtimes	
11.	LAN	ID USE AND PLANNING. Would the project:				
	a)	Physically divide an established community?			\boxtimes	
	b)	Cause a significant environmental impact due to a conflict with any land use plan, policy, or regulation adopted for the purpose of avoiding or mitigating an environmental effect?				
12.	MIN	IERAL RESOURCES. Would the project:				
	a)	Result in the loss of availability of a known mineral resource that would be of value to the region and the residents of the state?			×	
	b)	Result in the loss of availability of a locally important mineral resource recovery site delineated on a local general plan, specific plan or other land use plan?			\boxtimes	
13.	NO	ISE. Would the project result in:				
	a)	Generation of a substantial temporary or permanent increase in ambient noise levels in the vicinity of the project in excess of standards established in the local general plan or noise ordinance, or applicable standards of other agencies?				
	b)	Generation of excessive groundborne vibration or groundborne noise levels?			\boxtimes	
	c)	For a project located within the vicinity of a private airstrip or an airport land use plan or, where such a plan has not been adopted, within two miles of a public airport or public use airport, would the project expose people residing or working in the project area to excessive noise levels?				
14.	POF	PULATION AND HOUSING. Would the project:				
	a)	Induce substantial unplanned population growth in an area, either directly (for example, by proposing new homes and businesses) or indirectly (for example, through extension of road or other infrastructure)?				
	b)	Displace substantial numbers of existing people or housing, necessitating the construction of			\boxtimes	

		Now			
	Issues	New Potentially Significant Impact	New Mitigation is Required	No New Impact / No Impact	Reduced Impact
	replacement housing elsewhere?				
15.	PUBLIC SERVICES. Would the project:				
	a) Result in substantial adverse physical impacts associated with the provision of new or physically altered governmental facilities, need for new or physically altered governmental facilities, the construction of which could cause significant environmental impacts, in order to maintain acceptable service ratios, response times or other performance objectives for any of the public services:				
	i) Fire protection?			\boxtimes	
	ii) Police protection?			\boxtimes	
	iii) Schools?			\boxtimes	
	iv) Parks?			\boxtimes	
	v) Other public facilities?			\boxtimes	
16.	RECREATION.				
	a) Would the project increase the use of existing neighborhood and regional parks or other recreational facilities such that substantial physical deterioration of the facility would occur or be accelerated?				
	b) Does the project include recreational facilities or require the construction or expansion of recreational facilities which have an adverse physical effect on the environment?			\boxtimes	
17.	TRANSPORTATION. Would the project:				
	 a) Conflict with a program plan, ordinance or policy addressing the circulation system, including transit, roadway, bicycle and pedestrian facilities? 			\boxtimes	
	b) Conflict or be inconsistent with CEQA Guidelines section 15064.3, subdivision (b)?			\boxtimes	
	c) Substantially increase hazards due to a geometric design feature (e.g., sharp curves or dangerous intersections) or incompatible uses (e.g., farm equipment)?			\boxtimes	
	d) Result in inadequate emergency access?			\boxtimes	
18.	TRIBAL CULTURAL RESOURCES. Would the project cause a substantial adverse change in the significance of a tribal cultural resource, defined in Public Resources Code section 21074 as either a site, feature, place, cultural landscape that is geographically defined in terms of the size and scope of the landscape, sacred place, or object with cultural value to a California Native American tribe, and that is:				
	a) Listed or eligible for listing in the California Register of Historical Resources, or in a local register of historical resources as defined in Public Resources Code				

Sues Potentially Significant Impact No New Impact No Impact Impact No Im			New	<u> </u>	I	
section 5020.1 (k), or b) A resource determined by the lead agency, in its discretion and supported by substantial evidence, to be significant pursuant to criteria set forth in subdivision (c) of Public Resources Code section 5024.1. In applying the criteria set forth in subdivision (c) of Public Resources Code section 5024.1, the lead agency shall consider the significance of the resource to a California Native American tribe. 19. UTILITIES AND SERVICE SYSTEMS. Would the project: a) Require or result in the relocation or construction of new or expanded water, wastewater treatment or storm water drainage, electric power, natural gas, or telecommunications facilities, the construction or relocation of which could cause significant environmental effects? b) Have sufficient water supplies available to serve the project and reasonably foreseeable future development during normal, dry and multiple dry years? c) Result in a determination by the wastewater treatment provider which serves or may serve the project that it has adequate capacity to serve the project's projected demand in addition to the provider's existing commitments? d) Generate solid waste in excess of State or local		Issues	Potentially Significant	Mitigation	Impact /	Reduced Impact
discretion and supported by substantial evidence, to be significant pursuant to criteria set forth in subdivision (c) of Public Resources Code section 5024.1. In applying the criteria set forth in subdivision (c) of Public Resources Code section 5024.1, the lead agency shall consider the significance of the resource to a California Native American tribe. 19. UTILITIES AND SERVICE SYSTEMS. Would the project: a) Require or result in the relocation or construction of new or expanded water, wastewater treatment or storm water drainage, electric power, natural gas, or telecommunications facilities, the construction or relocation of which could cause significant environmental effects? b) Have sufficient water supplies available to serve the project and reasonably foreseeable future development during normal, dry and multiple dry years? c) Result in a determination by the wastewater treatment provider which serves or may serve the project that it has adequate capacity to serve the project's projected demand in addition to the provider's existing commitments?		section 5020.1(k), or	,			
a) Require or result in the relocation or construction of new or expanded water, wastewater treatment or storm water drainage, electric power, natural gas, or telecommunications facilities, the construction or relocation of which could cause significant environmental effects? b) Have sufficient water supplies available to serve the project and reasonably foreseeable future development during normal, dry and multiple dry years? c) Result in a determination by the wastewater treatment provider which serves or may serve the project that it has adequate capacity to serve the project's projected demand in addition to the provider's existing commitments?	b)	discretion and supported by substantial evidence, to be significant pursuant to criteria set forth in subdivision (c) of Public Resources Code section 5024.1. In applying the criteria set forth in subdivision (c) of Public Resources Code section 5024.1, the lead agency shall consider the significance of the				
new or expanded water, wastewater treatment or storm water drainage, electric power, natural gas, or telecommunications facilities, the construction or relocation of which could cause significant environmental effects? b) Have sufficient water supplies available to serve the project and reasonably foreseeable future development during normal, dry and multiple dry years? c) Result in a determination by the wastewater treatment provider which serves or may serve the project that it has adequate capacity to serve the project's projected demand in addition to the provider's existing commitments?	19. UTIL	LITIES AND SERVICE SYSTEMS. Would the project:				
project and reasonably foreseeable future development during normal, dry and multiple dry years? c) Result in a determination by the wastewater treatment provider which serves or may serve the project that it has adequate capacity to serve the project's projected demand in addition to the provider's existing commitments? d) Generate solid waste in excess of State or local	a)	new or expanded water, wastewater treatment or storm water drainage, electric power, natural gas, or telecommunications facilities, the construction or relocation of which could cause significant				
treatment provider which serves or may serve the project that it has adequate capacity to serve the project's projected demand in addition to the provider's existing commitments? d) Generate solid waste in excess of State or local	b)	project and reasonably foreseeable future development during normal, dry and multiple dry				
	c)	treatment provider which serves or may serve the project that it has adequate capacity to serve the project's projected demand in addition to the				
standards, or in excess of the capacity of local infrastructure, or otherwise impair the attainment of solid waste reduction goals?	d)	standards, or in excess of the capacity of local infrastructure, or otherwise impair the attainment of				
e) Comply with federal, state, and local management and reduction statutes and regulations related to solid waste?	e)	and reduction statutes and regulations related to			\boxtimes	
20. WILDFIRE. If located in or near state responsibility areas or lands classified as very high fire hazard severity zones, would the project:	land	ds classified as very high fire hazard severity zones,				
a) Substantially impair an adopted emergency response plan or emergency evacuation plan?	a)				\boxtimes	
b) Due to slope, prevailing winds, and other factors, exacerbate wildfire risks, and thereby expose project occupants to, pollutant concentrations from a wildfire or the uncontrolled spread of a wildfire?	b)	exacerbate wildfire risks, and thereby expose project occupants to, pollutant concentrations from a				
c) Require the installation or maintenance of associated infrastructure (such as roads, fuel breaks, emergency water sources, power lines or other utilities) that may exacerbate fire risk or that may result in temporary or ongoing impacts to the environment?	c)	infrastructure (such as roads, fuel breaks, emergency water sources, power lines or other utilities) that may exacerbate fire risk or that may result in temporary or				
d) Expose people or structures to significant risks, including downslope or downstream flooding or landslides, as a result of runoff, post-fire slope instability, or drainage changes?	d)	including downslope or downstream flooding or landslides, as a result of runoff, post-fire slope			×	
21. MANDATORY FINDINGS OF SIGNIFICANCE. (State CEQA Guidelines section 15065(a).)						

	Issues	New Potentially Significant Impact	New Mitigation is Required	No New Impact / No Impact	Reduced Impact
a)	Does the project have the potential to substantially degrade the quality of the environment, substantially reduce the habitat of a fish or wildlife species, cause a fish or wildlife population to drop below self-sustaining levels, threaten to eliminate a plant or animal community, substantially reduce the number or restrict the range of a rare or endangered plant or animal or eliminate important examples of the major periods of California history or prehistory?				
b)	Does the project have the potential to achieve short- term environmental goals to the disadvantage of long-term environmental goals?			\boxtimes	
c)	Does the project have impacts that are individually limited, but cumulatively considerable? ("Cumulatively considerable" means that the incremental effects of a project are considerable when viewed in connection with the effects of past projects, the effects of other current project, and the effects of probable future projects.)				
d)	Does the project have environmental effects which will cause substantial adverse effects on human beings, either directly or indirectly?			\boxtimes	

EXPLANATION OF ISSUES

- 1. AESTHETICS. Would the project:
 - a. Have a substantial adverse effect on a scenic vista?

<u>Discussion of Effects</u>: The Initial Study for this Project determined no significant impacts within the area of aesthetics. The Initial Study of the Countryside Specific Plan (Countryside SP) Certified EIR indicated the project site does not contain any scenic vistas nor is the site located within or adjacent to a State-designated scenic highway and partial views of the San Gabriel Mountains to the north would be maintained. The Project will not result in any new, increased or substantially different impacts, other than those previously considered and addressed in the Initial Study to the Countryside SP EIR.

<u>Mitigation</u>: No additional mitigation required. The Project will not result in any new, increased or substantially different impacts, other than those previously considered and addressed in the Countryside SP Certified EIR. No changes or additions to the Certified EIR analyses are necessary.

b. Substantially damage scenic resources, including, but not limited to, trees, rock outcroppings and historic buildings within a state scenic highway?

<u>Discussion of Effects</u>: The City of Ontario is served by three freeways: I-10, I-15, and SR-60. I-10 and SR-60 traverse the northern and central portion of the City, respectively, in an east to west direction. I-15 traverses the northeastern portion of the City in a north-south direction. These segments of I-10, I-15, and SR-60 have not been officially designated as scenic highways by the California Department of Transportation. As outlined in the Initial Study of the Countryside SP

Certified EIR the project site is not located within or adjacent to a State-designated scenic highway and has no historic buildings, or other scenic resources. Therefore, it will not result in adverse environmental impacts.

<u>Mitigation</u>: No additional mitigation required. The Project will not result in any new, increased or substantially different impacts, other than those previously considered and addressed in the Countryside SP Certified EIR. No changes or additions to the Countryside SP Certified EIR analyses are necessary.

c. Substantially degrade the existing visual character or quality of the site and its surroundings?

<u>Discussion of Effects</u>: The Initial Study of the Countryside SP Certified EIR determined no significant impacts within the area of aesthetics. Development of the residential component of the project would be compatible with the existing residential subdivisions and would not degrade the existing visual character or quality of the site or surrounding areas. The Project will not result in any new, increased or substantially different impacts, other than those previously considered and addressed in the Initial Study to the Countryside SP EIR.

<u>Mitigation</u>: No additional mitigation required. The Project will not result in any new, increased or substantially different impacts, other than those previously considered and addressed in the Countryside SP Certified EIR. No changes or additions to the Countryside SP Certified EIR analyses are necessary.

d. Create a new source of substantial light or glare that would adversely affect day or nighttime views in the area?

<u>Discussion of Effects</u>: The Initial Study for of the Countryside SP Certified EIR determined no significant impacts within the area of aesthetics. The proposed development will introduce new sources of light and glare through the construction of new homes, however they will be required to comply with the requirements of the Ontario Municipal Code and would not substantially affect day or nighttime views. The Project will not result in any new, increased or substantially different impacts, other than those previously considered and addressed in the Initial Study to the Countryside SP EIR.

<u>Mitigation</u>: No additional mitigation required. The Project will not result in any new, increased or substantially different impacts, other than those previously considered and addressed in the Countryside SP Certified EIR. No changes or additions to the Countryside SP Certified EIR analyses are necessary.

2. AGRICULTURE AND FOREST RESOURCES. In determining whether impacts to agricultural resources are significant environmental effects, lead agencies may refer to the California Agricultural Land Evaluation and Site Assessment Model prepared by the California Department of Conservation as an optional model to use in assessing impacts on agriculture and farmland. In determining whether impacts to forest resources, including timberland, are significant environmental effects, lead agencies may refer to information compiled by the California Department of Forestry and Fire Protection regarding the state's inventory of forest land, including the Forest and Range Assessment Project and the Forest Legacy Assessment project; and forest carbon measurement methodology provided in Forest Protocols adopted by the California Air Resources Board. Would the project:

a. Convert Prime Farmland, Unique Farmland, or Farmland of Statewide Importance (Farmland), as shown on the maps prepared pursuant to the Farmland Mapping and Monitoring Program of the California Resources Agency, to non-agricultural use?

<u>Discussion of Effects</u>: The project site is Neighborhood 2 of the Countryside SP. As outlined in the Countryside SP Certified EIR, Neighborhood 2 encompasses 23.2 acres designated as Prime Farmland. The conversion of Prime Farmland to nonagricultural uses from implementation of the Countryside SP was evaluated in the Countryside SP Certified EIR as significant and unavoidable and there was no feasible mitigation identified. The City Council adopted a Statement of Overriding Considerations addressing the impact (City Council Resolution No. 2006-013).

<u>Mitigation</u>: No additional mitigation required. The Project will not result in any new, increased or substantially different impacts, other than those previously considered and addressed in the Countryside SP Certified EIR. No changes or additions to the Countryside SP Certified EIR analysis is necessary.

b. Conflict with existing zoning for agricultural use, or a Williamson Act contract?

<u>Discussion of Effects</u>: As outlined in the Countryside SP Certified EIR, Neighborhood 2 is within Williamson Act properties, contract no. 72-384, which encompasses 23.2 acres. The applicant has not filed plans for immediate cancellation of the existing Williamson Act contracts, but a Notice of Nonrenewal will be filed for contract number 72-384, which comprises Neighborhood 2. Any cancellation would be performed in accordance with Government Code Section 51282, subdivision (a). The development of residential uses on property that is under Williamson Act contract would conflict with the Act and this conflict would be significant and unavoidable. The conflict between proposed residential development uses and the Williamson Act and cancellation of these contracts from implementation of the Countryside SP was evaluated in the Countryside SP Certified EIR as significant and unavoidable and there was no feasible mitigation identified. The City Council adopted a Statement of Overriding Considerations addressing the impact (City Council Resolution No. 2006-013).

<u>Mitigation</u>: No additional mitigation required. The Project will not result in any new, increased or substantially different impacts, other than those previously considered and addressed in the Countryside SP Certified EIR. No changes or additions to the Countryside SP Certified EIR analysis is necessary.

c. Conflict with existing zoning for, or cause rezoning of, forest land (as defined in Public Resources Code section 12220(g)), timberland (as defined by Public Resources Code section 4526), or timberland zoned Timberland Production (as defined by Government Code section 51104(g)?

<u>Discussion of Effects</u>: At the time the Countryside SP EIR was prepared, impacts to forest land or timberland were not included in the CEQA Guidelines Appendix G checklist and therefore it did not identify any significant impacts related to forest or timberland. The Project would not result in the rezoning of forest land, timberland, or timberland zoned Timberland Production because such land use designations do not exist within the City of Ontario. Therefore, no impacts to forest or timberland are anticipated.

<u>Mitigation</u>: No additional mitigation required. The Project will not result in any new, increased or substantially different impacts, other than those previously considered and addressed in the Countryside SP Certified EIR. No changes or additions to the Countryside SP Certified EIR analyses are necessary.

d. Result in the loss of forest land or conversion of forest land to non-forest use?

<u>Discussion of Effects</u>: At the time the Countryside SP EIR was prepared, impacts to forest land or timberland were not included in the CEQA Guidelines Appendix G checklist and therefore it did not identify any significant impacts related to forest or timberland. Per the Ontario Plan 2050 (TOP 2050) Certified SEIR, there is currently no land in the City of Ontario that qualifies as forest land as defined in Public Resources Code section 12220(g). Neither TOP nor the City's Zoning Code provide designations for forest land. Consequently, the proposed Project would not result in the loss or conversion of forest land.

<u>Mitigation</u>: No additional mitigation required. The Project will not result in any new, increased or substantially different impacts, other than those previously considered and addressed in the Countryside SP Certified EIR. No changes or additions to the Countryside SP Certified EIR analyses are necessary.

e. Involve other changes in the existing environment, which, due to their location or nature, could individually or cumulatively result in loss of Farmland to non-agricultural use or conversion of forest land to non-forest use?

<u>Discussion of Effects</u>: As previously discussed, the project site encompasses 23.2 acres designated as Prime Farmland. The conversion of Prime Farmland to nonagricultural uses from implementation of the Countryside SP was evaluated in the Countryside SP Certified EIR as significant and unavoidable and there was no feasible mitigation identified. Additionally, there is currently no land in the City of Ontario that qualifies as forest land as defined in Public Resources Code Section 12220(g). Neither TOP nor the City's Zoning Code provide designations for forest land. Consequently, to the extent that the proposed Project would result in changes to the existing environment, those changes would not impact forest land.

<u>Mitigation Required</u>: No additional mitigation required. The Project will not result in any new, increased or substantially different impacts, other than those previously considered and addressed in the Countryside SP Certified EIR. No changes or additions to the Countryside SP Certified EIR analyses are necessary.

- 3. AIR QUALITY. Where available, the significance criteria established by the applicable air quality management or air pollution control district may be relied upon to make the following determinations. Would the project:
 - a. Conflict with or obstruct implementation of the applicable air quality plan?

<u>Discussion of Effects</u>: The subject site was previously analyzed in the TOP 2050 Certified SEIR. The project site's northern parcel is designated as Medium Density Residential (MDR) and the southern parcel is designated as Low Medium Density Residential (LMDR), in TOP 2050, which allows for a combined total of 217-484 dwelling units on the 23.2-acre site. As the proposed project includes 265 units, it is consistent with these TOP land use designations and the associated number of dwelling units, for which impacts were evaluated in the TOP 2050 Certified SEIR. As outlined in the TOP 2050 Certified SEIR, buildout of TOP 2050 would be consistent with the AQMP under the first criteria, however, air pollutant emissions associated with buildout of TOP 2050 would cumulatively contribute to the nonattainment designations in the South Coast Air Basin (SoCAB) and TOP 2050 would be inconsistent with the AQMP. Mitigation Measures from TOP that would reduce impacts associated with inconsistency with the South Coast AQMD that are applicable to the project and shall be implemented include:

Mitigation Measure 3-1: Prior to discretionary approval by the City of Ontario for development projects subject to CEQA (California Environmental Quality Act) review (i.e., nonexempt projects), project applicants shall prepare and submit a technical assessment evaluating potential project construction-related air quality impacts to the City of Ontario Planning Department for review and approval. The evaluation shall be prepared in conformance with South Coast Air Quality Management District (South Coast AQMD) methodology for assessing air quality impacts. If construction-related criteria air pollutants are determined to have the potential to exceed the South Coast AQMD-adopted thresholds of significance [a technical assessment was prepared as part of the Countryside SP Certified EIR indicating peak construction activities would exceed SCAQMD thresholds], the City of Ontario building department shall require feasible mitigation measures to reduce air quality emissions. Potential measures shall be incorporated as conditions of approval for a project and may include:

- Require fugitive dust control measures that exceed South Coast Air Quality Management District's Rule 403, such as:
 - Requiring use of nontoxic soil stabilizers to reduce wind erosion.
 - Applying water every four hours to active soil disturbance activities.
 - Tarping and/or maintaining a minimum of 24 inches of freeboard on trucks hauling dirt, sand, soil, or other loose materials.
- Using construction equipment rated by the United States Environmental Protection Agency as having Tier 4 interim or higher exhaust emission limits.
- Ensuring construction equipment is properly serviced and maintained to the manufacturer's standards.
- Limiting nonessential idling of construction equipment to no more than five consecutive minutes.
- Using Super-Compliant VOC paints for coating of architectural surfaces whenever possible. A list of Super-Compliant architectural coating manufacturers can be found on the South Coast Air Quality Management District's website at: http://www/aqmd.gov/prdas/brochures/Super-Copmliant AIM.pdf.

These identified measures shall be incorporated into all appropriate construction documents (e.g., construction management plans) submitted to the City and shall be verified by the City's Planning Department.

Mitigation Measure 3-2: The City of Ontario shall evaluate new development proposals within the City and require all developments to include access or linkages to alternative modes of transportation, such as transit stops, bike paths, and/or pedestrian paths (e.g., sidewalks).

Mitigation Measure AQ-1: Prior to discretionary approval by the City of Ontario for development projects subject to CEQA (California Environmental Quality Act) review (i.e., nonexempt projects), project applicants shall prepare and submit a technical assessment evaluating potential project construction-related air quality impacts to the City of Ontario Planning Department for review and approval. The evaluation shall be prepared in conformance with South Coast Air Quality Management District (South Coast AQMD) methodology for assessing air quality impacts. If operational-related criteria air pollutants are determined to have the potential to exceed the South Coast AQMD-adopted thresholds of significance [a technical assessment was prepared as part of the Countryside SP Certified EIR indicating daily operations would exceed SCAQMD thresholds], the City of Ontario Planning Department shall require that applicants for new development projects incorporate mitigation measures to reduce air pollutant emissions during operational

activities. Possible mitigation measures to reduce long-term emissions could include, but are not limited to the following:

- For site-specific development that requires refrigerated vehicles, the construction documents shall demonstrate an adequate number of electrical service connections at loading docks for plug-in of the anticipated number of refrigerated trailers to reduce idling time and emissions.
- Applicants for manufacturing and light industrial uses shall consider energy storage and combined heat and power in appropriate applications to optimize renewable energy generation systems and avoid peak energy use.
- Site-specific developments with truck delivery and loading areas and truck parking spaces shall include signage as a reminder to limit idling of vehicles while parked for loading/unloading in accordance with California Air Resources Board Rule 2845 (13 CCR Chapter 10 section 2485).
- Provide changing/shower facilities as specified in Section A5.106.4.3 of CALGreen (Nonresidential Voluntary Measures).
- Provide bicycle parking facilities per Section A4.106.9 of CALGreen (Residential Voluntary Measures).
- Provide preferential parking spaces for low-emitting, fuel-efficient, and carpool/van vehicles per Section A5.106.5.1 of the CALGreen (Nonresidential Voluntary Measures).
- Provide facilities to support electric charging stations per Section A5.106.5.3 and A5.106.5.2 of the CALGreen (Nonresidential Voluntary Measures; Residential Voluntary Measures).
- Applicant-provided appliances shall be Energy Star-certified appliances or appliances of equivalent energy efficiency (e.g., dishwashers, refrigerators, closes washers and dryers). Installation of Energy Star-certified or equivalent appliances shall be verified by the City during plan check.

<u>Mitigation</u>: No additional mitigation required. The Project will not result in any new, increased or substantially different impacts, other than those previously considered and addressed in the TOP 2050 Certified SEIR. No changes or additions to the TOP 2050 Certified SEIR analyses are necessary.

b. Result in a cumulatively considerable net increase of any criteria pollutant for which the project region is non-attainment under an applicable federal or state ambient air quality standard?

<u>Discussion of Effects</u>: The subject site was previously analyzed in the TOP 2050 Certified SEIR. The project site's northern parcel is designated as Medium Density Residential (MDR) and the southern parcel is designated as Low Medium Density Residential (LMDR), in TOP 2050, which allows for a combined total of 217-484 dwelling units on the 23.2-acre site. As the proposed project includes 265 units, it is consistent with these TOP land use designations and the associated number of dwelling units, for which impacts were evaluated in the TOP 2050 Certified SEIR. As outlined in the TOP 2050 Certified SEIR, buildout of TOP 2050 would generate short-term emissions that would exceed South Coast AQMD's regional significance thresholds and cumulatively contribute to the nonattainment designations of the SoCAB and would be significant and unavoidable. TOP 2025 Mitigation Measures 3-2 and AQ-1 [above] would reduce air pollutant emissions to the extent feasible.

<u>Mitigation</u>: No additional mitigation required. The Project will not result in any new, increased or substantially different impacts, other than those previously considered and addressed in the TOP 2050 Certified SEIR. No changes or additions to the TOP 2050 Certified SEIR

analyses are necessary.

c. Expose sensitive receptors to substantial pollutant concentrations?

<u>Discussion of Effects</u>: The Countryside SP Certified EIR determined toxic or carcinogenic air pollutants are not expected to occur in any meaningful amounts in conjunction with operation of the proposed land uses within the project site and no mitigation is required. The Project will not result in any new, increased or substantially different impacts, other than those previously considered and addressed in the Countryside SP Certified EIR.

<u>Mitigation</u>: No additional mitigation required. The Project will not result in any new, increased or substantially different impacts, other than those previously considered and addressed in the Countryside SP Certified EIR. No changes or additions to the Countryside SP Certified EIR analyses are necessary.

d. Result in other emissions (such as those leading to odors adversely affecting a substantial number of people)?

<u>Discussion of Effects</u>: The Initial Study for of the Countryside SP Certified EIR determined no impacts as the project does not propose and would not facilitate uses that are significant sources of objectionable odors. The Project will not result in any new, increased or substantially different impacts, other than those previously considered and addressed in the Initial Study to the Countryside SP Certified EIR.

<u>Mitigation</u>: No additional mitigation required. The Project will not result in any new, increased or substantially different impacts, other than those previously considered and addressed in the Countryside SP Certified EIR. No changes or additions to the Countryside SP Certified EIR analyses are necessary.

4. BIOLOGICAL RESOURCES. Would the project:

a. Have a substantial adverse effect, either directly or through habitat modifications, on any species identified as a candidate, sensitive, or special status species in local or regional plans, policies, or regulations, or by the California Department of Fish and Game or U.S. Fish and Wildlife Service?

Discussion of Effects: The subject site was previously analyzed in the Countryside SP Certified EIR and categorized as entirely denuded/developed land with intensive disturbance resulting from a variety of land uses associated with the project site including row crops, residential and commercial activities and roads. According to the Countryside SP Certified EIR, no specialstatus botanical species were present nor any suitable habitat that would support them. No threatened or endangered species have been reported to occur within the project site, however some sensitive species such as loggerhead shrike (Lanius Iudovicianus) and burrowing owl (Athene cunicularia), as well as migratory avian species and raptors, which may use portions of the site and adjacent areas during the breeding season are protected under the Migratory Bird Treaty Act (MBTA.) The loss of a special-status avian species, an occupied nest, or substantial interference with roosting and foraging opportunities for migratory Species of Special Concern or raptors as a result of construction or demolition activities, would constitute a potentially significant impact. However, this impact would be reduced to a less than significant level with implementation of Mitigation Measures BIO-1(a)-SP and BIO-4-SP, that are applicable to the project. A projectspecific Delhi Sands Flower-Loving Fly (DSF) Habitat Suitability Assessment was prepared by ELMT Consulting, Inc. in December 2022. As outlined in this report, the project site is mapped by the US Department of Agriculture (USDA) Natural Resources Conservation Service (NRCS) as sporting Delhi fine sand soils in a band running north to south on the western and eastern boundary of the project site with the middle of the site supporting Hilmar loamy fine sand. However, since the project site has been continuously farmed for several decades with a variety of crops and disked between rotation of crops with the disking across the band of Delhi Sand soils at a 90-degree angle, the band of Delhi Sand soils that may have historically been present on the site has been thoroughly integrated into the larger areas of clay soils found on the site. Due to these historic and ongoing land uses, no undisturbed native plant community exist on the site. Due to the long-standing regime of crop rotation and disking, the small bands of Delhi Sand soils that was mapped as historically occurring on the site, has been thoroughly mixed with the clay soils and clean Delhi Sands are no longer present. The site is considered unsuitable habitat for DSF. Therefore, no adverse impacts to special status species are anticipated.

Mitigation Measure BIO-1(a)-SP: To ensure that avian Species of Concern, protected migratory species (e.g., Migratory Bird Treaty Act), or raptor species are not injured or disturbed by construction in the vicinity of nesting habitat, the project applicant shall implement the following measures:

- When feasible, all tree removal shall occur between August 30 and February 15 to avoid the breeding season of any raptor species that could be using the area, and to discourage hawks from nesting in the vicinity of an upcoming construction area. This period may be modified with the authorization of the California Department of Fish and Game (CDFG) [now California Department of Fish and Wildlife, CDFW]; or if it is not feasible to remove trees outside this window then, prior to the beginning of mass grading, including grading for major infrastructure improvements, during the period between February 15 and August 30, all trees and potential burrowing owl habitat within 250 feet of any grading or earthmoving activities shall be surveyed for active raptor nests or burrows by a qualified biologist no more than 30 days prior to disturbance. If active raptor nests or burrows are found, and the site is within 250 feet of potential construction activity, a fence shall be erected around the tree or burrow(s) at a distance of up to 250 feet, depending on the species, from the edge of the canopy to prevent construction disturbance and intrusions on the nest area. The appropriate buffer shall be determined by the City in consultation with CDFG [now CDFW].
- No construction vehicles shall be permitted within restricted areas (i.e., raptor protection zones), unless directly related to the management or protection of legally protected species.
- In the event that a nest is abandoned, despite efforts to minimize disturbance, and if the nestlings are still alive, the developer shall contact CDFG [CDFW] and, subject to CDFG [CDFW] approval fund the recovery and hacking (controlled release of captive reared young) of the nestling(s).
- If legally protected species nest is located in a tree designated for removal, the
 removal shall be deferred until after August 30, or until the adults and young of
 the year are no longer dependent on the nest site as determined by a qualified
 biologist.

Mitigation Measure BIO-2(a)-SP: Prior to any groundbreaking within the Specific Plan Area, mitigation fees shall be paid to a land conservancy selected to oversee habitat land acquisition in accordance with the settlement agreement between the City, Sierra Club, and Endangered Habitat League.

Mitigation Measure BIO-4-SP: The project applicant, in consultation with the California

Department of Fish and Game (CDFG) [now CDFW], shall conduct a pre-construction survey within the phases of the project site that are scheduled for construction activities. The survey shall be conducted by a qualified biologist to determine if western burrowing owls are occupying the project site. The survey shall be conducted no more than three weeks prior to grading of the project site.

If the above survey does not identify burrowing owls on the project site, then no further mitigation would be required. However, should western burrowing owls be found on the project site, the following measures shall be required:

The applicant shall avoid all potential western burrowing owl burrows that may be disturbed by project construction during the breeding season between February 15 and August 30 (the period when nest burrows are typically occupied by adults with eggs or young). Avoidance shall include the establishment of a 300-foot diameter non-disturbance buffer zone around any occupied burrows. The buffer zone shall only occur outside of the breeding season (September 1 through February 14).

Based on approval by the CDFG [CDFW], preconstruction and non-breeding season exclusion measures may be implemented to preclude burrowing owl occupation of the project site prior to project-related disturbance, such as grading). Burrowing owls may be passively excluded from burrows in the construction area by placing one-way doors in the burrows according to current CDFG [CDFW] protocol. The one-way doors must be in place for a minimum of three days. All burrows that may be occupied by burrowing owls, regardless of whether they exhibit signs of occupation, must be cleared. Burrows that have been cleared through the use of one-way doors shall then be closed or backfilled to prevent owls from entering the burrow. The one-way doors shall not be used more than two weeks before construction to ensure that owls do not re-colonize the area of construction.

<u>Mitigation</u>: No additional mitigation required. The Project will not result in any new, increased or substantially different impacts, other than those previously considered and addressed in the Countryside SP Certified EIR. No changes or additions to the Countryside SP Certified EIR analyses are necessary.

b. Have a substantial adverse effect on any riparian habitat or other sensitive natural community identified in local or regional plans, policies, regulations, or by the California Department of Fish and Game or U.S. Fish and Wildlife Service?

<u>Discussion of Effects</u>: The project site was previously analyzed in the Countryside SP Certified EIR and does not contain any riparian habitat or other sensitive natural community identified by the California Department of Fish & Game [CDFW] or U.S. Fish & Wildlife Service. Therefore, no adverse environmental impacts are anticipated.

<u>Mitigation</u>: No additional mitigation required. The Project will not result in any new, increased or substantially different impacts, other than those previously considered and addressed in the Certified Countryside SP EIR. No changes or additions to the Countryside SP Certified EIR analysis are necessary.

c. Have a substantial adverse effect on federally protected wetlands as defined by Section 404 of the Clean Water Act (including, but not limited to, marsh, vernal pool, coastal, etc.) through direct removal, filling, hydrological interruption, or other means?

<u>Discussion of Effects</u>: The project site was previously analyzed in the Countryside SP Certified EIR and no wetland habitat is present. Therefore, project implementation would have no impact on these resources.

<u>Mitigation</u>: No additional mitigation required. The Project will not result in any new, increased or substantially different impacts, other than those previously considered and addressed in the Countryside SP Certified EIR. No changes or additions to the Countryside SP Certified EIR analysis is necessary.

d. Interfere substantially with the movement of any native resident or migratory fish or wildlife species or with established native resident or migratory wildlife corridors, or impede the use of native wildlife nursery sites?

<u>Discussion of Effects</u>: The project site was previously analyzed in the Countryside SP Certified EIR and contains row crops and a nursery property that are bounded on all four sides by development. As a result, there are no wildlife corridors connecting this site to other areas. Therefore, no adverse environmental impacts are anticipated.

<u>Mitigation</u>: No additional mitigation required. The Project will not result in any new, increased or substantially different impacts, other than those previously considered and addressed in the Countryside SP Certified EIR. No changes or additions to the Countryside SP Certified EIR analysis is necessary.

e. Conflict with any local policies or ordinances protecting biological resources, such as a tree preservation policy or ordinance?

<u>Discussion of Effects</u>: The project site was previously analyzed in the Countryside SP Certified EIR which concluded that the implementation of the Specific Plan, in accordance with the mitigation measures contained within the Countryside SP EIR, would ensure that the proposed project would be in substantial conformance with the local applicable policies protecting biological resources. The applicable mitigation measures from the Countryside SP Certified EIR for the proposed project site are outlined above and with implementation, no adverse environmental impacts are anticipated.

<u>Mitigation</u>: No additional mitigation required. The Project will not result in any new, increased or substantially different impacts, other than those previously considered and addressed in the Countryside SP Certified EIR. No changes or additions to the Countryside SP Certified EIR analysis is necessary.

f. Conflict with the provisions of an adopted Habitat Conservation Plan (HCP), Natural Community Conservation Plan (NCCP), or other approved local, regional, or state habitat conservation plan?

<u>Discussion of Effects</u>: The project site was previously analyzed in the Countryside SP Certified EIR and as outlined in the Initial Study, the project site is not located within an adopted HCP, NCCP or other approved habitat conservation plan. The project site is not located within the DSF HCP, a 19-acre area near the intersection of Greystone Drive and the eastern City boundary. As a result, no adverse environmental impacts are anticipated.

<u>Mitigation</u>: No additional mitigation required. The Project will not result in any new, increased or substantially different impacts, other than those previously considered and

addressed in the Countryside SP Certified EIR. No changes or additions to the Countryside SP Certified EIR analysis is necessary.

- 5. CULTURAL RESOURCES. Would the project:
 - a. Cause a substantial adverse change in the significance of a historical resource as defined in Section 15064.5?

<u>Discussion of Effects</u>: The project site was previously analyzed in the Countryside SP Certified EIR and no historic or potentially historic resources were identified within the project site, as part of the Barth Farms property. Per the Cultural Resources Assessment (BCR Consulting, LLC., December 2022) of the project site, no cultural resources of any kind (including historic-period or prehistoric archaeological resources, or historic-period architectural resources) were identified. Therefore, no significant impact related to historical resources is anticipated.

<u>Mitigation</u>: No additional mitigation required. The Project will not result in any new, increased or substantially different impacts, other than those previously considered and addressed in the Countryside SP Certified EIR. No changes or additions to the Countryside SP Certified EIR analysis is necessary.

b. Cause a substantial adverse change in the significance of an archaeological resource pursuant to Section 15064.5?

<u>Discussion of Effects</u>: Per the Countryside SP Certified EIR, although an intensive pedestrian field survey was not conducted for Neighborhood 2 of the project site, the entire SP area has been subject to substantial disturbance over lengthy periods of time, as a result of livestock movement, livestock waste collection and disposal, agriculture, and other development that would have displaced potential surface and subsurface archaeological resources. Therefore, potential impacts to archaeological resources are not anticipated. Per the Cultural Resources Assessment (BCR Consulting, LLC., December 2022) an intensive pedestrian field survey of the project site was conducted and no cultural resources of any kind (including historic-period or prehistoric archaeological resources, or historic-period architectural resources) were identified. Therefore, no significant impact related to archaeological resources are anticipated. Per the Countryside SP Certified EIR, despite the lack of documented resources in the vicinity, the possibility of discovering archaeological remains during excavation for future projects within the Specific Plan area cannot be completely discounted. No provisions exist for the recovery of previously unknown archaeological resources as a result of ground-disturbing activities associated with site preparation and construction and therefore mitigation measures CUL-2 (a-c)-SP are applicable to the project and would reduce impacts to unknown archaeological resources to a less than significant level.

Mitigation Measure CUL-2(a)-SP: Prior to site preparation or grading activities, construction personnel shall be informed of the potential for encountering unique archaeological resources. This shall include the provision of written materials to familiarize personnel with the range of resources that might be expected, the type of activities that may result in impacts, and the legal framework of cultural resources protection. All construction personnel shall be instructed to stop work in the vicinity of a potential discovery until a qualified archaeologist assess the significance of the find and implements appropriate measures to protect or scientifically remove the find. Construction personnel shall also be informed that unauthorized collection of archaeological resources is prohibited.

Mitigation Measure CUL-2(b)-SP: Prior to site preparation and grading activities, the

applicant shall retain a qualified (SOPA certified) archaeologist to monitor earth-disturbing activities. The frequency of monitoring shall occur at the discretion of the archaeologist, based upon site condition or other relevant factors. The archaeologist shall also be available on-call to assess any potential resources that may be exposed or discovered when the archaeologist is not present.

Mitigation Measure CUL-2(c)-SP: For any potential archaeological resource uncovered during construction, a qualified archaeologist shall first determine whether it is a "unique archaeological resource" under Public Resources Code Section 21083.2(g). If the archaeological resource is determined to be a "unique archaeological resource," the archaeologist shall formulate a mitigation plan in consultation with the campus that satisfies the requirements of Section 21083.2 of CEQA. If the archaeologist determines that the archaeological resources is not a unique archaeological resource, the archaeologist may record the site and submit the recordation form to the California Historic Resources Information System South Central Coastal Information Center. The archaeologist shall prepare a report of the results of any study prepared as part of a mitigation plan, following accepted professional practice. Copies of the report shall be submitted to the University and to the California Historic Resources Information System San Bernardino Archaeological Information Center.

<u>Mitigation</u>: No additional mitigation required. The Project will not result in any new, increased or substantially different impacts, other than those previously considered and addressed in the Countryside SP Certified EIR. No changes or additions to the Countryside SP Certified EIR analysis is necessary.

c. Disturb any human remains, including those interred outside of dedicated cemeteries?

<u>Discussion of Effects</u>: Per the Countryside SP Certified EIR, no archaeological materials, including human burials, have been discovered in the Countryside Specific Plan Area. However, archaeological contexts are known in the general New Model Colony (Ontario Ranch) area, and the potential still exists for such resources to be present in the Countryside Specific Plan Area. Excavation during project related construction activities would have the potential to disturb unknown/undiscovered human remains. Human burials, in addition to being potential archaeological resources, have specific provisions for treatment in Section 5097 of the California Public Resources Code (P.R.C). Disturbing human remains could violate the health code, as well as destroy the resource, which would result in a potentially significant impact. As such, mitigation measure MM CUL-4-SP is proposed to reduce this impact to a less-than-significant level.

Mitigation Measure CUL-4-SP: In the event of the discovery of a burial, human bone, or suspected human bone, all excavation or grading in the vicinity of the find shall halt immediately, the area of the find shall be protected, and the University immediately shall notify the San Bernardino County Coroner of the find and comply with the provisions of P.R.C. Section 5097 with respect to Native American involvement, burial treatment, and re-burial, if necessary.

<u>Mitigation</u>: No additional mitigation required. The Project will not result in any new, increased or substantially different impacts, other than those previously considered and addressed in the Countryside SP Certified EIR. No changes or additions to the Countryside SP Certified EIR analysis is necessary.

6. ENERGY. Would the project:

a. Result in potentially significant environmental impact due to wasteful, inefficient, or unnecessary consumption of energy resources, during project construction or operation?

Discussion of Effects: At the time the Countryside SP Certified EIR was prepared, impacts related to wasteful, inefficient, or unnecessary consumption of energy resources was not included in the CEQA Guidelines Appendix G checklist and therefore it did not identify any significant impacts related to wasteful, inefficient, or unnecessary consumption of energy. The subject site was previously analyzed in the TOP 2050 Certified SEIR. The TOP 2050 designates the project site's northern parcel as Medium Density Residential (MDR) and the southern parcel is designated as Low Medium Density Residential (LMDR), which allows for a combined total of 217-484 dwelling units on the 23.2-acre site. As the proposed project includes 265 units, it is consistent with these TOP land use designations and the associated number of dwelling units, for which impacts were evaluated in the TOP 2050 Certified SEIR. As outlined in the TOP 2050 Certified SEIR, regulatory compliance (e.g., Building Energy Efficiency Standards, CALGreen, Renewable Portfolio standard (RPS), and Corporate Average Fuel Economy (CAFE) standards) will increase building energy efficiency and vehicle fuel efficiency and reduce building energy demand and transportationrelated fuel usage. Additionally, the TOP 2050 includes policies related to land use and transportation planning and design, energy efficiency, public and active transit, and renewable energy generation that will contribute to minimizing building and transportation-related energy demands overall and demands on nonrenewable sources of energy. Implementation of the policies in TOP 2050 and Community Climate Action Plan (CCAP) policies, in conjunction with regulatory requirements would endure that energy demand associated with growth under TOP 2050 would not be inefficient, wasteful, or unnecessary. As no significant energy impacts were identified, no mitigation measures are warranted.

<u>Mitigation</u>: No additional mitigation required. The Project will not result in any new, increased or substantially different impacts, other than those previously considered and addressed in the TOP 2050 Certified SEIR. No changes or additions to the TOP 2050 Certified SEIR analyses are necessary.

b. Conflict with or obstruct a state or local plan for renewable energy or energy efficiency?

Discussion of Effects: At the time the Countryside SP Certified EIR was prepared, impacts related to wasteful, inefficient, or unnecessary consumption of energy resources was not included in the CEQA Guidelines Appendix G checklist and therefore it did not identify any significant impacts related to wasteful, inefficient, or unnecessary consumption of energy. The subject site was previously analyzed in the TOP 2050 Certified SEIR. The project site's northern parcel is designated as Medium Density Residential (MDR) and the southern parcel is designated as Low Medium Density Residential (LMDR), in TOP 2050, which allows for a combined total of 217-484 dwelling units on the 23.2-acre site. As the proposed project includes 265 units, it is consistent with these TOP land use designations and the associated number of dwelling units, for which impacts were evaluated in the TOP 2050 Certified SEIR. As outlined in the TOP 2050 Certified SEIR, the state's electricity grid is transitioning to renewable energy under California's RPS Program. Renewable sources of electricity include wind, small hydropower, solar, geothermal, biomass, and biogas. The statewide RPS requirements do not directly apply to individual development projects, but to utilities and energy providers such as Southern California Edison (SCE), whose compliance with RPS requirements would contribute to the State of California objective of transitioning to renewable energy. The land uses in the TOP 2050 would comply with the current and future iterations of the Building Energy Efficiency Standards and CALGreen. Furthermore, TOP 2050 includes Environmental Resources Element policies (AR3-1, ER3-2, ER3-3, ER3-4, ER3-5 and ER3-6) and Safety Element policies (S9-1, S9-2, and S9-3) which would support the statewide goal of transitioning the electricity grid to renewable sources and employ best practices regarding energy-saving

standards. The TOP 2050 would not conflict with or obstruct implementation of California's RPS program.

<u>Mitigation</u>: No additional mitigation required. The Project will not result in any new, increased or substantially different impacts, other than those previously considered and addressed in the TOP 2050 Certified SEIR. No changes or additions to the TOP 2050 Certified SEIR analyses are necessary.

7. GEOLOGY & SOILS. Would the project:

- a. Expose people or structures to potential substantial adverse effects, including the risk of loss, injury or death involving:
- i. Rupture of a known earthquake fault, as delineated on the most recent Alquist-Priolo Earthquake Fault Zoning Map issued by the State Geologist for the area or based on other substantial evidence of a known fault? Refer to Division of Mines and Geology Special Publication 42.

<u>Discussion of Effects</u>: Per the Countryside SP Certified EIR, the project site is located outside the Fault Rupture Hazard Zone (formerly Alquist-Priolo zone) and is approximately 6 miles from the nearest fault line, the Chino-Central Avenue Fault. The project site, however, is in a seismically active region and seismic hazards must be taken into account in the design and construction of the residential structures proposed in the SP. As determined by the Preliminary Geotechnical Evaluation (LGC Geotechnical, Inc., April 2022) for this Project, the subject site is not located within an Alquist-Priolo Earthquake Fault Zone and no faults were identified on the site during the site evaluation. The possibility of damage due to ground rupture is considered low since no active faults are known to cross the site. The Countryside SP Certified EIR concluded that implementation of mitigation measures MM G-1 and MM GEO-1-SP would reduce impacts from seismic hazards to less than significant levels. Mitigation measures MM G-1 and MM GEO-1-SP that are applicable to the project and shall be implemented include:

Mitigation Measure G-1: The City shall develop (pull together from existing materials) a Grading and Geotechnical Investigation Standards manual which will be available to developers and consultants in order to ensure the minimum proper soils engineering and engineering geologic study for all sites where grading will occur. Together these standards and policies should effectively mandate proper studies before development approval, in which grading, foundations, and slope stability would be analyzed and any potential hazards identified. Mitigation of the potential hazards would occur through the proper application of recommendations arising from these studies. Topics shall include but not necessarily be limited to soils engineering and foundations, slope stability, erosion, liquefaction/dynamic settlement, shallow groundwater, and fault location/ activity. This manual shall be available at the permit stage prior to initial feasibility and design studies in order to enhance (streamline) the development review and environmental review processes.

Mitigation Measure GEO-1-SP: A final design geotechnical report shall be prepared for the proposed development to provide structure-specific geotechnical recommendations. The final report shall address all issues initially covered int eh Preliminary Geotechnical Report. Final recommendations on earthwork, spread footings with slabs-on-grade, reinforced mat foundations, post-tensioned mats, friction piles, cathedral retaining (basement) walls, and measures to address soil corrosion shall be identified. The final report shall specify foundation recommendations to ensure issues associated with underlying soils are

addressed. Construction of the project shall comply with all recommendations in the final geotechnical report.

<u>Mitigation</u>: No additional mitigation required. The Project will not result in any new, increased or substantially different impacts, other than those previously considered and addressed in the Certified Countryside SP EIR. No changes or additions to the Countryside SP Certified EIR analysis is necessary.

ii. Strong seismic ground shaking?

<u>Discussion of Effects</u>: As determined by the Preliminary Geotechnical Evaluation (LGC Geotechnical, Inc., April 2022) for this Project, no faults were identified on the site during the site evaluation. The possibility of damage due to ground rupture is considered low since no active faults are known to cross the site. The main seismic hazard that may affect the site is ground shaking from one of the active regional faults. The subject site will likely experience strong seismic ground shaking during its design life. The Countryside SP Certified EIR concluded that implementation of mitigation measures MM G-1 and MM GEO-1-SP would reduce impacts from seismic hazards to less than significant levels.

<u>Mitigation</u>: No additional mitigation required. The Project will not result in any new, increased or substantially different impacts, other than those previously considered and addressed in the Countryside SP Certified EIR. No changes or additions to the Countryside SP Certified EIR analysis is necessary.

iii. Seismic-related ground failure, including liquefaction?

<u>Discussion of Effects</u>: As identified in the Countryside SP Certified EIR, groundwater saturation of sediments is required for earthquake induced liquefaction. In general, groundwater depths shallower than 50 feet to the surface can cause the highest liquefaction susceptibility. The risk of liquefaction in the immediate project area is low due to a depth to groundwater of greater than 100 feet below ground (fbg). Therefore, the liquefaction potential within the project area is minimal. Implementation of The Ontario Plan strategies, Uniform Building Code and Ontario Municipal Code would reduce impacts to a less than significant level.

<u>Mitigation</u>: No additional mitigation required. The Project will not result in any new, increased or substantially different impacts, other than those previously considered and addressed in the Countryside SP Certified EIR. No changes or additions to the Certified Countryside SP Certified EIR analysis is necessary.

iv. Landslides?

<u>Discussion of Effects</u>: Per the Preliminary Geotechnical Evaluation (LGC Geotechnical, Inc., April 2022), regional geologic mapping and local topographic expressions do not indicate the presence of large-scale landslides within or adjacent to the project area. Therefore, the project would not expose people or structures to potential adverse effects, including the risk of loss, injury, or death involving landslides due to the relatively flat topography of the project site making the chance of landslides remote. Implementation of The Ontario Plan strategies, Uniform Building Code and Ontario Municipal Code would reduce impacts to a less than significant level.

<u>Mitigation</u>: No additional mitigation required. The Project will not result in any new, increased or substantially different impacts, other than those previously considered and addressed in the Countryside SP Certified EIR. No changes or additions to the Countryside SP

Certified EIR analysis is necessary.

b. Result in substantial soil erosion or the loss of topsoil?

<u>Discussion of Effects</u>: Soil erosion and loss of topsoil has been previously analyzed by the Countryside SP Certified EIR and found to be less than significant. All construction activity for this Project will comply with Chapter 29 of the CBC, which regulates excavation activities and construction of foundations and retaining walls, as well as Chapter 70 of the CBC, which regulates grading activities, including drainage and erosion control. Compliance with City permit and CBC requirements would minimize effects from erosion. The proposed project would also be implemented in accordance with SOI GPA Policies 21.2.1, 22.1.3 and 22.1.6 (SOI GPA EIR MM G-1). The noted policies and MM G-1 both address erosion impacts through investigation, monitoring, and mitigation, and are designed to reduce potentially substantial adverse effects resulting from soil erosion during all phases of project development, implementation, and operation. In addition, project-specific measures MM GEO-2(a)-SP, MM GEO-2(b)-SP, and MM GEO-2(c)-SP from the Countryside SP Certified EIR are applicable and shall be implemented to ensure that specific construction-related erosion risks are further reduced.

Mitigation Measure GEO-2(a)-SP: Erosion control shall be employed and maintained on all vacant areas of the project site that have been graded.

Mitigation Measure GEO-2(b)-SP: The project applicant shall submit a Notice of Intent (NOI) to the State Water Resources Control Board (SWRCB) for coverage under the Statewide General Construction Activity Stormwater Permit and shall comply with all applicable requirements, including the preparation of a Stormwater Pollution Prevention Plan (SWPPP). A copy of the NOI shall be submitted to the City prior to issuance of a grading permit.

Mitigation Measure GEO-2(c)-SP: An erosion control plan shall be reviewed and approved by the City of Ontario prior to issuance of grading permits.

<u>Mitigation</u>: No additional mitigation required. The Project will not result in any new, increased or substantially different impacts, other than those previously considered and addressed in the Countryside SP Certified EIR. No changes or additions to the Countryside SP Certified EIR analysis is necessary.

c. Be located on a geologic unit or soil that is unstable, or that would become unstable as a result of the project, and potentially result in on- or off-site landslide, lateral spreading, subsidence, liquefaction or collapse?

<u>Discussion of Effects</u>: As outlined in the Countryside SP Certified EIR, slope instability is not expected to pose constraints on development because the SP area is relatively flat. The Project will not create greater landslide potential impacts than were identified in the Countryside SP Certified EIR. In addition, the Project would not result in the location of development on a geologic unit or soil that is unstable, or that would become unstable because as previously discussed, the potential for liquefaction and landslides associated with the project is less than significant. The Preliminary Geotechnical Evaluation (LGC Geotechnical, Inc., April 2022) also concludes project site soils are not generally susceptible to liquefaction due to the lack of groundwater in the upper 50 feet, isolated dry sand settlement is estimated to be 1-inch or less, and site soils are anticipated to have very low expansion potential. The Preliminary Geotechnical Evaluation indicates that the recommendations contained therein are considered preliminary and should be confirmed upon

completion of grading and earthwork operations. With implementation of The Ontario Plan strategies, Uniform Building Code, Ontario Municipal Code, and Mitigation Measure GEO-1-SP would reduce impacts to a less than significant level.

<u>Mitigation</u>: No additional mitigation required. The Project will not result in any new, increased or substantially different impacts, other than those previously considered and addressed in the Countryside SP Certified EIR. No changes or additions to the Countryside SP Certified EIR analysis is necessary.

d. Be located on expansive soil, as defined in Table 18-1-B of the Uniform Building Code (1994), creating substantial risks to life or property?

<u>Discussion of Effects</u>: According to the Countryside SP Certified EIR, the majority of Ontario, including the project site, is located on alluvial and eolian soil deposits. These types of soils are not considered to be expansive. The Preliminary Geotechnical Evaluation (LGC Geotechnical, Inc., April 2022) also concludes project site soils are anticipated to have very low expansion potential. With implementation of The Ontario Plan strategies, Uniform Building Code, Ontario Municipal Code, and Mitigation Measure GEO-1-SP would reduce impacts to a less than significant level.

<u>Mitigation</u>: No additional mitigation required. The Project will not result in any new, increased or substantially different impacts, other than those previously considered and addressed in the Countryside SP Certified EIR. No changes or additions to the Countryside SP Certified EIR analysis is necessary.

e. Have soils incapable of adequately supporting the use of septic tanks or alternative wastewater disposal systems where sewers are not available for the disposal of wastewater?

<u>Discussion of Effects</u>: Per the Countryside SP Certified EIR, the area is served by the local sewer system and the use of septic tanks or alternative waste disposal systems is not proposed. There will be no impact to the sewage system. There would be no impact related to having soils incapable of inadequately supporting septic tanks or alternative waste disposal systems.

<u>Mitigation</u>: No additional mitigation required. The Project will not result in any new, increased or substantially different impacts, other than those previously considered and addressed in the Countryside SP Certified EIR. No changes or additions to the Countryside SP Certified EIR analysis is necessary.

f. Directly or indirectly destroy a unique paleontological resource or site or unique geologic feature?

<u>Discussion of Effects</u>: Per the Countryside SP Certified EIR, potential disturbance or damage to undocumented archaeological resources, undocumented paleontological resources, or human remains could occur and would be reduced to less than significant levels through implementation of Mitigation Measure MM CUL-3(c)-SP.

Mitigation Measure CUL-3(c)-SP: For any potential paleontological resource uncovered during construction, a qualified paleontologist shall first determine whether it is a "unique resource". If the paleontological resource is determined to be a "unique resource," the paleontologist shall formulate a mitigation plan in consultation with the City that satisfies the requirements off the Conformable Mitigation Guidelines of the Society of Vertebrate Paleontology (News Bulletin Number 163, January 1995). If the paleontologist determines

that the paleontological resource is not a unique resource, the paleontologist may record the site and submit the recordation form to the Natural History Museum of San Bernardino County. The paleontologist shall prepare a report of the results of any study prepared as part of a mitigation plan, following accepted professional practice. Copies of the report shall be submitted to the City of Ontario and to the Natural History Museum of San Bernardino County.

<u>Mitigation</u>: No additional mitigation required. The Project will not result in any new, increased or substantially different impacts, other than those previously considered and addressed in the Countryside SP Certified EIR. No changes or additions to the Countryside SP Certified EIR analysis is necessary.

8. GREENHOUSE GAS EMISSIONS. Would the project:

a. Generate greenhouse gas emissions, either directly or indirectly, that may have a significant impact on the environment?

Discussion of Effects: The subject site was previously analyzed in the TOP 2050 Certified SEIR. The project site's northern parcel is designated as Medium Density Residential (MDR) and the southern parcel is designated as Low Medium Density Residential (LMDR), in TOP 2050, which allows for a combined total of 217-484 dwelling units on the 23.2-acre site. As the proposed project includes 265 units, it is consistent with these TOP land use designations and the associated number of dwelling units, for which impacts were evaluated in the TOP 2050 Certified SEIR. As outlined in the TOP 2050 Certified SEIR, the Greenhouse Gas (GHG) evaluation was prepared in accordance with the requirements of CEQA to determine if significant GHG impacts are likely to occur from future development accommodated by TOP 2050. With implementation of the CCAP, the city would achieve the Executive Order (EO) S-03-05 GHG emissions reduction targets, resulting in an 80 percent decrease in GHG emissions in the city by 2050 from existing conditions, and would make substantial progress toward the State's carbon neutrality goals under EO B-55-18. The TOP 2050, which includes the CCAP, would reduce GHG emissions impacts compared to the TOP 2010, and impacts would be less than significant.

<u>Mitigation</u>: No additional mitigation required. The Project will not result in any new, increased or substantially different impacts, other than those previously considered and addressed in the TOP 2050 Certified SEIR. No changes or additions to the TOP 2050 Certified SEIR analyses are necessary.

b. Conflict with an applicable plan, policy or regulation adopted for the purpose of reducing the emissions of greenhouse gases?

Discussion of Effects: The subject site was previously analyzed in the TOP 2050 Certified SEIR. The project site's northern parcel is designated as Medium Density Residential (MDR) and the southern parcel is designated as Low Medium Density Residential (LMDR), in TOP 2050, which allows for a combined total of 217-484 dwelling units on the 23.2-acre site. As the proposed project includes 265 units, it is consistent with these TOP land use designations and the associated number of dwelling units, for which impacts were evaluated in the TOP 2050 Certified SEIR. As outlined in the TOP 2050 Certified SEIR, future development under the TOP 2050 would be consistent with applicable plans adopted for the purpose of reducing GHG emissions, including California Air Resources Board's (CARB) Scoping Plan and Southern California Association of Governments (SCAG) Connect SoCal. Implementation of TOP 2050 would not obstruct implementation of the CARB Scoping Plan or interfere with SCAG's ability to implement the regional strategies in Connect SoCal and impacts are less than significant.

Mitigation Required: No additional mitigation required. The Project will not result in any new, increased or substantially different impacts, other than those previously considered and addressed in the TOP 2050 Certified SEIR. No changes or additions to the TOP 2050 Certified SEIR analyses are necessary.

9. HAZARDS & HAZARDOUS MATERIALS. Would the project:

a. Create a significant hazard to the public or the environment through the routine transport, use or disposal of hazardous materials?

Discussion of Effects: Per the Countryside SP Certified EIR, due to the current and historic uses of the site, including extensive dairy and agricultural operations, the potential exists for hazardous materials to be encountered over the entirety of the site. Specific Plan build out would result in grading of approximately 178 acres of land and demolition of various existing structures. Disturbance of soils and demolition of structures could result in the exposure of construction workers, residential occupants, or parkland/paseo users to health or safety risks if contaminated structures, soils, and/ or groundwater are encountered during construction or maintenance. Exposure to contaminated structures, soil, or groundwater could occur from any of the following: 1) asbestos-containing materials and lead-based paints in on-site structures, pipes, etc.; 2) pesticides/herbicides in the soil; 3) chlorinated solvent plume in the groundwater beneath the site; 4) soil contamination from polychlorinated biphenyl (PCB) in areas with transformers; 5) petroleum hydrocarbon (TPH)-contaminated areas of soil adjacent to above-ground storage tanks (ASTs) on the site; or 6) unknown contaminants not previously identified. The Countryside SP Certified EIR included Mitigation Measure MM HM-1, that requires completion of a Phase I Environmental Site Assessment (ESA) for all areas on-site to screen the site for further contamination potential. A Phase I ESA and Shallow Soil Sampling (Stantec, December 2022) was conducted for the proposed project site (Neighborhood 2) in compliance with Mitigation Measure MM HM-1. As the site was used for agriculture, application of pesticide and herbicide was anticipated and the potential for accumulation of organochloride pesticide (OCPs) and heavy metals (lead and arsenic) that are common with herbicide application in shallow soils. A shallow soils assessment indicated all OCPs, lead, and arsenic that were detected were below all applicable screening levels. The project site also has empty fuel tanks, waste oil drums, and an approximately 500-gallon diesel fuel storage tank. A shallow soil sampling was conducted to evaluate the potential release to the subsurface in these areas. There were no detections of TPH or volatile organic compounds (VOCs). Therefore, OCPs, arsenic, lead, TPH and VOCs are not considered a concern at the site and no further investigation or need for remediation is necessary. The proposed Project would not result in the routine handling, use, or disposal of hazardous materials, with the limited exception of standard household cleaning products inside residences, chlorine and filters used in pools, and the limited application of pesticides associated with residential landscaping and maintenance practices. As outlined in the Countryside SP Certified EIR, the standard conditions of approval for the City of Ontario include compliance with all applicable federal, State, and local regulations pertaining to the handling, storing, applying, and disposing of all pest control, herbicide, insecticide, and other similar substances as well as compliance by the applicant to certify that all deleterious materials, particularly organic residue from dairy, farming, or agricultural activity, have been removed, properly disposed of, and will not impact the development during the project's life. Further in the event of a disaster or an incident requiring complex coordination, pre-selected and trained hazardous materials personnel, in conjunction with City and County firefighters, would respond to any hazardous materials incident or illegal hazardous waste disposal complaint. Therefore, no significant long-term operational emissions hazard to the public, including any nearby school, or the environment is anticipated through the routine transport, use, or disposal of hazardous materials associated with the operation of residential development.

<u>Mitigation</u>: This impact would be less than significant per the Countryside SP Certified EIR and Phase I ESA and Shallow Soil Sampling (Stantec, December 2022) and no additional mitigation required. The Project will not result in any new, increased or substantially different impacts, other than those previously considered and addressed in the Countryside SP Certified EIR. No changes or additions to the Countryside SP Certified EIR analysis is necessary.

b. Create a significant hazard to the public or the environment through reasonably foreseeable upset and accident conditions involving the release of hazardous materials into the environment?

Discussion of Effects: The proposed Project does not include the use of hazardous materials or volatile fuels. In addition, there are no known stationary commercial or industrial land uses within close proximity to the subject site, which use/store hazardous materials to the extent that they would pose a significant hazard to visitors/occupants to the subject site, in the event of an upset condition resulting in the release of a hazardous material. As outlined above under threshold 9.a. above, per the Countryside SP Certified EIR, Specific Plan build out would result in grading of approximately 178 acres of land and demolition of various existing structures. Disturbance of soils and demolition of structures could result in the exposure of construction workers, residential occupants, or parkland/paseo users to health or safety risks if contaminated structures, soils, and/ or groundwater are encountered during construction or maintenance. The Countryside SP Certified EIR included Mitigation Measure MM HM-1, that requires completion of a Phase I ESA for all areas on-site to screen the site for further contamination potential. A Phase I ESA and Shallow Soil Sampling (Stantec, December 2022) was conducted for the proposed project site (Neighborhood 2) in compliance with Mitigation Measure MM HM-1 and confirmed that all OCPs, lead, and arsenic that were detected were below all applicable screening levels and there were no detections of TPH or VOCs. Therefore, OCPs, arsenic, lead, TPH and VOCs are not considered a concern at the site and no further investigation or need for remediation is necessary. The proposed Project would not result in the routine handling, use, or disposal of hazardous materials, with the limited exception of standard household cleaning products inside residences, chlorine and filters used in pools, and the limited application of pesticides associated with residential landscaping and maintenance practices. As outlined in the Countryside SP Certified EIR, the standard conditions of approval for the City of Ontario include compliance with all applicable federal, State, and local regulations pertaining to the handling, storing, applying, and disposing of all pest control, herbicide, insecticide, and other similar substances as well as compliance by the applicant to certify that all deleterious materials, particularly organic residue from dairy, farming, or agricultural activity, have been removed, properly disposed of, and will not impact the development during the project's life. Further in the event of a disaster or an incident requiring complex coordination, pre-selected and trained hazardous materials personnel, in conjunction with City and County firefighters, would respond to any hazardous materials incident or illegal hazardous waste disposal complaint. Therefore, no significant long-term operational emissions hazard to the public, including any nearby school, or the environment is anticipated through the routine transport, use, or disposal of hazardous materials associated with the operation of residential development.

<u>Mitigation</u>: This impact would be less than significant per the Countryside SP Certified EIR and Phase I ESA and Shallow Soil Sampling (Stantec, December 2022) and no additional mitigation required. The Project will not result in any new, increased or substantially different impacts, other than those previously considered and addressed in the Countryside SP Certified EIR. No changes or additions to the Countryside SP Certified EIR analysis is necessary.

c. Emit hazardous emissions or handle hazardous or acutely hazardous materials, substances,

or waste within one-quarter mile of an existing or proposed school?

Discussion of Effects: Per the Countryside SP Certified EIR, the SP area is located within onequarter mile of Ranch View Elementary School, which is located directly southeast of the proposed project site at 3300 Old Archibald Ranch Road. Construction and operation of the proposed project would develop residential units in a planned community and would not include the processing or storage any acutely hazardous materials. A Phase I ESA and Shallow Soil Sampling (Stantec, December 2022) was conducted for the proposed project site (Neighborhood 2) and concluded there are no contaminated soils or otherwise hazardous materials. As outlined in the Countryside SP Certified EIR, the standard conditions of approval for the City of Ontario include compliance with all applicable federal, State, and local regulations pertaining to the handling, storing, applying, and disposing of all pest control, herbicide, insecticide, and other similar substances as well as compliance by the applicant to certify that all deleterious materials, particularly organic residue from dairy, farming, or agricultural activity, have been removed, properly disposed of, and will not impact the development during the project's life. Further in the event of a disaster or an incident requiring complex coordination, pre-selected and trained hazardous materials personnel, in conjunction with City and County firefighters, would respond to any hazardous materials incident or illegal hazardous waste disposal complaint. Therefore, no significant long-term operational emissions hazard to the public, including any nearby school, or the environment is anticipated with the operation of residential development. As such, the proposed project would have less than significant impacts on the adjacent school.

<u>Mitigation</u>: This impact would be less than significant per the Countryside SP Certified EIR and Phase I ESA and Shallow Soil Sampling (Stantec, December 2022) and no additional mitigation required. The Project will not result in any new, increased or substantially different impacts, other than those previously considered and addressed in the Countryside SP Certified EIR. No changes or additions to the Countryside SP Certified EIR analysis is necessary.

d. Be located on a site which is included on a list of hazardous materials sites compiled pursuant to Government Code Section 65962.5 and, as a result, would it create a significant hazard to the public or the environment?

<u>Discussion of Effects</u>: Per the California Environmental Protection Agency (Cal EPA) website calepa.ca.gov/sitecleanup/corteselist/ the following data resources provide information regarding facilities or sites identified as meeting the "Cortese List" requirements: List of Hazardous Waste and Substances sites from the California Department of Toxic Substances Control (DTSC) EnviroStor database, list of leaking underground storage tank sites from the State Water Board's GeoTracker database, list of solid waste disposal sites identified by the Water Board with waste constituents above hazardous waste levels outside the waste management unit, list of active Cease and Desist Orders (CDO) and Cleanup and Abatement Orders (CAO) from the list from the State Water Board, and list of hazardous waste facilities subject to corrective action pursuant to Section 25187.5 of the Health and Safety Code identified by DTSC. Per the Phase I ESA and Shallow Soil Sampling (Stantec, December 2022), Neighborhood 2, the proposed project site, is not listed on the hazardous materials site compiled pursuant to Government Code Section 65962.5. Therefore, the project would not create a hazard to the public or the environment and no impact is anticipated.

<u>Mitigation</u>: No additional mitigation required. The Project will not result in any new, increased or substantially different impacts, other than those previously considered and addressed in the Countryside SP Certified EIR. No changes or additions to the Countryside SP Certified EIR analysis is necessary.

e. For a project located within the safety zone of the airport land use compatibility plan for ONT or Chino Airports, would the project result in a safety hazard for people residing or working in the project area?

<u>Discussion of Effects</u>: As outlined in the Initial Study of the Countryside SP Certified EIR, the southern boundary of the SP area is approximately 2.5 miles northwest of the Chino Airport. In addition, the SP area is not located within 2 miles of the Ontario International Airport. Therefore, the project would not result in a safety hazard for people residing or working in a safety zone of an airport land use compatibility plan.

<u>Mitigation</u>: No additional mitigation required. The Project will not result in any new, increased or substantially different impacts, other than those previously considered and addressed in the Countryside SP Certified EIR. No changes or additions to the Countryside SP Certified EIR analysis is necessary.

f. For a project within the vicinity of a private airstrip, would the project result in a safety hazard for people residing or working in the project area?

<u>Discussion of Effects</u>: The closest airports and/or airstrips to the project site are the Chino Airport and the Ontario International Airport, there are no other airports or private airstrips in the vicinity of the project site. Therefore, the project would not result in a safety hazard for people residing or working in the vicinity of a private airstrip.

<u>Mitigation</u>: No additional mitigation required. The Project will not result in any new, increased or substantially different impacts, other than those previously considered and addressed in the Countryside SP Certified EIR. No changes or additions to the Countryside SP Certified EIR analysis is necessary.

g. Impair implementation of or physically interfere with an adopted emergency response plan or emergency evacuation plan?

<u>Discussion of Effects</u>: The City's Safety Element, as contained within TOP 2050, includes policies and procedures to be administered in the event of a disaster. TOP seeks interdepartmental and inter-jurisdictional coordination and collaboration to be prepared for, respond to and recover from every day and disaster emergencies. In addition, the project will comply with the requirements of the Ontario Fire Department and all City requirements for fire and other emergency access. Because the project is required to comply with all applicable City codes, any impacts would be reduced to a less than significant level.

<u>Mitigation</u>: No additional mitigation required. The Project will not result in any new, increased or substantially different impacts, other than those previously considered and addressed in the TOP 2050 Certified SEIR. No changes or additions to the TOP 2050 Certified SEIR analyses are necessary.

h. Expose people or structures to a significant risk of loss, injury or death involving wildland fires, including where wildlands are adjacent to urbanized areas or where residences are intermixed with wildlands?

<u>Discussion of Effects</u>: According to the Countryside SP Certified EIR, additional development of the projects area could increase exposure of people and structures to a risk of loss, injury, or death involving wildland fires due to its proximity to undeveloped land. Eucalyptus trees adjacent to the SP area are a source of fuel for wildland fires, and fuel management of these

eucalyptus stands has been limited due to lack of urban development in the area. The proposed project could place additional residential units in close proximity to the eucalyptus stands, a known fire hazard. If a wildland fire were to occur, the proposed project would increase the number of persons and residences threatened by such an event. However, the adjacent Cucamonga Creek Channel could serve as a fire brake. In addition, the expansion of the access and circulation within the projects area to include paseos and paved roads would also serve as fire brakes while improving the ability of the City to respond to a fire and reduce the potential hazard of wildland fires to people or structures. The mitigation measures in the Countryside SP Certified EIR applicable to the proposed project and shall be implemented to reduce impacts to less than significant are HM-5(a)-SP through HM-5(d)-SP, as outlined below.

Mitigation Measure HM-5(a)-SP: Landscaping around development areas adjacent to open space shall minimize dense vegetation immediately adjacent to structural development. Specifically, 12 to 18 inches of bare ground shall be kept between structures and grasses or other vegetation.

Mitigation Measure HM-5(b)-SP: In order to maintain a fire break between the undeveloped areas and structures, fuel management setbacks shall be 10 feet from each side of a road and 30 feet from structures.

Mitigation Measure HM-5(c)-SP: Grass and low-to-ground vegetation (e.g., weeds) in proximity to structures shall be kept no more than 6 inches high.

Mitigation Measure HM-5(d)-SP: Design of residential structures shall incorporate appropriate fire suppression systems into building design, which may include fire sprinkler systems, tempered or multiple pane windows, and fire-retardant materials for roofs, exterior walls and siding.

<u>Mitigation</u>: With implementation of mitigation measures MM HM-5(a-d)-SP, this impact would be less than significant per the Countryside SP Certified EIR and no additional mitigation required. The Project will not result in any new, increased or substantially different impacts, other than those previously considered and addressed in the Countryside SP Certified EIR. No changes or additions to the Countryside SP Certified EIR analysis are necessary.

10. HYDROLOGY & WATER QUALITY. Would the project:

a. Violate any water quality standards or waste discharge requirements or otherwise substantially degrade surface or ground water quality?

<u>Discussion of Effects</u>: Per the Countryside SP Certified EIR, implementation of Best Management Practices (BMPs) identified in both the Water Quality Management Plan (WQMP) and the Storm Water Pollution Prevention Plan (SWPPP) and in accordance with the NPDES permit will provide facilities and programs designed to control contaminants in urban runoff from entering the local and regional surface drainage systems and contributing to water quality degradation. Therefore, with the incorporation of mitigation measures applicable to the project (MM WQ-1 through WQ-8) and compliance with applicable permit requirements, all impacts related to water quality would be reduced to less than significant.

Mitigation Measure WQ-1: Prior to the issuance of grading permits, project developers shall submit a final drainage plan for each proposed project for review and approval by the City Engineer.

Mitigation Measure WQ-2: Prior to the issuance of grading permits, project developers shall ensure that coordination between the City of Ontario and the San Bernardino County Flood Control District has been undertaken to demonstrate the ability of the project to meet County flood control requirements.

Mitigation Measure WQ-3: Prior to the issuance of building permits, project developers shall submit to the City Engineer proof of payment of the City's drainage fees, as applicable.

Mitigation Measure WQ-5: Prior to moving construction equipment on a site within the Sphere of Influence, project developers shall provide evidence to the City Engineer that a National Pollutant Discharge Elimination System (NPDES) permit has been obtained from the State Water Resources Control Board (SWRCB). Once obtained, the NPDES permit shall be retained on the construction site throughout the construction period, and a copy shall be filed with the City Engineer.

Mitigation Measure WQ-6: During construction of individual projects, the City Engineer shall ensure compliance with all terms and conditions outlined in the NPDES permit, including the implementation of Best Management Practices (BMPs) consistent with the California Stormwater Quality Association's Construction Handbook.

Mitigation Measure WQ-7: Prior to issuance of grading permits, project developers shall prepare a Storm Water Pollution Prevention Plan (SWPPP) for individual proposed projects. These plans shall be submitted to the City Engineer for review and comment prior to implementing any SWPPP provisions or starting any construction activity. A copy of the SWPPP shall be held by the construction contractor(s) on the construction site throughout development of each project. The City Engineer will monitor and enforce the provisions of the SWPPP.

Mitigation Measure WQ-8: During operation of facilities within the Sphere of Influence, the individual project owners and operators shall ensure that all pest control, herbicide, insecticide and other similar substances used as part of maintenance of project features are handled, stored, applied, and disposed of by those conducting facility maintenance in a manner consistent with all applicable federal, state and local regulations. The City Engineer shall monitor and enforce this provision.

<u>Mitigation</u>: No additional mitigation required. The Project will not result in any new, increased or substantially different impacts, other than those previously considered and addressed in the Countryside SP Certified EIR. No changes or additions to the Countryside SP Certified EIR analysis is necessary.

b. Substantially decrease groundwater supplies or interfere substantially with groundwater recharge such that the project may impede sustainable groundwater management of the basin?

<u>Discussion of Effects</u>: The subject site was previously analyzed in the TOP 2050 Certified SEIR. The project site's northern parcel is designated as Medium Density Residential (MDR) and the southern parcel is designated as Low Medium Density Residential (LMDR), in TOP 2050, which allows for a combined total of 217-484 dwelling units on the 23.2-acre site. As the proposed project includes 265 units, it is consistent with these TOP land use designations and the associated number of dwelling units, for which impacts were evaluated in the TOP 2050 Certified SEIR. As outlined in the TOP 2050 Certified SEIR, with implementation of City policies that promote Low Impact Development (LID) and infiltration for new development projects and compliance with the Chino Basin Watermaster's safe yield restrictions, the potential for the project to substantially decrease

groundwater supplies or interfere substantially with groundwater recharge such that the project may impede sustainable groundwater management of the basin is less than significant.

<u>Mitigation</u>: No additional mitigation required. The Project will not result in any new, increased or substantially different impacts, other than those previously considered and addressed in the TOP 2050 Certified SEIR. No changes or additions to the TOP 2050 Certified SEIR analyses are necessary.

- c. Substantially alter the existing drainage pattern of the site or area, including through the alteration of the course of a stream or river or through the addition of impervious surfaces, in a manner which would:
 - i. Result in substantial erosion or siltation on- or off-site;

<u>Discussion of Effects</u>: The project will result in altered on-site drainage patterns due to grading activities and changes in land use. However, the project has been previously analyzed by the Countryside SP Certified EIR and it is not anticipated to substantially alter the existing drainage pattern of the area, including the alteration of the course of a stream or river, in such a manner that would result in substantial erosion or siltation, flooding, or the exceedance of existing or planned stormwater drainage systems. Furthermore, all construction activities will take place under implementation of a Storm Water Pollution Prevention Plan (SWPPP) developed in compliance with the General Construction Activities Permit requirements, the Best Management Practices included in the SWPPP, and a stormwater monitoring program would reduce any impacts to below a level of significance. No streams or streambeds are present on the site and no changes in erosion off-site are anticipated.

<u>Mitigation</u>: No additional mitigation required. The Project will not result in any new, increased or substantially different impacts, other than those previously considered and addressed in the Countryside SP Certified EIR. No changes or additions to the Countryside SP Certified EIR analysis is necessary.

ii. Substantially increase the rate or amount of surface runoff in a manner which would result in flooding on- or offsite;

<u>Discussion of Effects</u>: Per the Countryside SP Certified EIR, implementation of the proposed project would not result in exacerbation of localized flooding due to construction of proposed storm drain improvements necessary to serve the site and adherence to the requirements of the NPDES permit and the WQMP. In order to ensure adequate drainage improvements, all features of the proposed system would be designed and constructed in accordance with the standards set by the City of Ontario and the San Bernardino County Flood Control District. In addition, plans for grading, drainage, and erosion control would be reviewed by the City Engineer prior to issuance of grading permits (Ontario SOI GPA EIR mitigation measure MM WQ-1). In addition, Ontario SOI GPA EIR mitigation measure MM WQ-2 would ensure that coordination between the City and San Bernardino County Flood Control District occurs to ensure the project meets the County flood control requirements. Therefore, with inclusion of the project features designed to minimize drainage, this impact would be less than significant with no further mitigation needed.

<u>Mitigation</u>: No additional mitigation required. The Project will not result in any new, increased or substantially different impacts, other than those previously considered and addressed in the Countryside SP Certified EIR. No changes or additions to the Countryside SP Certified EIR analysis is necessary.

iii. Create or contribute runoff water which would exceed the capacity of existing or planned stormwater drainage systems or provide substantial additional sources of polluted runoff; or

<u>Discussion of Effects</u>: Per the Countryside SP Certified EIR, proposed onsite storm drain improvements for the project site would consist of 24-inch pipes, minimum, which would collect and discharge storm water via 48-inch and 72-inch pipes to the Cucamonga Creek Channel and Deer Creek Channel. Both channels drain into the Cucamonga Basin, which is a completed detention basin and groundwater recharge facility designed to accommodate stormwater flows from the region, including the project site. It is not anticipated that the project would create or contribute runoff water that would exceed the capacity of existing or planned stormwater drainage systems or create or contribute stormwater runoff pollutants during construction and/or post-construction activity. In addition, the developer must submit to the City Engineer proof of payment of the City's drainage fees, as applicable prior to issuance of building permits (mitigation measure WQ-3). Because regional and project-site flood control facilities are available to accommodate the project's increased runoff and project-specific mitigation measure MM HYD-3-SP would ensure consistency with the City's Master Plan of Drainage, impacts are less than significant.

Mitigation Measure HYD-3-SP: All new storm drain infrastructure on site shall be consistent with the City's Master Plan of Drainage, or otherwise formal amendments or deviations shall be made via coordination and approval from the City.

<u>Mitigation</u>: No additional mitigation required. The Project will not result in any new, increased or substantially different impacts, other than those previously considered and addressed in the Countryside SP Certified EIR. No changes or additions to the Countryside SP Certified EIR analysis is necessary.

iv. Impede or redirect flood flows?

<u>Discussion of Effects</u>: Per the Countryside SP Certified EIR, implementation of the proposed project would not result in exacerbation of localized flooding due to construction of proposed storm drain improvements necessary to serve the site and adherence to the requirements of the NPDES permit and the WQMP. Therefore, this impact is less than significant.

<u>Mitigation</u>: No additional mitigation required. The Project will not result in any new, increased or substantially different impacts, other than those previously considered and addressed in the Countryside SP Certified EIR. No changes or additions to the Countryside SP Certified EIR analysis is necessary.

d. In flood hazard, tsunami, or seiche zones, risk release of pollutants due to project inundation?

<u>Discussion of Effects</u>: Per the Countryside SP Certified EIR, the proposed project would not place housing or structures within a 100-year flood hazard area. Further, the TOP 2050 Certified SEIR states that there are no large bodies of water that would result in a seiche during seismic activity. Additionally, the reservoirs/aboveground water tanks within the City are enclosed, thereby minimizing the possibility of a seiche. The project site is inland and approximately 30 miles from the ocean and is not at risk of flooding due to tsunamis. Therefore, the impacts associated with the release of pollutants due to inundation would be less than significant.

Mitigation: No additional mitigation required. The Project will not result in any new,

increased or substantially different impacts, other than those previously considered and addressed in the Countryside SP Certified EIR and the TOP 2050 Certified SEIR. No changes or additions to the Countryside SP Certified EIR or the TOP 2050 Certified SEIR analysis is necessary.

e. Conflict with or obstruct implementation of a water quality control plan or sustainable groundwater management plan?

<u>Discussion of Effects</u>: Per the TOP 2050 Certified SEIR, adherence to the State Construction General Permit, implementation of the SWPPP, and adherence to the City's Erosion and Sediment Control Plan requirements would ensure that surface and groundwater quality are not adversely impacted during construction. Projects approved under TOP 2050 would be required to comply with the Santa Ana River Basin Plan and to control pollutants in discharges of stormwater from preconstruction activities under the NPDES permit through preparation of a WQMP identifying BMPs for prevention of stormwater pollution during the post-construction phase, including site-design, source-control, and/or treatment BMPs. Therefore, the project would not obstruct or conflict with the Basin Plan or any groundwater management plan and impacts would be less than significant.

<u>Mitigation</u>: No additional mitigation required. The Project will not result in any new, increased or substantially different impacts, other than those previously considered and addressed in the TOP 2050 Certified SEIR. No changes or additions to the TOP 2050 Certified SEIR analyses are necessary.

- 11. LAND USE & PLANNING. Would the project:
 - a. Physically divide an established community?

<u>Discussion of Effects</u>: Per the Countryside SP Certified EIR, the Project site was originally identified as part of the ultimate development of the New Model Colony (NMC) area and development of the Countryside SP would not physically divide a planned community. No adverse impacts are anticipated.

<u>Mitigation</u>: No additional mitigation required. The Project will not result in any new, increased or substantially different impacts, other than those previously considered and addressed in the Countryside SP Certified EIR. No changes or additions to the Countryside SP Certified EIR analysis are necessary.

b. Conflict with applicable land use plan, policy or regulation of agencies with jurisdiction over the project (including, but not limited to general plan, airport land use compatibility plan, specific plan, or development code) adopted for the purpose of avoiding or mitigating an environmental effect?

<u>Discussion of Effects</u>: Although the proposed project involves an amendment to the Countryside SP for Neighborhood 2 from RD – 6,000 (6,000 square foot lots) with 106 units to Townhomes (126 units), Cluster Single Family Detached (83 units), and Single Family Detached (56 units), for a combined total of 265 units it was previously analyzed in the TOP 2050 Certified SEIR. The project site's northern parcel is designated as Medium Density Residential (MDR) and the southern parcel is designated as Low Medium Density Residential (LMDR), which allows for a combined total of 217-484 dwelling units on the 23.2-acre site. As the proposed project includes 265 units, it is consistent with these TOP land use designations and the associated number of dwelling units, for which impacts were evaluated in the TOP 2050 Certified SEIR. As outlined in the TOP 2050 Certified SEIR, one of the purposes of TOP 2050 is to adequately plan and accommodate

future growth. Implementation of TOP 2050 accommodates population growth through land use designations, goals, and policies that provide a vision and guide growth in the City. TOP 2050 accommodates future growth by providing for infrastructure and associated public services to accommodate the projected growth of the City. While buildout in accordance with TOP 2050 would substantially increase both population and employment in the City, impacts would be less than significant. The proposed project will not conflict with the TOP or other plans, policies, or regulations.

<u>Mitigation</u>: No additional mitigation required. The Project will not result in any new, increased or substantially different impacts, other than those previously considered and addressed in the TOP 2050 Certified SEIR. No changes or additions to the TOP 2050 Certified SEIR analyses are necessary.

c. Conflict with any applicable habitat conservation plan or natural community conservation plan?

<u>Discussion of Effects</u>: The project site was previously analyzed in the Countryside SP Certified EIR and as outlined in the Initial Study, the project site is not located within an adopted HCP, NCCP or other approved habitat conservation plan. The project site is not located within the DSF HCP, a 19-acre area near the intersection of Greystone Drive and the eastern City boundary. As a result, no adverse environmental impacts are anticipated.

<u>Mitigation</u>: No additional mitigation required. The Project will not result in any new, increased or substantially different impacts, other than those previously considered and addressed in the Countryside SP Certified EIR. No changes or additions to the Countryside SP Certified EIR analysis are necessary.

12. MINERAL RESOURCES. Would the project:

a. Result in the loss of availability of a known mineral resource that would be of value to the region and the residents of the state?

<u>Discussion of Effects</u>: The Initial Study of the Countryside SP Certified EIR determined the Project site is located within a mostly developed area surrounded by urban land uses and is not known to contain any mineral resources. Therefore, no impacts are anticipated.

<u>Mitigation</u>: No additional mitigation required. The Project will not result in any new, increased or substantially different impacts, other than those previously considered and addressed in the Countryside SP Certified EIR. No changes or additions to the Countryside SP Certified EIR analysis are necessary.

b. Result in the loss of availability of a locally important mineral resource recovery site delineated on a local general plan, specific plan or other land use plan?

<u>Discussion of Effects</u>: The Initial Study of the Countryside SP Certified EIR determined the site is not known to contain any mineral resources and no impact to mineral resources are anticipated.

<u>Mitigation</u>: No additional mitigation required. The Project will not result in any new, increased or substantially different impacts, other than those previously considered and addressed in the Countryside SP Certified EIR. No changes or additions to the Countryside SP Certified EIR analysis are necessary.

13. NOISE. Would the project result in:

a. Exposure of persons to or generation of noise levels in excess of standards established in the local general plan or noise ordinance, or applicable standards of other agencies?

<u>Discussion of Effects</u>: As outlined in the Countryside SP Certified EIR, upon completion of the project, noise levels within the project site would be dominated by vehicular traffic on the surrounding roadways. Future exterior noise levels at the residential units planned along the surrounding roadways (including Archibald Avenue, between Riverside Drive and Chino Avenue) of the project site would exceed the City's 65 dBA Community Noise Equivalent Level (CNEL) standard for outdoor activity areas. Future noise levels associated with the surrounding roadways would not exceed the City's 45 dBA CNEL interior noise standards for residential uses. Noise impacts associated with noise generated as a result of additional traffic from the proposed project's operation, for both on- and off-site, are considered potentially significant. However, implementation of mitigation measures MM N-1 through MM N-4 would reduce impacts to less than significant levels.

Mitigation Measure N-1: Prior to the issuance of building permits for the planning area in the Sphere of Influence area, an Acoustical Analysis Report shall be submitted to the City Engineer by the project developer. The report shall describe the cumulative effect of road noise on surrounding land uses and recommend mitigation measures, if necessary, to attenuate that noise. If necessary, the City shall establish a noise attenuation fee program that requires developers in the Sphere of Influence area to make a fair share contribution to noise mitigation along some of roads surrounding the Sphere of Influence. The City of Ontario shall evaluate the need for such a fee program and establish participation guidelines prior to the issuance of grading permits.

Mitigation Measure N-2: Prior to the issuance of building permits for the planning areas in the Sphere of Influence area, an Acoustical Analysis Report shall be submitted to the City Building Official and Planning Director by the project developer. The Report shall describe in detail the interior and exterior noise levels for residential uses on the site and the specific design and mitigation features to ensure compliance with the City's noise criteria of 65 dBA CNEL for outdoor living areas and 45 dBA CNEL for habitable rooms.

Mitigation Measure N-3: Prior to the issuance of building permits for planning areas in the Sphere of Influence area, the required location of noise barriers on the project site shall be detailed in the Acoustical Analysis Report. The Report shall specify the height, location, and types of barriers capable of achieving the desired mitigation affect.

Mitigation Measure N-4: Prior to the issuance of building permits for the planning areas in the Sphere of Influence area, the Acoustical Analysis Report shall identify those residential lots that may require mechanical ventilation to achieve interior noise standards. When the operable doors and windows are open for homes facing roadways, interior 45 dBA CNEL interior noise limit for these units may be exceeded. Therefore, a "windows closed" condition may be required for these units. Any proposed mechanical ventilation must meet the requirements of the Uniform Building Code (UBC) standard. It should be noted that the windows facing some roadways may be openable windows, but the homeowners would have the option to close the windows and still obtain adequate ventilation through the use of mechanical ventilation system. This mechanical ventilation system shall supply two air changes per hour to each habitable room, including 20 percent (one-fifth) fresh make-up air obtained directly from the outdoors. The fresh air inlet duct shall be of sound

attenuating construction and shall consist of a minimum of 10 feet of straight or curved duct or 6 feet plus one sharp 90-degree bend. The City Building Official shall ensure that the Acoustical Analysis Report identifies any requirements for mechanical ventilation for the individual onsite residential units.

<u>Mitigation</u>: No additional mitigation required. The Project will not result in any new, increased or substantially different impacts, other than those previously considered and addressed in the Countryside SP Certified EIR. No changes or additions to the Countryside SP Certified EIR analysis is necessary.

b. Exposure of persons to or generation of excessive groundborne vibration or groundborne noise levels?

<u>Discussion of Effects</u>: As outlined in the Countryside SP Certified EIR, the proposed Countryside Specific Plan will be constructed in several phases, over the course of several years, so not all of the neighborhoods would be under construction at one time. With the addition of sensitive receptors (new housing units) within close proximity to active construction, the potential for exposure to excessive vibration levels may exceed the Federal Transit Administration 85 VdB threshold at certain locations where new residential dwelling units are located within the project site. This is the case where the southern portion of Neighborhood 2 construction will occur in very close proximity to the northern existing residences in Neighborhoods 5 and 7. The Countryside SP Certified EIR concluded that because sensitive receptors (future residential units) may be in close proximity to active construction, there is a possibility that they would be exposed to groundbourne vibration levels that exceed 85 VdB, which is considered a significant and unavoidable construction-related (temporary) impact. However, mitigation measures were included in the Countryside SP Certified EIR to reduce these potential impacts as much as possible and are applicable to the project.

Mitigation Measure N-6: Construction on the Sphere of Influence site shall be limited to the hours of 7:00 A.M. to 7:00 P.M. Monday through Saturday, and shall be prohibited on Sundays and federal holidays.

Mitigation Measure N-8: Stockpiling and/or vehicle staging areas shall be located as far as practical from existing residential units on and off the proposed project site.

<u>Mitigation</u>: No additional mitigation required. The Project will not result in any new, increased or substantially different impacts, other than those previously considered and addressed in the Certified Countryside SP Certified EIR. No changes or additions to the Countryside SP Certified EIR analysis is necessary.

c. A substantial permanent increase in ambient noise levels in the project vicinity above levels existing without the project?

<u>Discussion of Effects</u>: The Countryside SP Certified EIR determined impacts related to exposure of on- and off-site sensitive noise receptors to a substantial permanent increase in off-site ambient noise levels would be less than significant with incorporation of mitigation measures N-1 through N-5. The Project will not result in any new, increased or substantially different impacts, other than those previously considered and addressed in the Initial Study to the Countryside SP Certified EIR.

<u>Mitigation</u>: No additional mitigation required. The Project will not result in any new, increased or substantially different impacts, other than those previously considered and

addressed in the Countryside SP Certified EIR. No changes or additions to the Countryside SP Certified EIR analysis is necessary

d. A substantial temporary or periodic increase in ambient noise levels in the project vicinity above levels existing without the project?

<u>Discussion of Effects</u>: As outlined in the Countryside SP Certified EIR, noise levels generated from construction activities would result in temporary increase in ambient noise levels of over 5 dBA at the existing noise-sensitive receptors outside of and adjacent to the SP, and for a prolonged period of time as the SP construction would be completed in phases, considered a significant impact. Mitigation Measure MM NOI-1-SP is required to reduce construction noise, however even with the incorporation of MM NOI-1-SP, construction of development in the SP would result in a substantial and significant periodic increase in ambient noise levels in the project vicinity above existing levels and the impact would be significant and unavoidable. The project shall implement MM NOI-1-SP from the Countryside SP Certified EIR to reduce potential impacts from construction noise to the greatest extent feasible. The Project will not result in any new, increased or substantially different impacts, other than those previously considered and addressed in the Initial Study to the Countryside SP Certified EIR.

Mitigation Measure NOI-1-SP: The project contractor(s) shall implement, but not be limited to, the following best management practices:

- Outdoor construction work on the project shall be limited to the hours of 7:00 A.M. to 7:00 P.M. on weekdays and Saturdays. No construction activities shall occur on Sundays or federal holidays.
- All construction equipment with a high noise generating potential, including all equipment powered by internal combustion engines, shall be muffled or controlled.
- All stationary noise generating equipment, such as compressors, shall be located as far as possible from existing houses.
- Machinery, including motors, shall be turned off when not in use.
- Mobile equipment shall not be allowed to run idle near existing residences.
- Neighbors within 200 feet of major construction areas shall be notified of the construction schedule in writing, prior to construction; the project sponsor shall designate a "disturbance coordinator" who shall be responsible for responding to any local complaints regarding construction noise: the coordinator (who may be an employee of the developer or general contractor) shall determine the cause of the complaint and shall require that reasonable measures warranted to correct the problem be implemented; a telephone number of the noise disturbance coordinator shall be conspicuously posted at the construction site fence and on the notification sent to neighbors adjacent to the site.
- Temporary noise barriers shall be installed where feasible and appropriate between the project construction areas and existing and future residences. Barriers shall be at least 10 feet in height.

<u>Mitigation</u>: No additional mitigation required. The Project will not result in any new, increased or substantially different impacts, other than those previously considered and addressed in the Countryside SP Certified EIR. No changes or additions to the Countryside SP Certified EIR analysis are necessary.

e. For a project located within the noise impact zones of the airport land use compatibility plan for ONT and Chino Airports, would the project expose people residing or working in the project area to excessive noise levels?

<u>Discussion of Effects</u>: The Initial Study of the Countryside SP Certified EIR determined the southern boundary of the Specific Plan area is approximately 2.5 miles northwest of the Chino Airport and not within 2 miles of the Ontario International Airport and is not located within the study-area noise contours of any airport or airstrip. As a result, no impacts from excessive noise levels related to airport operations would occur.

<u>Mitigation</u>: No additional mitigation required. The Project will not result in any new, increased or substantially different impacts, other than those previously considered and addressed in the Countryside SP Certified EIR. No changes or additions to the Countryside SP Certified EIR analysis are necessary.

f. For a project within the vicinity of a private airstrip, would the project expose people residing or working in the project area to excessive noise levels?

<u>Discussion of Effects</u>: The Initial Study of the Countryside SP Certified EIR determined the southern boundary of the Specific Plan area is approximately 2.5 miles northwest of the Chino Airport and not within 2 miles of the Ontario International Airport. As a result, no impacts from excessive noise levels related to airport operations would occur.

<u>Mitigation</u>: No additional mitigation required. The Project will not result in any new, increased or substantially different impacts, other than those previously considered and addressed in the Countryside SP Certified EIR. No changes or additions to the Countryside SP Certified EIR analysis are necessary.

14. POPULATION & HOUSING. Would the project:

a. Induce substantial population growth in an area, either directly (for example, by proposing new homes and businesses) or indirectly (for example, through extension of road or other infrastructure)?

<u>Discussion of Effects</u>: The subject site was previously analyzed in the TOP 2050 Certified SEIR. The project site's northern parcel is designated as Medium Density Residential (MDR) and the southern parcel is designated as Low Medium Density Residential (LMDR), which allows for a combined total of 217-484 dwelling units on the 23.2-acre site. As the proposed project includes 265 units, it is consistent with these TOP land use designations and the associated number of dwelling units, for which impacts were evaluated in the TOP 2050 Certified SEIR. As outlined in the TOP 2050 Certified SEIR, one of the purposes of TOP 2050 is to adequately plan and accommodate future growth. Implementation of TOP 2050 accommodates population growth through land use designations, goals, and policies that provide a vision and guide growth in the City. TOP 2050 accommodates future growth by providing for infrastructure and associated public services to accommodate the projected growth of the City. While buildout in accordance with TOP 2050 would substantially increase both population and employment in the City, impacts would be less than significant.

<u>Mitigation</u>: No additional mitigation required. The Project will not result in any new, increased or substantially different impacts, other than those previously considered and addressed in the TOP 2050 Certified SEIR. No changes or additions to the TOP 2050 Certified SEIR analyses are necessary.

b. Displace substantial numbers of existing housing, necessitating the construction of replacement housing elsewhere?

Discussion of Effects: As outlined in the Countryside SP EIR, build out of the SP area would

result in replacement of existing dairy operations, agricultural fields, and nursery with residential uses and would displace at least five on-site housing units. However, this displacement is not considered substantial. Less than significant impacts related to the displacement of housing and population would occur.

<u>Mitigation</u>: No additional mitigation required. The Project will not result in any new, increased or substantially different impacts, other than those previously considered and addressed in the Countryside SP Certified EIR. No changes or additions to the Countryside SP Certified EIR analysis are necessary.

c. Displace substantial numbers of people, necessitating the construction of replacement housing elsewhere?

<u>Discussion of Effects</u>: As outlined in the Countryside SP EIR, build out of the SP area would result in replacement of existing dairy operations, agricultural fields, and nursery with residential uses and would displace at least five on-site housing units. However, this displacement is not considered substantial. Less than significant impacts related to the displacement of housing and population would occur.

<u>Mitigation</u>: No additional mitigation required. The Project will not result in any new, increased or substantially different impacts, other than those previously considered and addressed in the Countryside SP Certified EIR. No changes or additions to the Countryside SP Certified EIR analysis are necessary.

15. PUBLIC SERVICES. Would the project:

a. Result in substantial adverse physical impacts associated with the provision of new or physically altered governmental facilities, need for new or physically altered governmental facilities, the construction of which could cause significant environmental impacts, in order to maintain acceptable service ratios, response times or other performance objectives for any of the public services:

i. Fire protection?

<u>Discussion of Effects</u>: The site is in a developed area currently served by the Ontario Fire Department and was previously analyzed by the Countryside SP Certified EIR. The Project will not require the construction of any new facilities or alteration of any existing facilities or cause a decline in the levels of service, which could cause the need to construct new facilities. The project is subject to the City's development impact fee program which funds fire services, with payment of development impact fees, less than significant impacts are anticipated.

<u>Mitigation</u>: No additional mitigation required. The Project will not result in any new, increased or substantially different impacts, other than those previously considered and addressed in the Countryside SP Certified EIR. No changes or additions to the Countryside SP Certified EIR analysis are necessary.

ii. Police protection?

<u>Discussion of Effects</u>: The site is in a developed area currently served by the Ontario Police Department and was previously analyzed by the Countryside SP Certified EIR. The Project will not require the construction of any new facilities or alteration of any existing facilities or cause a decline in the levels of service, which could cause the need to construct new facilities. The

project is subject to the City's development impact fee program which funds police services. With payment of development impact fees, less than significant impacts are anticipated.

<u>Mitigation</u>: No additional mitigation required. The Project will not result in any new, increased or substantially different impacts, other than those previously considered and addressed in the Countryside SP Certified EIR. No changes or additions to the Countryside SP Certified EIR analysis are necessary.

iii. Schools?

<u>Discussion of Effects</u>: The Countryside SP Certified EIR has determined impacts to school to be potentially significant. However, implementation of Mitigation Measure PS-1-SP would reduce this impact to a less-than-significant level.

Mitigation Measure PS-1-SP: Consistent with current requirements, the developer shall pay statutory school fees in effect at the time of issuance of building permits to the MVD (Mountain View School District) and CJUHSD (Chaffey Joint Union High School District) for school facilities, thus ensuring that the new development would bear its fair share of the cost of housing additional students generated.

<u>Mitigation</u>: No additional mitigation required. The Project will not result in any new, increased or substantially different impacts, other than those previously considered and addressed in the Countryside SP Certified EIR. No changes or additions to the Countryside SP Certified EIR analysis are necessary.

iv. Parks?

<u>Discussion of Effects</u>: The site is in a developed area, currently served by the City of Ontario. The Project will not require the construction of any new public facilities or alteration of any existing facilities. A private recreation area is proposed between Neighborhoods 2A, 2B, and 2C. To maintain the current level of service for parks in the City, the City requires payment of specific development impact fees (DIF) for recreational facilities. With payment of development impact fees, less than significant impacts are anticipated.

<u>Mitigation</u>: No additional mitigation required. The Project will not result in any new, increased or substantially different impacts, other than those previously considered and addressed in the Countryside SP Certified EIR. No changes or additions to the Countryside SP Certified EIR analysis are necessary.

v. Other public facilities?

<u>Discussion of Effects</u>: The site is in a developed area, currently served by the City of Ontario. The Project will not require the construction of any new facilities or alteration of any existing facilities. The City uses development impact fees collected at building permit issuance to provide funding for general public facilities. With payment of development impact fees, less than significant impacts are anticipated.

<u>Mitigation</u>: No additional mitigation required. The Project will not result in any new, increased or substantially different impacts, other than those previously considered and addressed in the Countryside SP Certified EIR. No changes or additions to the Countryside SP Certified EIR analysis are necessary.

16. RECREATION. Would the project:

a. Increase the use of existing neighborhood and regional parks or other recreational facilities such that substantial physical deterioration of the facility would occur or be accelerated?

<u>Discussion of Effects</u>: Per the Countryside SP Certified EIR, implementation of the proposed project would include the development of residential units in a previously non-residential area. The adopted and certified Specific Plan Area includes the development of a total of approximately 5.75 acres of parkland in three key areas in and around the project site. These parks would be informal play areas and passive recreational opportunities for residents and would be served by the landscaped paseos. A private recreation area is included in the proposed project, between Neighborhoods 2A, 2B, and 2C. To maintain the current level of service for parks in the City, the City requires payment of specific development impact fees (DIF) for recreational facilities. With payment of development impact fees, less than significant impacts are anticipated.

<u>Mitigation</u>: No additional mitigation required. The Project will not result in any new, increased or substantially different impacts, other than those previously considered and addressed in the Countryside SP Certified EIR. No changes or additions to the Countryside SP Certified EIR analysis are necessary.

b. Does the project include recreational facilities or require the construction or expansion of recreational facilities that have an adverse physical effect on the environment?

<u>Discussion of Effects</u>: As stated above, with payment of development impact fees, less than significant impacts are anticipated.

<u>Mitigation</u>: No additional mitigation required. The Project will not result in any new, increased or substantially different impacts, other than those previously considered and addressed in the Countryside SP Certified EIR. No changes or additions to the Countryside SP Certified EIR analysis are necessary.

17. TRANSPORTATION. Would the project:

a. Conflict with a program plan, ordinance or policy addressing the circulation system, including transit, roadway, bicycle and pedestrian facilities?

<u>Discussion of Effects:</u> As determined in the VMT Assessment, a review of the Project description did not identify any disruption to existing bicycle, pedestrian nor transit facilities; the proposed Project provides consistency related to regional active transportation plans, transit plans, and other mobility infrastructure plans in the New Model Colony (Ontario Ranch) area. New transit trips are anticipated to be generated by the Project, but the Project would not modify transit stop locations or change transit headways. Additional transit ridership demand could increase boarding and alighting activity at existing bus stops and transit terminals located near the Project site. The Project is consistent with the adopted plans regarding bicycle and pedestrian infrastructure and is not expected to decrease the performance or safety of these facilities. Therefore, the Project is considered to have a less-than-significant impact on active transportation and on public transit.

<u>Mitigation:</u> No additional mitigation required. The Project will not result in any new, increased or substantially different impacts, other than those previously considered and addressed in the Countryside SP Certified EIR. No changes or additions to the Countryside SP Certified EIR analysis are necessary.

b. Conflict or be inconsistent with CEQA Guidelines section 15064.3, subdivision (b)?

<u>Discussion of Effects</u>: At the time the Countryside SP Certified EIR was prepared, impacts related to vehicle miles traveled (VMT) was not included in the CEQA Guidelines Appendix G checklist and therefore it did not identify any significant impacts related to VMT. As determined in the VMT Assessment, the Project is consistent with CEQA Guidelines section 15064.3, subdivision (b) regarding policies to reduce VMT. The TOP 2050 Model forecast of total daily VMT/SP is the required method for estimating VMT. The proposed Project is forecast to reduce Home-Based Production (HB) VMT per resident, Origin/Destination (OD) VMT per Service Population (VMT/SP) and Boundary VMT/SP as compared to the approved project, and is forecast to produce VMT/SP below the City's impact thresholds; therefore, this project is anticipated to result in a less-than-significant transportation impact.

<u>Mitigation:</u> No additional mitigation required. The Project will not result in any new, increased or substantially different impacts, other than those previously considered and addressed in the Countryside SP Certified EIR. No changes or additions to the Countryside SP Certified EIR analysis are necessary.

c. Substantially increase hazards due to a geometric design feature (e.g., sharp curves or dangerous intersections) or incompatible uses (e.g., farm equipment)?

<u>Discussion of Effects</u>: As determined in the VMT Assessment, the Project would not substantially increase hazards due to a geometric design feature (e.g., sharp curves or dangerous intersections) or incompatible uses (e.g., farm equipment). The City of Ontario has adopted engineering standards to ensure consistency in the geometric design of their mobility facilities. Additionally, all plans undergo an extensive review process at the City to ensure consistency with these adopted standards. This impact is considered less than significant.

<u>Mitigation</u>: No additional mitigation required. The Project will not result in any new, increased or substantially different impacts, other than those previously considered and addressed in the Countryside SP Certified EIR. No changes or additions to the Countryside SP Certified EIR analysis are necessary.

d. Result in inadequate emergency access?

<u>Discussion of Effects</u>: As determined in the VMT Assessment, the Project would not result in inadequate emergency access. The Project is proposing improvements at intersections consistent with the Ontario Plan Circulation Element Buildout, therefore increasing the capacity of the network, as identified in the Level of Service (LOS) assessment. With the proposed improvements, the Project is anticipated to provide roadway capacity sufficient to support emergency evacuation scenarios even with the increased density. Therefore, this impact is considered less than significant.

<u>Mitigation</u>: No additional mitigation required. The Project will not result in any new, increased or substantially different impacts, other than those previously considered and addressed in the Countryside SP Certified EIR. No changes or additions to the Countryside SP Certified EIR analysis are necessary.

18. TRIBAL CULTURAL RESOURCES. Would the project cause a substantial adverse change in the significance of a tribal cultural resource, defined in Public Resources Code section 21074 as either a site, feature, place, cultural landscape that is geographically defined in terms of the size and

scope of the landscape, sacred place, or object with cultural value to a California Native American tribe, and that is:

a. Listed or eligible for listing in the California Register of Historical Resources, or in a local register of historical resources as defined in Public Resources Code section 5020.1(k)?

<u>Discussion of Effects</u>: The project site was previously analyzed in the Countryside SP Certified EIR and no historic or potentially historic resources were identified within the project site, as part of the Barth Farms property. Per the Cultural Resources Assessment (BCR Consulting, LLC., December 2022) of the project site, no cultural resources of any kind (including historic-period or prehistoric archaeological resources, or historic-period architectural resources) were identified. Therefore, no significant impact related to historical resources is anticipated.

<u>Mitigation</u>: No additional mitigation required. The Project will not result in any new, increased or substantially different impacts, other than those previously considered and addressed in the Countryside SP Certified EIR. No changes or additions to the Countryside SP Certified EIR analysis is necessary.

b. A resource determined by the lead agency, in its discretion and supported by substantial evidence, to be significant pursuant to criteria set forth in subdivision (c) of Public Resources Code section 5024.1. In applying the criteria set forth in subdivision (c) of Public Resources Code section 5024.1, the lead agency shall consider the significance of the resource to a California Native American tribe.

Discussion of Effects: Per the Countryside SP Certified EIR, although an intensive pedestrian field survey was not conducted for Neighborhood 2 of the project site, the entire SP area has been subject to substantial disturbance over lengthy periods of time, as a result of livestock movement, livestock waste collection and disposal, agriculture, and other development that would have displaced potential surface and subsurface archaeological resources. Therefore, potential impacts to archaeological resources are not anticipated. Per the Cultural Resources Assessment (BCR Consulting, LLC., December 2022) an intensive pedestrian field survey of the project site was conducted and no cultural resources of any kind (including historic-period or prehistoric archaeological resources, or historic-period architectural resources) were identified. The results of the Sacred Lands File Search, through the NAHC, did not indicate known Tribal Cultural Resources (TCR) within the project site boundary. Therefore, no significant impact related to Tribal Cultural Resources are anticipated. The City initiated consultation with the following Native American tribes in October 2022, pursuant to AB 52 and/or SB 18: Agua Caliente Band of Cahuilla Indians, Gabrieleño Band of Mission Indians - Kizh Nation, Gabrielino Tongva Indians of California, Fort Yuma Quechan Tribe, Yuhaaviatam of San Manuel Nation (formerly known as the San Manuel Band of Mission Indians) and none had comment or requested to consult further. Per the Countryside SP Certified EIR, despite the lack of documented resources in the vicinity, the possibility of discovering archaeological remains during excavation for future projects within the Specific Plan area cannot be completely discounted. No provisions exist for the recovery of previously unknown archaeological resources as a result of ground-disturbing activities associated with site preparation and construction and therefore mitigation measures CUL-2 (a-c)-SP are applicable to the project and would reduce impacts to unknown archaeological resources to a less than significant level.

Mitigation: Refer to mitigation measure CUL-2 (a-c)-SP above.

19. UTILITIES AND SERVICE SYSTEMS. Would the project:

a. Require or result in the relocation or construction of new or expanded water, wastewater treatment or storm water drainage, electric power, natural gas, or telecommunications facilities, the construction or relocation of which could cause significant environmental effects?

<u>Discussion of Effects</u>: Per the Countryside SP Certified EIR, implementation of the proposed project would not require nor result in the construction of new or expanded water treatment facilities, the construction of which could cause significant environmental effects. The Countryside SP Certified EIR included Mitigation Measure UTIL-1-SP which required the developer of the first phases of development in the SP to prepare a Subarea 5 Sewer Plan in accordance with the New Model Colony (NMC) Sewer Master Plan, which discusses how the project will be served, how the area will be connected to the City's backbone system, and the area's impact on downstream facilities. Sewer improvements to serve the proposed project will be required to be constructed in accordance with the Subarea 5 Sewer Plan. In addition, the proposed project would not substantially increase electric power and natural gas demands beyond available supply. The project-generated demand for electricity and natural gas would be negligible in the context of overall demand within the City of Ontario and the state, and thus is not anticipated to require substantial upgrades or expansion of existing electricity systems. Implementation of MM UTIL-3-SP would further reduce impacts to less-than-significant levels. The Project will not have an impact on telecommunications facilities. Therefore, these impacts are less-than-significant.

Mitigation Measure UTIL-3-SP: Project design and construction shall be coordinated with Southern California Edison and Southern California Gas Company, and improvements provided if necessary, in order to ensure that connections are adequate and capacity is available to accommodate estimate demand for gas and electric utilities.

<u>Mitigation</u>: No additional mitigation required. The Project will not result in any new, increased or substantially different impacts, other than those previously considered and addressed in the Countryside SP Certified EIR. No changes or additions to the Countryside SP Certified EIR analysis are necessary.

b. Have sufficient water supplies available to serve the project and reasonably foreseeable future development during normal, dry and multiple dry years?

<u>Discussion of Effects</u>: The subject site was previously analyzed in the TOP 2050 Certified SEIR. The project site's northern parcel is designated as Medium Density Residential (MDR) and the southern parcel is designated as Low Medium Density Residential (LMDR), in TOP 2050, which allows for a combined total of 217-484 dwelling units on the 23.2-acre site. As the proposed project includes 265 units, it is consistent with these TOP land use designations and the associated number of dwelling units, for which impacts were evaluated in the TOP 2050 Certified SEIR. As outlined in the TOP 2050 Certified SEIR, the 2020 Urban Water Management Plan (UWMP) states that there are sufficient water supplies through 2045 to meet project demands in normal years, single dry years, and multiple dry years through 2045 and there are sufficient water supplies to meet the demand for TOP 2050 buildout.

<u>Mitigation</u>: No additional mitigation required. The Project will not result in any new, increased or substantially different impacts, other than those previously considered and addressed in the TOP 2050 Certified SEIR. No changes or additions to the TOP 2050 Certified SEIR analysis are necessary.

c. Result in a determination by the wastewater treatment provider which serves or may serve the project that it has adequate capacity to serve the project's projected demand in addition to the provider's existing commitments?

<u>Discussion of Effects</u>: As stated in the Countryside SP Certified EIR, implementation of the proposed project would not increase wastewater generation such that existing and planned treatment facilities would be inadequate to serve the project's projected demand in addition to the provider's existing commitments. As part of previous New Model Colony (NMC) planning efforts, wastewater treatment requirements were assessed for future buildout to determine what infrastructure would be necessary. As a result, a new treatment plant RP-5 was proposed to accommodate wastewater demands of the NMC ultimate land uses and was constructed in 2003. The proposed project will be served by the RP-5 treatment plant. This is considered a less-than-significant impact.

<u>Mitigation</u>: No additional mitigation required. The Project will not result in any new, increased or substantially different impacts, other than those previously considered and addressed in the Countryside SP Certified EIR. No changes or additions to the Countryside SP Certified EIR analysis are necessary.

d. Generate solid waste in excess of State or local standards, or in excess of the capacity of local infrastructure, or otherwise impair the attainment of solid waste reduction goals?

<u>Discussion of Effects</u>: Per the Countryside SP Certified EIR, the approximate 4.5 tons per day (tpd) generated by the proposed project would represent 0.05 percent of daily tonnage to the El Sobrante Landfill. As discussed, the Solid Waste Department for the City of Ontario has indicated that the proposed project would dispose of solid waste at this landfill and capacity would be adequate for approximately 30 years. In addition, mitigation measure Mitigation Measure UTIL-2-SP would ensure that a project-related solid waste plan is prepared to ensure that an acceptable amount of project-related solid waste is diverted from landfills. Implementation of this mitigation measure would ensure that impacts are reduced to a less-than-significant level.

Mitigation Measure UTIL-2-SP: Prior to issuance of building permits for the first project component, the Applicant shall submit a Solid Waste Management Plan to the City's Recycling Coordinator. This plan shall discuss how the project will implement source reduction and recycling methods in compliance with existing City programs. Additionally, this plan shall include how the project will address the construction and demolition-generated waste from the site. These methods shall include, but shall not be limited to, the following:

- Provision of recycling bins for glass, aluminum, and plastic for visitors and employees of the proposed project
- Provision of recycling bins for glass, aluminum, plastic, wood, steel, and concrete for construction workers during construction phases
- Bins for cardboard recycling during construction
- Scrap wood recycling during construction
- Green waste recycling of landscape materials

<u>Mitigation</u>: No additional mitigation required. The Project will not result in any new, increased or substantially different impacts, other than those previously considered and addressed in the Countryside SP Certified EIR. No changes or additions to the Countryside SP Certified EIR analysis are necessary.

e. Comply with federal, state, and local management and reduction statutes and regulations related to solid waste?

<u>Discussion of Effects</u>: Per the Countryside SP Certified EIR, this Project complies with federal, state, and local statues and regulations regarding solid waste. Therefore, no impacts are anticipated.

<u>Mitigation</u>: No additional mitigation required. The Project will not result in any new, increased or substantially different impacts, other than those previously considered and addressed in the Countryside SP Certified EIR. No changes or additions to the Countryside SP Certified EIR analysis are necessary.

20. MANDATORY FINDINGS OF SIGNIFICANCE.

a. Does the project have the potential to degrade the quality of the environment, substantially reduce the habitat or a fish or wildlife species, cause a fish or wildlife population to drop below self-sustaining levels, threaten to eliminate a plant or animal community, reduce the number or restrict the range of a rare or endangered plant or animal or eliminate important examples of the major periods of California history or prehistory?

<u>Discussion of Effects</u>: As outlined above under *Biological Resources*, no special-status botanical species were present nor any suitable habitat that would support them. No threatened or endangered species have been reported to occur within the project site, however some sensitive bird species and migratory avian species and raptors may use portions of the site and adjacent areas during the breeding season and are protected under the Migratory Bird Treaty Act (MBTA.) However, this potential impacts to birds and their nests are reduced to a less than significant with implementation of Mitigation Measures BIO-1(a)-SP and BIO-4-SP, that are applicable to the project. The proposed Project does not have the potential to reduce wildlife habitat, cause a fish or wildlife population to drop below self-sustaining levels, threaten to eliminate a plant or animal community, or reduce the number or restrict the range of a rare or endangered plant or animal. As outlined above under Cultural Resources, Per the Cultural Resources Assessment (BCR Consulting, LLC., December 2022) of the project site, no cultural resources of any kind (including historic-period or prehistoric archaeological resources, or historicperiod architectural resources) were identified. The project would not eliminate important examples of the major periods of California history or prehistory. Therefore, less than significant impacts resulting from the Project are anticipated.

<u>Mitigation</u>: No additional mitigation required. The Project will not result in any new, increased or substantially different impacts, other than those previously considered and addressed in the Countryside SP Certified EIR. No changes or additions to the Countryside SP Certified EIR analysis are necessary.

b. Does the project have the potential to achieve short-term environmental goals to the disadvantage of long-term environmental goals?

<u>Discussion of Effects</u>: The Project does not have the potential to achieve short-term environmental goals to the disadvantage of long-term environmental goals.

<u>Mitigation</u>: No additional mitigation required. The Project will not result in any new, increased or substantially different impacts, other than those previously considered and addressed in the Countryside SP Certified EIR. No changes or additions to the Countryside SP Certified EIR analysis is necessary.

c. Does the project have impacts that are individually limited, but cumulatively considerable? ("Cumulatively considerable" means that the incremental effects of a project are considerable when viewed in connection with the effects of past projects, the effects of other current project, and the effects of probable future projects.)

<u>Discussion of Effects</u>: As outlined in the Countryside SP Certified EIR, buildout of the SP would result in cumulative impacts that are significant and unavoidable to the following: the loss of Prime Farmland and cancellation of Williamson Act contracts, air quality from construction and operational emissions of criteria pollutants, and regional loss of habitat for sensitive species and raptor foraging habitat.

<u>Mitigation</u>: No additional mitigation required. The Project will not result in any new, increased or substantially different impacts, other than those previously considered and addressed in the Countryside SP Certified EIR. No changes or additions to the Countryside SP Certified EIR analysis is necessary.

d. Does the project have environmental effects that will cause substantial adverse effects on human beings, either directly or indirectly?

<u>Discussion of Effects</u>: As outlined in the analysis above, the Project does not have environmental effects that will cause substantial adverse effects on human beings, either directly or indirectly.

<u>Mitigation</u>: No additional mitigation required. The Project will not result in any new, increased or substantially different impacts, other than those previously considered and addressed in the Countryside SP Certified EIR. No changes or additions to the Countryside SP Certified EIR analysis is necessary.

EARLIER ANALYSES

(Earlier analyses may be used where, pursuant to the tiering, program EIR, or other CEQA process, one or more effects have been adequately analyzed in an earlier EIR or Negative Declaration. Section 15063(c)(3)(D)):

- 1) <u>Earlier Analyzes Used</u>. Identify earlier analyzes used and state where they are available for review.
 - a) Countryside Specific Plan Certified EIR
 - b) The Ontario Plan 2050 Certified SEIR
 - c) The Ontario Plan 2050
 - d) City of Ontario Zoning

All documents listed above are on file with the City of Ontario Planning Department, 303 East "B" Street, Ontario, California 91764, (909) 395-2036.

2) <u>Impacts Adequately Addressed</u>. Identify which effects from the above checklist were within the scope of, and adequately analyzed in, an earlier document pursuant to applicable legal standards.

All effects from the above checklist were within the scope of, and adequately analyzed in, the Countryside Specific Plan Certified EIR and The Ontario Plan 2050 (TOP 2050) Certified SEIR.

ARCHIBALD AVENUE PROJECT

CITY OF ONTARIO, SAN BERNARDINO COUNTY, CALIFORNIA

ASSESSOR PARCEL NUMBERS (APNS) 0218-111-60 AND -61

Delhi Sands Flower-Loving Fly Habitat Suitability Assessment

Prepared For:

BCR Consulting

505 West 8th Street Claremont, California 91711 Contact: *David Brunzell*

Prepared By:

ELMT Consulting, Inc.

2201 N. Grand Avenue #10098 Santa Ana, California 92711 Contact: *Thomas J. McGill, Ph.D.*

December 2022

ARCHIBALD AVENUE PROJECT

CITY OF ONTARIO, SAN BERNARDINO COUNTY, CALIFORNIA

Delhi Sands Flower-Loving Fly Habitat Suitability Assessment

The undersigned certify that the statements furnished in this report and exhibits present data and information required for this biological evaluation, and the facts, statements, and information presented is a complete and accurate account of the findings and conclusions to the best of our knowledge and beliefs.

Travis J. McGill

Director

Thomas J. McGill, Ph.D. Managing Director

December 2022

Executive Summary

This report contains the findings of a habitat suitability assessment for the Delhi Sands flower-loving fly (*Rhaphiomidas terminatus abdominalis*; DSF), a federally endangered species, for an approximately 23-acre Project Site located within Assessor Parcel Numbers (APNs) 0218-111-60 and -61, west of Archibald Avenue, north of Chino Avenue, and south of the State Route 60 in the City of Ontario, San Bernardino County, California. The purpose of this assessment was to examine the existing conditions on the proposed Project site and determine if the site supported clean Delhi Sand soils capable of supporting DSF. The habitat suitability assessment fieldwork was conducted by Thomas J. McGill, Ph.D. (ELMT Consulting) on October 31, 2022.

The project site is mapped by the United States Department of Agriculture (USDA) Natural Resources Conservation Service (NRCS) Soil Survey as supporting Delhi fine sand soils in band running north to south on the western and eastern boundary of the project site. The middle of the project site has been mapped as supporting Hilmar loamy fine sandy. Since the project site has been continuously farmed for several decades with a variety of crops and disked between rotation of crops with disking across the band of Delhi Sand soils occurring at a 90-degree angle, the band of Delhi Sands that may have historically been present has been thoroughly integrated the into the larger areas of clay soils found on the site. Due to these historic and current land uses, no undisturbed native plant communities exist on the site. The site supports one (1) land cover type that is classified as disturbed. Due to the long-standing regime of crop rotation and disking, the small bands of Delhi Sand soils that were mapped as historically occurring on the site, no longer occur, having been thoroughly mixed into the clay soils that surround the band of Delhi Sand soils. No clean Delhi Sands are present, and the site is considered unsuitable habitat for DSF.

Table of Contents

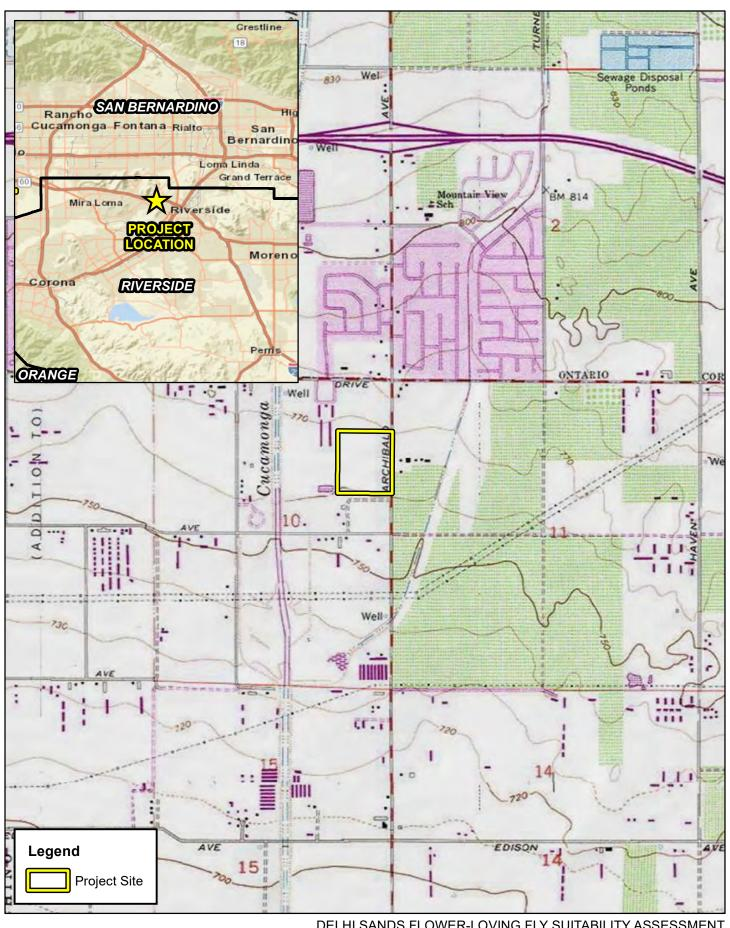
Section 1	Introduction	1
1.1	Project Location	1
Section 2	Background	4
Section 3	Methodology	6
3.1	Soil	6
3.2	Vegetation	6
3.3	Habitat Suitability Assessment	6
Section 4	Results	9
4.1	Existing Conditions	9
Section 5	Summary and Conclusion	11
Section 6	References	12
Exhibits		
Exhibit 1:	Regional Vicinity	2
Exhibit 2:	Project Site	3
Exhibit 3:	DSF Recovery Units	5
Exhibit 4:	Soils	8
Exhibit 5:	DSF Habitat Suitability	10
Appendix		
Appendix A	Site Photographs	

Section 1 Introduction

ELMT Consulting (ELMT) conduced a Delhi Sands Flower-loving Fly (DSF) Habitat Suitability Assessment for an approximately 23-acre Project Site located within APNs 0218-111-60 and -61, in the City of Ontario, San Bernardino County, California. Thomas J. McGill, Ph.D., inventoried the project site to determine the suitability ratings of the Delhi Sands habitats on October 31, 2022. This assessment was conducted to determine the extent to which the soils on the project site support clean Delhi fine sand soils capable of providing suitable habitat for DSF, quantify the amount of such habitat, and determine the general location and distribution of such soils within the project site boundaries.

1.1 PROJECT LOCATION

The project site is generally located west of Interstate 15 and south of State Route 60, east of State Route 83, and north of the State Route 91 in the City of Ontario, San Bernardino County, California. The site is depicted on Guasti quadrangle of the United States Geological Survey's (USGS) 7.5-minute map series within Section 10 of Township 2 South, Range 7 West (Exhibit 1, *Site Vicinity*). Specifically, the project site is located immediately west of Archibald Avenue, north of Chino Avenue, south of Riverside Drive, and east of the Cucamonga Creek Channel within APNs 0218-111-60 and -61 (Exhibit 2, *Project Site*).



DELHI SANDS FLOWER-LOVING FLY SUITABILITY ASSESSMENT ARCHIBALD AVENUE PROJECT

O 0.25 0.5 1

Regional Vicinity

Source: USA Topographic Map, San Bernardino County



DELHI SANDS FLOWER-LOVING FLY SUITABILITY ASSESSMENT ARCHIBALD AVENUE PROJECT

Project Site

Section 2 Background

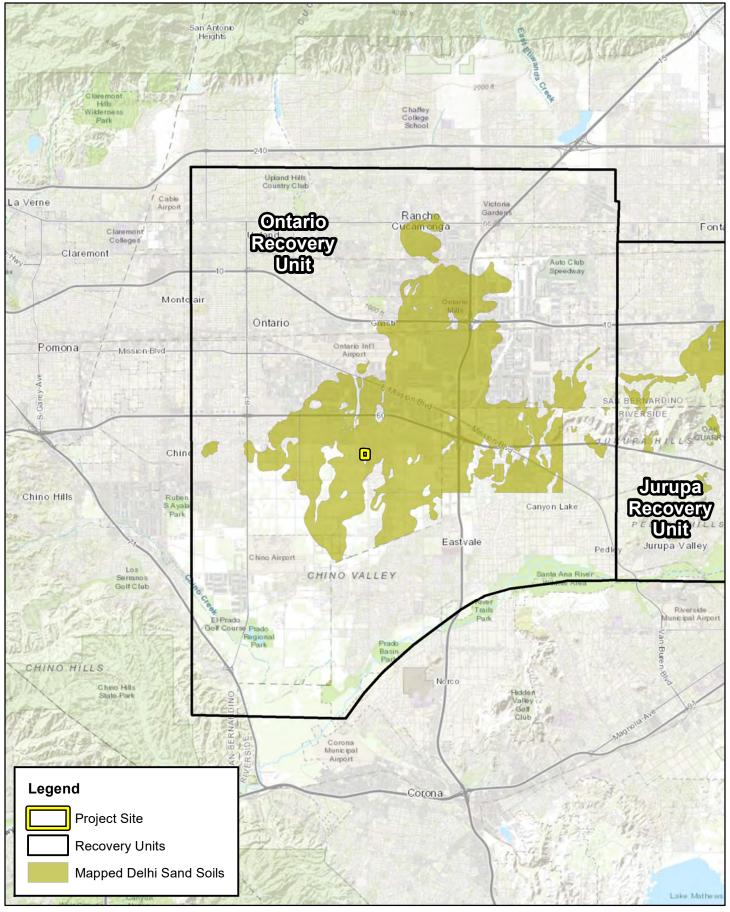
It has been generally acknowledged that DSF can be found to occur in Delhi sand soils, particularly clean dune formations composed of Aeolian sands. Conversely, soils and sands deposited by fluvial processes from the surrounding alluvial fans do not support DSF. These alluvial soils are composed of course sands, cobble and gravel (Tujunga soils) or coarse sands, silts and clays (Cieneba soils). In this part of San Bernardino County, the separation of soil types has been lost due to the mixing and cross contamination from years of agricultural activities, development, and other man-made disturbances.

Depending on the extent of mixing and contamination, some areas formally mapped as Delhi sand soils no longer have potential to support DSF populations. Conversely, some areas formally mapped as Cieneba soils may now supported wind deposited Delhi sand soils and have potential to support DSF. Six DSF experts (Ken Osborne, Greg Ballmer, Rudy Matoni, Karin Cleary-Rose, Alison Anderson and Tom McGill) used this criterion, the relative abundance of clean Delhi sand soils versus the amount of Cienba or other alluvial soils, to rate the suitability of the habitat to support DSF (Michael Brandman Associates, 2003). Soils high in gravel and alluvial materials, or high in fine materials such as silts and clays, were rated low, while soils that appear to be high in Aeolian deposited sands were rated high. This qualitative assessment of DSF habitat was further refined by considering the relative degree of soil compaction. Alluvial soils have a tendency to solidify to a hard surface pavement, while Aeolian soils are easier to penetrate and provide good substrate for DSF.

Although it has been common to attribute the presence of four common plant species California buckwheat (*Eriogonum fasciculatum*), California croton (*Croton californicus*), deer weed (*Acmispon glaber*), and telegraph weed (*Heterotheca grandiflora*) as indicators of habitat suitability, for the assessment, vegetation composition was not given much weight in making this habitat evaluation. These dominant plant species, and plant species composition of habitats, may not be directly relevant to larval development (due to likely predatory or parasitic nature of DSF larvae) (Osborne, et al. 2003). The known immature life histories of the nine asiloid fly families, including that to which the DSF is classified, are primarily predatory and/or parasitic on other invertebrate species (mainly insects) and the presence or absence of plant species appears not to be relevant to the life history of these flies.

Land with suitable DSF habitat includes only those areas with open, clean and unconsolidated Delhi Series soils that have not been permanently altered by residential, commercial, or industrial development, or other human actions. Areas known to contain Delhi sand soils and/or to be occupied by DSF have been divided by USFWS into three recovery units (Colton, Jurupa, and Ontario Recovery Units (USFWS, 1997)). These recovery units are defined as large geographic areas based on geographic proximity, similarity of habitat, and potential genetic exchange.

The project site is located within the Ontario Recovery Unit (Exhibit 2, *DSF Recovery Units*). The Project Site was originally in an agricultural preserve in south portion of the City of Ontario but I now surround by residential development on all four sides.



CONSUMER CONSUMER



DELHI SANDS FLOWER-LOVING FLY SUITABILITY ASSESSMENT ARCHIBALD AVENUE PROJECT

DSF Recovery Units

Section 3 Methodology

The criteria discussed in detail below were used to rate the relative abundance of clean Delhi sand soils verses the amount of Cieneba Tujunga, or other alluvial soils, to rate the suitability of the habitat to support DSF. Soils high in gravel and alluvial materials, or high in fine materials such as silts and clays, were rated low, while soils that appear to be high in Aeolian deposited sands were rated high. This qualitative assessment of DSF habitat was further refined by considering the relative degree of soil compaction. Alluvial soils have a tendency to solidify to a hard surface pavement, while Aeolian soils are loose sandy soils that are easier to penetrate and provide good substrate for DSF.

3.1 SOIL

Onsite and adjoining soils were researched prior to the field visit using the United States Department of Agricultural (USDA) Natural Resources Conservation Survey (NRCS) Soil Survey for San Bernardino County, California. In particular, the USDA NRCS was reviewed to determine the location of mapped Delhi fine sand soils on or within the immediate vicinity of the project site. The project site is underlain by Delhi fine sand and Hilmar loamy fine sand soils (refer to Exhibit 4, *Soils*).

3.2 **VEGETATION**

Vegetative resources and surrounding land uses were also assessed as part of determining baseline conditions by walking meander transects and recording all species observed and adjacent land uses. Common plant species observed during the field investigation were identified by visual characteristics and morphology in the field and recorded in a field notebook. Unusual and less-familiar plants were photographed in the field and identified in the laboratory using taxonomic guides. Taxonomic nomenclature used in this study follows the 2012 Jepson Manual (Hickman 2012). In this report, scientific names are provided immediately following common names of plant species (first reference only).

3.3 HABITAT SUITABILITY ASSESSMENT

The scope of the updated habitat suitability assessment was to determine the continued presence and distribution of consolidated and unconsolidated soils and to further evaluate the quality of Delhi Sands across the site as it pertains to DSF. ELMT biologist Tom McGill surveyed the project site on October 31, 2022.

The habitat suitability assessment consisted of a visual and tactile inspection of all areas on the project site that contain Delhi sand soils. The soils within the project site are mapped as Delhi fine sands (Exhibit 3, *Soils*). The site was evaluated for the quality or purity of Delhi Sands and for its potential to support DSF. Areas were assigned one or more ratings ranging between 1 and 5, with 5 being the best quality and most suitable habitat:

1. Soils dominated by heavy deposits of alluvial material including coarse sands and gravels with little or no Delhi sand soils and evidence of soil compaction. Developed areas, non-Delhi sands

- soils with high clay, silt, and/or gravel content. Delhi sands extensively and deeply covered by dumping of exotic soils, rubble, trash or organic debris. *Unsuitable*.
- Delhi sand soils are present, but the soil characteristics include a predominance of alluvial
 materials (Tujunga Soils and Hilmar loamy sand), or predominance of other foreign
 contamination. Sever and frequent disturbance (such as maintenance yard or high use roadbed).

 Very Low Quality.
- 3. Although not clean, sufficient Delhi sand soils are present to prevent soil compaction. Moderately contaminated Delhi sands. Delhi sands with moderate to high disturbance (such as annual disking). Sufficient Delhi sands are present to prevent soil compaction (related to contamination by foreign soils). Some sandy soils exposed on the surface due to fossorial animal activity. Low Quality.
- 4. Abundant clean Delhi sand soils with little or no foreign soils (such as alluvial material, Tujunga soils or Hilmar loamy sand) present. Moderate abundance of exposed sands on the soil surface. Low vegetative cover. Evidence of moderate degree of fossorial animal activity by vertebrates and invertebrates. May represent high quality habitat with mild or superficial disturbance. *Moderate Quality*.
- 5. Sand dune habitat with clean Delhi sand soils. High abundance of exposed sands on the soil surface. Low vegetative cover. Evidence (soil surface often gives under foot) of high degree of fossorial animal activity by vertebrates and invertebrates. Sand associated plant and arthropod species may be abundant. *High Quality*.

It should be noted that habitat qualities often vary spatially within a site so that conditions on a site fall within a range of qualities. Further, overall habitat quality is affected by the overall habitat value of a site.



DELHI SANDS FLOWER-LOVING FLY SUITABILITY ASSESSMENT ARCHIBALD AVENUE PROJECT Soils

CONSUMING

0 125 250 500 Feet

Section 4 Results

4.1 EXISTING CONDITIONS

The proposed project site is an undeveloped property in the City of Ontario. The site is bounded to the north, west, south, and east by existing development. The site has been actively farmed for several with a variety of crops and disked between rotation of crops. No native vegetation exists on the project site. The current crop in place during the assessment was wheat.

The project site is mapped by the as supporting Delhi fine sand soils in band running north to south on the western and eastern boundary of the project site. The project site has been subject to a variety of anthropogenic impacts for several decades due to farming of the site, including crop rotation, disking, irrigation and use of fertilizers, herbicides and insecticides. There is no indication of a band of intact band of clean Delhi Sand soils.

4.2 SUITABILITY ASSESSMENT

Dr. McGill examined of the soil quality on the project site on October 31, 2022, using the referenced DSF habitat suitability scale (Ballmer, Osborne, McGill 2003). Although a small portion of the project site is mapped by NRCS as supporting Delhi Sand soils, farming of the site, combined with disking the band of Delhi Sand soils at a 90-degree angle, has thoroughly mixed what Delhi Sands that may have historically existed on the project site, with the much larger areas of clay soils found on either side of the central band of Delhi Sand soils. Due to these historic and ongoing land uses, no undisturbed native plant communities exist on the site. The site supports one (1) land cover type that is classified as disturbed. It is evident that the long-standing regime of crop rotation and disking that the small band of Delhi Sand soils mapped within the center of the site, has been thoroughly mixed with the clay soils that surround this small band. No clean Delhi Sands are present and the site is considered unsuitable habitat for DSF (refer to Exhibit 5, *DSF Habitat Suitability*).



0 250 500 1,000 Feet DELHI SANDS FLOWER-LOVING FLY SUITABILITY ASSESSMENT ARCHIBALD AVENUE PROJECT

DSF Habitat Suitability

Section 5 Summary and Conclusion

A small band of Delhi Sand soil was assessed on October 31, 2022, using the referenced DSF habitat suitability scale (Ballmer, Osborne, McGill 2003), to determine the band provided intact, clean Delhi Sand soils capable of supporting a population of DSF. Although the project site is mapped by NRCS as sporting Delhi Sand soils, farming of the site, combined with the disking of the band of Delhi Sand soils at a 90-degree angle has thoroughly mixed what Delhi Sands that may have historically on the site with the much larger areas of clay soils found on either side of the central band of Delhi Sand soils. Due to these historic and ongoing land uses, no undisturbed native plant community exist on the site. The small band of Delhi Sand soils that was mapped as historically occurring on the site, has been thoroughly mixed with the clay soils and clean Delhi Sands are no longer present. The site is considered unsuitable habitat for DSF and was assigned a habitat suitability rating of 1.

Section 6 References

- Osborne, K.H. 2002a. Focused surveys for the Delhi Sand giant flower-loving fly (*Rhaphiomidas terminatus abdominalis*) on a 125-acre portion of the Fontana Business Center site. Submitted to USFWS October 15, 2002.
- U.S. Department of Agriculture, Natural Resources Conservation Service. 2021. *Web Soil Survey*. Online at http://websoilsurvey.nrcs.usda.gov/app/.
- U.S. Fish and Wildlife Services. 1996. Habitat Conservation Plan in support of the issuance of a Section 10(a) permit for incidental take of the endangered Delhi Sands Flower-Loving Fly (*Rhaphiomidas terminatus abdominalis*) in connection with the completion of the Cantara residential project in the City of Colton, California.
- U.S. Fish and Wildlife Services. 1997. Final Recovery Plan for Delhi Sands Flower-Loving Fly (*Rhaphiomidas terminatus abdominalis*) U.S. Fish and Wildlife Services, Portland, Or. 51 pages.
- U.S. Fish and Wildlife Service. 2019. Recovery Plan Amendment for Delhi Sands Flower-Loving Fly (*Rhaphiomidas terminatus abdominalis*).
- U.S. Fish and Wildlife Services. 2008. Delhi Sands Flower-Loving Fly (*Rhaphiomidas terminatus abdominalis*) 5-Year Review: Summary and Evaluation. Carlsbad, California. March 2008.

Appendix A Site Photographs



Photograph 1. Looking Northwest across the agricultural field from the southern boundary of the Site.



Photograph 2. Looking West from inside the eastern boundary of the Site.





Photograph 3. A close-up of the soils within center of the Site. Soils are dark, indicative of Clay Soils.



Photograph 4. Looking North at the center of the Site where Delhi Sand soils have been mapped.



Photograph 5. Closeup of the soils with the center of the site. Note the dark color and clumping of the soils, indicative of high clay content of the soils.



Photograph 6. Looking North from the center of the site, along the north boundary. Note the dark color and clumping of the soils, indicative of the high clay content of the soils.



CULTURAL RESOURCES ASSESSMENT

Assessor Parcel Number 0218-111-60 City of Ontario, San Bernardino County, California

Prepared for:

Jeff Ragland RB Ontario LLC 858-610-0600 jeff@thelandmarkcompany.com

Prepared by:

David Brunzell, M.A., RPA Contributions by Timothy Blood, M.A. BCR Consulting LLC Claremont, California 91711

Project No. RBO2201

Data Base Information:

Type of Study: Intensive Survey
Resources Recorded: None
Keywords: Archibald Ave, Negative Findings
USGS Quadrangle: 7.5-minute Guasti, California (1981)



December 16, 2022

MANAGEMENT SUMMARY

BCR Consulting LLC (BCR Consulting) is under contract to RB Ontario LLC to complete a Cultural Resources Assessment of Assessor Parcel Number 0218-111-60 Project (the project) located in the City of Ontario (City), San Bernardino County, California. A cultural resources records search, intensive-level pedestrian field survey, Native American Heritage Commission (NAHC) Sacred Lands File Search, and vertebrate paleontological resources overview were conducted for the project in partial fulfillment of the California Environmental Quality Act (CEQA). The records search results revealed that 11 previous cultural resource studies have taken place, and five cultural resources have been identified within the half-mile research radius. None of the previous studies have assessed the project site for cultural resources and no cultural resources have been identified within its boundaries. No cultural resources of any kind were identified during the field survey. Therefore, no significant impact related to historical resources is anticipated and no further investigations are recommended for the proposed project unless:

- The proposed project is changed to include areas that have not been subject to this cultural resource assessment;
- Cultural materials are encountered during project activities.

The current study attempted to determine whether significant archaeological deposits were present on the proposed project site. Although none were yielded during the records search and field survey, ground-disturbing activities have the potential to reveal buried deposits not observed on the surface. Prior to the initiation of ground-disturbing activities, field personnel should be alerted to the possibility of buried prehistoric or historic cultural deposits. In the event that field personnel encounter buried cultural materials, work in the immediate vicinity of the find should cease and a qualified archaeologist should be retained to assess the significance of the find. The qualified archaeologist shall have the authority to stop or divert construction excavation as necessary. If the qualified archaeologist finds that any cultural resources present meet eligibility requirements for listing on the California Register or the National Register of Historic Places (National Register), plans for the treatment, evaluation, and mitigation of impacts to the find will need to be developed. Prehistoric or historic cultural materials that may be encountered during ground-disturbing activities include:

- historic-period artifacts such as glass bottles and fragments, cans, nails, ceramic and pottery fragments, and other metal objects;
- historic-period structural or building foundations, walkways, cisterns, pipes, privies, and other structural elements;
- prehistoric flaked-stone artifacts and debitage (waste material), consisting of obsidian, basalt, and or cryptocrystalline silicates;
- groundstone artifacts, including mortars, pestles, and grinding slabs;
- dark, greasy soil that may be associated with charcoal, ash, bone, shell, flaked stone, groundstone, and fire affected rocks;
- human remains.

Findings were negative during the Sacred Lands File search with the NAHC (see Appendix C). The City will initiate Assembly Bill (AB) 52 Native American Consultation for the project. Since the City will initiate and carry out the required Native American Consultation, the results of the consultation are not provided in this report. However, this report may be used during

the consultation process, and BCR Consulting staff is available to answer questions and address concerns as necessary.

According to CEQA Guidelines, projects subject to CEQA must determine whether the project would "directly or indirectly destroy a unique paleontological resource". The Paleontological Overview provided in Appendix D has recommended that:

The geologic units underlying the project area are mapped primarily as alluvial fan deposits from the Holocene and late Pleistocene epochs (Morton and Miller, 2006). Pleistocene alluvial units are considered to be highly paleontologically sensitive. The Western Science Center does not have localities within the project area or within a 1 mile radius; however, WSC does have localities in similarly mapped localities across Southern California.

Any fossil specimen from the Assessor Parcel Number 0218-111-60 Project would be scientifically significant. Excavation activity associated with the development of the project area would impact paleontologically sensitive Pleistocene alluvial units, and it is the recommendation of the Western science Center that a paleontological resource mitigation program be put in place to monitor, salvage, and curate any recovered fossils associated with the study area.

If human remains are encountered during any project activities, State Health and Safety Code Section 7050.5 states that no further disturbance shall occur until the County Coroner has made a determination of origin and disposition pursuant to Public Resources Code Section 5097.98. The County Coroner must be notified of the find immediately. If the remains are determined to be prehistoric, the Coroner will notify the NAHC, which will determine and notify a Most Likely Descendant (MLD). With the permission of the landowner or his/her authorized representative, the MLD may inspect the site of the discovery. The MLD shall complete the inspection within 48 hours of notification by the NAHC.

TABLE OF CONTENTS

MΑ	NAGEMENT SUMMARY	ii
IN	RODUCTIONREGULATORY SETTING	1 1
NΑ	TURAL SETTING	5
CU	LTURAL SETTINGPREHISTORIC CONTEXTHISTORY	5
PE	RSONNEL	8
ME	THODSRESEARCHFIELD SURVEY	8
RE	SULTSRESEARCHFIELD SURVEY	9
RE	COMMENDATIONS	10
RE	FERENCES	12
FIC	GURES	
1:	Project Location Map	2
TΑ	BLES	
A:	Cultural Resources and Reports Within One Half-Mile of the Project Site	9
ΑP	PENDICES	
A: B: C:	RECORDS SEARCH BIBLIOGRAPHY PROJECT PHOTOGRAPHS NATIVE AMERICAN HERITAGE COMMISSION CORRESPONDENCE PALEONTOLOGICAL OVERVIEW	

INTRODUCTION

BCR Consulting LLC (BCR Consulting) is under contract to RB Ontario LLC to complete a Cultural Resources Assessment of Assessor Parcel Number 0218-111-60 Project (project) in the City of Ontario (City), San Bernardino County, California. The project occupies approximately 23 acres and is bounded by residential properties to the west, south, and north and Archibald Avenue borders the project site to the east. A cultural resources records search, intensive pedestrian field survey, vertebrate paleontological resources overview, and Sacred Lands File search with the Native American Heritage Commission (NAHC) were conducted for the project in partial fulfillment of the California Environmental Quality Act (CEQA). The project site is located in Section 10 of Township 2 South, Range 7 West, San Bernardino Baseline and Meridian. It is depicted on the United States Geological Survey (USGS) *Guasti, California* (1981) 7.5-minute topographic quadrangle (Figure 1).

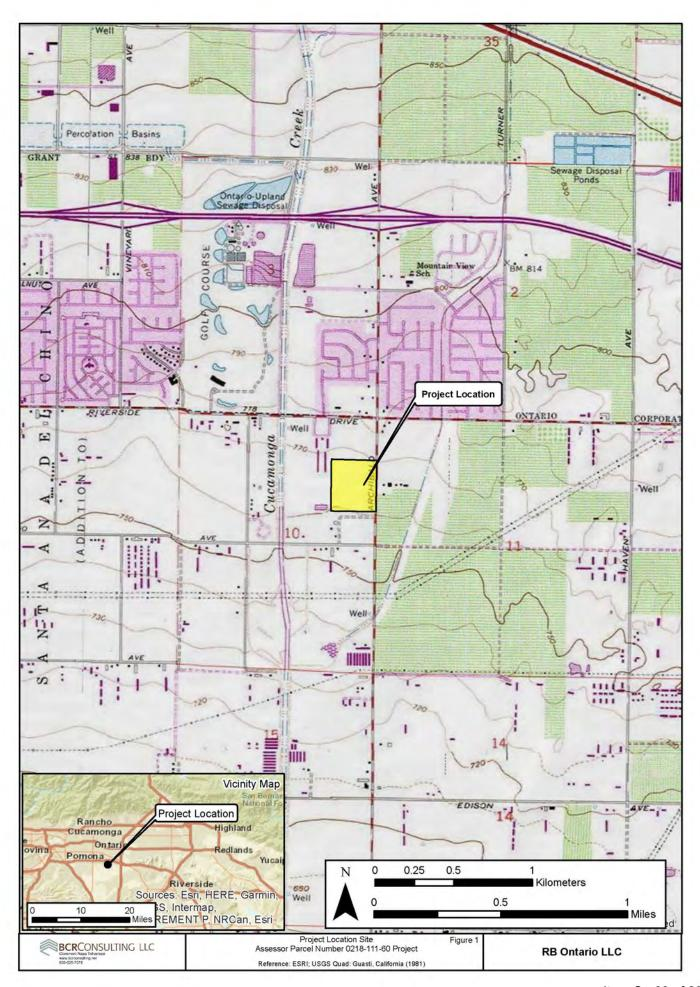
Regulatory Setting

The California Environmental Quality Act. CEQA applies to all discretionary projects undertaken or subject to approval by the state's public agencies (California Code of Regulations 14(3), § 15002(i)). Under CEQA, "A project with an effect that may cause a substantial adverse change in the significance of a historical resource is a project that may have a significant effect on the environment" (Cal. Code Regs. tit. 14(3), § 15064.5(b)). State CEQA Guidelines section 15064.5(a) defines a "historical resource" as a resource that meets one or more of the following criteria:

- Listed in, or eligible for listing in, the California Register of Historical Resources (California Register)
- Listed in a local register of historical resources (as defined at Cal. Public Res. Code § 5020.1(k))
- Identified as significant in a historical resource survey meeting the requirements of § 5024.1(g) of the Cal. Public Res. Code
- Determined to be a historical resource by a project's lead agency (Cal. Code Regs. tit. 14(3), § 15064.5(a))

A historical resource consists of "Any object, building, structure, site, area, place, record, or manuscript which a lead agency determines to be historically significant or significant in the architectural, engineering, scientific, economic, agricultural, educational, social, political, military, or cultural annals of California...Generally, a resource shall be considered by the lead agency to be 'historically significant' if the resource meets the criteria for listing in the California Register of Historical Resources" (Cal. Code Regs. tit. 14(3), § 15064.5(a)(3)).

The significance of a historical resource is impaired when a project demolishes or materially alters in an adverse manner those physical characteristics of a historical resource that convey its historical significance and that justify its eligibility for the California Register. If an impact on a historical or archaeological resource is significant, CEQA requires feasible measures to minimize the impact (State CEQA Guidelines § 15126.4 (a)(1)). Mitigation of significant impacts must lessen or eliminate the physical impact that the project will have on the resource. Section 5024.1 of the Cal. Public Res. Code established the California Register. Generally, a resource is considered by the lead agency to be "historically significant" if the resource meets



the criteria for listing in the California Register (Cal. Code Regs. tit. 14(3), § 15064.5(a)(3)). The eligibility criteria for the California Register are similar to those of the National Register of Historic Places (National Register), and a resource that meets one or more of the eligibility criteria of the National Register will be eligible for the California Register.

The California Register program encourages public recognition and protection of resources of architectural, historical, archaeological, and cultural significance, identifies historical resources for state and local planning purposes, determines eligibility for state historic preservation grant funding and affords certain protections under CEQA. Criteria for Designation:

- 1. Associated with events that have made a significant contribution to the broad patterns of local or regional history or the cultural heritage of California or the United States.
- 2. Associated with the lives of persons important to local, California or national history.
- 3. Embodies the distinctive characteristics of a type, period, region or method of construction or represents the work of a master or possesses high artistic values.
- 4. Has yielded, or has the potential to yield, information important to the prehistory or history of the local area, California or the nation.

In addition to meeting one or more of the above criteria, the California Register requires that sufficient time has passed since a resource's period of significance to "obtain a scholarly perspective on the events or individuals associated with the resources." (CCR 4852 [d][2]). Fifty years is normally considered sufficient time for a potential historical resource, and in order that the evaluation remain valid for a minimum of five years after the date of this report, all resources older than 45 years (i.e. resources from the "historic-period") will be evaluated for California Register listing eligibility, or CEQA significance. The California Register also requires that a resource possess integrity. This is defined as the ability for the resource to convey its significance through seven aspects: location, setting, design, materials, workmanship, feeling, and association.

Finally, CEQA requires that significant effects on unique archaeological resources be considered and addressed. CEQA defines a unique archaeological resource as any archaeological artifact, object, or site about which it can be clearly demonstrated that, without merely adding to the current body of knowledge, there is a high probability that it meets any of the following criteria:

- 1. Contains information needed to answer important scientific research questions and there is a demonstrable public interest in that information.
- 2. Has a special and particular quality such as being the oldest of its type or the best available example of its type.
- 3. Is directly associated with a scientifically recognized important prehistoric or historic event or person.

CEQA Guidelines Section 15064.5 Appendix G includes significance criteria relative to archaeological and historical resources. These have been utilized as thresholds of significance here, and a project would have a significant environmental impact if it would:

- a) cause a substantial adverse change in the significance of a historical resource as defined in section 10564.5;
- b) Cause a substantial adverse change in the significance of an archaeological resource pursuant to Section 10564.5:
- c) Disturb any human remains, including those interred outside of formal cemeteries.

Tribal Cultural Resources. The Legislature added requirements regarding tribal cultural resources for CEQA in Assembly Bill 52 (AB 52) that took effect July 1, 2015. AB 52 requires consultation with California Native American tribes and consideration of tribal cultural resources in the CEQA process. By including tribal cultural resources early in the CEQA process, the legislature intended to ensure that local and Tribal governments, public agencies, and project proponents would have information available, early in the project planning process, to identify and address potential adverse impacts to tribal cultural resources. By taking this proactive approach, the legislature also intended to reduce the potential for delay and conflicts in the environmental review process. To help determine whether a project may have such an effect, the Public Resources Code requires a lead agency to consult with any California Native American tribe that requests consultation and is traditionally and culturally affiliated with the geographic area of a Proposed Project. Since the City will initiate and carry out the required AB52 Native American Consultation, the results of the consultation are not provided in this report. However, this report may be used during the consultation process, and BCR Consulting staff are available to answer questions and address comments as necessary.

Paleontological Resources. CEQA provides guidance relative to significant impacts on paleontological resources, indicating that a project would have a significant impact on paleontological resources if it disturbs or destroys a unique paleontological resource or site or unique geologic feature. Section 5097.5 of the California Public Resources Code specifies that any unauthorized removal of paleontological remains is a misdemeanor. Further, California Penal Code Section 622.5 sets the penalties for damage or removal of paleontological resources. CEQA documentation prepared for projects would be required to analyze paleontological resources as a condition of the CEQA process to disclose potential impacts. Please note that as of January 2018 paleontological resources are considered in the geological rather than cultural category. Therefore, paleontological resources are not summarized in the body of this report. A paleontological overview completed by the Western Science Center is provided as Appendix D.

City of Ontario. The City has adopted the Ontario Development Code that establishes historic preservation activities and requirements. Properties may be designated at the local level as Historic Landmarks or Districts. Unless there is evidence for extraordinary importance, only properties over 50 years of age are eligible for inclusion. A property that meets one or more of the following criteria is eligible to be placed on the City's List of Historic Landmarks and Districts if:

- 1. It meets the criteria for listing in the NRHP; or
- 2. it meets the criterion for listing in the CRHR; or
- 3. it meets one of more of the following criteria:
 - A. It exemplifies or reflects special elements of the City's history;
 - B. It is identified with persons or events significant in local, state, or national history;
 - C. It is representative of the work of a notable builder, designer, architect, or artist;
 - D. It embodies distinguishing characteristics of a style, type, period, or method of construction;
 - E. It is noteworthy example of the use of indigenous materials or craftsmanship;
 - F. It embodies elements that represent a significant structural, engineering, or architectural achievement or innovation;
 - G. It has a unique location, a singular physical characteristic, or is an established and familiar visual feature of a neighborhood, community of the City; or
 - H. It is one of the few remaining examples in the City, region, state, or nation possessing distinguishing characteristics of an architectural or historical type or specimen.
 - I. It has yielded or is likely to yield information important to the City's history or prehistory.

Landmarks and Districts listed in the National Register or the California Register are automatically listed as City Historic Landmarks and Districts. A City Landmark and/or District must also possess integrity.

NATURAL SETTING

The project is located in the Pomona Valley, which is bounded on the west by the San Jose Hills, on the south by the Chino Hills, on the north by the foothills of the San Gabriel Mountains (USGS 1981), and on the east by La Sierra and the Jurupa Mountains. Local rainfall ranges from 5 to 15 inches annually (Jaeger and Smith 1971:36-37). The area containing the project site exhibits a very gradual southerly slope, which lies on a flood plain that feeds the Santa Ana River approximately five miles to the south (USGS 1981). The native biology of the region is difficult to reconstruct due to weed abatement, development of agriculture, and municipal, and industrial impacts. However, the project site is situated in the Upper Sonoran Life Zone, which is locally present between approximately 500 and 5,000 feet AMSL. This zone typically comprises cismontane valleys and low mountain slopes dominated by mixed coastal sage scrub and chaparral vegetation communities (Williams 2008).

CULTURAL SETTING

Prehistoric Context

The project site is located within the traditional boundaries of the Gabrielino (Bean and Smith 1978; Kroeber 1925). The Gabrielino probably first encountered Europeans when Spanish explorers reached California's southern coast during the 15th and 16th centuries (Bean and Smith 1978; Kroeber 1925). The first documented encounter, however, occurred in 1769 when Gaspar de Portola's expedition crossed Gabrielino territory (Bean and Smith 1978). Other brief encounters took place over the years, and are documented in McCawley 1996 (citing numerous sources). The Gabrielino name has been attributed by association with the Spanish mission of San Gabriel, and refers to a subset of people sharing speech and customs with

other Cupan speakers (such as the Juaneño/Luiseño/Ajachemem) from the greater Takic branch of the Uto-Aztecan language family (Bean and Smith 1978). Gabrielino villages occupied the watersheds of various rivers (locally including the Santa Ana) and intermittent streams. Chiefs were usually descended through the male line and often administered several villages. Gabrielino society was somewhat stratified and is thought to have contained three hierarchically ordered social classes which dictated ownership rights and social status and obligations (Bean and Smith 1978:540-546). Plants utilized for food were heavily relied upon and included acorn-producing oaks, as well as seed-producing grasses and sage. Animal protein was commonly derived from rabbits and deer in inland regions, while coastal populations supplemented their diets with fish, shellfish, and marine mammals (Boscana 1933, Heizer 1968, Johnston 1962, McCawley 1996). Dog, coyote, bear, tree squirrel, pigeon, dove, mud hen, eagle, buzzard, raven, lizards, frogs, and turtles were specifically not utilized as a food source (Kroeber 1925:652).

History

Historic-era California is generally divided into three periods: the Spanish or Mission Period (1769 to 1821), the Mexican or Rancho Period (1821 to 1848), and the American Period (1848 to present).

Spanish Period. The first European to pass through the area is thought to be a Spaniard called Father Francisco Garces. Having become familiar with the area, Garces acted as a guide to Juan Bautista de Anza, who had been commissioned to lead a group across the desert from a Spanish outpost in Arizona to set up quarters at the Mission San Gabriel in 1771 near what today is Pasadena (Beck and Haase 1974). Garces was followed by Alta California Governor Pedro Fages, who briefly explored the region in 1772. Searching for San Diego Presidio deserters, Fages had traveled through Riverside to San Bernardino, crossed over the mountains into the Mojave Desert, and then journeyed westward to the San Joaquin Valley (Beck and Haase 1974).

Mexican Period. In 1821, Mexico overthrew Spanish rule and the missions began to decline. By 1833, the Mexican government passed the Secularization Act, and the missions, reorganized as parish churches, lost their vast land holdings, and released their neophytes (Beattie and Beattie 1974).

American Period. The American Period, 1848–Present, began with the Treaty of Guadalupe Hidalgo. In 1850, California was accepted into the Union of the United States primarily due to the population increase created by the Gold Rush of 1849. The cattle industry reached its greatest prosperity during the first years of the American Period. Mexican Period land grants had created large pastoral estates in California, and demand for beef during the Gold Rush led to a cattle boom that lasted from 1849–1855. However, beginning about 1855, the demand for beef began to decline due to imports of sheep from New Mexico and cattle from the Mississippi and Missouri Valleys. When the beef market collapsed, many California ranchers lost their ranchos through foreclosure. A series of disastrous floods in 1861–1862, followed by a significant drought further diminished the economic impact of local ranching. This decline combined with ubiquitous agricultural and real estate developments of the late 19th century, set the stage for diversified economic pursuits that continue to this day (Beattie and Beattie 1974; Cleland 1941).

Ontario. Ontario, California was founded as a township in September 1882 by George and William B. Chaffey, named after their home of Ontario, Canada. The brothers purchased 6,218 acres of land with water rights and set aside 640 acres for the community of Ontario. Half of the initial 640 acres was deeded to the Chaffey Agricultural College as an endowment. On December 10, 1891, Ontario was incorporated as a city under the California Constitution with a City Council-City Manager form of government. In 1903, Ontario was proclaimed a "Model Irrigation Colony" by an Act of Congress. Ontario had many modern innovations, many of which still show their value today. An impressive two-hundred feet wide and eight miles long, Euclid Avenue (on the National Register List of Historic Places) was the stately back-bone of the colony.

Provisions for an electric railway, water rights for each landowner, a local educational institution, electric lights, one of the first long distance telephone lines, and public access to water and transportation set a new standard for rural communities and irrigation practices and ensured the success of the Model Colony. Water originating from the nearby San Gabriel Mountains was readily available. In addition to accessible water, climate conditions in Ontario were similar to those in the Mediterranean with dry, hot summers and cool, moist winters as regular occurrences. Ontario first developed as an agricultural community, largely, but not exclusively, devoted to the citrus industry. In addition to oranges, the production of peaches, walnuts, lemons, olives and grapes were also important to the growth of Ontario and neighboring cities (City of Ontario; Galvin & Associates 2004:7).

In 1923, airplane enthusiasts Waldo Waterman and Archie Mitchell established Latimer Field. From that point on, Ontario became an aviation town. Urban growth pushed the fliers east until they took up their permanent residence located at the Ontario World Airport. During WWII, this airport was a busy training facility for pilots. After WWII, construction boomed in Ontario as the city's growth more than doubled by the end of the 1950s. In 1954, four new schools were built, with land for three more being purchased. That same year, the Interstate 10 opened for public use, diminishing or altering commercial traffic through Ontario. The downtown area found competition in neighborhood shopping centers that featured large parking lots and national brand chain stores (Rounds 1999:125-126).

As the citrus industry declined, large tracts of orange groves gave way to new housing for settlers to the region. Following the 1960s and 1970s, the city's population had grown from 46,617 to 87,300 residents as Ontario expanded its boundaries eastward to encompass Guasti and the large tracts of vineyards beyond it (Rounds 1999:130). Ontario has become a diversified community with approximately 173,000 residents in 2015. Although the City boundaries have been extended from 0.38 square miles in 1891 to almost 50 square miles today, Ontario's Historic Downtown still retains the original subdivision pattern established by the Chaffey brothers (City of Ontario 2018).

The dry, arid climate made Ontario amenable to several agricultural products. While irrigation innovations brought abundant water to Ontario for its booming citrus industry, the cultivation of grape vineyards and wineries enjoyed similar success in the area. Secondo Guasti, an Italian immigrant who arrived in California in 1883, saw promise in the sandy sediment and subsurface water supply of the area south of Cucamonga and Ontario. Together with several other Italians,

Guasti purchased 2,000 acres of land for \$60,000 to establish the Italian Vineyard Company (The Ontario City Library 2017:74; Rounds 1999:88). Guasti township, an unincorporated community comprising 1,200 mostly Italian and Mexican immigrants who worked on the vineyards and wine-making processes, was concurrently established. Secondo Guasti funded the construction of a fire station, a school, markets and shops, a dairy and farms, rows of clapboard houses for workers, and much more to be utilized by the community. Guasti's winery operation was modern by contemporary standards, with grapes being mechanically crushed and transported by conveyors, pumps, and hoses. In 1908 a narrow-gauge railroad brought grapes to the crusher, and in 1909 a refrigeration plant was installed to control fermentation temperatures. At its peak, the Italian Vineyard Company was renowned as the largest vineyard in the world, comprising nearly 5,000 acres of vineyards (Hees 2015).

Vineyards and wineries persisted as a specialty of the area through the first half of the 1900s. Even during the years of Prohibition, the vineyards continued to produce grapes for sacramental wine or home winemaking. Over the course of the ensuing decades, the vineyard workforces diversified from Italian immigrant labor to include Mexicans, Asians, and African Americans. Secondo Guasti passed away in 1927, leaving the company to his son Secondo II before his death in 1934. The Italian Vineyard Company's winery site was sold to Garrett & Company in 1945, then to the Biane family in 1957 who operated Brookside Winery on-site until the 1980s (Ontario City Library 2017: 73, 75). The success of vineyards and their production in the first half of the twentieth century would not carry over to the latter half. At its peak in the 1940s, the region contained 60 wineries and over 45,000 acres of vineyards (Weeks 2008: 49). By the 1950s, profits for the region's sweet wine began to decline as national tastes began to favor dry table wines. New, more profitable wineries began springing up along California's northern coastal regions that were more favorable to drier varieties of wine (Rounds 1999:128).

PERSONNEL

David Brunzell, M.A., RPA acted as the Project Manager and Principal Investigator for the current study. Mr. Brunzell also compiled the technical report and performed the cultural resources record searches through the South-Central Coastal Information Center (SCCIC). BCR Consulting Field Director Joseph Orozco, M.A., R.P.A., Crew Chief Timothy Blood, M.S., and Staff Archaeologist Doug Kazmier, B.A. completed the field survey. Mr. Blood also contributed to the technical report. The paleontological overview (provided in Appendix D) was completed by Professional Paleontologist Brittney Elizabeth Stoneburg, Collections Manager for the Western Science Center.

METHODS

Research

Mr. Brunzell completed an archaeological records search using SCCIC records at California State University, Fullerton for the current project. This archival research reviewed the status of all recorded historic and prehistoric cultural resources, and survey and excavation reports completed within the project site boundaries and within a half-mile radius of it. Additional resources reviewed included the National Register of Historic Places (National Register), the California Register, and documents and inventories published by the California Office of Historic Preservation. These include the lists of California Historical Landmarks, California

Points of Historical Interest, Listing of National Register Properties, and the Inventory of Historic Structures.

Field Survey

An intensive-level cultural resources field survey of the project site was conducted on October 31, 2022. The survey was conducted by walking parallel transects spaced approximately 15 meters apart across the accessible project site. Soil exposures were carefully examined for evidence of cultural resources. Digital photographs were taken at various points within the project site. A hand-held global positioning system (GPS) unit was available for mapping purposes, and detailed notes were taken to record field conditions and any discoveries.

RESULTS

Research

Data from the SCCIC revealed that 11 previous cultural resource studies have taken place, and five cultural resources have been recorded within one half-mile of the project site. The project site has never previously been assessed for cultural resources, and no cultural resources have been previously identified within its boundaries. The records search results are summarized in Table A and a complete bibliography is provided in Appendix A.

Table A. Cultural Resources and Reports Within One Half-Mile of the Project Site

USGS 7.5 Min Quad	Cultural Resources Within One Half-Mile of Project	Studies Within One Half-Mile
Guasti (1981)	P-36-13241: HistPeriod Residence (1/2 Mile NW) P-36-13242: HistPeriod Residence (1/2 Mile NW) P-36-13243: HistPeriod Residence (1/2 Mile NW) P-36-13244: HistPeriod Residence (1/4 Mile W) P-36-25440: HistPeriod Transmission Line (1/4 Mile S)	SB-317, 655, 800, 1029, 4150, 4171, 4174, 4675, 5424, 5976, 7968

Limited additional land-use research was performed to help characterize potential for the project site to contain any historic-period resources. Aerial photos show that the buildings, structures, and facilities that occupy the project site were constructed between 1985 and 1994 (United States Department of Agriculture 1985, 1994). Since the buildings are less than 45 years old, they are not historic in age and do not warrant further consideration under CEQA, or as a City landmark or District. Research has not yielded any evidence for historic or prehistoric resources located within the project site boundaries.

Field Survey

During the field survey BCR Consulting personnel carefully inspected the project site, and identified no cultural resources within its boundaries. Surface visibility was averaged approximately 40 percent within the project site. Ground disturbances were severe and resulted from a variety of natural and artificial factors, including pavement installation and modular building and agricultural development, as well as mechanical weed abatement, surface erosion, and adjacent road and residential construction. No historic-period or prehistoric cultural resources of any kind were identified within the project site boundaries.

RECOMMENDATIONS

BCR Consulting conducted a cultural resources assessment of Assessor Parcel Number 0218-111-60 located in the City of Ontario, San Bernardino County, California. No cultural resources of any kind (including historic-period or prehistoric archaeological resources, or historic-period architectural resources) were identified. Therefore, no significant impact related to historical resources is anticipated and no further investigations are recommended unless:

- The proposed project is changed to include areas that have not been subject to this cultural resource assessment;
- Cultural materials are encountered during project activities.

The current study attempted to determine whether significant archaeological deposits were present on the proposed project site. Although none were yielded during the records search and field survey, ground-disturbing activities have the potential to reveal buried deposits not observed on the surface. Prior to the initiation of ground-disturbing activities, field personnel should be alerted to the possibility of buried prehistoric or historic cultural deposits. In the event that field personnel encounter buried cultural materials, work in the immediate vicinity of the find should cease and a qualified archaeologist should be retained to assess the significance of the find. The qualified archaeologist shall have the authority to stop or divert construction excavation as necessary. If the qualified archaeologist finds that any cultural resources present meet eligibility requirements for listing on the California Register or the National Register of Historic Places (National Register), plans for the treatment, evaluation, and mitigation of impacts to the find will need to be developed. Prehistoric or historic cultural materials that may be encountered during ground-disturbing activities include:

- historic-period artifacts such as glass bottles and fragments, cans, nails, ceramic and pottery fragments, and other metal objects;
- historic-period structural or building foundations, walkways, cisterns, pipes, privies, and other structural elements:
- prehistoric flaked-stone artifacts and debitage (waste material), consisting of obsidian, basalt, and or cryptocrystalline silicates;
- groundstone artifacts, including mortars, pestles, and grinding slabs;
- dark, greasy soil that may be associated with charcoal, ash, bone, shell, flaked stone, groundstone, and fire affected rocks;
- human remains.

Findings were negative during the Sacred Lands File search with the NAHC (see Appendix C). The City will initiate Assembly Bill (AB) 52 Native American Consultation for the project. Since the City will initiate and carry out the required Native American Consultation, the results of the consultation are not provided in this report. However, this report may be used during the consultation process, and BCR Consulting staff is available to answer questions and address concerns as necessary.

According to CEQA Guidelines, projects subject to CEQA must determine whether the project would "directly or indirectly destroy a unique paleontological resource". The Paleontological Overview provided in Appendix D has recommended that:

The geologic units underlying the project area are mapped primarily as alluvial fan deposits from the Holocene and late Pleistocene epochs (Morton and Miller, 2006). Pleistocene alluvial units are considered to be highly paleontologically sensitive. The Western Science Center does not have localities within the project area or within a 1 mile radius; however, WSC does have localities in similarly mapped localities across Southern California.

Any fossil specimen from the Assessor Parcel Number 0218-111-60 Project would be scientifically significant. Excavation activity associated with the development of the project area would impact paleontologically sensitive Pleistocene alluvial units, and it is the recommendation of the Western science Center that a paleontological resource mitigation program be put in place to monitor, salvage, and curate any recovered fossils associated with the study area.

If human remains are encountered during any project activities, State Health and Safety Code Section 7050.5 states that no further disturbance shall occur until the County Coroner has made a determination of origin and disposition pursuant to Public Resources Code Section 5097.98. The County Coroner must be notified of the find immediately. If the remains are determined to be prehistoric, the Coroner will notify the NAHC, which will determine and notify a Most Likely Descendant (MLD). With the permission of the landowner or his/her authorized representative, the MLD may inspect the site of the discovery. The MLD shall complete the inspection within 48 hours of notification by the NAHC.

REFERENCES

Bean, Lowell John, and Charles Smith

1978 *California*, edited by R.F. Heizer. Handbook of North American Indians, Vol. 8, W.C. Sturtevant, general editor, Smithsonian Institution. Washington, D.C.

Beattie, George W., and Helen P. Beattie

1974 Heritage of the Valley: San Bernardino's First Century. Biobooks: Oakland.

Beck, Warren A., and Ynez D. Haase

1974 Historical Atlas of California. Oklahoma City: University of Oklahoma Press.

Boscana, Father Geronimo

1933 Chinigchinich: Alfred Robinson's Translation of Father Geronimo Boscana's Historic Account of the Belief, Usages, Customs and Extravagancies of the Indians of this Mission of San Juan Capistrano Called the Acagchemem Tribe. Fine Arts Press, Santa Ana.

City of Ontario

2018 *Ontario's History.* Electronic Document: https://www.ontarioca.gov/planning/historic-preservation/ontarios-history. Accessed December 21, 2018.

Cleland, Robert Glass

1941 *The Cattle on a Thousand Hills—Southern California, 1850-80.* San Marino, California: Huntington Library.

Galvin & Associates

2004 Historic Context for the New Model Colony Area. Sacramento, California.

Hees, Randy

2015 The Italian Vineyard Company Pacific Coast Narrow Gauge. Electronic document: http://www.pacificng.com/template.php?page=roads/ca/ivco/index.htm. Accessed 11/14/2019.

Heizer, Robert F.

1968 Introduction and Notes: *The Indians of Los Angeles County: Hugo Reid's Letters of 1852*, edited and annotated by Robert F. Heizer. SW Museum, Los Angeles.

Jaeger, Edmund C., and Arthur C. Smith

1971 Introduction to the Natural History of Southern California. California Natural History Guides: 13. Los Angeles: University of California Press.

Johnston, B.E.

1962 California's Gabrielino Indians. Southwest Museum, Los Angeles.

Kroeber, Alfred L.

1925 *Handbook of the Indians of California.* Bureau of American Ethnology Bulletin No. 78. Washington D.C.: Smithsonian Institution. Reprinted 1976, Dover Publications.

McCawley, William

1996 *The First Angelinos, The Gabrielino Indians of Los Angeles.* Malki Museum Press/Ballena Press Cooperative Publication. Banning/Novato, California.

Ontario City Library

2017 Early Ontario. Arcadia Publishing. California.

Rounds, Michael

1999 Ontario: the Gem of the Foothills. Heritage Media Corp.

United States Department of Agriculture

1985 Aerial Photos of San Bernardino County. Electronic Document: historicaerials.com. Accessed 12/14/2022

1994 Aerial Photos of San Bernardino County. Electronic Document: historicaerials.com. Accessed 12/14/2022

United States Geological Survey

1981 Guasti, California 7.5-minute topographic quadrangle map.

Williams, Patricia, Leah Messinger, Sarah Johnson

2008 Habitats Alive! An Ecological Guide to California's Diverse Habitats. California Institute for Biodiversity, Claremont, California.

APPENDIX A RECORDS SEARCH BIBLIOGRAPHY

Item C - 101 of 290

Report List

RBO2201

Report No.	Other IDs	Year	Author(s)	Title	Affiliation	Resources
SB-00317	NADB-R - 1060317; Voided - 76-4.2	1976	MARTZ, PATRICIA	DESCRIPTION AND EVALUATION OF THE CULTURAL RESOURCES: CUCAMONGA, DEMENS, DEER AND HILLSIDE CREEK CHANNELS, SAN BERNARDINO AND RIVERSIDE COUNTIES, CALIFORNIA	ARCHAEOLOGICAL RESEARCH UNIT, UCR	36-000270, 36-000895, 36-000897, 36-000898, 36-000899, 36-000900, 36-000901, 36-000902, 36-015231
SB-00655	NADB-R - 1060655; Voided - 78-6.2	1978	COTTRELL, MARIE G.	REPORT OF ARCHAEOLOGICAL AND PALEONTOLOGICAL RESOURCE ASSESSMENT CONDUCTED FOR A 900-ACRE PARCEL LOCATED IN THE SOUTHWEST OF ONTARIO IN SAN BERNARDINO COUNTY, CALIFORNIA	ARCHAEOLOGICAL RESOURCE MANAGEMENT CORPORATION	
SB-00800	NADB-R - 1060800; Voided - 79-6.7	1979	HEARN, JOSEPH E.	ARCHAEOLOGICAL - HISTORICAL RESOURCES ASSESSMENT FOR CHINO AVENUE/WALKER AVENUE TO CUCAMONGA CHANNEL	SAN BERNARDINO COUNTY MUSEUM ASSOCIATION	
SB-01029	NADB-R - 1061029; Voided - 80-9.15	1980	FOSTER, JOHN M. and ROBERTA S. GREENWOOD	CULTURAL RESOURCE OVERVIEW FOR THE SERRANO SUBSTATION TO MIRA LOMA SUBSTATION TRANSMISSION ROUTE ALTERNATIVE CORRIDOR RIGHT- OF-WAY	GREENWOOD AND ASSOCIATES	36-000270, 36-000897, 36-000898, 36-000899, 36-000900, 36-000902, 36-001543, 36-001570, 36-001608, 36-002067, 36-002068, 36-002259, 36-002260, 36-002317, 36-003023, 36-003690, 36-004032, 36-060002
SB-04150	NADB-R - 1064150	2002	BUDINGER, FRED E.	PROPOSED WIRELESS DEVICE MONOPINE & EQUIPMENT CABINET; WHISPER LAKE SITE, 2450 RIVERSIDE DR, ONTARIO, CA. 12PP	TETRA TECH, INC	
SB-04171	NADB-R - 1064171	2001	MAXWELL, PAMELA	CULTURAL RESOURCES EVALUATION: CUCAMONGA AND DEER CREEK CHANNELS ECOSYSTEM RESTORATION. 10PP	CORPS OF ENGINEERS	
SB-04174	NADB-R - 1064174	1998	HEKIMIAN, KENNETH K.	PHASE I ENVIRONMENTAL SITE ASSESSMENT REPORT FOR VACANT COMMERCIAL PROPERTY LOCATED AT THE NW CORNER OF S. ARCHIBALD AVE & E. RIVERSIDE DR, ONTARIO, CA. 12PP	HVN ENVIRONMENTAL SERVICE CO	
SB-04675	NADB-R - 1064675	2006	ENCARNACION, DEIRDRE	HISTORICAL/ARHAEOLOGICAL RESOURCES SURVEY REPORT, PLANNING AREA 5, ARCHIBALD AVENUE AND CHINO AVENUE, CITY OF ONTARIO, SAN BERNARDINO COUNTY, CALIFORNIA		

Page 1 of 2 SBAIC 11/17/2022 3:57:10 PM

Report List

RBO2201

Report No.	Other IDs	Year	Author(s)	Title	Affiliation	Resources
SB-05424	NADB-R - 1065424	2006	Tang, Bai "Tom", Deirdre Encarnacion, Daniel Ballester, Josh Smallwood, and Terri Jacquemain	Historica/Archaeological Resources Survey Report: Planning Area 4, Riverside Drive and Walker Avenue, City of Ontario, San Bernardino County, California.	CRM Tech	36-013229, 36-013230, 36-013231, 36-013232, 36-013233, 36-013234, 36-013235, 36-013236, 36-013237, 36-013238, 36-013239, 36-013240, 36-013241, 36-013242, 36-013243, 36-013244
SB-05976	NADB-R - 1065976	2007	Wetherbee, Matthew, Sarah Siren and Gavin Archer	Cultural Resource Assessment New Model Colony East Backbone Infrastructure, City of Ontario, San Bernardino County, California.	Stantec	36-012533
SB-07968		2011	Holm, Lisa and John Holson	Supplemental Archaeological Survey Report: Tehachapi Renewable Transmission Project Segement 8 East (Phases 2 and 3) and West (Phase 4), Los Angeles and San Bernardino Counties, California	Pacific Legacy, Inc.	36-012533, 36-012621, 36-012622

Page 2 of 2 SBAIC 11/17/2022 3:57:10 PM

Resource List

RBO2201

Primary No.	Trinomial	Other IDs	Туре	Age	Attribute codes	Recorded by	Reports
P-36-013241		Resource Name - CRM Tech 1790-13	Building	Historic	HP02	2006 (Josh Smallwood, CRM Tech)	SB-05424
P-36-013242		Resource Name - CRM Tech 1790-14	Building	Historic	HP02	2006 (Josh Smallwood, CRM Tech)	SB-05424
P-36-013243		Resource Name - CRM Tech 1790-15	Building	Historic	HP02	2006 (Josh Smallwood, CRM Tech)	SB-05424
P-36-013244		Resource Name - CRM Tech 1790-16	Building	Historic	HP02	2006 (Josh Smallwood, CRM TECH)	SB-05424
P-36-025440		Resource Name - Chino-Mira Loma No. 1 Transmission Line	Structure	Historic	HP11	2010 (Wendy Tinsley Becker, Urbana Preservation & Planning)	SB-06037

Page 1 of 1 SBAIC 11/17/2022 3:57:46 PM

APPENDIX B PROJECT PHOTOGRAPHS

Item C - 105 of 290









APPENDIX C NATIVE AMERICAN HERITAGE COMMISSION CORRESPONDENCE

Item C - 108 of 290



NATIVE AMERICAN HERITAGE COMMISSION

December 7, 2022

David Brunzell BCR Consulting LLC

Via Email to: bcrllc2008@gmail.com

CHAIRPERSON **Laura Miranda** Luiseño

VICE CHAIRPERSON Reginald Pagaling Chumash

SECRETARY **Sara Dutschke** *Miwok*

COMMISSIONER
Isaac Bojorquez
Ohlone-Costanoan

COMMISSIONER **Buffy McQuillen**Yokayo Pomo, Yuki,

Nomlaki

COMMISSIONER
Wayne Nelson
Luiseño

COMMISSIONER Stanley Rodriguez Kumeyaay

COMMISSIONER [Vacant]

COMMISSIONER [Vacant]

EXECUTIVE SECRETARY
Raymond C.
Hitchcock
Miwok/Nisenan

NAHC HEADQUARTERS

1550 Harbor Boulevard Suite 100 West Sacramento, California 95691 (916) 373-3710 nahc@nahc.ca.gov NAHC.ca.gov Re: Assessor Parcel Number 0218-111-60 Project (RBO2201), San Bernardino County

Dear Mr. Brunzell:

A record search of the Native American Heritage Commission (NAHC) Sacred Lands File (SLF) was completed for the information you have submitted for the above referenced project. The results were <u>negative</u>. However, the absence of specific site information in the SLF does not indicate the absence of cultural resources in any project area. Other sources of cultural resources should also be contacted for information regarding known and recorded sites.

Attached is a list of Native American tribes who may also have knowledge of cultural resources in the project area. This list should provide a starting place in locating areas of potential adverse impact within the proposed project area. I suggest you contact all of those indicated; if they cannot supply information, they might recommend others with specific knowledge. By contacting all those listed, your organization will be better able to respond to claims of failure to consult with the appropriate tribe. If a response has not been received within two weeks of notification, the Commission requests that you follow-up with a telephone call or email to ensure that the project information has been received.

If you receive notification of change of addresses and phone numbers from tribes, please notify me. With your assistance, we can assure that our lists contain current information.

If you have any questions or need additional information, please contact me at my email address: <u>Cameron.vela@nahc.ca.gov</u>.

Sincerely,

Cameron Vela

Cameron Vela Cultural Resources Analyst

Attachment

Native American Heritage Commission Native American Contact List San Bernardino County 12/7/2022

Agua Caliente Band of Cahuilla Indians

Cahuilla

Cahuilla

Cahuilla

Cahuilla

Cahuilla

Reid Milanovich, Chairperson 5401 Dinah Shore Drive

Palm Springs, CA, 92264 Phone: (760) 699 - 6800

Fax: (760) 699-6919 laviles@aguacaliente.net

Agua Caliente Band of Cahuilla Indians

Patricia Garcia-Plotkin, Director

5401 Dinah Shore Drive Palm Springs, CA, 92264

Phone: (760) 699 - 6907 Fax: (760) 699-6924

ACBCI-THPO@aguacaliente.net

Augustine Band of Cahuilla Mission Indians

Amanda Vance, Chairperson 84-001 Avenue 54

Coachella, CA, 92236 Phone: (760) 398 - 4722

Fax: (760) 369-7161

hhaines@augustinetribe.com

Cabazon Band of Mission Indians

Doug Welmas, Chairperson 84-245 Indio Springs Parkway

Indio, CA, 92203

Phone: (760) 342 - 2593 Fax: (760) 347-7880

jstapp@cabazonindians-nsn.gov

Cahuilla Band of Indians

Daniel Salgado, Chairperson 52701 U.S. Highway 371

Anza, CA, 92539

Phone: (951) 763 - 5549 Fax: (951) 763-2808

Chairman@cahuilla.net

Gabrieleno Band of Mission Indians - Kizh Nation

Andrew Salas, Chairperson

P.O. Box 393 Covina, CA, 91723

Phone: (626) 926 - 4131 admin@gabrielenoindians.org Gabrieleno

Gabrieleno/Tongva San Gabriel Band of Mission Indians

Gabrieleno

Gabrielino

Gabrielino

Gabrielino

Gabrielino

Cahuilla

Anthony Morales, Chairperson

P.O. Box 693

San Gabriel, CA, 91778 Phone: (626) 483 - 3564

Fax: (626) 286-1262 GTTribalcouncil@aol.com

Gabrielino /Tongva Nation

Sandonne Goad, Chairperson

106 1/2 Judge John Aiso St.,

#231

Los Angeles, CA, 90012 Phone: (951) 807 - 0479

sgoad@gabrielino-tongva.com

Gabrielino Tongva Indians of California Tribal Council

Robert Dorame, Chairperson

P.O. Box 490

Bellflower, CA, 90707 Phone: (562) 761 - 6417

Fax: (562) 761-6417 gtongva@gmail.com

Gabrielino Tongva Indians of California Tribal Council

Christina Conley, Tribal

Consultant and Administrator

P.O. Box 941078

Simi Valley, CA, 93094

Phone: (626) 407 - 8761

christina.marsden@alumni.usc.ed

Gabrielino-Tongva Tribe

Charles Alvarez,

23454 Vanowen Street

West Hills, CA, 91307

Phone: (310) 403 - 6048

roadkingcharles@aol.com

Los Coyotes Band of Cahuilla and Cupeño Indians

Ray Chapparosa, Chairperson

P.O. Box 189

Warner Springs, CA, 92086-0189

Phone: (760) 782 - 0711

Fax: (760) 782-0712

This list is current only as of the date of this document. Distribution of this list does not relieve any person of statutory responsibility as defined in Section 7050.5 of the Health and Safety Code, Section 5097.94 of the Public Resource Section 5097.98 of the Public Resources Code.

This list is only applicable for contacting local Native Americans with regard to cultural resources assessment for the proposed Assessor Parcel Number 0218-111-60 Project (RBO2201), San Bernardino County.

Native American Heritage Commission Native American Contact List San Bernardino County 12/7/2022

Morongo Band of Mission Indians

Ann Brierty, THPO 12700 Pumarra Road Cahuilla Banning, CA, 92220 Serrano

Phone: (951) 755 - 5259 Fax: (951) 572-6004 abrierty@morongo-nsn.gov

Morongo Band of Mission Indians

Robert Martin, Chairperson 12700 Pumarra Road Cahuilla Banning, CA, 92220 Serrano Phone: (951) 755 - 5110

Fax: (951) 755-5177 abrierty@morongo-nsn.gov

Pala Band of Mission Indians

Shasta Gaughen, Tribal Historic Preservation Officer PMB 50, 35008 Pala Temecula Cupeno Rd. Luiseno

Pala, CA, 92059 Phone: (760) 891 - 3515 Fax: (760) 742-3189 sgaughen@palatribe.com

Pechanga Band of Indians

Mark Macarro, Chairperson
P.O. Box 1477
Luiseno

Temecula, CA, 92593 Phone: (951) 770 - 6000 Fax: (951) 695-1778

epreston@pechanga-nsn.gov

Pechanga Band of Indians

Paul Macarro, Cultural Resources Coordinator P.O. Box 1477

Luiseno

Temecula, CA, 92593 Phone: (951) 770 - 6306 Fax: (951) 506-9491

pmacarro@pechanga-nsn.gov

Quechan Tribe of the Fort Yuma Reservation

Jill McCormick, Historic Preservation Officer P.O. Box 1899

O. Box 1899 Quechan

Yuma, AZ, 85366 Phone: (760) 572 - 2423

historicpreservation@quechantrib

e.com

Quechan Tribe of the Fort Yuma Reservation

Manfred Scott, Acting Chairman Kw'ts'an Cultural Committee

P.O. Box 1899 Quechan

Yuma, AZ, 85366 Phone: (928) 750 - 2516 scottmanfred@yahoo.com

Ramona Band of Cahuilla

Joseph Hamilton, Chairperson

P.O. Box 391670 Cahuilla Anza, CA, 92539

Phone: (951) 763 - 4105 Fax: (951) 763-4325 admin@ramona-nsn.gov

Ramona Band of Cahuilla

John Gomez, Environmental

Coordinator

P. O. Box 391670 Anza, CA, 92539

Phone: (951) 763 - 4105 Fax: (951) 763-4325 jgomez@ramona-nsn.gov

Rincon Band of Luiseno Indians

Cheryl Madrigal, Tribal Historic

Preservation Officer

One Government Center Lane Luiseno

Valley Center, CA, 92082 Phone: (760) 297 - 2635 crd@rincon-nsn.gov

Rincon Band of Luiseno Indians

Bo Mazzetti, Chairperson
One Government Center Lan

One Government Center Lane Luiseno

Valley Center, CA, 92082 Phone: (760) 749 - 1051 Fax: (760) 749-5144 bomazzetti@aol.com

This list is current only as of the date of this document. Distribution of this list does not relieve any person of statutory responsibility as defined in Section 7050.5 of the Health and Safety Code, Section 5097.94 of the Public Resource Section 5097.98 of the Public Resource Code.

This list is only applicable for contacting local Native Americans with regard to cultural resources assessment for the proposed Assessor Parcel Number 0218-111-60 Project (RBO2201), San Bernardino County.

Cahuilla

Native American Heritage Commission Native American Contact List San Bernardino County 12/7/2022

San Manuel Band of Mission Indians

Jessica Mauck, Director of Cultural Resources

26569 Community Center Drive

Serrano

Cahuilla

Serrano

Serrano

Cahuilla

Luiseno

Highland, CA, 92346 Phone: (909) 864 - 8933 Jessica.Mauck@sanmanuelnsn.gov

Santa Rosa Band of Cahuilla Indians

Lovina Redner, Tribal Chair

P.O. Box 391820 Anza, CA, 92539

Phone: (951) 659 - 2700 Fax: (951) 659-2228 Isaul@santarosa-nsn.gov

Serrano Nation of Mission Indians

Wayne Walker, Co-Chairperson P. O. Box 343

Patton, CA, 92369 Phone: (253) 370 - 0167 serranonation1@gmail.com

Serrano Nation of Mission Indians

Mark Cochrane, Co-Chairperson P. O. Box 343

Patton, CA, 92369 Phone: (909) 528 - 9032 serranonation1@gmail.com

Soboba Band of Luiseno Indians

Isaiah Vivanco, Chairperson P. O. Box 487

San Jacinto, CA, 92581

Phone: (951) 654 - 5544 Fax: (951) 654-4198 ivivanco@soboba-nsn.gov

Soboba Band of Luiseno Indians

Joseph Ontiveros, Cultural Resource Department P.O. BOX 487

San Jacinto, CA, 92581

Fax: (951) 654-4198

Torres-Martinez Desert Cahuilla Indians

Cultural Committee. P.O. Box 1160

Thermal, CA, 92274 Phone: (760) 397 - 0300 Fax: (760) 397-8146

Cultural-

Committee@torresmartinez-

nsn.gov

Luiseno Phone: (951) 663 - 5279 jontiveros@soboba-nsn.gov

Cahuilla

Cahuilla

This list is current only as of the date of this document. Distribution of this list does not relieve any person of statutory responsibility as defined in Section 7050.5 of the Health and Safety Code, Section 5097.94 of the Public Resource Section 5097.98 of the Public Resources Code.

This list is only applicable for contacting local Native Americans with regard to cultural resources assessment for the proposed Assessor Parcel Number 0218-111-60 Project (RBO2201), San Bernardino County.

APPENDIX D PALEONTOLOGICAL OVERVIEW

Item C - 113 of 290



November 15th, 2022

BCR Consulting, LLC Joseph Orozco 505 W. 8th St. Claremont, CA 91711

Dear Mr. Orozco,

This letter presents the results of a record search conducted for the Assessor Parcel Number 0218-111-60 Project located in the city of Ontario, San Bernardino County, CA. The project site is located north of Chino Avenue, south of East Riverside Drive, and west of South Archibald Avenue, on Township 2 South, Range 7 West, on Section 10 of the *Guasti, CA* USGS 7.5 minute quadrangle.

The geologic units underlying the project area are mapped primarily as alluvial fan deposits from the Holocene and late Pleistocene epochs (Morton and Miller, 2006). Pleistocene alluvial units are considered to be highly paleontologically sensitive. The Western Science Center does not have localities within the project area or within a 1 mile radius; however, WSC does have localities in similarly mapped localities across Southern California.

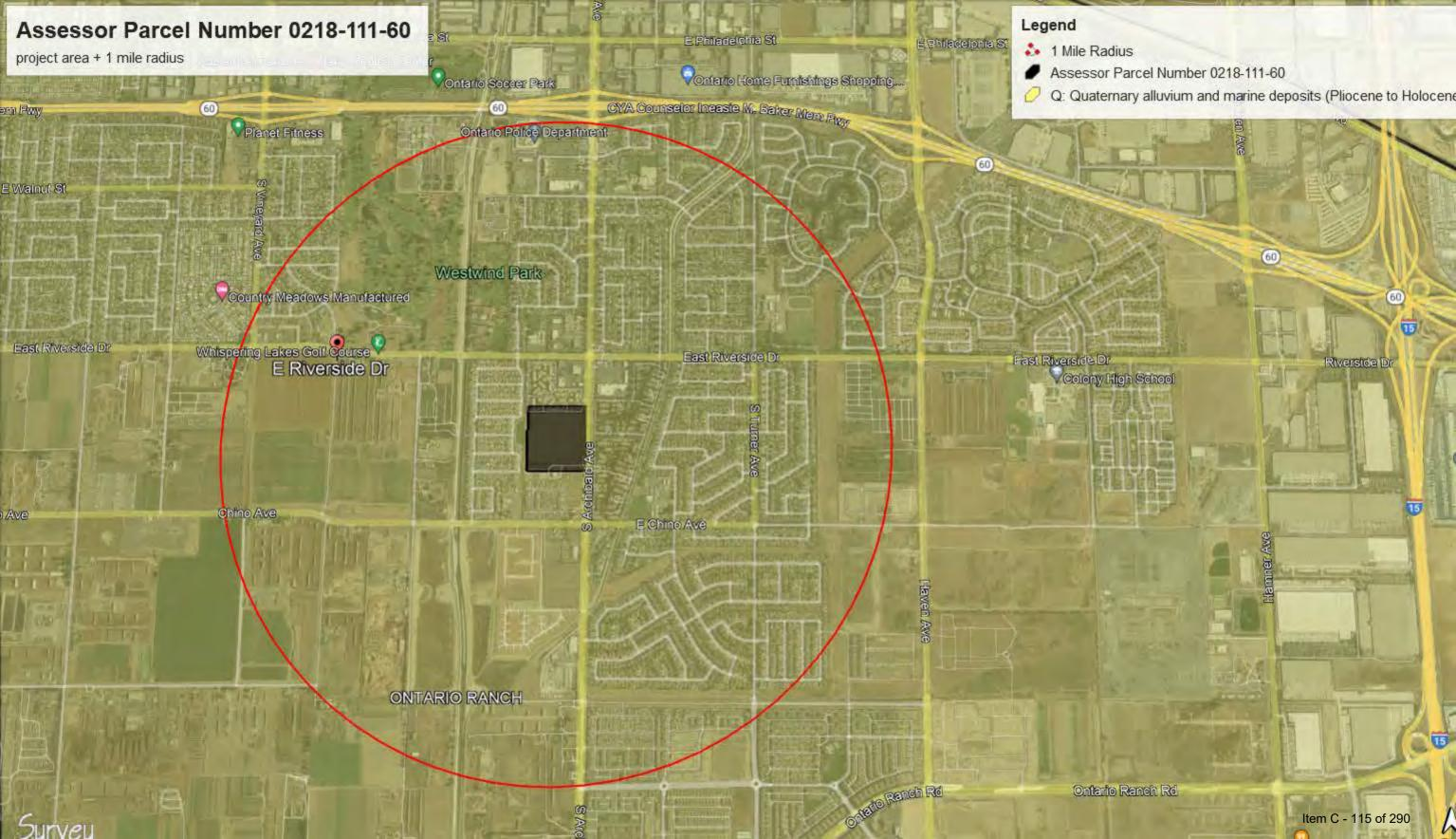
Any fossil specimen from the Assessor Parcel Number 0218-111-60 Project would be scientifically significant. Excavation activity associated with the development of the project area would impact the paleontologically sensitive Pleistocene alluvial units, and it is the recommendation of the Western Science Center that a paleontological resource mitigation program be put in place to monitor, salvage, and curate any recovered fossils associated with the study area.

If you have any questions, or would like further information, please feel free to contact me at bstoneburg@westerncentermuseum.org.

Sincerely,

Brittney Elizabeth Stoneburg, MSc

Collections Manager





Memorandum

Date: April 24, 2023

To: Jeff Ragland, The Landmark Company

From: Paul Herrmann, P.E.

Biling Liu

Raymond Poss

Subject: Countryside Specific Plan (Neighborhood 2 Development) Project Vehicle Miles

Traveled (VMT) Assessment and Impact Determination

OC22-0942

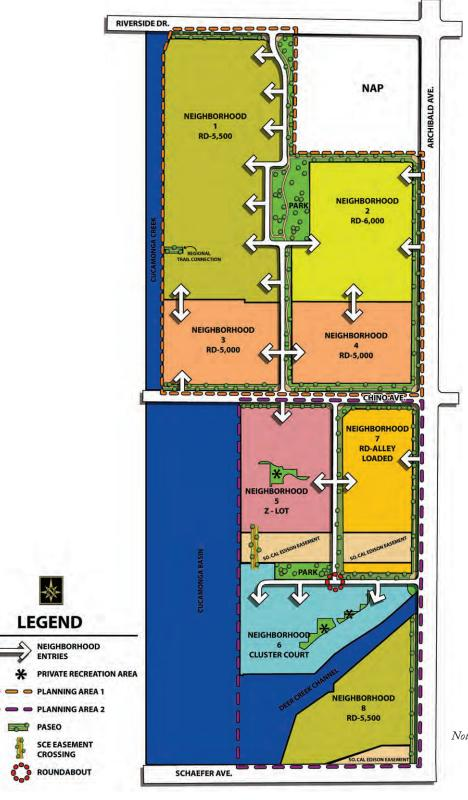
Fehr & Peers has completed a Vehicle Miles Traveled (VMT) Assessment and impact determination for the Countryside Specific Plan Amendment Project (Project) located in the New Model Colony area of Ontario, California. This VMT analysis is consistent with requirements of Senate Bill 743 (SB 743), the Office of Planning and Research's (OPR's) *Technical Advisory on Evaluating Transportation Impacts in CEQA* (2018), and the City of Ontario's adopted VMT Impact Analysis Resolution (No. 2020-071). The assessment concludes that the Project would result in a less-than-significant transportation impact.

The remainder of this memorandum is divided into six sections: Project Description, Analysis Approach, Traffic Modeling Methodology, VMT Estimates, Active Transportation and Public Transit Review, and Transportation Impact Analysis.

Project Description

The City of Ontario approved the Countryside Specific Plan (Specific Plan) and certified the associated *Countryside Specific Plan Final Environmental Impact Report* in March of 2006. The Approved Specific Plan is part of the Ontario New Model Colony. The Project area is bounded by the Carmel at the Colony Apartments to the North, Archibald Avenue to the West, and Colonial Ave to the West. **Figure 1** shows the approved Specific Plan land use map. The approved Specific Plan allows up to 825 Single Family Dwelling Units (SF DUs).





Note: Roundabout location and dimensions to be determined as part of tentative tract map approval.

Exhibit 10

Land Use Plan



Figure 2 shows the proposed Specific Plan land use plan. The Project proposes to expand neighborhood 2 in the Planning Area 2 from 106 SF DUs to 82 SF DUs and 192 Multi-Family (MF) DUs. This increases the development yield of the Approved Specific Plan area from 825 DUs to 993 DUs. These changes are outlined in **Table 1** below.

Table 1: Approved and Proposed Land Use Plan

Area	Approved Plan	Proposed Plan		
	SF DUs	SF DUs	MF DUs	
Neighborhood 2	106	82	192	
Specific Plan Total	825	801	192	
Total DUs	825	99	3	

Analysis Approach

The proposed Specific Plan is an amendment to an approved Environmental Impact Report (EIR), so a plan-to-plan comparison was prepared to compare the VMT forecasts for the proposed Specific Plan to the adopted Specific Plan. The adopted Specific Plan covers Planning Areas 1 and 2. The proposed Specific Plan includes amendments to Neighborhood 2 of Planning Area 1. For an 'apples-to-apples' comparison, VMT was estimated for Neighborhood 2 under the adopted and proposed specific plans, and VMT was estimated for the entire Countryside Specific Plan area under the adopted and proposed specific plans.

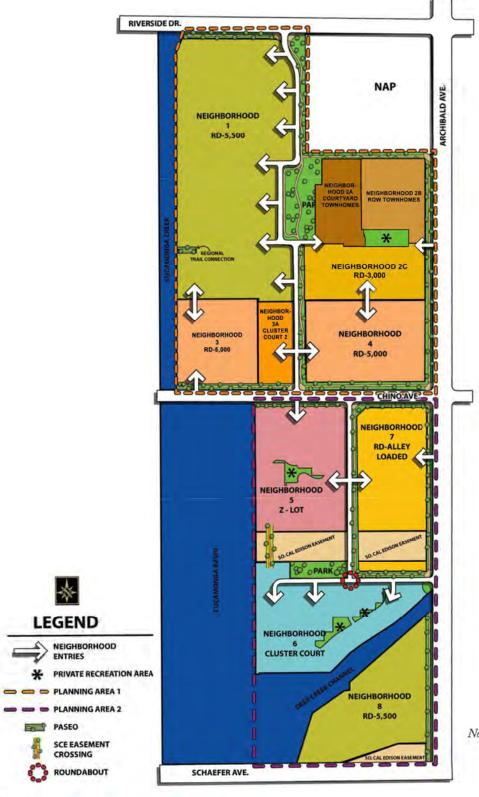
Traffic Modeling Methodology

The Ontario Plan (TOP) Model was utilized to estimate VMT for the Project. The TOP Model began as the San Bernardino Traffic Analysis Model (SBTAM)¹ and was updated for use in the City's General Plan Update EIR adopted in 2022. The roadway network and socio-economic data within the City of Ontario were updated to be consistent with the TOP EIR scenario modeling for Base Year (2019) and General Plan Buildout (2050). Outside of the City of Ontario, this model assumes datasets consistent with the 2016 Southern California Association of Governments (SCAG)

¹ SBTAM is a derivative of the SCAG regional travel demand forecasting model and underwent a subarea model development to add detail and refinement within San Bernardino County.

Revised Graphic





Note: Roundahout location and dimensions to be determined as part of tentative tract map approval.

Exhibit 10

Land Use Plan Revised Graphic

Jeff Ragland April 24, 2023 Page 5 of 17



Regional Transportation Plan and Sustainable Communities Strategy (RTP/SCS) with a base year of 2012 and future year of 2040². As recommended in the SBTAM model documentation, model assignment parameters were set to run up-to five loops with a minimum convergence criterion³ of 0.01.

VMT Analysis Methodology

There are multiple ways to estimate VMT for a residential project. Total VMT gives an estimate of the total travel, while VMT per person measures the efficiency of travel. VMT for residential projects is typically presented in the following ways:

- Total VMT and VMT per Service Population⁴ (VMT/SP) from the project, using Origin/Destination
 (OD) method which tracks all trips starting and ending at the project
- Home-Based Production (HB) VMT and HB VMT per resident from the project, using the Production/Attraction (PA) method which tracks all resident trips produced by the project
- Total VMT and VMT/SP within a designated boundary, such as within City limits or 5-mile radius,
 using the Boundary method which measures effect of the project on VMT within a given area

The City of Ontario's VMT Resolution requires use of SBTAM to forecast total daily VMT/SP to estimate VMT per the following thresholds of significance:

- A significant impact would occur if the project VMT/SP (for the land use plan) exceeds the Citywide average for service population under General Plan Buildout Conditions (using the OD method)
- A significant impact would occur if the project caused total daily VMT/SP within the City to be higher than the no project alternative under cumulative conditions (using the Boundary method)

For purposes of this assessment, HB VMT and HB VMT per resident was also estimated using the PA method to provide additional information for the decision makers.

VMT and VMT per person estimates were calculated using these three methodologies using the City's recommended VMT assessment tool, the TOP Model. There are limitations in the TOP Model, which is a typical four-step travel demand forecasting model. The model steps, which convert person trips to vehicle

² Please note that SBTAM does not have an available dataset consistent with the SCAG 2020 RTP/SCS. At the time of this analysis, SBTAM was in the process of being updated with the SCAG 2020 RTP/SCS data, but the data was not available. This analysis uses the most current, available SBTAM model version consistent with the City of Ontario's VMT Impact Resolution.

Jeff Ragland April 24, 2023 Page 6 of 17



trips, limit the ability to separate trips by trip purpose (e.g. residential-based trips or work-based trips) while also accounting for all modal trips, as noted further below.

Origin/Destination (OD) VMT

The OD method for calculating VMT sums all weekday VMT generated by trips with at least one trip end in the study area and tracks those trips to their estimated origins/destinations. The OD method is completed after the final loops of assignment in the travel demand model (after person trips have been converted to total vehicle trips). Origins are all vehicle trips that start in a specific traffic analysis zone, and destinations are all vehicle trips that end in a specific traffic analysis zone. OD VMT is typically presented as total VMT or as total VMT/SP.

The OD method accounts for trips that begin or end outside of the travel demand model. OD trip matrices do not separate trips by trip purpose, and therefore VMT cannot be calculated by Home-Based-Work (HBW) attraction VMT per employee or HB production VMT per resident, but only by total VMT. It should also be noted that, although VMT includes trips to/from the City that originate or are destined to locations outside of the model area, those trip lengths are artificially truncated at the model boundary.

Production/Attraction (PA) VMT

The PA method for calculating VMT sums all weekday VMT generated by HB production and HBW attraction trips with at least one trip end in the study area by trip purpose. The PA method tracks trips with at least one trip end in the analysis area to/from their ultimate destination unless that destination is outside of the model boundary area. Productions are land use types that generate trips (residences), and attractions are land use types that attract trips (employment). Productions and attractions are converted from person trips to vehicle trips for the purposes of calculating VMT. PA VMT can be presented as HB VMT per Resident or HBW VMT per Employee.

The PA method allows project VMT to be evaluated based on trip purpose which is consistent with OPR recommendations in the Technical Advisory. For example, a single-use project such as an office building

³ Convergence criteria refers to the acceptable difference in the traffic volumes produced by different loops of the vehicle assignment. A convergence criteria of 0.01 indicates that the model is producing similar outputs with an allowance of 1% difference between each loop. This criterion is outlined in the model documentation as the recommended convergence criteria for the model.

⁴ Service Population (SP) is the sum of population and employment.



could be analyzed based only on the commute VMT, or HBW attraction VMT per employee; and a residential project could be analyzed based on the HB production VMT per resident.

PA matrices do not include external trips that have one trip end outside of the model boundary (IX-XI trips), airport traveler trips, or truck trips, and therefore do not include those trips in the VMT estimates. This is not consistent with the OPR recommendations that suggest full accounting of VMT should be completed.

Boundary Method VMT

The boundary method is the sum of all weekday VMT (volume on each roadway segment times the segment length) on a roadway network within a designated boundary. Boundary method VMT estimates VMT by multiplying the number of trips on each roadway segment by the length of each segment. This approach consists of all trips, including those trips that do not begin or end in the designated boundary and is another way to summarize VMT. This is the only VMT method that captures the effect of cutthrough and/or displaced traffic.

Boundary VMT can be presented as total VMT or as total VMT/SP. The boundary utilized in the assessment below is the Ontario City Limits Boundary per the requirements of the City's VMT Resolution. To provide additional information, a 5- and 10-mile radius boundary is also presented.

VMT Estimates

Both OD and PA Project-level VMT estimates for the two specific plan alternatives were performed using the Adopted General Plan Buildout (2050) scenario of the TOP model using the Socio-Economic Data (SED) input data shown in **Table 2**. The original SED in the Project TAZs were referenced to estimate persons per household assumptions for the Project. Land uses were coded into a separate TAZ to represent the Project.



Table 2: Land Use and VMT Data Summary

	Adopted Spec	cific Plan	Proposed Specific Plan		
Land Use	Neighborhood 2	Full Plan	Neighborhood 2	Full Plan	
SF DUs	106	825	82	801	
MF DUs	0	0	192	192	
Total DUs	106	825	274	993	
Total Population	404	3,143	825	3,564	
HB VMT	6,410	49,869	11,051	54,502	
HB VMT/Resident	15.87	15.87	13.40	15.29	
OD VMT	12,771	83,535	23,071	93,843	
OD VMT/SP	31.61	26.58	27.69	26.33	
Citywide SP	705,054		705,475		
Citywide Boundary VMT	8,512,227		8,511,538		
Citywide Boundary VMT/SP	12.07		12.06		
5-Mile Boundary VMT		12,561,684		12,560,402	
5-Mile SP		742,736		743,157	
5-Mile Boundary VMT/SP	16.91		16.90		
10-Mile Boundary VMT	40,421,127		40,420,884		
10-Mile SP		2,178,603		2,179,024	
10-Mile Boundary VMT/SP		18.55	18.55		

Notes:

- 1. DUs = Dwelling Units.
- 2. SF = Single Family.
- 3. MF = Multi-Family.
- 4. HB VMT = Home-Based Production VMT.
- 5. OD VMT = Origin/Destination VMT.
- 6. SP = Service Population; the sum of population and employment.

Source: TOP Model, 2022

Jeff Ragland April 24, 2023 Page 9 of 17



As shown in **Table 2**, the following VMT metrics are reduced (e.g. VMT is reduced) when comparing the proposed plan to the approved plan for both Neighborhood 2 isolated and for the full plan:

- HB VMT per resident
- OD VMT/SP
- Boundary VMT/SP within City limits, 5-mile radius and 10-mile radius

However, due to the increase in total housing units, the total OD VMT estimated for the proposed Specific Plan is higher with the Proposed Project.

The proposed Project was also compared to the City thresholds of significance:

- The Project OD VMT/SP (27.69) and the full specific plan OD VMT/SP (26.33) do not exceed the Citywide average OD VMT/SP (29.42) under General Plan Buildout Conditions
- The Project did not cause total daily VMT/SP (12.06) within the City to be higher than the no project alternative (12.07) under cumulative conditions (using the City Limit Boundary)

The proposed Project is forecast to reduce HB VMT per resident, OD VMT/SP and Boundary VMT/SP as compared to the approved project, and is forecast to produce VMT/SP below the City's impact thresholds; therefore, this project is anticipated to result in a **less-than-significant** transportation impact.

Active Transportation and Public Transit Review

Potential impacts to public transit, pedestrian facilities and travel, and bicycle facilities and travel were evaluated to determine if the Project conflicts with adopted policies, plans, or programs regarding public transit, bicycle, or pedestrian facilities, or otherwise decreases the performance⁵ or safety of such facilities.

In general, the New Model Colony Area has been undergoing major re-development over the past decade as it shifts from agricultural to residential land uses. There are limited active transportation facilities and

⁵ Per the OPR Technical Advisory, decrease of performance does not include increase in users.



transit service in undeveloped areas. Bicycle and pedestrian facilities are proposed as part of the Ontario General Plan and Bicycle Master Plan on most roadways throughout the New Model Colony area.

Bicycle Facilities Review

There are four bicycle facility classifications recognized by the City of Ontario and are classified as follows:

Class I Bikeways (Bike Paths)

Class I bicycle facilities are bicycle trails or paths that are off-street and separated from automobiles. They are a minimum of eight feet in width for two-way travel and include bike lane signage and designated street crossings where needed. A Class I Bike Path may parallel a roadway (within the parkway) or may be a completely separate right-of-way that meanders through a neighborhood or along a flood control channel or utility right-of-way.

Class II Bikeways (Bike Lanes)

Class II bicycle facilities are striped lanes that provide bike travel and can be either located next to a curb or parking lane. If located next to a curb, a minimum width of five feet is recommended. However, a bike lane adjacent to a parking lane can be four feet in width. Bike lanes are exclusively for the use of bicycles and include bike lane signage, special lane lines, and pavement markings.

Class III Bikeways (Bike Routes)

Class III Bikeways are streets providing for shared use by motor vehicles and bicyclists. While bicyclists have no exclusive use or priority, signage both by the side of the street and stenciled on the roadway surface alerts motorists to bicyclists sharing the roadway space and denotes that the street is an official bike route.

Class IV Bikeways (Cycle Tracks)

Class IV bicycle facilities, sometimes called cycle tracks or separated bikeways, provide a right-of-way designated exclusively for bicycle travel adjacent to a roadway and are protected from vehicular traffic via separations (e.g. grade separation, flexible posts, inflexible physical barriers, on-street parking). California Assembly Bill 1193 (AB 1193) legalized and established design standards for Class IV bikeways in 2015.

Existing and proposed bicycle facilities in the study area are shown in **Figure 3**. Adjacent to the Project Site, a Class I bike path is proposed along Archibald. Within the Project limits, a Class I multi-purpose bike trail is provided adjacent to Colonial Avenue between Riverside Drive and just south of Darien Street. This



trail is proposed to extend to Chino Avenue to connect with additional proposed trails on Chino Avenue and adjacent to kinglet Avenue and Dolomite Street to connect with Archibald Avenue. Another Class I facility is proposed on Schaefer Avenue between the Deer Creek Channel and Archibald Avenue.

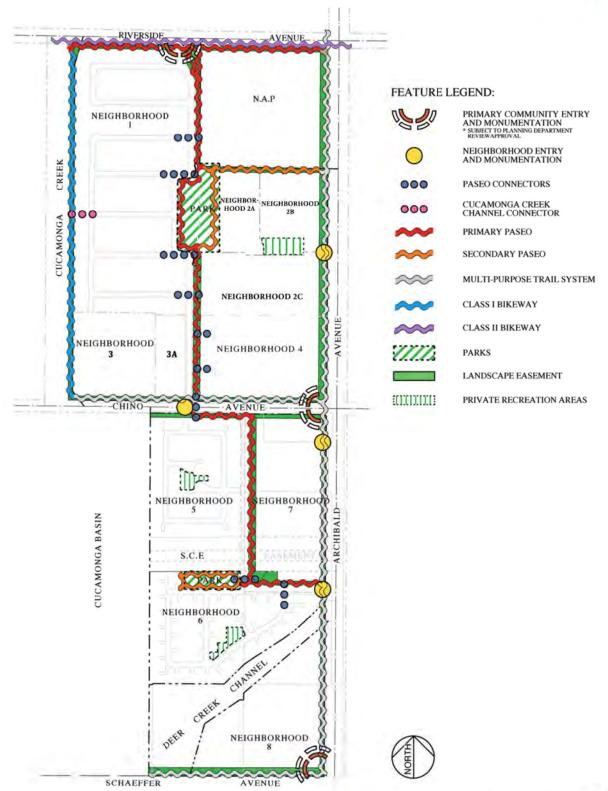
Pedestrian Facilities Review

Pedestrian facilities include sidewalks, crosswalks, pedestrian signals, and multi-use trails. The portions of the New Model Colony area that have already been re-developed have accessible pedestrian facilities. At existing signalized intersections, adjacent to and within the Project site, crosswalks and pedestrian push-button actuated signals are provided. At existing unsignalized intersections, adjacent to and within the Project site, striped crosswalks are generally provided. Under the assumption that pedestrian facilities will continue to be constructed as the New Model Colony area develops, the Project will be part of a safe and efficient pedestrian network.

The Project proposes to develop a network of paved sidewalks separated from vehicular travel lanes by landscaped parkway throughout the Project site. Sidewalks are proposed on the Project-side of Archibald Avenue. A multi-purpose bike and pedestrian paseo is proposed along the perimeter of the Project and connecting to the Cucamonga Creek Channel.

Revised Graphic





Revised Graphic Parks and Paseo Concept

Exhibit 11



Public Transit Review

There are bus and regional rail service options available in the City of Ontario. Since the New Model Colony and Ontario Ranch areas are mostly undeveloped at this time, limited routes and transit options are available near the Project site. It is anticipated that new routes will be proposed to support the future development, but those routes have not been identified at this time. Existing transit routes in the study area are shown on **Figure 4**.

Bus Service

Omnitrans

Omnitrans provides local and express services to San Bernardino County, which includes the City of Ontario. The only Omnitrans route that provides service near the Project site is Route 87 north and east of the Project site. The closest bus stop is at Riverside Drive and Archibald Avenue.

Route 87 operates Monday to Saturday between 4:35 AM and 9:50 PM with one-hour headways and provides service to Rancho Cucamonga and Eastvale through the Ontario Ranch area along Riverside Drive and Archibald Avenue

Rail Service

<u>Metrolink</u>

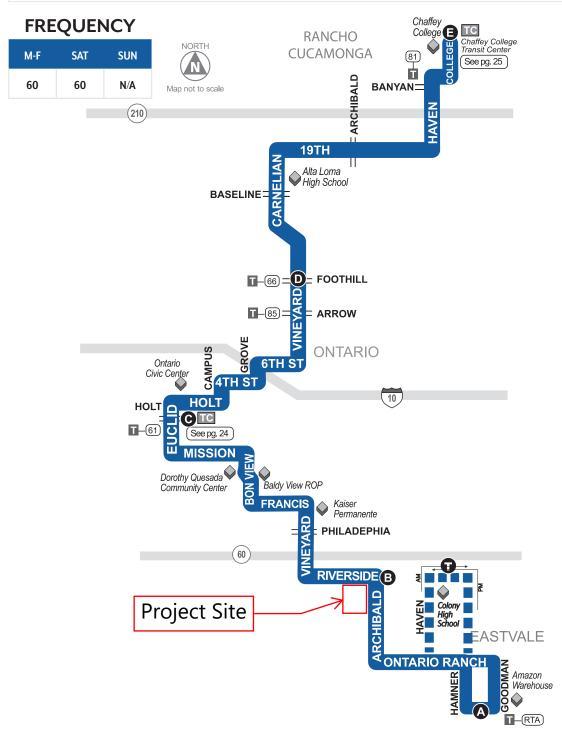
Commuter train service in the City of Ontario is provided by Metrolink, which provides service throughout the Southern California region. The Ontario-East Metrolink Station is located near the corner of Mission Boulevard and Haven Avenue, approximately 3.4 miles northeast of the Project site. The Metrolink railroad runs east-west through the middle of the city, with grade separations at Milliken and Haven Avenues. This same rail line is occasionally used by freight trains when the Union Pacific Railroad line (running east-west south of the I-10 freeway) is closed or restricted for limited periods. Local freight train traffic in the city includes switches on various spur lines serving the industrial areas at the southern section of the city.

Riverside Line links downtown Riverside to Union Station in downtown Los Angeles with a stop at the Ontario Train Station. There are five morning trains and one afternoon train to Union Station on weekdays. There are five afternoon trains from Ontario to Riverside on weekdays.

87

CHAFFEY COLLEGE - ONTARIO - EASTVALE







Amtrak

Amtrak is a passenger railroad service that provides medium and long-distance inter-city rail service throughout the United States. Locally, a station is provided northwest of the Project on the corner of Euclid Avenue at Holt Boulevard. Two lines are available at the Ontario Station.

Sunset Limited Line provides intercity rail service three times per week between Los Angeles and New Orleans, Louisiana, with California stops in Los Angeles, Pomona, Ontario and Palm Springs. The service is available at the Ontario Train Station at 10:54 PM from Los Angeles.

Texas Eagle Line provides intercity rail service three times per week between Los Angeles and Chicago, Illinois, with California stops in Los Angeles, Pomona, Ontario and Palm Springs. The service is available at the Ontario Train Station at 10:54 PM from Los Angeles.

Transportation Impact Analysis

This assessment answers the following four questions from Appendix G. For purposes of this EIR, a project would normally have a significant effect on the environment if the project would:

- T-1 Conflict with a program, plan, ordinance, or policy addressing the circulation system, including transit, roadway, bicycle, and pedestrian facilities.
- T-2 Conflict or be inconsistent with CEQA Guidelines § 15064.3, subdivision (b) regarding policies to reduce vehicle miles travelled (VMT).
- T-3 Substantially increase hazards due to a geometric design feature (e.g., sharp curves or dangerous intersections) or incompatible uses (e.g., farm equipment).
- T-4 Result in inadequate emergency access.

T-1 Assessment

A review of the Project description did not identify any disruption to existing bicycle, pedestrian nor transit facilities; the proposed Project provides consistency related to regional active transportation plans, transit plans, and other mobility infrastructure plans in the New Model Colony area. New transit trips are anticipated to be generated by the Project, but the Project would not modify transit stop locations or change transit headways. Additional transit ridership demand could increase boarding and alighting activity at existing bus stops and transit terminals located near the Project site. The Project is consistent with the adopted plans regarding bicycle and pedestrian infrastructure and is not expected to decrease

Jeff Ragland April 24, 2023 Page 16 of 17



the performance or safety of these facilities. Therefore, the Project is considered to have a **less-than-significant** impact on active transportation and on public transit.

T-2 Assessment

The Project is consistent with CEQA Guidelines section 15064.3, subdivision (b) regarding policies to reduce VMT. The TOP 2050 Model forecast of total daily VMT/SP is the required method for estimating VMT. The proposed Project is forecast to reduce HB VMT per resident, OD VMT/SP and Boundary VMT/SP as compared to the approved project, and is forecast to produce VMT/SP below the City's impact thresholds; therefore, this project is anticipated to result in a **less-than-significant** transportation impact.

T-3 Assessment

The Project would not substantially increase hazards due to a geometric design feature (e.g., sharp curves or dangerous intersections) or incompatible uses (e.g., farm equipment). The City of Ontario has adopted engineering standards to ensure consistency in the geometric design of their mobility facilities. Additionally, all plans undergo an extensive review process at the City to ensure consistency with these adopted standards. This impact is considered **less than significant**.

T-4 Assessment

The Project would not result in inadequate emergency access. The Project is proposing improvements at intersections consistent with the Ontario Plan Circulation Element Buildout, therefore increasing the capacity of the network, as identified in the Level of Service (LOS) assessment⁶. With the proposed improvements, the Project is anticipated to provide roadway capacity sufficient to support emergency evacuation scenarios even with the increased density. Therefore, this impact is considered **less than significant**.

Conclusion

The Project proposes increased density as compared to the approved plan and/or what is zoned in the City's General Plan. Densification in urban areas is a strategy promoted by the State to reduce VMT. VMT estimates were prepared to provide comparisons between approved and proposed which indicate that the proposed Project has a lower VMT/SP. The Project's forecast VMT is also lower than the City's threshold of significance. Therefore, the Project is more efficient from a VMT perspective and is anticipated to result in a **less-than-significant** transportation impact. The Project is also anticipated to

⁶ Countryside Specific Plan Amendment (Neighborhood 2 Development) Traffic Study, LLG, November 23 2022.

Jeff Ragland April 24, 2023 Page 17 of 17



result in a **less-than-significant** impact related to consistency with regional plans, design, and emergency evacuation.



TRAFFIC STUDY

COUNTRYSIDE SPECIFIC PLAN AMENDMENT (NEIGHBORHOOD 2 DEVELOPMENT)

Ontario, California November 23, 2022

Prepared for:

RB ONTARIO, LLC
AGENTS FOR THE LANDMARK COMPANIES
11766 Wilshire Boulevard, Suite 820
Los Angeles, CA 90025

LLG Ref. 2-22-4592-1



Prepared by:
Shane S. Green, P.E.
Senior Transportation Engineer

Megan A. Lam Transportation Engineer II



Under the Supervision of: Richard E. Barretto, P.E. Principal Linscott, Law & Greenspan, Engineers

2 Executive Circle Suite 250 Irvine, CA 92614 **949.825.6175** τ 949.825.6173 F www.llgengineers.com

TABLE OF CONTENTS

Section	Page
1.0 Introduction	
1.1 Senate Bill 743	
1.2 Traffic Study	
1.2.1 Scope of Work	
1.3 Study Area	
1.4 Traffic Analysis Scenarios	
2.0 Project Description	5
2.1 Site Access	6
2.2 Pedestrian and Bicycle Circulation	6
3.0 Existing Conditions	8
3.1 Existing Street Network	8
3.2 City of Ontario Multipurpose Trails and Bikeways	9
3.3 Public Transit	9
3.4 Existing Traffic Volumes	9
3.5 Existing Intersection Operating Conditions	
 3.5.1 Highway Capacity Manual 6 (HCM6) Method of Analysis (Signa 3.5.2 Highway Capacity Manual 6 (HCM 6) Method of Analysis (Unsig 10 3.5.3 Level of Service (LOS) Standards and Thresholds 	malized Intersections)
3.5.4 Existing Level of Service Results	
5.5.1 Existing Level of Service Results	19
4.0 Traffic Forecasting Methodology	15
5.0 Project Traffic Characteristics	16
5.1 Project Traine Characteristics	
5.2 Project Trip Distribution and Assignment	
5.3 Existing With Project Traffic Conditions	
CO. Endous Tueffe Conditions	20
6.0 Future Traffic Conditions 6.1 Ambient Traffic Growth	
6.1 Ambient Traffic Growth6.2 Cumulative Projects Description and Location	
6.3 Cumulative Projects Trip Generation and Assignment	
6.4 Year 2026 Traffic Conditions	
6.5 Year 2050 Traffic Conditions	
6.5.1 Volume Adjustment	
6.5.2 B-turn Methodology	
6.6 Year 2050 Traffic Volumes	

TABLE OF CONTENTS (CONTINUED)

SECTION	PAGE
7.0 Peak Hour Intersection Capacity Analysis	
7.1 Existing With Project Traffic Analysis	
7.1.1 Existing With Project Traffic Conditions	26
7.2 Year 2026 Traffic Analysis	
7.2.1 Year 2026 Without Project Traffic Conditions	29
7.2.2 Year 2026 With Project Traffic Conditions	
7.3 Year 2050 Traffic Analysis	
7.3.1 Year 2050 Without Project Traffic Conditions	
7.3.2 Year 2050 With Project Traffic Conditions	32
8.0 Intersection Queuing Analysis	35
8.1 Caltrans Off-Ramp Queueing Analysis	35
8.1.1 Existing with Project Caltrans Queueing Analysis	36
8.1.2 Year 2026 Caltrans Queueing Analysis	36
8.1.3 Year 2050 Caltrans Queueing Analysis	36
8.2 City of Ontario Turn Pocket Queueing Analysis	40
8.2.1 Existing with Project Turn Pocket Queueing Analysis	40
8.2.2 Year 2026 Turn Pocket Queueing Analysis	40
8.2.3 Year 2050 Turn Pocket Queueing Analysis	41
9.0 Area-Wide Traffic Improvements	52
9.1 Project Specific Improvements	52
9.2 Year 2050 Planned Improvements	52
9.3 Recommended Improvements	52
9.3.1 Existing With Project Recommended Improvements	52
9.3.2 Year 2026 With Project Recommended Improvements	
9.3.3 Year 2050 With Project Recommended Improvements	54
10.0 Project Fair Share Analysis	56
10.1 Year 2026 With Project Traffic Conditions	
10.2 Year 2050 With Project Traffic Conditions	56
11.0 Site Access and Internal Circulation Evaluation	59
11.1 Site Access	59
11.2 Internal Circulation	59
11.3 Sight Distance Evaluation	59
12.0 Summary Of Findings And Conclusions	62

APPENDICES

APPENDIX

- A. Traffic Impact Study Scope of Work
- B. Existing Traffic Count Data
- C. Existing Traffic Conditions Intersection Level of Service Calculation Worksheets
- D. Year 2050 Modeling Worksheets
- E. Year 2026 Traffic Conditions Intersection Level of Service Calculation Worksheets
- F. Year 2050 Traffic Conditions Intersection Level of Service Calculation Worksheets

LIST OF FIGURES

SECTION -	-Figure#	FOLLOWING PAGE
1-1	Vicinity Map	4
2–1	Proposed Land Use Plan	6
2–2	Proposed Site Plan	6
2–3	Master Circulation Plan	6
2–4	Pedestrian and Bicycles Trails Plan	6
3–1	Existing Intersection Controls Roadway and Conditions	8
3–2	City of Ontario Master Plan of Streets	8
3–3	City of Ontario Multipurpose Trails and Bikeways	9
3–4	OmniTrans Transit Systems Map	9
3–5	Existing AM Peak Hour Traffic Volumes	9
3–6	Existing PM Peak Hour Traffic Volumes	9
5-1	Project Traffic Distribution	16
5–2	AM Peak Hour Project Traffic Volumes	16
5–3	PM Peak Hour Project Traffic Volumes	16
5–4	Existing With Project AM Peak Hour Traffic Volumes	19
5-5	Existing With Project PM Peak Hour Traffic Volumes	19
6–1	Location of Cumulative Projects	20
6–2	AM Peak Hour Cumulative Project Traffic Volumes	20
6–3	PM Peak Hour Cumulative Project Traffic Volumes	20
6–4	Year 2026 Without Project AM Peak Hour Traffic Volumes	25
6–5	Year 2026 Without Project PM Peak Hour Traffic Volumes	25
6–6	Year 2026 With Project AM Peak Hour Traffic Volumes	25
6–7	Year 2026 With Project PM Peak Hour Traffic Volumes	25
6–8	Year 2050 Without Project AM Peak Hour Traffic Volumes	25
6–9	Year 2050 Without Project PM Peak Hour Traffic Volumes	25
6–10	Year 2050 With Project AM Peak Hour Traffic Volumes	25
6-11	Year 2050 With Project PM Peak Hour Traffic Volumes	25
9–1	Planned and Recommended Improvements	55

LIST OF FIGURES (CONTINUED)

SECTION	FOLLOWING PAGE	
11-1	SU-30 Truck Turning Analysis	60
11–2	Trash Truck Turning Analysis	60
11–3	Fire Truck Turning Analysis	60
11–4	Sight Distance Analysis	60

LIST OF TABLES

SECTION-	-Table#	Page
2-1	Project Land Use Summary	7
3–1	Level of Service Criteria for Signalized Intersections (HCM 6)	11
3–2	Level of Service Criteria for Unsignalized Intersections (HCM 6)	12
3–3	Existing Peak Hour Levels of Service	14
5-1	Project Traffic Generation Rates and Forecast	17
5–2	Project Directional Distribution Pattern	18
6–1	Location and Description of Cumulative Projects	21-22
6–2	Cumulative Projects Traffic Generation Forecast	23
7–1	Existing Peak Hour Intersections Capacity Analysis	27-28
7–2	Year 2026 Peak Hour Intersections Capacity Analysis	30-31
7–3	Year 2050 Peak Hour Intersections Capacity Analysis	33-34
8-1	Existing Peak Hour Caltrans Off-Ramp Queueing Analysis	37
8–2	Year 2026 Peak Hour Caltrans Off-Ramp Queueing Analysis	38
8–3	Year 2050 Peak Hour Caltrans Off-Ramp Queueing Analysis	39
8-4	Existing Peak Hour Turn Pocket Queueing Analysis	43-45
8–5	Year 2026 Peak Hour Turn Pocket Queueing Analysis	46-48
8–6	Year 2050 Peak Hour Turn Pocket Queueing Analysis	49-51
10-1	Year 2026 With Project Traffic Conditions Intersection Fair Share Contribution	n 57
10-2	Year 2050 With Project Traffic Conditions Intersection Fair Share Contribution	n 58
11-1	Project Driveway Queueing Analysis	61

Item C - 139 of 290

TRAFFIC STUDY

COUNTRYSIDE SPECIFIC PLAN AMENDMENT (NEIGHBORHOOD 2 DEVELOPMENT)

Ontario, California November 23, 2022

1.0 Introduction

1.1 Senate Bill 743

Senate Bill (SB) 743 (2013), codified in Public Resources Code section 21099, changed the methodology for analyzing transportation impacts under the California Environmental Quality Act (CEQA). SB 743 directed the Office of Planning and Research (OPR) to prepare proposed revisions to the CEQA Guidelines establishing new criteria for determining the significance of transportation impacts. The Secretary of the Natural Resources Agency subsequently certified CEQA Guideline 15064.3, establishing vehicle miles traveled (VMT) as the most appropriate metric to evaluate a project's transportation impacts. Upon certification of the new Guideline, automobile delay, as measured by "level of service" and other similar metrics, is no longer considered a significant impact on the environment under CEQA. (Public Resources Code 21099(b)(2).) However, the amendments to the Public Resources Code and the Guidelines did not relieve a public agency of the requirement to analyze a project's potentially significant transportation impacts related to air quality, noise, safety, or other secondary impacts associated with transportation. (Pub. Res. Code 21099(b)(3).) Consequently, this study has been commissioned to provide an evidentiary basis for analyzing the secondary impacts of the project associated with transportation and as detailed more fully below, the project's consistency with the City's General Plan, known as The Ontario Plan 2050 (TOP 2050).

1.2 Traffic Study

This Traffic Study addresses the potential traffic and circulation needs associated with the proposed amendment to the current (2008) Countryside Specific Plan (CSP) (herein after referred to as Project) in the City of Ontario. The Countryside Specific Plan was approved by the City of Ontario in April 2006, with subsequent Specific Plan Amendments approved in June 2006 and August 2008. The Countryside Specific plan comprises approximately 178 acres of land that is located westerly of Interstate 15 (I-15), and southerly of State Route 60 (SR-60). The Specific Plan area lies within the 8,200-acre Ontario Ranch, in the southcentral portion of The Ontario Plan (TOP). The proposed Project within the Countryside Specific Plan includes an amendment related to Planning Area 1, Neighborhood 2, which now allows for the development of up to 106 single-family detached homes (RD – 6,000 SF lots). The Project would consist of the development of 274 residential unit within Neighborhood 2.

This report documents the findings and recommendations of a traffic study conducted by Linscott, Law & Greenspan, Engineers (LLG) to determine the nature and extent of the traffic that would be associated with the Project and consider whether any roadway network improvements would be required to ensure the Project's consistency with the TOP 2050.

1.2.1 Scope of Work

The traffic analysis evaluates the existing operating conditions at twelve (12) key study intersections within the Project vicinity, estimates the trip generation potential of the proposed Project and forecasts future operating conditions without and with the additional traffic generated by the proposed Project. Where necessary, roadway and/or intersection improvements are identified. The Scope of Work for this traffic study, which is included in *Appendix A*, was developed in conjunction with City of Ontario staff.

The Project site has been visited and an inventory of adjacent area roadways and intersections was performed. Existing peak hour traffic information has been collected at twelve (12) key study intersections for use in the preparation of intersection level of service calculations. Information concerning cumulative projects (planned and/or approved) in the vicinity of the proposed Project has been researched at the City of Ontario and City of Chino. Based on our research, there are twenty-one (21) cumulative projects in the City of Ontario and City of Chino. These twenty-one (21) planned and/or approved cumulative projects were considered in the cumulative traffic analysis for this Project.

This traffic report analyzes existing and future weekday AM peak hour and PM peak hour traffic conditions for a near-term (Year 2026) and long-term (Year 2050) traffic setting upon completion of the proposed Project. Peak hour traffic forecasts for the Year 2026 horizon year have been projected by increasing existing traffic volumes by an annual growth rate of 2.0% per year and adding traffic volumes generated by twenty-one (21) cumulative projects. Long-term (Year 2050) traffic projections were derived from The Ontario Plan 2050 (TOP 2050) Model by San Bernardino County Traffic Analysis Model (SBTAM).

1.3 Study Area

The twelve (12) study intersections were selected for evaluation based on the requirements of the City of Ontario (i.e. "50 peak hour trip criterion"), as well as proximity to the Project site. The twelve (12) existing key study intersections listed below provide local access to the study area and define the extent of the boundaries for this traffic impact investigation. The jurisdictions where the study intersections are located are identified as well:

Key Intersection		Jurisdiction
1.	Archibald Avenue at SR-60 WB Ramps	Caltrans/Ontario
2.	Archibald Avenue at SR-60 EB Ramps	Caltrans/Ontario
3.	Archibald Avenue at Riverside Drive	Ontario
4.	Archibald Avenue at Citrine Hills/Project Driveway	Ontario
5.	Archibald Avenue at Chino Avenue	Ontario
6.	Archibald Avenue at Schaefer Avenue	Ontario
7.	Archibald Avenue at Ontario Ranch Road	Ontario
8.	Vineyard Avenue at Riverside Drive	Ontario
9.	Turner Avenue at Riverside Drive	Ontario
10.	Kinglet Avenue at Chino Avenue	Ontario
11.	Old Archibald Avenue at Chino Avenue	Ontario
12.	Turner Avenue at Chino Avenue	Ontario

Figure 1-1 presents a Vicinity Map, which illustrates the general location of the proposed Project and depicts the study locations and surrounding street system. The Level of Service (LOS) investigations at these key locations were used to evaluate the potential traffic-related impacts associated with area growth, cumulative projects and the proposed Project. When necessary, this report recommends roadway network improvements and/or circulation enhancements that may be required to accommodate future traffic volumes and restore/maintain an acceptable Level of Service and/or accommodate added traffic volumes generated by the Project.

Included in this Traffic Study are:

- Existing traffic counts,
- Estimated Project traffic generation/distribution/assignment,
- Estimated cumulative projects traffic generation/distribution/assignment,
- AM and PM peak hour capacity analyses for existing conditions,
- AM and PM peak hour capacity analyses for existing plus Project conditions,
- AM and PM peak hour capacity analyses for near-term (Year 2026) conditions without and with Project traffic,
- AM and PM peak hour capacity analyses for long-term (Year 2050) conditions without and with Project traffic,
- Caltrans Off-Ramp queueing assessment,
- Turn pocket queueing assessment at signalized intersections,
- Area Traffic Improvements and Circulation Enhancements, and
- Site Access and Internal Circulation

1.4 Traffic Analysis Scenarios

The following scenarios are those for which volume/capacity calculations have been performed at the twelve (12) key intersections for near-term (Year 2026) and long-term (2050) conditions:

- (a) Existing traffic;
- (b) Existing plus Project conditions;
- (c) Traffic in (b) plus recommended improvements (as required);
- (d) Existing traffic plus ambient growth to the Year 2026 plus cumulative Project traffic;
- (e) Traffic in (d) plus Project conditions;
- (f) Traffic in (e) plus recommended improvements (as required);
- (g) Long-term (Year 2050) Buildout traffic;
- (h) Traffic in (g) plus Project conditions; and
- (i) Traffic in (h) plus recommended improvements (as required).



2.0 PROJECT DESCRIPTION

The Countryside Specific Plan (CSP) was approved by the City of Ontario in April 2006, with subsequent Specific Plan Amendments approved in June 2006 and August 2008. The Countryside Specific Plan comprises approximately 178 acres of land that is located westerly of Interstate 15 (I-15), and southerly of State Route 60 (SR-60). The Specific Plan area lies within the 8,200-acre Ontario Ranch, in the southcentral portion of The Ontario Plan (TOP). The Specific Plan is located south of Riverside Drive, east of the Cucamonga Creek Channel and Basin, west of Archibald Avenue, and north of Schaefer Avenue; Chino Avenue bisects the Specific Plan, resulting in Planning Area 1 to the north and Planning Area 2 to the south.

The 2008 Specific Plan allows for the development of up to 825 single family detached residential units within nine (9) neighborhoods. The 2022 Specific Plan Amendment concept provides for a maximum of 993 dwelling units (single family detached and attached residential types) within eleven (11) neighborhoods. The proposed Project within the Countryside Specific Plan includes an amendment related to Planning Area 1, Neighborhood 2, which now allows for the development of up to 106 single-family detached homes (RD -6,000 SF lots).

Planning Area 1 - Neighborhood 2: Proposed Project

The Project would consist of the development of 274 residential unit within Neighborhood 2 that would consist of 96 Courtyard townhomes within Neighborhood 2A, 96 Row Townhomes within Neighborhood 2B and an additional 82 single-family detached homes within Neighborhood 2C. It is our understanding that the Project evaluated herein is consistent with the land uses shown in the adopted 2050 TOP. The Proposed Specific Plan Land Use designation for the Project is illustrated at *Figure 2-1*.

The Project Site Plan (TTM No. 20536), prepared by X Engineering & Consulting, Inc., is illustrated *Figure 2-2*, and the Project Land Use Summary is shown in *Table 2-1*. A review of *Table 2-1* indicates that the Specific Plan Amendment (SPA) related to Neighborhood 2 would amend the 2008 Specific Plan and allow for a maximum of 274 dwelling units instead of 106 dwelling units as now allowed/entitled.

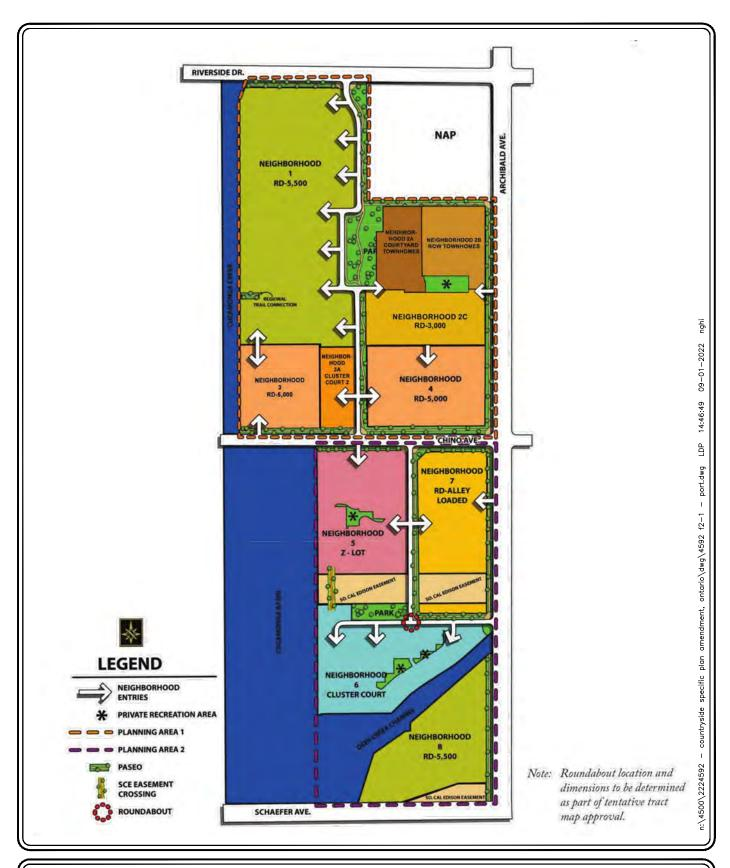
The Project is expected to be constructed and open in the next couple years or so by Year 2026 but is dependent on several factors, including the timing of Project approval. Project funding, market conditions and/or the current environment which could delay Project completion. The Project, like most other proposed development, have experienced delays. As such, subject to confirmation by the Project Applicant, Year 2026 will be utilized to assess the Project's anticipated traffic impacts within a near-term traffic setting upon completion and full buildout/occupancy of the proposed residential development.

2.1 Site Access

As shown in *Figure 2-2*, access to the Project site, as currently proposed and allowed in the 2008 Specific Plan, will be provided via one (1) full access signalized driveway on Archibald Avenue opposite the Citrine Hills residential development, with secondary "cross access" provided through the adjacent residential communities as planned in the Countryside Specific Plan. It is noted that Archibald Avenue at Citrine Hills is currently unsignalized. The secondary access point would provide vehicular, pedestrian and bicycle connectivity to the south to access Chino Avenue. The Project Master Circulation Plan is presented at *Figure 2-3*. From a review of the current of the adjacent neighborhoods to the south, it is assumed that secondary vehicular access from Chino Avenue would be provided via the intersection of Chino Avenue and Kinglet Avenue through the area of Neighborhood 4 that is now developed.

2.2 Pedestrian and Bicycle Circulation

The Project would construct bicycle and pedestrian access improvements within the Project site and frontage consistent with the Specific Plan Pedestrian and Bicycle Trails plan, are illustrated in *Figure 2-4*.







SOURCE: COUNTRYSIDE SPECIFIC PLAN

FIGURE 2-1

PROPOSED LAND USE PLAN

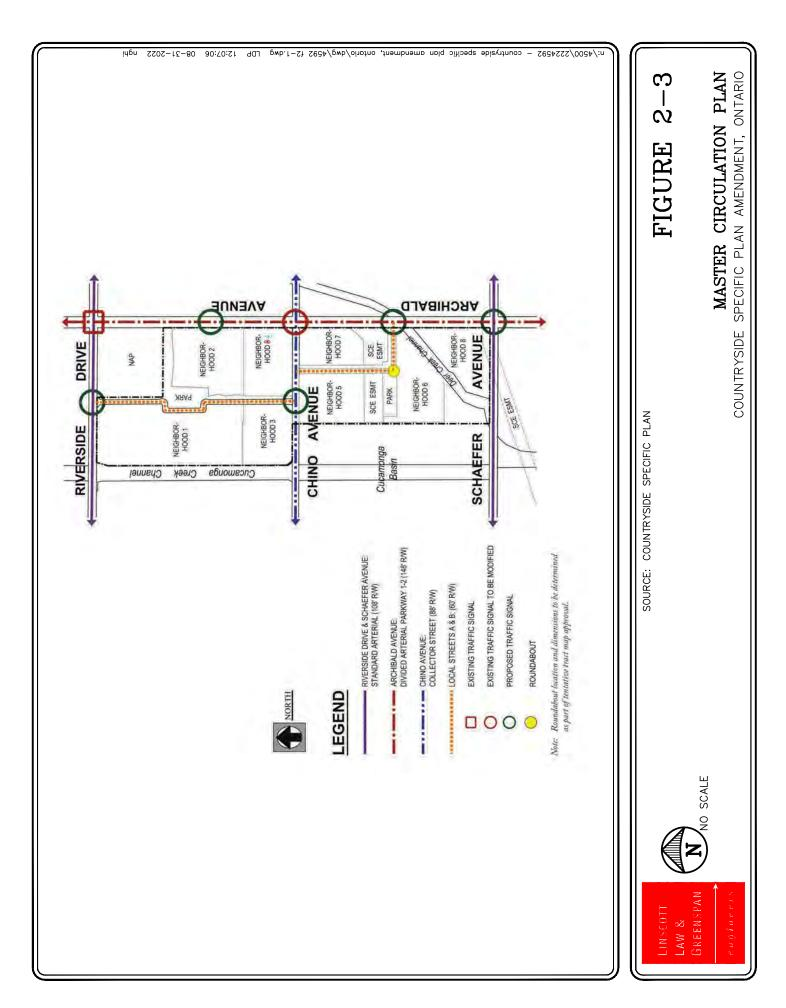
COUNTRYSIDE SPECIFIC PLAN AMENDMENT, ONTARIO

FIGURE 2-2

PROPOSED SITE PLAN COUNTRYSIDE SPECIFIC PLAN AMENDMENT, ONTARIO

SOURCE: X ENGINEERING & CONSULTING INC.





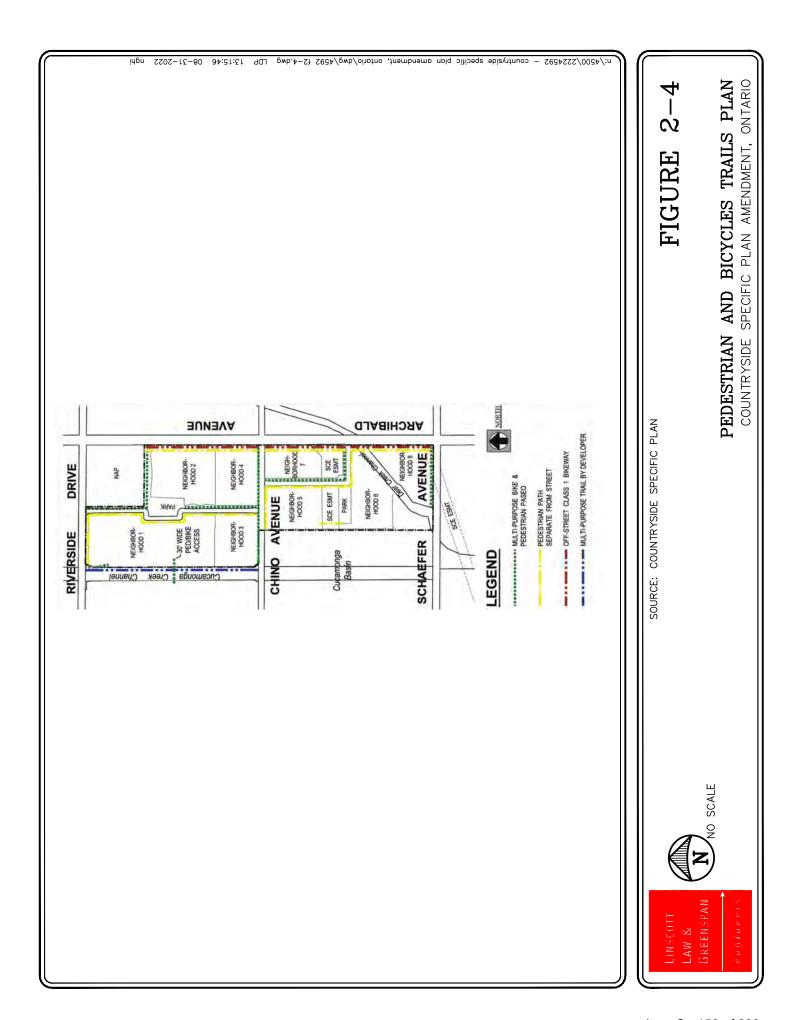


TABLE 2-1
PROJECT LAND USE SUMMARY

		Dwelling		
Neighborhood	Acres	Units	Type	Net Density
Neighborhood 2 –	20.46	106	RD 6000	5.18 du/acre
Entitled				
Neighborhood 2A –	4.91	96	RD Courtyard	19.55 du/acre
Proposed			Townhomes	
Neighborhood 2B –	5.46	96	RD Row	17.58 du/acre
Proposed			Townhomes	
Neighborhood 2C –	8.94	82	RD 3000	9.17 du/acre
Proposed				
Project Subtotal	19.31	274		

Item C - 151 of 290

3.0 EXISTING CONDITIONS

State-Route 60 (SR-60) provides primary regional access to the proposed Project site via the freeway interchange at Archibald Avenue. Local access is provided via the intersections of Archibald Avenue at Riverside Drive and Archibald Avenue at Chino Avenue. The principal local network of streets serving the Project site consists of Archibald Avenue, Riverside Drive, Chino Avenue, and Ontario Ranch Road. The following discussion provides a brief synopsis of these key area streets.

3.1 Existing Street Network

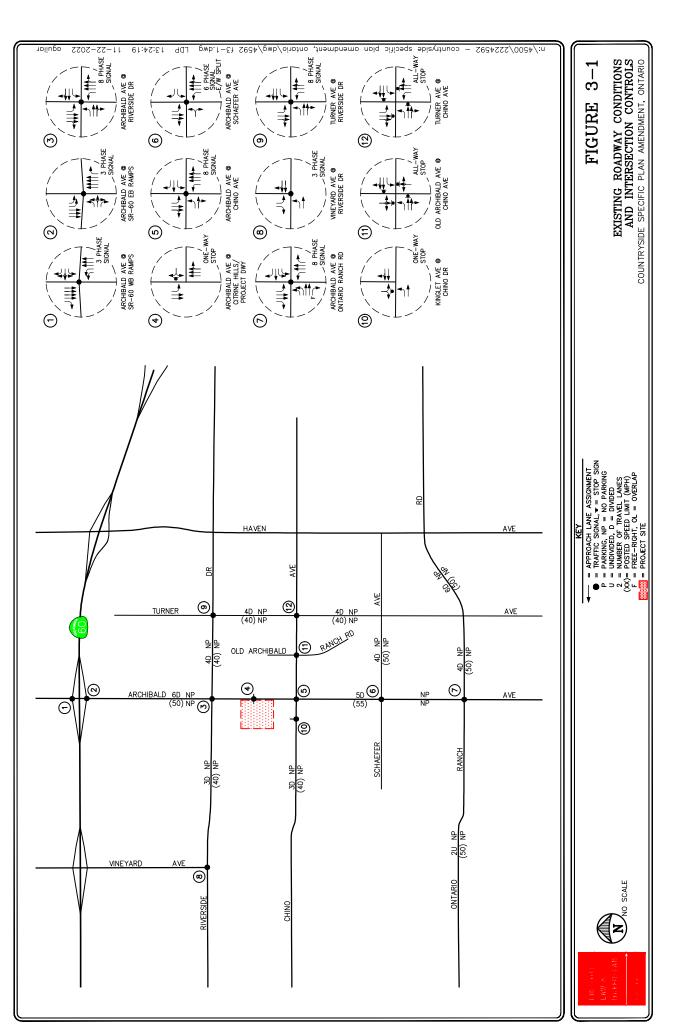
Archibald Avenue is a six-lane divided roadway north of Riverside Drive, and a five-lane divided roadway south of Riverside Drive, oriented in the north-south direction. Parking is generally not permitted on either side of the roadway within the vicinity of the Project. The posted speed limit on Archibald Avenue is 45 miles per hour (mph) north of Riverside Drive, and 55 mph south of Riverside Drive, within the vicinity of the project. Traffic signals control the study intersections of Archibald Avenue at SR-60 EB Ramps, SR-60 WB Ramps, Riverside Drive, Chino Avenue, Schaefer Avenue, and Ontario Ranch Road. Archibald Avenue is classified as a principal arterial in *The Ontario Plan*.

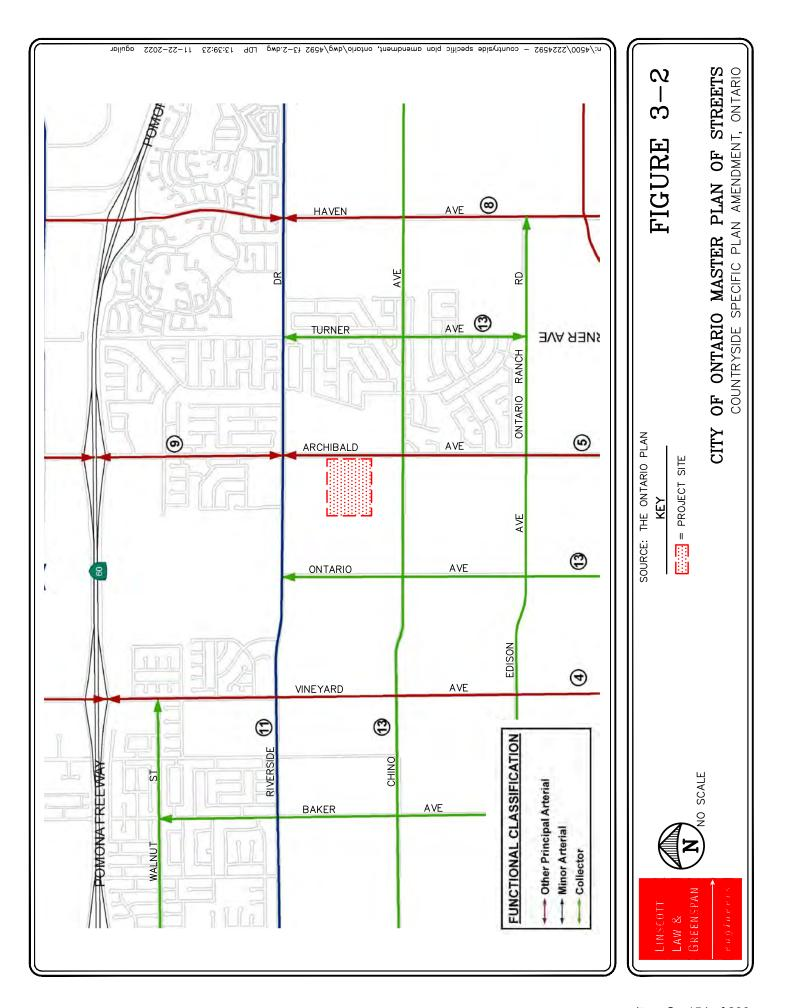
Riverside Drive is a four-lane divided roadway east of Archibald Avenue, and a three-lane divided roadway west of Archibald Avenue, oriented in the east-west direction. The posted speed limit on this roadway is 40 mph west of Archibald Avenue and 50 mph east of Archibald Avenue. Parking is generally not permitted on either side of the roadway within the vicinity of the Project. Traffic signals control the study intersections of Riverside Drive at Vineyard Avenue, Archibald Avenue and Turner Avenue. Riverside Drive is classified as a minor arterial in *The Ontario Plan*.

Chino Avenue is a four-lane divided roadway east of Archibald Avenue and a three-lane divided roadway west of Archibald Avenue, oriented in the east-west direction. Parking is generally not permitted on either side of the roadway within the vicinity of the Project. The posted speed limit on Chino Avenue is 40 mph within the vicinity of the project. Traffic signals control the study intersection of Chino Avenue at Archibald Avenue. Chino Avenue is classified as a collector street in *The Ontario Plan*.

Ontario Ranch Road is a four-lane divided roadway east of Archibald Avenue, and a two-lane divided roadway west of Archibald Avenue, oriented in the east-west direction. The posted speed limit on Ontario Ranch Road is 50 mph. Parking is generally not permitted on either side of the roadway within the vicinity of the Project. Traffic signals control the study intersections of Ontario Ranch Road at Archibald Avenue. Ontario Ranch Road is classified as a principal arterial in *The Ontario Plan*.

Figure 3-1 presents an inventory of the existing roadway conditions for the arterials and intersections evaluated in this report. This figure identifies the number of travel lanes for key arterials, as well as intersection configurations and controls for the key area study intersections. *Figure 3-2* presents the City of Ontario Master Plan of Streets.





3.2 City of Ontario Multipurpose Trails and Bikeways

Figure 3-3 presents the City of Ontario Multipurpose Trails and Bikeways. Review of *Figure 3-3* indicates that within the vicinity of the proposed Project, Class I bike lanes (multipurpose trail) are proposed along Archibald Avenue (south of Riverside Drive), Vineyard Avenue (south of Riverside Drive), Chino Avenue, Haven Avenue, and along the Cucamonga Channel. Class II bike lanes are proposed along Riverside Drive, Archibald Avenue (north of Riverside Drive), and Ontario Ranch Road. Class II buffered bike lanes are proposed along Vineyard Avenue (north of Riverside Drive).

3.3 Public Transit

Public transit bus service is provided in the Project area by Omnitrans, a public transportation agency in San Bernardino County. *Figure 3-4* presents the OmniTrans transit system map. Review of *Figure 3-4* indicates that one (1) bus route operates within the vicinity of the Project site along Archibald Avenue and Riverside Drive:

• Omnitrans Route 87 (Eastvale to Rancho Cucamonga): Route 87 is a local bus route serving the Cities of Eastvale, Ontario, and Rancho Cucamonga. The major routes of travel include Ontario Ranch Road, Archibald Avenue, and Riverside Drive. Nearest to the project site are bus stops along Riverside Drive at the intersection of Archibald Avenue, as well as along Archibald Avenue south of the Project site. Route 87 operates on approximate 60-minute headways during weekdays and weekends.

3.4 Existing Traffic Volumes

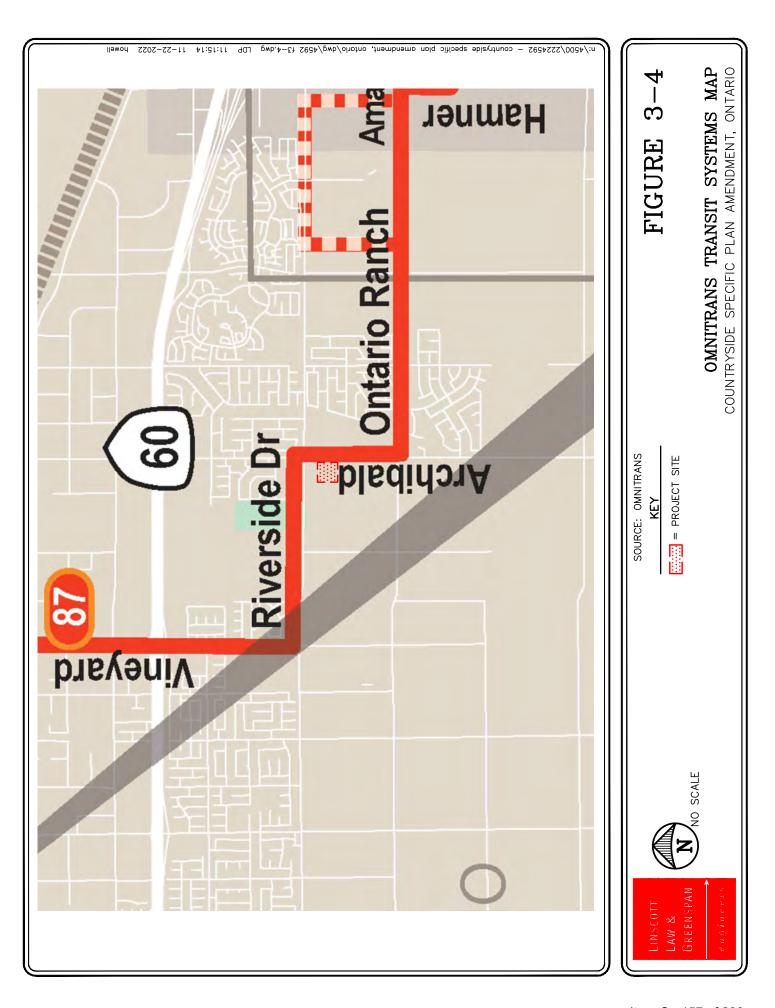
Twelve (12) key study intersections have been identified as the locations at which to evaluate existing and future traffic operating conditions. Some portion of potential Project-related traffic will pass through each of these intersections and their analysis will reveal the expected relative effect of the Project. These key intersections were selected for evaluation based on coordination with City of Ontario staff.

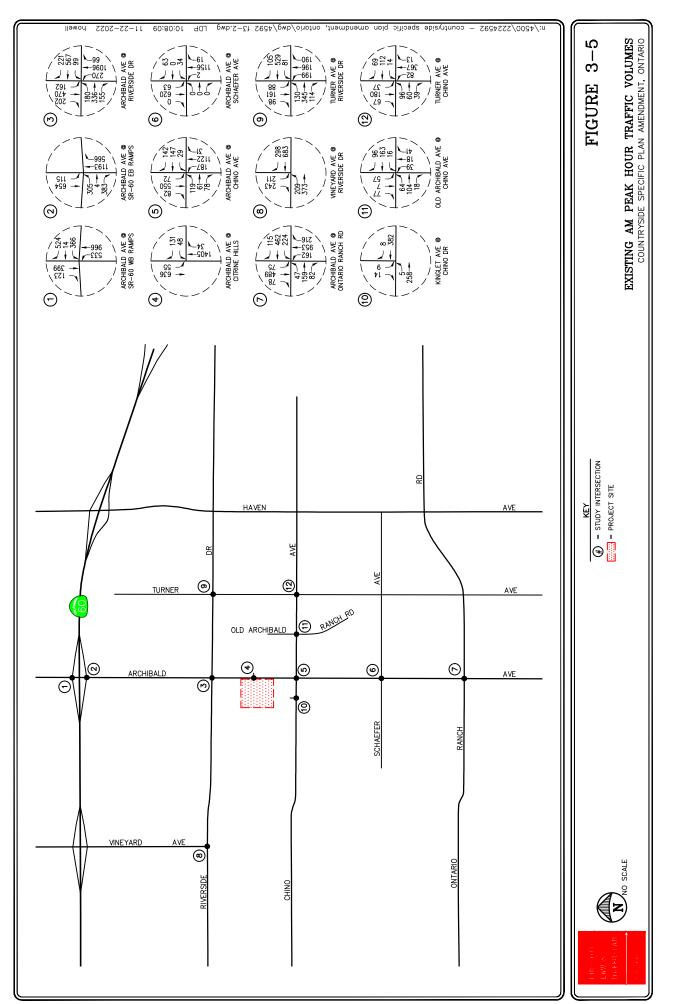
Existing AM and PM peak hour traffic volumes for the twelve (12) existing key study intersections evaluated in this report were collected by *Counts Unlimited* in September 2022. *Figures 3-5* and *3-6* illustrate the existing AM and PM peak hour traffic volumes at the twelve (12) key study intersections evaluated in this report, respectively. The traffic volumes illustrated in *Figures 3-5* and *3-6* are comprised of passenger vehicles, large 2-axle trucks, 3-axle trucks and 4+-axle trucks. The truck traffic turning movements were converted to passenger car equivalents (P.C.E.'s) using SANBAG approved factors. P.C.E. factors of 1.5, 2.0 and 3.0 were utilized for large 2-axle trucks, 3-axle trucks and 4+-axle trucks, respectively. *Appendix B* contains copies of the existing traffic counts.

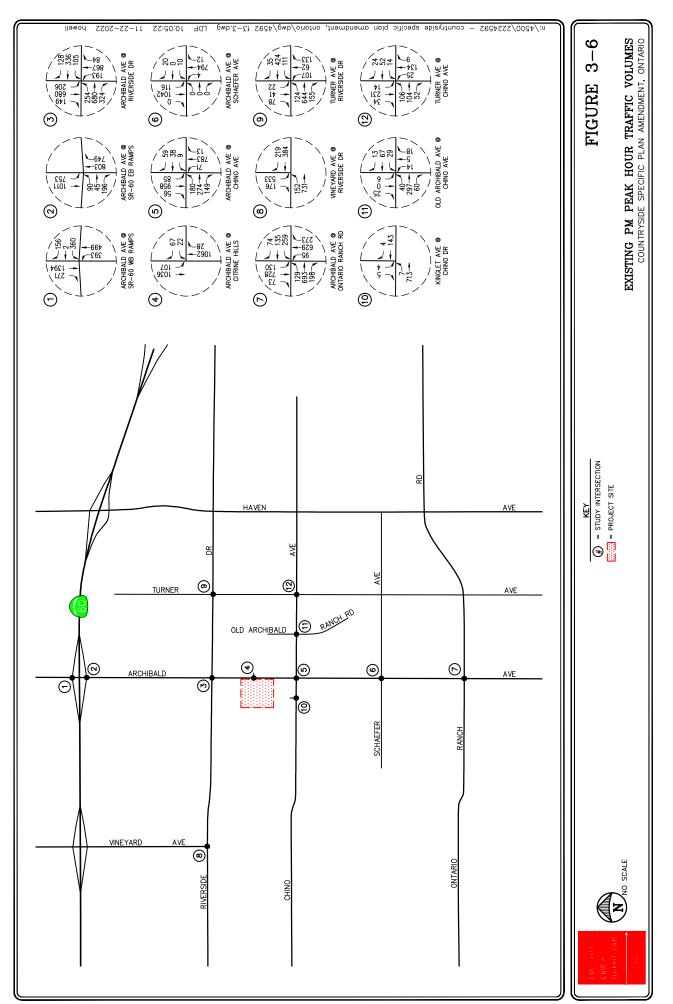
3.5 Existing Intersection Operating Conditions

In conformance with the City of Ontario guidelines and San Bernardino County CMP requirements, AM peak hour and PM peak hour operating conditions were evaluated using the methodology outlined in the *Highway Capacity Manual* 6th Edition (HCM 6) for signalized and unsignalized









intersections. It is noted that the HCM operations method of analysis is also utilized by Caltrans when calculating LOS.

3.5.1 Highway Capacity Manual 6 (HCM6) Method of Analysis (Signalized Intersections)

In conformance with City of Ontario requirements, AM and PM peak hour operating conditions for the key study intersections were evaluated using the HCM operations method of analysis. Based on the HCM operations method of analysis, level of service for signalized intersections and approaches is defined in terms of control delay, which is a measure of the increase in travel time due to traffic signal control, driver discomfort, and fuel consumption. Control delay includes the delay associated with vehicles slowing in advance of an intersection, the time spent stopped on an intersection approach, the time spent as vehicles move up in the queue, and the time needed for vehicles to accelerate to their desired speed. LOS criteria for traffic signals are stated in terms of the control delay in seconds per vehicle. The LOS thresholds established for the automobile mode at a signalized intersection are shown in *Table 3-1*.

3.5.2 Highway Capacity Manual 6 (HCM 6) Method of Analysis (Unsignalized Intersections)

The HCM unsignalized methodology for stop-controlled intersections was utilized for the analysis of the unsignalized intersections. LOS criteria for unsignalized intersections differ from LOS criteria for signalized intersections as signalized intersections are designed for heavier traffic and therefore a greater delay. Unsignalized intersections are also associated with more uncertainty for users, as delays are less predictable, which can reduce users' delay tolerance.

Two-way stop-controlled intersections are comprised of a major street, which is uncontrolled, and a minor street, which is controlled by stop signs. Level of service for a two-way stop-controlled intersection is determined by the computed or measured control delay. The control delay by movement, by approach, and for the intersection as a whole is estimated by the computed capacity for each movement. LOS is determined for each minor-street movement (or shared movement) as well as major-street left turns. The worst side street approach delay is reported. LOS is not defined for the intersection as a whole or for major-street approaches, as it is assumed that major-street through vehicles experience zero delay. The HCM control delay value range for two-way stop-controlled intersections is shown in *Table 3-2*.

All-way stop-controlled intersections require every vehicle to stop at the intersection before proceeding. Because each driver must stop, the decision to proceed into the intersection is a function of traffic conditions on the other approaches. The time between subsequent vehicle departures depends on the degree of conflict that results between the vehicles and vehicles on the other approaches. This methodology determines the control delay for each lane on the approach, computes a weighted average for the whole approach, and computes a weighted average for the intersection as a whole. Level of service (LOS) at the approach and intersection levels is based solely on control delay. The HCM control delay value range for all-way stop-controlled intersections is shown in *Table 3-2*.

Table 3-1

Level of Service Criteria For Signalized Intersections (HCM 6)¹

Level of Service	Control Delay Per Vehicle	TOR SIGNALIZED INTERSECTIONS (FIGURES)
(LOS)	(seconds/vehicle)	Level of Service Description
A	≤ 10.0	LOS A describes operations with a control delay of 10 s/veh or less and a volume-to-capacity ratio no greater than 1.0. This level is typically assigned when the volume —to-capacity ratio is low and either progression is exceptionally favorable or the cycle length is very short. If it is due to favorable progression, most vehicles arrive during the green indication and travel through the intersection without stopping.
В	$> 10.0 \text{ and} \le 20.0$	LOS B describes operations with a control delay between 10 and 20 s/veh and a volume-to-capacity ratio no greater than 1.0. This level is typically assigned when the volume — to-capacity ratio is low and either progression is highly favorable or the cycle length is short. More vehicles stop than with LOS A.
С	> 20.0 and ≤ 35.0	LOS C describes operations with a control delay between 20 and 35 s/veh and a volume-to-capacity ratio no greater than 1.0. This level is typically assigned when progression is favorable or the cycle length is moderate. Individual <i>cycle failures</i> (i.e. one or more queued vehicles are not able to depart as a result of insufficient capacity during the cycle) may begin to appear at this level. The number of vehicles stopping is significant, although many vehicles still pass through the intersection without stopping.
D	> 35.0 and ≤ 55.0	LOS D describes operations with a control delay between 35 and 55 s/veh and a volume-to-capacity ratio no greater than 1.0. This level is typically assigned when the volume-to-capacity ratio is high and either progression is ineffective or the cycle length is long. Many vehicles stop and individual cycle failures are noticeable.
E	$> 55.0 \text{ and} \le 80.0$	LOS E describes operations with a control delay between 55 and 80 s/veh and a volume-to-capacity ratio no greater than 1.0. This level is typically assigned when the volume-to-capacity ratio is high, progression is unfavorable and the cycle length is long. Individual cycle failures are frequent.
F	≥ 80.0	LOS F describes operations with a control delay exceeding 80 s/veh or a volume-to-capacity ratio greater than 1.0. This level is typically assigned when the volume-to-capacity ratio is very high, progression is very poor and the cycle length is long. Most cycles fail to clear the queue.

Source: Highway Capacity Manual 6th Edition, Chapter 19 (Signalized Intersections).

Table 3-2
Level of Service Criteria For Unsignalized Intersections²

Level of Service (LOS)	Highway Capacity Manual Delay Value (sec/veh)	Level of Service Description
A	≤ 10.0	Little or no delay
В	> 10.0 and ≤ 15.0	Short traffic delays
С	> 15.0 and ≤ 25.0	Average traffic delays
D	> 25.0 and ≤ 35.0	Long traffic delays
E	> 35.0 and ≤ 50.0	Very long traffic delays
F	> 50.0	Severe congestion

LINSCOTT, LAW & GREENSPAN, engineers

Source: Highway Capacity Manual 6th Edition, Chapter 20: Two-Way Stop-Controlled Intersections and Chapter 21: All-Way Stop-Controlled Intersections.

3.5.3 Level of Service (LOS) Standards and Thresholds

City of Ontario Criteria

According to the City of Ontario General Plan Infrastructure Element indicates that Level of Service (LOS) D is to be used for the sizing of roadway segments, while LOS E should be maintained at intersections. This criterion would apply to all twelve (12) of the study locations.

Caltrans Criteria

Caltrans District 8 has established that LOS D is the operating standard for all Caltrans facilities. Caltrans has determined that all state-owned facilities that operate below LOS D should be identified and improved to an acceptable LOS. The Caltrans Traffic Impact Study Guidelines dated December 2002 does state that if an existing state-owned facility operates at less than LOS D, the existing service level should be maintained. The Caltrans criterion would apply to the following two (2) study locations under their jurisdiction:

- 1. Archibald Avenue at SR-60 WB Ramps (Caltrans/Ontario)
- 2. Archibald Avenue at SR-60 EB Ramps (Caltrans/Ontario)

3.5.4 Existing Level of Service Results

Table 3-3 summarizes the existing peak hour service level calculations for the twelve (12) key study intersections based on existing traffic volumes and current street geometry. Review of *Table 3-3* indicates that one intersection, Archibald Avenue at Citrine Hills (#4), currently operates at unacceptable LOS during the AM peak hour. It is noted that this intersection is expected to be signalized as a part of the development of the Project. The remaining study intersections currently operate at an acceptable level of service during the AM and PM peak hours.

Appendix C presents the Delay/LOS calculation worksheets for the key study intersections.

TABLE 3-3 EXISTING PEAK HOUR LEVELS OF SERVICE

Key	Intersections	Time Period	City/ Jurisdiction	Control Type	Delay (sec/veh)	LOS
	Archibald Avenue at	AM	Caltrans/	3∅ Traffic	23.4	С
1.	SR-60 WB Ramps	PM	Ontario	Signal	18.5	В
	Archibald Avenue at	AM	Caltrans/	3∅ Traffic	15.9	В
2.	SR-60 EB Ramps	PM	Ontario	Signal	24.8	C
,	Archibald Avenue at	AM	0.4.	8Ø Traffic	47.3	D
3.	Riverside Drive	PM	Ontario	Signal	41.9	D
4.	Archibald Avenue at	AM	Out and a	One-Way	132.1	F
4.	Citrine Hills	PM	Ontario	Stop	42.5	Е
5.	Archibald Avenue at	AM	Ontario	8∅ Traffic	23.5	С
J.	Chino Avenue	PM	Ontario	Signal	28.1	С
6.	Archibald Avenue at	AM	Ontario	6∅ Traffic	7.3	A
0.	Schaefer Avenue	PM	Ontario	Signal	6.9	A
7.	Archibald Avenue at	AM	Ontario	8∅ Traffic	37.3	D
′·	Ontario Ranch Road	PM	Ontario	Signal	35.5	D
8.	Vineyard Avenue at	AM	Ontario	3∅ Traffic	22.7	С
0.	Riverside Drive	PM	Ontario	Signal	28.5	С
9.	Turner Avenue at	AM	Ontario	8∅ Traffic	34.8	C
9.	Riverside Drive	PM	Ontario	Signal	23.6	С
10.	Kinglet Avenue at	AM	Ontario	One-Way	11.6	В
10.	Chino Avenue	PM	Ontario	Stop	11.0	В
11.	Old Archibald Avenue at	AM	Ontario	All-Way	11.4	В
11.	Chino Avenue	PM	Omano	Stop	8.7	A
12.	Turner Avenue at	AM	Ontario	All-Way	12.9	В
14.	Chino Avenue	PM	Omario	Stop	9.8	A

- **Bold LOS values** indicate adverse service levels based on City LOS standards. LOS = Level of Service, please refer to *Tables 3-1* and *3-2* for the LOS definitions.
- Ø = Phase

4.0 TRAFFIC FORECASTING METHODOLOGY

In order to estimate the traffic characteristics of the proposed Project, a multi-step process has been utilized. The first step is trip generation, which estimates the total arriving and departing traffic on a peak hour and daily basis. The traffic generation potential is forecast by applying the appropriate vehicle trip generation equations or rates to the Project development tabulation.

The second step of the forecasting process is trip distribution, which identifies the origins and destinations of inbound and outbound Project traffic. These origins and destinations are typically based on demographics and existing/anticipated travel patterns in the study area.

The third step is traffic assignment, which involves the allocation of Project traffic to study area streets and intersections. Traffic assignment is typically based on minimization of travel time, which may or may not involve the shortest route, depending on prevailing operating conditions and travel speeds. Traffic distribution patterns are indicated by general percentage orientation, while traffic assignment allocates specific volume forecasts to individual roadway links and intersection turning movements throughout the study area.

With the forecasting process complete and Project traffic assignments developed, the effect of the proposed Project's added traffic is isolated by comparing operational (LOS) conditions at selected key intersections using expected future traffic volumes with and without forecast Project traffic. The need for site-specific and/or cumulative local area traffic improvements can then be evaluated.

5.0 Project Traffic Characteristics

5.1 Project Trip Generation

The trip generation potential of the Entitled Land Use, as allowed in the 2008 Specific Plan, and the Project, as proposed in the 2022 Specific Plan Amendment, has been estimated using trip rates contained in the 11th Edition of *Trip Generation*, published by the Institute of Transportation Engineers (ITE), [Washington, D.C., 2021].

Table 5-1 summarizes the trip generation rates used in forecasting the vehicular trips generated by the Entitled Land Use and the proposed Project and also presents the Project's forecast peak hour and daily traffic volumes. As shown in the upper portion of *Table 5-1*, ITE Land Use 210: Single Family Detached Housing and/or ITE Land Use 215: Single Family Attached Housing trip rates will be used to forecast the trip generation potential of the Entitled Land Use and proposed Project.

For the Entitled Land Use, a review of the middle portion of this table indicates that 106 single family detached homes generates 1,000 daily trips, with 74 trips (19 inbound, 55 outbound) produced in the AM peak hour and 100 trips (63 inbound, 37 outbound) produced in the PM peak hour on a typical weekday.

The lower half of *Table 5-1* indicates that the proposed Project is forecast to generate 2,155 daily trips, with 149 trips (43 inbound, 106 outbound) produced in the AM peak hour and 187 trips (111 inbound, 76 outbound) produced in the PM peak hour on a typical weekday.

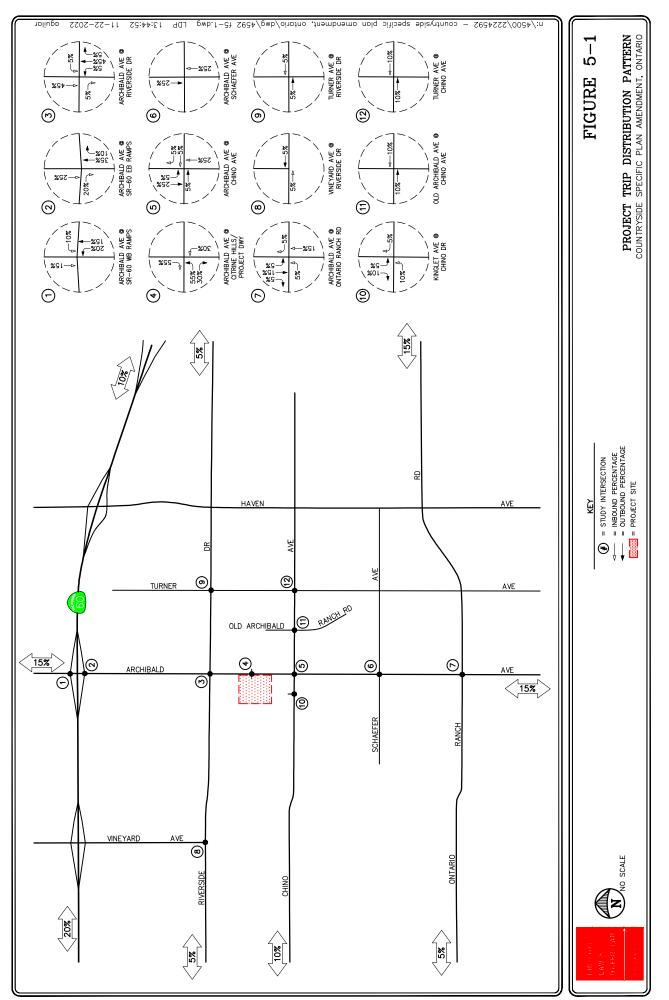
A comparison of the proposed Project's trip generation to that of the Entitled Land Use indicates that the Project will result in 1,155 <u>more</u> daily trips, 75 <u>more</u> AM peak hour trips and 87 <u>more</u> PM peak hour trips.

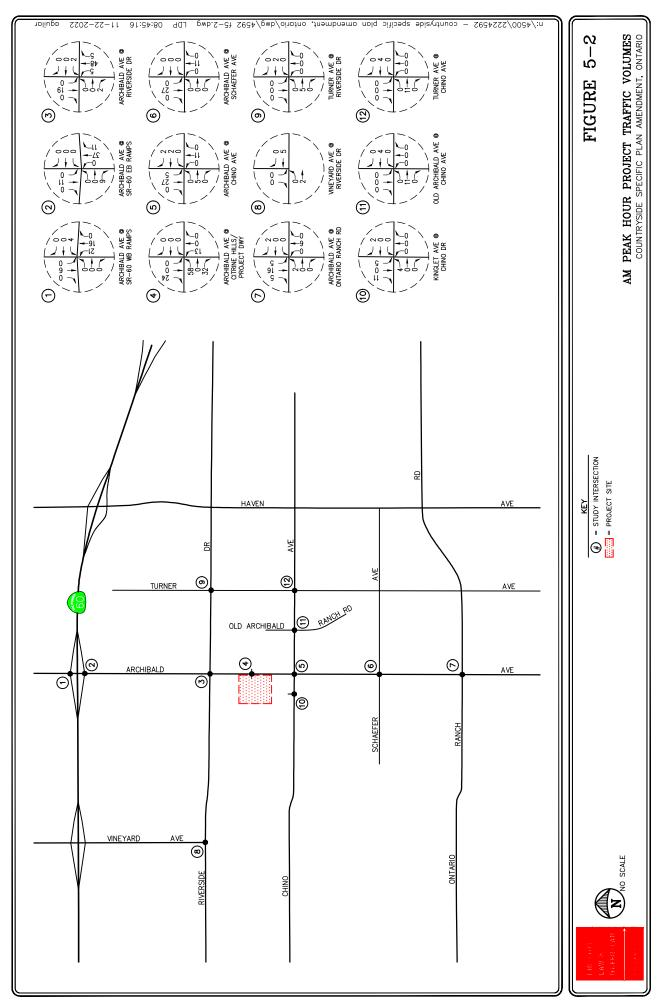
5.2 Project Trip Distribution and Assignment

Figure 5-1 illustrates the general, directional traffic distribution pattern for the proposed Project, while *Table 5-2* presents a tabular summary of the traffic distribution pattern. Project traffic volumes both entering and exiting the Project site have been distributed and assigned to the adjacent street system based on the following considerations:

- location of site access points in relation to the surrounding street system,
- the site's proximity to major traffic carriers and regional access routes,
- physical characteristics of the circulation system such as lane channelization and presence of traffic signals that affect travel patterns,
- presence of traffic congestion in the surrounding vicinity, and
- ingress/egress availability at the Project site.

The anticipated AM and PM peak hour traffic volumes associated with the proposed Project are presented in *Figures 5-2* and *5-3*, respectively. The traffic volume assignments presented in *Figures 5-2* and *5-3* reflect the traffic distribution characteristics shown in *Figure 5-1* and the traffic generation forecast presented in the lower portion of *Table 5-1*.





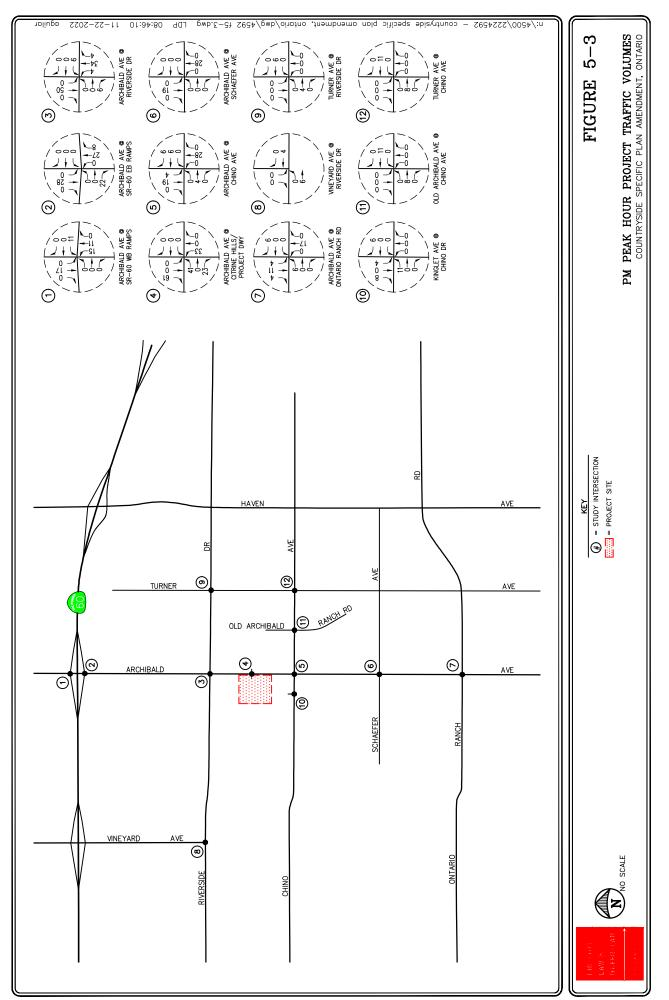


TABLE 5-1 PROJECT TRAFFIC GENERATION RATES AND FORECAST³

		Daily	AN	A Peak Ho	our	PN	A Peak Ho	ur
IT	E Land Use / Description	2-Way	Enter	Exit	Total	Enter	Exit	Total
Tr	ip Rates:							
-	210: Single Family Detached Housing (TE/DU)	9.43	26%	74%	0.70	63%	37%	0.94
-	215: Single Family Attached Housing (TE/DU)	7.20	31%	69%	0.48	57%	43%	0.57
<u>En</u>	ntitled Land Use Trip Generation:							
•	210: Neighborhood 2 (106 DU)	1,000	19	55	74	63	37	100
<u>Pr</u>	oject Trip Generation:							
-	215: Neighborhood 2A (96 DU)	691	14	32	46	31	24	55
-	215: Neighborhood 2B (96 DU)	691	14	32	46	31	24	55
•	210: Neighborhood 2C (82 DU)	<u>773</u>	<u>15</u>	<u>42</u>	<u>57</u>	<u>49</u>	<u>28</u>	<u>77</u>
	Total Project Trip Generation:	2,155	43	106	149	111	76	187
	Proposed Project vs. Entitled Land Use Trip Generation Comparison	+1,115	+24	+51	75	+48	+39	+87

Notes: TE/DU = Trip End per Dwelling Unit

Source: Trip Generation, 11th Edition, Institute of Transportation Engineers (ITE), Washington, D.C. (2021).

Table 5-2
PROJECT DIRECTIONAL DISTRIBUTION PATTERN

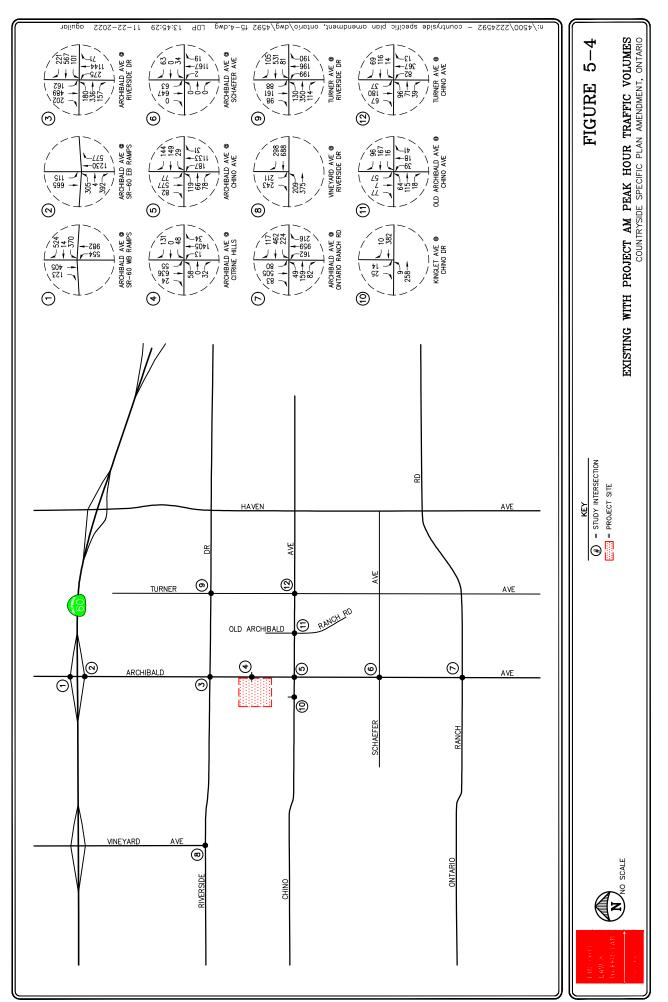
Distribution Percentage	Orientation/Direction
15%	To/from the north via Archibald Ave
15%	To/from the south via Archibald Ave
10%	To/from the east via SR-60 Freeway
20%	To/from the west via SR-60 Freeway
5%	To/from the east via Riverside Dr
5%	To/from the west via Riverside Dr
10%	To/from the west via Chino Ave
15%	To/from the east via Ontario Ranch Rd
5%	To/from the west via Ontario Ranch Rd
100%	Total

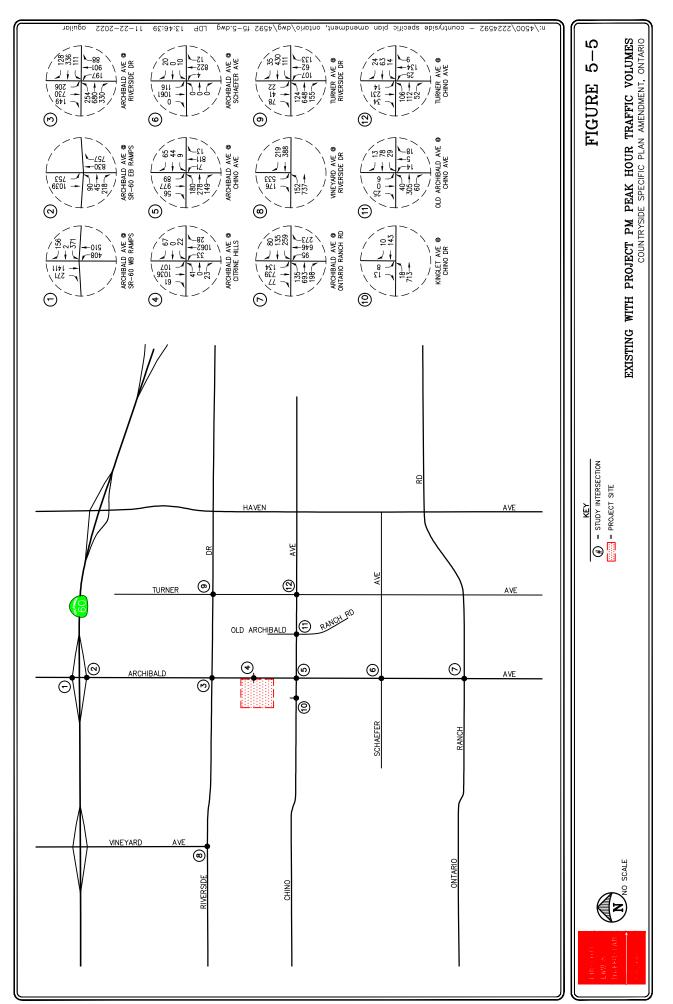
5.3 Existing With Project Traffic Conditions

The Existing With Project traffic conditions have been generated based upon existing conditions and estimated traffic generated from the proposed Project.

These forecast traffic conditions have been prepared to assess if circulation enhancements would be necessary to offset the effect of added Project-related traffic upon the circulation system as it currently exists. This traffic volume scenario and the related intersection capacity analyses will identify the roadway improvements necessary to accommodate the Project, if any.

Figures 5-4 and *5-5* present projected AM and PM peak hour traffic volumes at the twelve (12) key study intersections with the addition of the trips generated by the proposed Project to existing traffic volumes, respectively.





6.0 FUTURE TRAFFIC CONDITIONS

6.1 Ambient Traffic Growth

Horizon year, background traffic growth estimates have been calculated using an ambient growth factor. The ambient traffic growth factor is intended to include unknown and future related projects in the study area, as well as account for regular growth in traffic volumes due to the development of projects outside the study area in other jurisdictions. The future growth in traffic volumes has been calculated at two percent (2%) per year. Applied to the Year 2022 existing traffic volumes, this factor results in a 8% growth in existing volumes to the near-term horizon Year 2026.

6.2 Cumulative Projects Description and Location

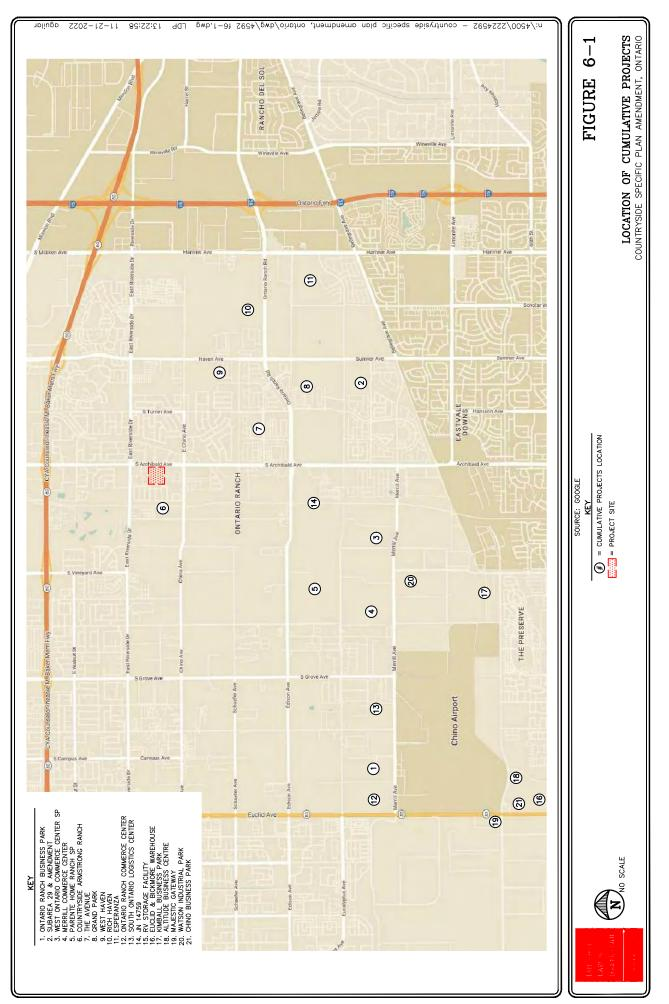
In order to make a realistic estimate of future on-street conditions prior to implementation of the proposed Project, the status of other known development projects (cumulative projects) in the vicinity of the proposed Project has been researched at the City of Ontario and the City of Chino. With this information, the potential impact of the proposed Project can be evaluated within the context of the cumulative impact of all ongoing development. Based on our research, there are fifteen (15) cumulative projects in the City of Ontario and six (6) cumulative projects in the City of Chino within the vicinity of the Project site. These twenty-one (21) planned and/or approved cumulative projects have been included as part of the cumulative background setting.

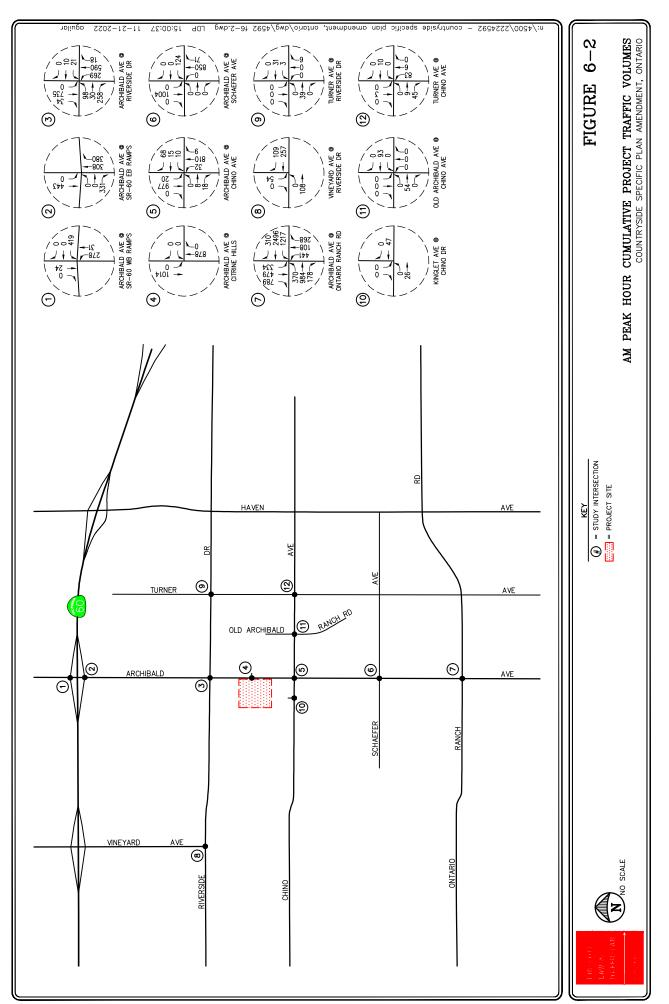
Table 6-1 provides the location and a brief description for each of the twenty-one (21) cumulative projects. **Figure 6-1** graphically illustrates the location of the cumulative projects. These cumulative projects are expected to generate vehicular traffic, which may affect the operating conditions of the key study intersections.

6.3 Cumulative Projects Trip Generation and Assignment

Table 6-2 presents the trip generation potential for all twenty-one (21) cumulative projects. As shown, the cumulative projects are forecast to generate a total of 248,305 daily trips, with 18,381 trips (10,510 inbound and 7,871 outbound) forecast during the AM peak hour and 22,614 trips (10,608 inbound and 12,006 outbound) forecast during the PM peak hour.

Distribution patterns for each of the cumulative projects were developed based on the location of the trip attractors, type of land use, the site's proximity to major traffic carriers and freeways and previously completed traffic studies. The AM and PM peak hour traffic volumes associated with the twenty-one (21) cumulative projects in Year 2026 are presented in *Figures 6-2* and *6-3*, respectively.





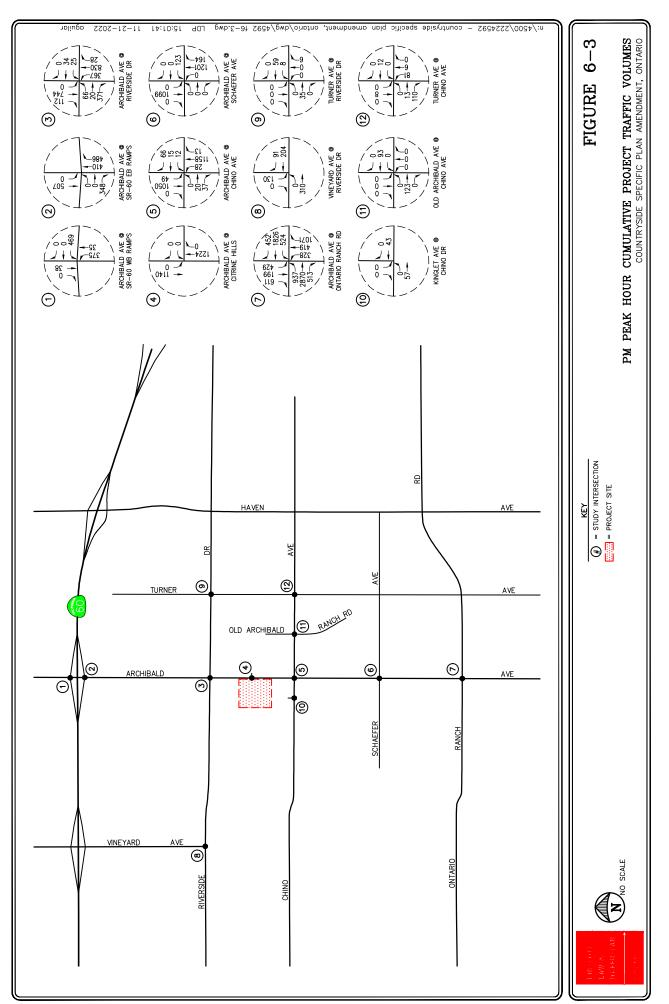


Table 6-1
Location and Description of Cumulative Projects⁴

No.	Cumulative Project	Location/Address	Description
<u>City</u>	of Ontario		
1.	Ontario Ranch Business Park	7417-7475 Eucalyptus Avenue	227,951 SF business park, 913,053 SF high- cube fulfillment center warehouse, 179,135 SF high-cube cold storage warehouse, and 320,551 SF warehouse
2.	Subarea 29 & Amendment	SWC and SEC of South Archibald Avenue at Eucalyptus Avenue	87,000 SF shopping center
3.	West Ontario Commerce Center SP	NEC of Carpenter Avenue at Merrill Avenue	1,976,535 SF high-cube warehouse and 115,760 SF business park
4.	Merrill Commerce Center	NWC of Carpenter Avenue at Merrill Avenue	7,014,000 SF high-cube fulfillment warehouse and 1,441,000 SF business park
5.	Parente Home Ranch SP	SEC of Walker Avenue at Ontario Ranch Road	270 DU single family detached, 1,872 DU condo/townhouse, 462,281 SF general office, and 194,278 SF shopping center
6.	Countryside Armstrong Ranch	SEC of Ontario Avenue at East Riverside Drive	819 DU single family detached
7.	The Avenue	NWC and NEC of South Archibald Avenue at Ontario Ranch Road	2,020 DU single family detached
8.	Grand Park	SEC of South Archibald Avenue at Ontario Ranch Road	484 DU single family detached and 843 DU multi-family attached
9.	West Haven	NEC of South Turner Avenue and Schaefer Avenue	149 DU single family detached, 654 DU multifamily housing, and 87,000 SF shopping center
10.	Rich Haven	NEC of Haven Avenue/Sumner Avenue at Edison Avenue	2,732 DU single family detached, 1,524 DU multi-family attached, 317,400 SF shopping center
11.	Esperanza	SWC of Hamner Avenue at Edison Avenue	914 DU single family detached and 496 DU multi-family attached
12.	Ontario Ranch Commerce Center	SEC of Euclid Avenue at Eucalyptus Avenue	1,447,123 SF high-cube fulfillment warehouse and 457,904 SF business park
13.	South Ontario Logistics Center	NEC of Grove Avenue at Merrill Avenue	464,820 SF business park, 3,056,266 SF fulfillment center warehouse, 611,253 SF high-cube cold storage warehouse, and 930,125 SF warehousing

Notes:

- SF = Square-feet
- DU = Dwelling units

Source: City of Ontario and City of Chino Planning Departments.

TABLE 6-1 (CONTINUED) LOCATION AND DESCRIPTION OF CUMULATIVE PROJECTS⁵

No.	Cumulative Project	Location/Address	Description
<u>City</u>	of Ontario (Continued)	•	
14.	JN 14759	SWC of Archibald Avenue at Edison Avenue/Ontario Ranch Road	804 DU single family detached, 2,046 DU multifamily housing, 58.86 acre park, and 15,000 SF shopping center
15.	RV Storage Facility	South of Schaefer Avenue, West of Campus Avenue, and East of Sultana Avenue	120,688 SF self-storage 635 RV storage spaces 1,422 sprinter van storage spaces
City	<u>of Chino</u>		
16.	Euclid & Bickmore Warehouse	NEC of Euclid Avenue at Bickmore Avenue	205,820 SF warehousing, 51,030 SF general light industrial, and 110,620 SF business park
17.	Kimball Business Park	NEC of Flight Avenue at Enterprise Way	146,550 SF business park
18.	Altitude Business Centre	SEC of Mayhew Avenue at Kimball Avenue	715,000 SF warehousing, 255,000 SF light industrial, 233,000 SF business park, and 110,000 SF self-storage
19.	Majestic Gateway	NWC of Euclid Avenue at Kimball Avenue	25,000 SF specialty retail, 13,000 SF pharmacy/drugstore with drive-thru, and 8,600 SF fast-food with drive-thru
20.	Watson Industrial Park	SEC of Flight Avenue at Merrill Avenue	3,889,900 SF high-cube warehouse
21.	Chino Business Park	SEC of Euclid Avenue at Kimball Avenue	165,500 SF general light industrial and 21,500 SF business park

Notes:

- SF = Square-feet
- DU = Dwelling units

⁵ Source: City of Ontario and City of Chino Planning Departments.

Table 6-2
CUMULATIVE PROJECTS TRAFFIC GENERATION FORECAST^{6,7}

		Daily	AN	A Peak Ho	ur	PN	M Peak Ho	ur
Cun	nulative Project Description	2-Way	In	Out	Total	In	Out	Total
1.	Ontario Ranch Business Park	10,783	1,012	220	1,232	533	965	1,498
2.	Subarea 29 & Amendment	5,287	85	51	136	133	138	271
3.	West Ontario Commerce Center SP	3,496	223	42	265	67	193	260
4.	Merrill Commerce Center	32,410	2,495	502	2,997	878	2,002	2,880
5.	Parente Home Ranch SP	26,645	939	849	1,788	1,100	1,244	2,344
6.	Countryside Armstrong Ranch	7,723	149	424	573	485	285	770
7.	The Avenue	7,619	147	419	566	479	281	760
8.	Grand Park	9,331	151	457	608	500	294	794
9.	West Haven	10,751	168	308	476	409	301	710
10.	Rich Haven	46,607	792	1,970	2,762	2,476	1,635	4,111
11.	Esperanza	11,962	214	624	838	700	412	1,112
12.	Ontario Ranch Commerce Center	16,260	1,581	339	1,920	825	1,499	2,324
13.	South Ontario Logistics Center ⁸	14,446	759	216	975	301	839	1,140
14.	JN 14759 ⁹	22,236	364	1,052	1,416	1,175	706	1,881
15.	RV Storage Facility	3,117	56	25	81	50	52	102
16.	Euclid & Bickmore Warehouse	2,152	206	38	244	59	166	225
17.	Kimball Business Park	1,823	168	30	198	47	132	179
18.	Altitude Business Centre	6,234	607	119	726	176	503	679
19.	Majestic Gateway	6,111	151	138	289	151	144	295
20.	Watson Industrial Park	2,023	87	19	106	29	88	117
21.	Chino Business Park	1,289	156	29	185	35	127	162
	nulative Projects Il Trip Generation Potential	248,305	10,510	7,871	18,381	10,608	12,006	22,614

Unless otherwise noted, Source: Trip Generation, 11th Edition, Institute of Transportation Engineers (ITE), Washington, D.C. (2021).

It should be noted that the trip generation in *Table 6-2* reflects the remaining square footage and/or dwelling units to be constructed and/or occupied in the Tracts under construction based on LLG research/reconnaissance.

⁸ Source: South Ontario Logistics Center Specific Plan Traffic Analysis, prepared by Urban Crossroads.

Source: JN 14759, prepared by Urban Crossroads.

6.4 Year 2026 Traffic Conditions

Figures 6-4 and *6-5* present the Year 2026 Without Project AM and PM peak hour cumulative traffic volumes at the twelve (12) key study intersections, respectively. Please note that the cumulative traffic volumes represent the accumulation of existing traffic, ambient growth traffic and cumulative projects traffic.

Figures 6-6 and *6-7* illustrate the Year 2026 forecast AM and PM peak hour traffic volumes with the inclusion of the trips generated by the proposed Project, respectively.

6.5 Year 2050 Traffic Conditions

Long-term (Year 2050) traffic volume forecasts for this traffic analysis were determined through utilization of The Ontario Plan 2050 (TOP 2050) Model by San Bernardino County Traffic Analysis Model (SBTAM) developed by SANBAG. The future Year 2050 traffic volumes were post-processed based on the relationship of SBTAM TOP's Year 2019 base year validation model run output to the base year ground traffic counts. The projected volume was reviewed carefully and adjustments were applied as warranted based on local conditions and professional judgment. Copies of the traffic model post-processing worksheets for Year 2050 are contained in *Appendix D*.

6.5.1 Volume Adjustment

Using the SBTAM TOP 2050, projected traffic volumes were obtained for each intersection. The first step is to obtain the approach and departure volumes from the model for each leg of the analyzed intersections. The next step is to determine the difference between the base year peak hour model volumes and the build-out peak hour model volumes. This "difference" represents the projected growth in traffic on each approach from the base year to the build-out using the SBTAM.

6.5.2 B-turn Methodology

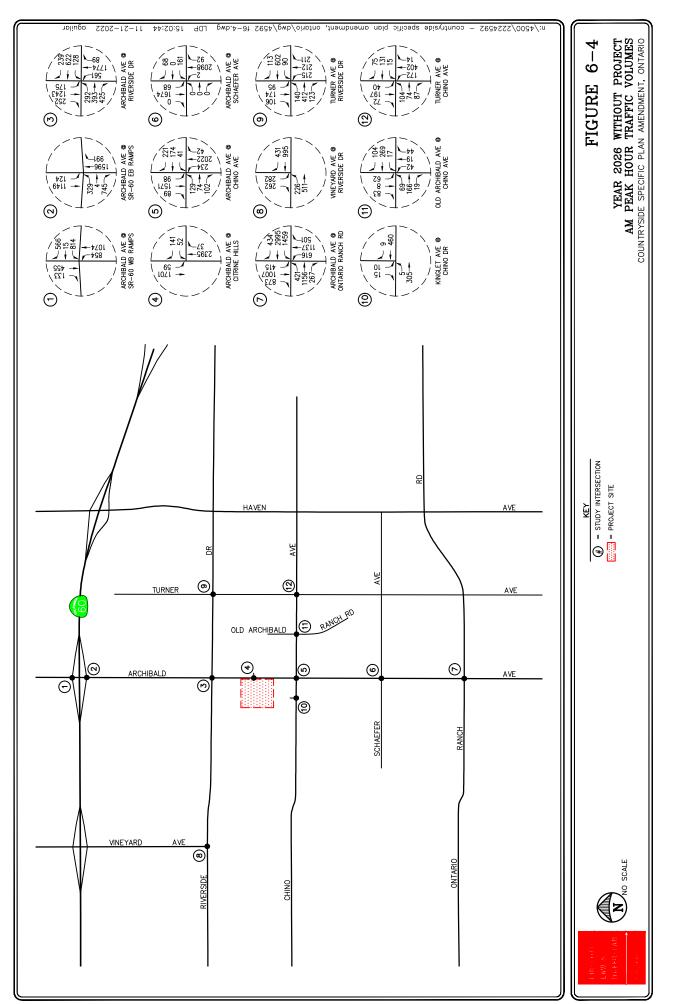
The base year turning movement counts for each intersection must be converted to approach and departure volumes for each leg of the intersection. Once the base counts are in this format, the difference between the build-out model and base model are then added to the base year counts for each corresponding approach and departure volume. This step provides the adjusted volumes that will be used to determine the build-out turning movement volumes. The next process in the forecasting of future turning volumes applies the B-turn methodology. The B-turn methodology is generally described in the "National Cooperative Highway Research Program Report (NCHRP) 255: Highway Traffic Data for Urbanized Area Project Planning and Design", Chapter 8. The B-turn method uses the base year turning percentages (from traffic counts) and proceeds through an iterative computational technique to produce a final set of future year turning volumes. The computations involve alternatively balancing the rows (approaches) and the columns (departures) of a turning movement matrix until an acceptable convergence is obtained. Future year link volumes are fixed using this method and the turning movements are adjusted to match. The results must be checked for reasonableness and manual adjustments are sometimes necessary.

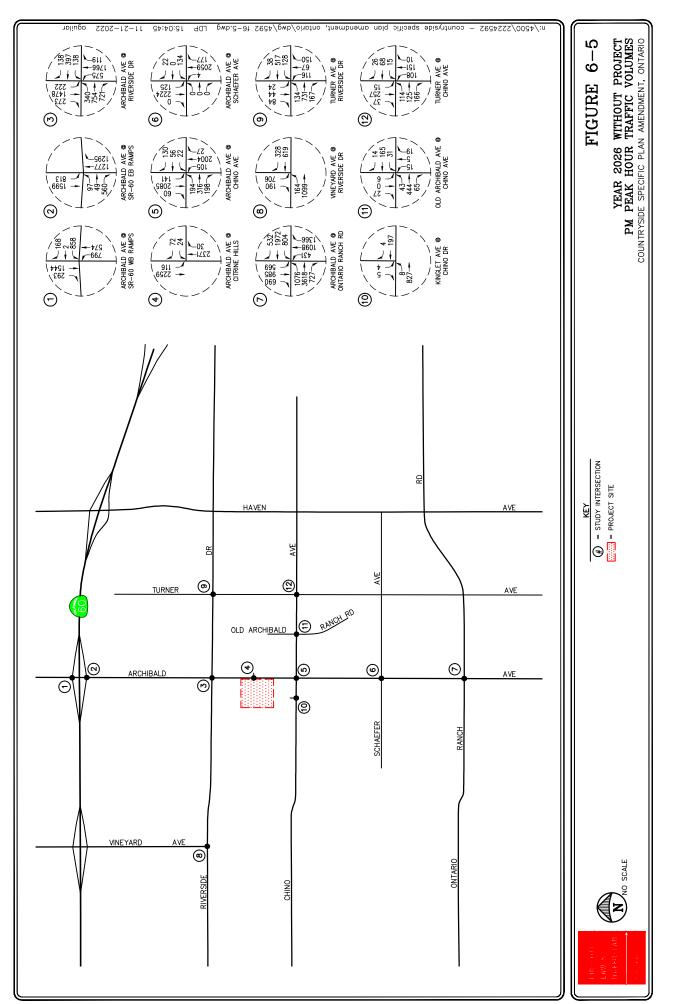
Projected volumes were carefully reviewed and adjustments were applied as warranted based on local conditions and professional engineering judgment. Please note that the post-processing methodology utilized in this report is consistent with SCAG/SANBAG requirements.

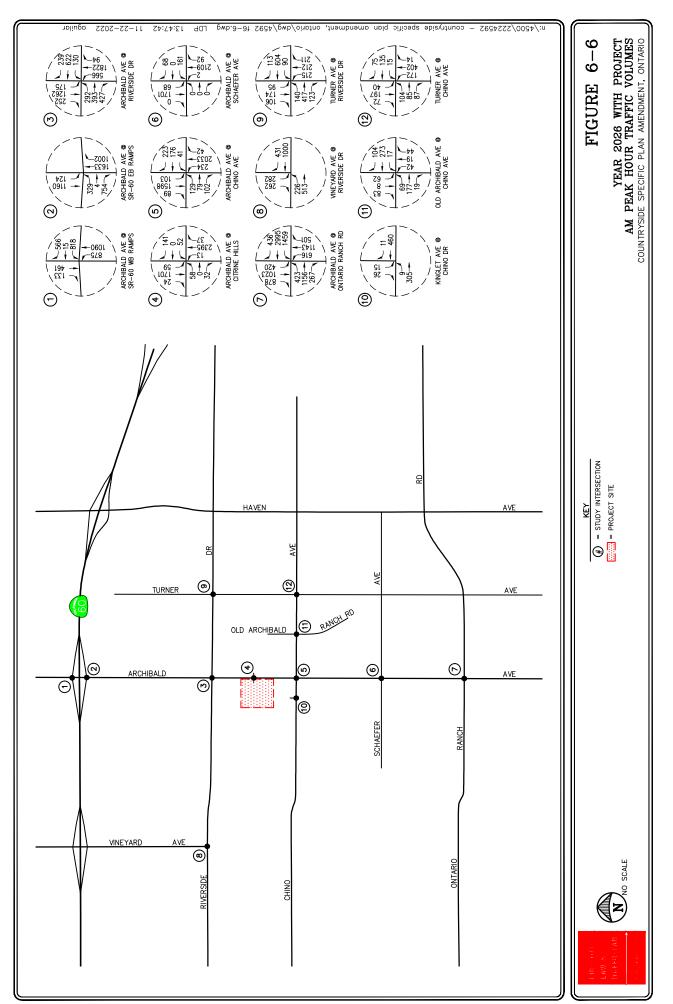
6.6 Year 2050 Traffic Volumes

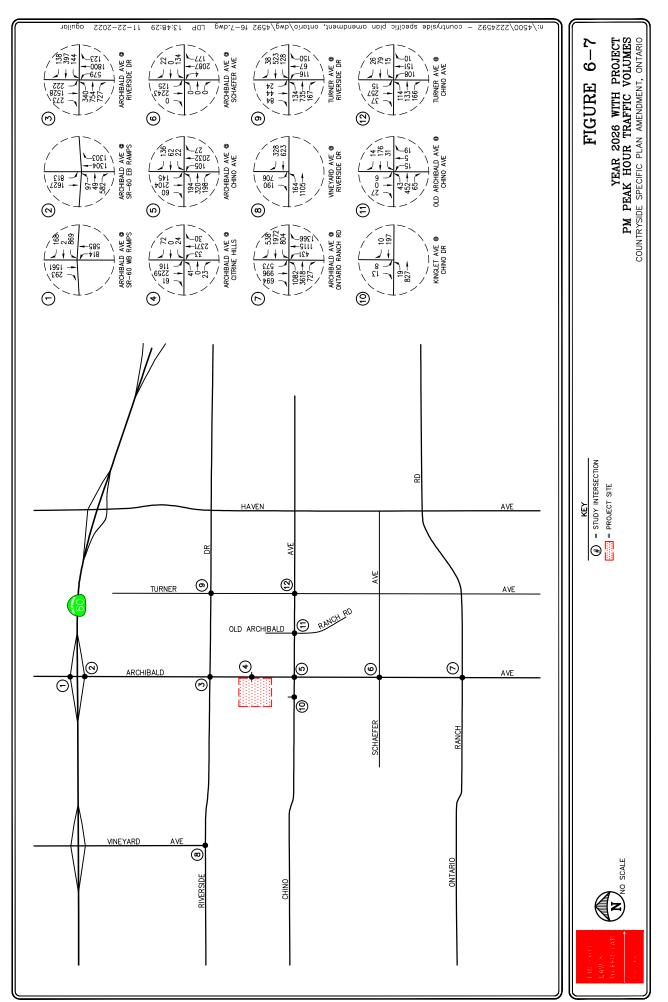
The anticipated AM and PM peak hour traffic volumes, at the key study intersections, associated with Year 2050 Without Project traffic conditions are presented in *Figures 6-8* and *6-9*, respectively.

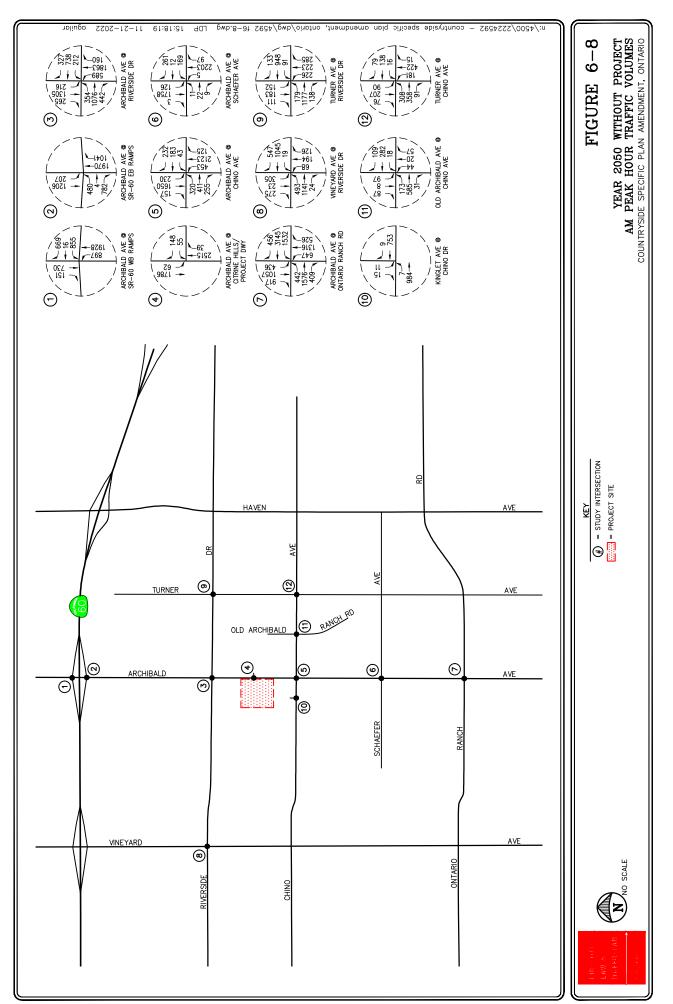
Figures 6-10 and *6-11* illustrate the Year 2050 With Project traffic conditions during the AM peak hour and PM peak hour, respectively.

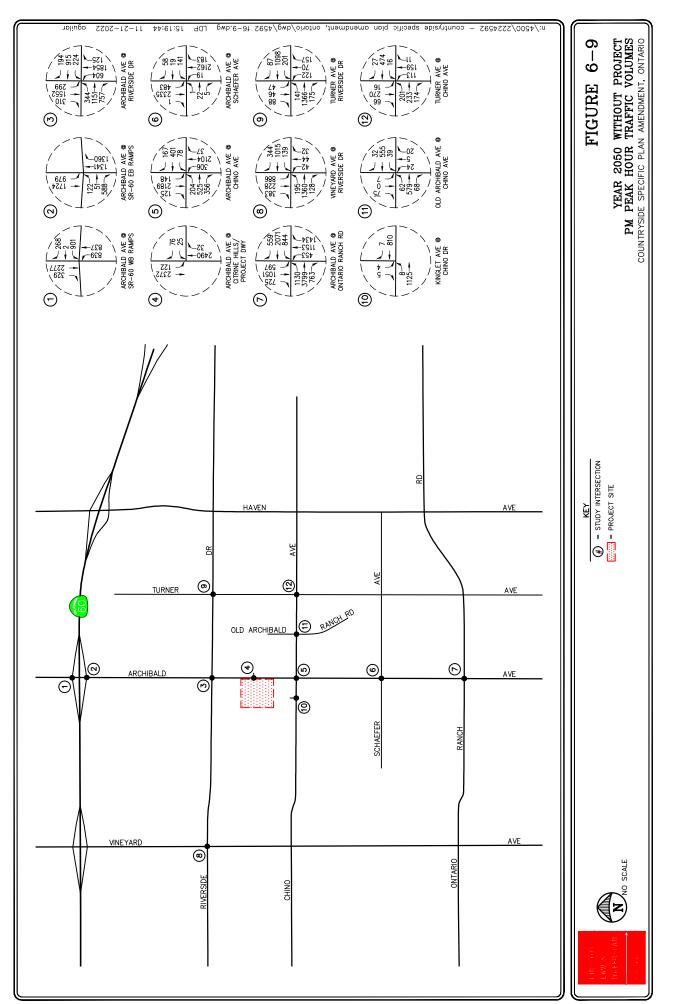


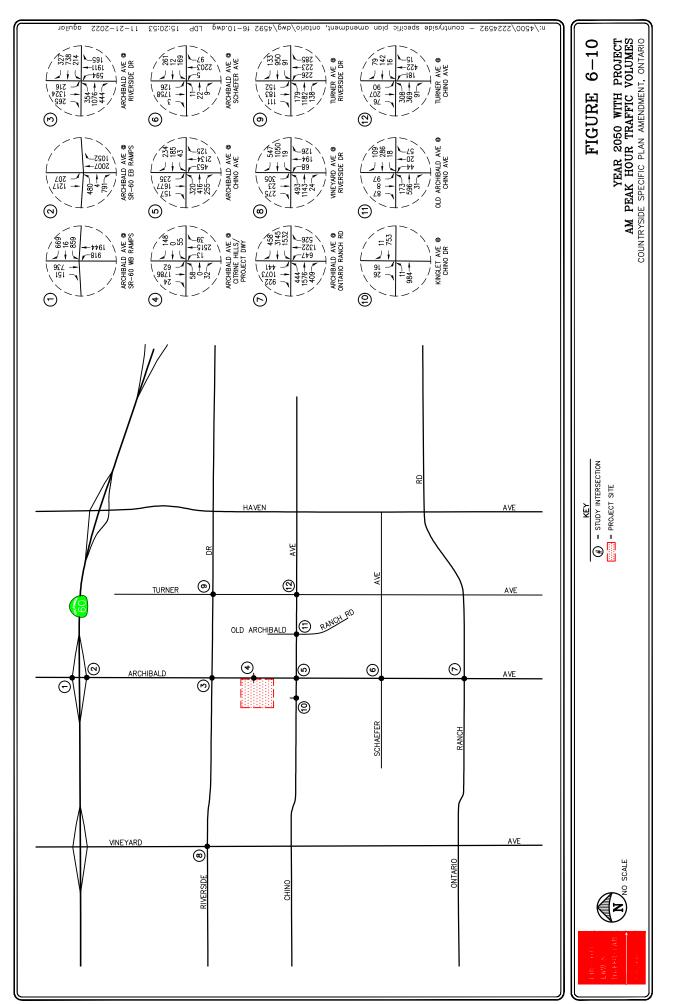


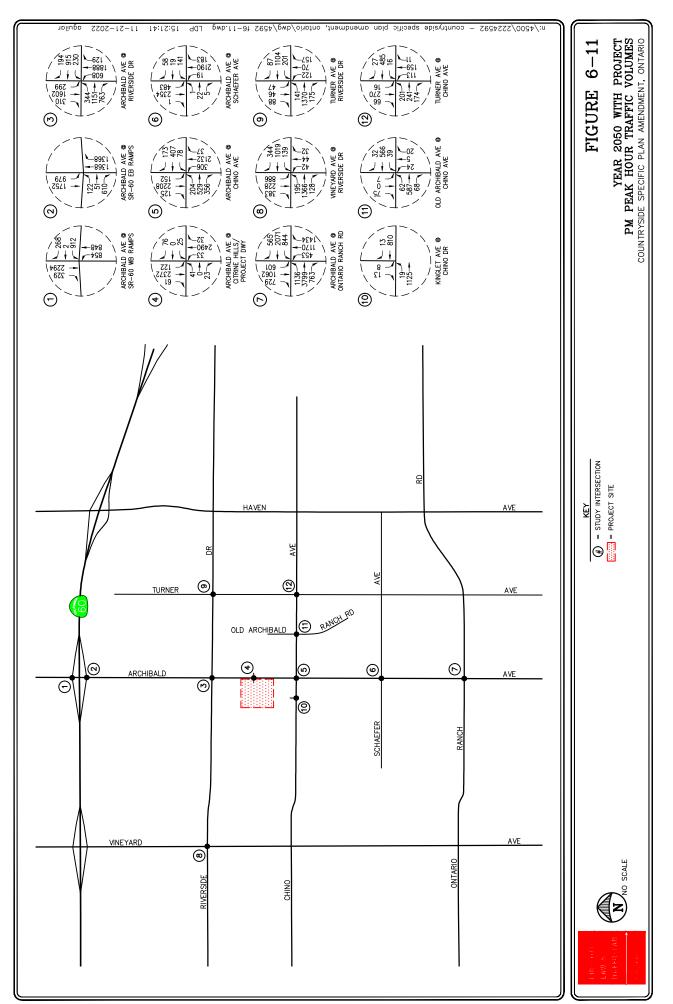












7.0 PEAK HOUR INTERSECTION CAPACITY ANALYSIS

7.1 Existing With Project Traffic Analysis

Table 7-1 summarizes the peak hour level of service results at the twelve (12) key study intersections for Existing traffic conditions. The first column (1) of HCM//LOS values in *Table 7-1* presents a summary of existing AM and PM peak hour traffic conditions (which were also presented in *Table 3-3*). The second column (2) lists Existing With Project traffic conditions. The third column (3) indicates whether the traffic associated with the Project will exceed the LOS thresholds defined in this report. The fourth column (4) indicates the anticipated LOS with planned and/or recommended improvements, if any.

7.1.1 Existing With Project Traffic Conditions

Review of columns (2) and (3) of *Table 7-1* indicates that all twelve (12) key study intersections are forecast to operate at acceptable LOS with the addition of Project generated traffic to existing traffic.

Appendix C presents the Existing With Project Delay/LOS calculations for the key study intersections for the AM peak hour and PM peak hour.

N:\4500\2224592 - Countryside Specific Plan Amendment, Ontario\Report\4592 - Countryside Specific Plan Amendment Traffic Study 11-23-22.doc

TABLE 7-1

EXISTING PEAK HOUR INTERSECTION CAPACITY ANALYSIS SUMMARY

Comparison									6	(4)	
Traffic Conditions Period Delay (s/v) LOS Delay (s/v)			SOT u		(1)	-	(2)		જે	Existing	ting
Avenue at E PPM 132.1 F Power Bands Avenue at E PPM 132.1 F PPM 132.1 C PPM 133.5 C PPM 133.5 PPM 133.3 A PPM 133.3 B PPM 133.3 A PPM 133.3 B PPM 133			numii Ləldr		T T	<u>.</u>	Exist With D	ing	Exceeds	With Project	roject
Avenue at			niM tqəəə	Time	Traffic Co	nditions	Traffic Co	nditions	LOS Thresholds	With Improvements	ovements
Archibald Avenue at D AM 23.4 C SR-60 WB Ramps D PM 18.5 B Archibald Avenue at E AM 15.9 B Archibald Avenue at E PM 47.3 D Archibald Avenue at E PM 41.9 D Archibald Avenue at E PM 42.5 E Archibald Avenue at E PM 23.5 C Chino Avenue E PM 7.3 A Archibald Avenue at E PM 7.3 A Archibald Avenue	Key 1	ntersection	V	Period	Delay (s/v)	SOT	Delay (s/v)	SOT	Yes/No	Delay (s/v)	SOT
SR-60 WB Ramps D PM 18.5 B Archibald Avenue at Archibald Avenue at Citrine Hills/Project Driveway E PM 24.8 C Archibald Avenue at Brown at Archibald Avenue at Brown at Archibald Avenue at Brown at	-	Archibald Avenue at	۵	AM	23.4	C	23.5	С	No	;	ł
Archibald Avenue at D AM 15.9 B SR-60 EB Ramps E PM 24.8 C Archibald Avenue at E PM 47.3 D Archibald Avenue at E PM 42.5 E Archibald Avenue at E PM 23.5 C Chino Avenue E PM 23.5 C Archibald Avenue at E PM 7.3 A Archibald Avenue at E PM 6.9 A Archibald Avenue E PM 37.3 D Archibald Avenue E PM 37.3 D	<u>-</u>	SR-60 WB Ramps	<u> </u>	PM	18.5	В	18.7	В	No	ŀ	ł
SR-60 EB Ramps PM 24.8 C Archibald Avenue at Citrine Hills/Project Driveway E PM 41.9 D Archibald Avenue at Bondario Banch Road E PM 42.5 E Archibald Avenue at Archibald Avenue at Archibald Avenue at Bondario Ranch Road E PM 7.3 A Archibald Avenue at Archibald Avenue at Bondario Ranch Road E PM 37.3 D	,	Archibald Avenue at	۲	AM	15.9	В	15.9	В	No	ł	1
Archibald Avenue at Archibald Avenue at Archibald Avenue at Chino Avenue E AM 47.3 D Archibald Avenue at Bondario Banch Bond E AM 7.3 A Archibald Avenue at Archibald Avenue at Archibald Avenue at Bondario Banch Bond E PM 7.3 A Archibald Avenue at Bondario Banch Bond E PM 37.3 D	٠ <u>i</u>	SR-60 EB Ramps	ב	PM	24.8	C	24.8	C	No	ŀ	ł
Riverside Drive E PM 41.9 D Archibald Avenue at Chino Avenue E PM 42.5 E Archibald Avenue at Archibald Avenue at Archibald Avenue E PM 23.5 C Archibald Avenue at Archibald Avenue E PM 7.3 A Archibald Avenue at Archibald Avenue Archi	,	Archibald Avenue at	نا	AM	47.3	D	47.8	D	No	1	ł
Archibald Avenue at Bonario Banch Boad E AM 7.3 A Archibald Avenue at Archibald Avenue at Archibald Avenue at Archibald Avenue at Bonario Banch Boad E AM 7.3 A Archibald Avenue at Bonario Banch Boad E PM 37.3 D	٠.	Riverside Drive	п	PM	41.9	О	42.3	О	No	1	ł
Citrine Hills/Project Driveway E PM 42.5 E Archibald Avenue at Archibald Avenue at Schaefer Avenue E PM 23.5 C Archibald Avenue at Archibald Avenue at Archibald Avenue at Archibald Avenue at Bondario Banch Road E PM 6.9 A Archibald Avenue at Archibald Avenue at Bondario Banch Road E PM 37.3 D	_	Archibald Avenue at	Ē	AM	132.1	<u>F</u>	11.5	\mathbf{B}^{10}	No	ŀ	ł
Archibald Avenue at Chino Avenue E AM 23.5 C Chino Avenue Archibald Avenue at Schaefer Avenue E AM 7.3 A Archibald Avenue at Archibald Avenue at Exchibald Avenue at Barch Boad E AM 37.3 D	1 .	Citrine Hills/Project Driveway	ц	PM	42.5	E	10.7	\mathbf{B}^{10}	No	-	ł
Chino Avenue E PM 28.1 C Archibald Avenue at E AM 7.3 A Schaefer Avenue E PM 6.9 A Archibald Avenue at E AM 37.3 D Ontario Banch Road E PM 35.5 D	v	Archibald Avenue at	п	AM	23.5	C	23.6	C	No	ł	ł
Archibald Avenue at E AM 7.3 A Schaefer Avenue F PM 6.9 A Archibald Avenue at E AM 37.3 D Ontario Banch Road E PM 35.5 D		Chino Avenue	ŋ	PM	28.1	С	28.5	С	No	-	ł
Schaefer Avenue Archibald Avenue at E PM 6.9 A A S7.3 D E PM 35.5 D	۷	Archibald Avenue at	П	AM	7.3	A	7.3	A	No	ŀ	ł
Archibald Avenue at E AM 37.3 D		Schaefer Avenue	1	PM	6.9	А	6.9	А	No	-	ŀ
Ontonio Ranch Road L PM 35.5 D	1	Archibald Avenue at	Ц	AM	37.3	D	37.4	Q	No	ŀ	ŀ
J	.,	Ontario Ranch Road	1	PM	35.5	D	35.6	D	No	-	1

Notes:

- s/v = seconds per vehicle (delay)
- LOS = Level of Service, please refer to Tables 3-1 and 3-2 for the LOS definitions
- **Bold Delay/LOS values** indicate adverse service levels based on the LOS standards mentioned in this report

Represents anticipated LOS with the proposed installation of a traffic signal at this intersection/Project Driveway. 10

LINSCOTT, LAW & GREENSPAN, engineers

TABLE 7-1 (CONTINUED)

EXISTING PEAK HOUR INTERSECTION CAPACITY ANALYSIS SUMMARY

		Minimum SOA əldsiqəsəs	T.	(1) Existing Traffic Conditions	ing nditions	(2) Existing With Project Traffic Conditions	ing roject nditions	(3) Exceeds LOS Thresholds	(4) Existing With Project Traffic Conditions With Improvements	fing roject onditions
Key]	Key Intersection	V	Period	Delay (s/v)	FOS	Delay (s/v)	FOS	Yes/No	Delay (s/v)	SOT
o	Vineyard Avenue at	Ē	AM	22.7	၁	22.7	С	No		;
ò	Riverside Drive	ц	PM	28.5	C	28.7	C	No	ŀ	1
_	Turner Avenue at	Ē	AM	34.8	C	34.8	C	No	1	ł
γ.	Riverside Drive	ŋ	PM	23.6	C	23.6	C	No	ŀ	ł
5	Kinglet Avenue at	Ē	AM	11.6	В	11.7	В	No	:	;
.01	Chino Avenue	ц	PM	11.0	В	10.9	В	No	ł	ł
=	Old Archibald Avenue at	Ŀ	AM	11.4	В	11.5	В	No	1	ł
i	Chino Avenue	ŋ	PM	8.7	Α	8.7	А	No	ŀ	ł
_ 5	Turner Avenue at	Ē	AM	12.9	В	12.8	В	No	ŀ	ł
12.	Chino Avenue	ı ı	PM	8.6	Α	6.6	А	No		ŀ

Notes:

- s/v = seconds per vehicle (delay)
- LOS = Level of Service, please refer to Tables 3-1 and 3-2 for the LOS definitions
- Bold Delay/LOS values indicate adverse service levels based on the LOS standards mentioned in this report

7.2 Year 2026 Traffic Analysis

Table 7-2 summarizes the weekday AM peak hour and PM peak Level of Service results at the twelve (12) key study intersections for the Year 2026. The second column (2) of *Table 7-2* lists projected cumulative traffic conditions (existing plus ambient plus cumulative projects traffic) based on existing intersection geometry, while the third column (3) presents forecast Year 2026 cumulative conditions with the addition of Project traffic. The fourth column (4) of *Table 7-2* indicates whether the traffic associated with the Project will exceed the LOS thresholds defined in this report. The fifth column (5) indicates the anticipated LOS with planned and/or recommended improvements, if any.

7.2.1 Year 2026 Without Project Traffic Conditions

Review of column (2) of *Table 7-2* indicates that six (6) of the twelve (12) key study intersections are forecast to operate adversely with the addition ambient traffic growth and related projects traffic based on the LOS standards specified in this report. The remaining key study intersections are forecast to continue to operate at LOS D or better during the weekday AM and PM peak hours with the addition of ambient traffic growth and cumulative project traffic.

Appendix E presents the Year 2026 Without Project Delay/LOS calculations for the key study intersections for the AM peak hour and PM peak hour.

7.2.2 Year 2026 With Project Traffic Conditions

Review of columns (3) and (4) of *Table 7-2* indicates that traffic associated with the proposed Project will have an effect on the LOS at five (5) of the twelve (12) intersections, thus necessitating intersection improvements based on the City's LOS standards. These intersections include Archibald Avenue at SR-60 EB Ramps (#2), Archibald Avenue at Riverside Drive (#3), Archibald Avenue at Chino Avenue (#5), Archibald Avenue at Ontario Ranch Road (#7), and Vineyard Avenue at Riverside Drive (#8).

Relative to Archibald Avenue at Citrine Hills/Project Driveway (#4), although this intersection is forecast to operate at LOS F without the Project, a five-phase traffic signal will be installed at the intersection as a project design feature which will improve the overall service levels at the intersection.

As shown in column (5) of *Table 7-2*, the implementation of planned and/or recommended improvements (detailed in *Section 9.0*) at the four (4) intersections of Archibald Avenue at SR-60 EB Ramps (#2), Archibald Avenue at Riverside Drive (#3), Archibald Avenue at Chino Avenue (#5), and Vineyard Avenue at Riverside Drive (#8) will improve the service levels to an acceptable LOS based on the City's LOS standards. The intersection of Archibald Avenue at Ontario Ranch Road (#7) is forecast to continue to operate adversely with the implementation of planned and/or recommended improvements, however, the improvements offset the Project's cumulative effects on traffic under near-term (Year 2026) traffic conditions.

Appendix E presents the Year 2026 With Project Delay/LOS calculations for the key study intersections for the AM peak hour and PM peak hour.

TABLE 7-2

YEAR 2026 PEAK HOUR INTERSECTION CAPACITY ANALYSIS SUMMARY

			_	באין בסבט באין								
		FOS W		(E)		(2)		(3)		(4)	(5) Year 2026	2026
		umini əldriq		Existing	ting	Year 2026 Without Project	2026 Project	Year 2026 With Project	2026 roject	Exceeds LOS	With Project Traffic Conditions	roject nditions
		 [933)	Time	Traffic Conditions	onditions	Traffic Conditions	onditions	Traffic Conditions	onditions	Thresholds	with Improvements	vements
Key	Key Intersection	V	Period	Delay (s/v)	SOT	Delay (s/v)	SOT	Delay (s/v)	SOT	Yes/No	Delay (s/v)	ros
-	Archibald Avenue at	۵	AM	23.4	C	29.3	C	30.5	C	No	:	-
<u>-</u>	SR-60 WB Ramps	<u>-</u>	PM	18.5	В	37.9	D	40.7	D	No	ł	1
·	Archibald Avenue at		AM	15.9	В	30.6	C	31.5	C	No	18.7	В
٠ <u>;</u>	SR-60 EB Ramps	٦	PM	24.8	C	99.4	Έ.	101.1	Ŧ	Yes	22.1	C
,	Archibald Avenue at	Ė	AM	47.3	D	119.5	Έ.	123.0	Ŧ	Yes	46.3	D
i.	Riverside Drive	ц 	PM	41.9	D	175.2	<u> </u>	182.6	Ŧ	Yes	57.8	Э
_	Archibald Avenue at	Ė	AM	132.1	H	=,	H	14.4	В	No	ł	1
1 .	Citrine Hills/Project Driveway	ŋ	PM	42.5	Э	=,	Ξ.	16.0	\mathbf{B}^{12}	No	ł	ł
ų	Archibald Avenue at	Ē	AM	23.5	C	43.0	D	46.0	D ¹²	No	31.9	C
ં	Chino Avenue	J	PM	28.1	С	88.3	H	92.4	F	Yes	54.9	D
4	Archibald Avenue at	þ	AM	7.3	А	11.7	В	11.8	В	No	ł	ŀ
	Schaefer Avenue	<u>п</u>	PM	6.9	А	14.6	В	14.8	В	No	ł	-
r	Archibald Avenue at	Ĺ	AM	37.3	D	827.3	Ξ.	827.9	Ŧ	Yes	302.1	H
· 	Ontario Ranch Road	ŋ	PM	35.5	D	784.8	Έ.	785.8	Ħ	Yes	298.8	Ŧ

Notes:

- s/v = seconds per vehicle (delay)
- LOS = Level of Service, please refer to Tables 3-1 and 3-2 for the LOS definitions
- Bold Delay/LOS values indicate adverse service levels based on the LOS standards mentioned in this report

Represents anticipated LOS with the proposed installation of a traffic signal at this intersection/Project Driveway.

N:4500/2224592 - Countryside Specific Plan Amendment, Ontario/Report/4592 - Countryside Specific Plan Amendment Traffic Study 11-23-22. doc

LINSCOTT, LAW & GREENSPAN, engineers

The intersection delay (sec/veh) calculated exceeded the capabilities of HCM 6th Edition, therefore only the adverse LOS F condition was reported. 12

TABLE 7-2 (CONTINUED)

YEAR 2026 PEAK HOUR INTERSECTION CAPACITY ANALYSIS SUMMARY

				. =; = < = < = :								
		SO7 u		(f)	_	(2)	_	(ε)	((4)	(5) Year 2026	1026
		numini Ləldrəc		Existing	ing	Year 2026 Without Project	2026 Project	Year 2026 With Project	2026 roject	Exceeds	With Project Traffic Conditions	roject nditions
		Həəər M	Time	Traffic Conditions	nditions	Traffic Conditions	nditions	Traffic Conditions	onditions	Thresholds	with Improvements	vements
Key l	Key Intersection	V	Period	Delay (s/v)	ros	Delay (s/v)	LOS	Delay (s/v)	LOS	Yes/No	Delay (s/v)	ros
٥	Vineyard Avenue at	þ	AM	22.7	C	27.7	С	27.8	C	oN	25.4	C
ó	Riverside Drive	ц	PM	28.5	C	82.7	F	82.9	F	Yes	34.4	C
_	Turner Avenue at	Ĺ	AM	34.8	C	31.3	C	31.3	C	No	ŀ	1
٧.	Riverside Drive	ŋ	PM	23.6	C	24.3	С	24.3	C	No	ŀ	1
5	Kinglet Avenue at	Ē	AM	11.6	В	11.9	В	12.0	В	No	ŀ	1
	Chino Avenue	ij	PM	11.0	В	11.3	В	11.2	В	No	ŀ	ŀ
=	Old Archibald Avenue at	ū	AM	11.4	В	10.4	В	10.5	В	No	ł	ŀ
11.	Chino Avenue	ŋ	PM	8.7	А	6.7	A	8.6	А	No	ŀ	!
	Turner Avenue at	ם	AM	12.9	В	11.9	В	11.9	В	No	ŀ	ł
77	Chino Avenue	1	PM	8.6	A	10.9	В	10.9	В	No	ŀ	ŀ

Notes:

- s/v = seconds per vehicle (delay)
- LOS = Level of Service, please refer to Tables 3-1 and 3-2 for the LOS definitions
- Bold Delay/LOS values indicate adverse service levels based on the LOS standards mentioned in this report

N:4500/2224592 - Countryside Specific Plan Amendment, Ontario/Report/4592 - Countryside Specific Plan Amendment Traffic Study 11-23-22.doc

7.3 Year 2050 Traffic Analysis

Table 7-3 summarizes the weekday AM peak hour and PM peak Level of Service results at the twelve (12) key study intersections for the Year 2050 scenario. The structure of this table is similar to that of *Table 7-2*. The second column (2) lists forecast Year 2050 traffic conditions based on existing intersection geometry and/or planned improvements/traffic control, but without any traffic generated from the proposed Project. The third column (3) presents forecast Year 2050 traffic conditions with the addition of traffic generated by the Project. The fourth column (4) indicates whether the traffic associated with the Project will exceed the LOS thresholds previously mentioned. The fifth column (5) indicates the anticipated level of service with recommended improvements to accommodate long-term (Year 2050) traffic volumes.

7.3.1 Year 2050 Without Project Traffic Conditions

Review of column (2) of *Table 7-3* indicates that six (6) of the twelve (12) key study intersections are forecast to operate adversely under Year 2050 Without Project traffic conditions based on the LOS standards specified in this report. The remaining key study intersections are forecast to continue to operate at LOS D or better during the weekday AM and PM peak hours under Year 2050 Without Project traffic conditions. *Appendix F* presents the Year 2050 Without Project Delay/LOS calculations for the key study intersections for the AM peak hour and PM peak hour.

7.3.2 Year 2050 With Project Traffic Conditions

Review of columns (3) and (4) of *Table 7-3* indicates that traffic associated with the proposed Project will have an effect on the LOS at five (5) of the twelve (12) intersections, thus necessitating intersection improvements based on the City's LOS standards. These intersections include Archibald Avenue at SR-60 EB Ramps (#2), Archibald Avenue at Riverside Drive (#3), Archibald Avenue at Chino Avenue (#5), Archibald Avenue at Ontario Ranch Road (#7), and Vineyard Avenue at Riverside Drive (#8).

Relative to Archibald Avenue at Citrine Hills/Project Driveway (#4), although this intersection is forecast to operate at LOS F without the Project, a five-phase traffic signal will be installed at the intersection as a project design feature which will improve the overall service levels at the intersection.

As shown in column (5) of *Table 7-3*, the implementation of planned and/or recommended improvements (detailed in *Section 9.0*) at the four (4) intersections of Archibald Avenue at SR-60 EB Ramps (#2), Archibald Avenue at Riverside Drive (#3), Archibald Avenue at Chino Avenue (#5), and Vineyard Avenue at Riverside Drive (#8) will improve the service levels to an acceptable LOS based on the City's LOS standards. The intersection of Archibald Avenue at Ontario Ranch Road (#7) is forecast to continue to operate adversely with the implementation of planned and/or recommended improvements, however, the improvements offset the Project's cumulative effects on traffic under long-term (Year 2050) traffic conditions.

Appendix F presents the Year 2050 With Project Delay/LOS calculations for the key study intersections for the AM peak hour and PM peak hour.

TABLE 7-3

YEAR 2050 PEAK HOUR INTERSECTION CAPACITY ANALYSIS SUMMARY

		SOT		Ξ	_	(2)	•	(3)		(4)	(5) Year 2050	020
		numiniM I əldriqə:		Existing Traffic Conditions	ing	Year 2050 Without Project	2050 Project	Year 2050 With Project	2050 roject	Exceeds LOS	With Project Traffic Conditions	oject nditions
Key]	Key Intersection	99¥	Time Period	Delay (s/v)	FOS	Delay (s/v)	SOT	Delay (s/v)	SOT	Yes/No	Delay (s/v)	SOT
	Archibald Avenue at	(AM	23.4	C	29.5	C	29.8	C	No	1	1
<u>:</u>	SR-60 WB Ramps	a	PM	18.5	В	45.0	D	46.5	D	No	ł	1
,	Archibald Avenue at	۲	AM	15.9	В	35.7	D	36.5	S	No	20.4	C
7	SR-60 EB Ramps	a a	PM	24.8	C	108.3	Ŧ	110.7	ĹŦ,	Yes	23.7	C
,	Archibald Avenue at	Ŀ	AM	47.3	D	168.1	Ŧ	171.9	Έ.	Yes	58.0	Э
	Riverside Drive	п	PM	41.9	D	257.2	Ŧ	266.2	<u> </u>	Yes	70.1	Э
	Archibald Avenue at	ŗ	AM	132.1	Œ	-13	H	14.2	\mathbf{B}^{14}	No	1	1
1 .	Citrine Hills/Project Driveway	ц	PM	42.5	Э	13	Ŧ	15.6	\mathbf{B}^{14}	No	;	ł
ų	Archibald Avenue at	Ė	AM	23.5	C	140.5	H	144.7	Ŀ	Yes	71.7	Е
·	Chino Avenue	ŋ	PM	28.1	C	198.3	H	201.2	H	Yes	76.2	Ε
9	Archibald Avenue at	þ	AM	7.3	A	17.1	В	17.2	В	No	<u></u>	ł
i	Schaefer Avenue	ц	PM	6.9	Α	28.7	C	29.1	C	No	-	ŀ
ľ	Archibald Avenue at	ņ	AM	37.3	D	793.9	Ŧ	794.7	<u> </u>	Yes	286.3	H
٠,	Ontario Ranch Road	Ŋ	PM	35.5	D	783.2	F	783.2	F	Yes	293.6	F

Notes:

s/v = seconds per vehicle (delay)

■ LOS = Level of Service, please refer to *Tables 3-1* and *3-2* for the LOS definitions

Bold Delay/LOS values indicate adverse service levels based on the LOS standards mentioned in this report

Represents anticipated LOS with the proposed installation of a traffic signal at this intersection/Project Driveway. 14

N:4500/2224592 - Countryside Specific Plan Amendment, Ontario\Report\4592 - Countryside Specific Plan Amendment Traffic Study 11-23-22.doc

13

The intersection delay (sec/veh) calculated exceeded the capabilities of HCM 6th Edition, therefore only the adverse LOS F condition was reported.

TABLE 7-3 (CONTINUED)

YEAR 2050 PEAK HOUR INTERSECTION CAPACITY ANALYSIS SUMMARY

			LEAR	AUSU LEAN II	JOOR IN ERS	LEAR 2000 FEAR TIOUR INTERSECTION CAPACITY ANALTSIS SUMMARY	IL T ANALTO	O COMMART				
				(1)		(2))	(3))	(4)	(5) Year 2050 With Project	050
		miniM destqəcə	Time	Existing Traffic Conditions	ting mditions	Without Project Traffic Conditions	Project inditions	With Project Traffic Conditions	roject nditions	Exceeds LOS Thresholds	Traffic Conditions with Improvements	nditions vements
Key	Key Intersection	V	Period	Delay (s/v)	SOT	Delay (s/v)	SOT	Delay (s/v)	SOT	Yes/No	Delay (s/v)	SOT
c	Vineyard Avenue at	Ĺ	AM	22.7	Э	158.4	F	159.3	F	Yes	70.3	Э
×	Riverside Drive	ц	PM	28.5	C	320.6	Ŧ	322.0	Ţ	Yes	62.4	Э
	Turner Avenue at	Ľ	AM	34.8	C	35.1	D	35.2	D	No	ŀ	1
	Riverside Drive	ц	PM	23.6	C	29.5	C	29.8	C	No	ł	1
5	Kinglet Avenue at	Ē	AM	11.6	В	20.8	C	21.2	C	No	ŀ	1
	Chino Avenue		PM	11.0	В	22.8	C	22.5	C	No	ŀ	ŀ
=	Old Archibald Avenue at	Ĺ	AM	11.4	В	15.5	C	15.7	C	No	ł	1
: —	Chino Avenue		PM	8.7	А	14.0	В	14.2	В	No	ŀ	1
5	Turner Avenue at	Ľ	AM	12.9	В	15.3	C	15.3	C	No	ŀ	1
	Chino Avenue	ŋ	PM	8.6	А	14.6	В	14.8	В	No	ŀ	1

Notes:

- s/v = seconds per vehicle (delay)
- LOS = Level of Service, please refer to *Tables 3-1* and 3-2 for the LOS definitions
- Bold Delay/LOS values indicate adverse service levels based on the LOS standards mentioned in this report

8.0 Intersection Queuing Analysis

8.1 Caltrans Off-Ramp Queueing Analysis

The Caltrans Interim Land Development and Intergovernmental Review (LDIGR) Safety Review Practitioners Guidance, dated July 2020, provides direction on a simplified safety analysis approach that reduces the risk to all road users and that focuses on multi-modal conflict analysis as well as access management issues. District traffic safety staff are encouraged to consider the proposed Project's potential influence on safety on state roadways, including the following factors:

- Increased presence of pedestrians and bicyclists
- Degradation of the walking and bicycling environment and experience
- New pedestrian and bicyclist connection desires
- Multimodal conflict points, especially at intersections and project access locations
- Change in traffic mix such as an increase in bicyclists or pedestrians where features such as shoulders or sidewalks may not exist or are inconsistent with facility design (sidewalks, bike and multi-user paths, multimodal roadways, etc.)
- Increased vehicular speeds
- Transition between free flow and metered flow
- Increased traffic volumes
- Queuing at off-ramps resulting in slow or stopped traffic on the mainline or speed differentials between adjacent lanes
- Queuing exceeding turn pocket length that impedes through-traffic

The proposed Project does not take direct access from a State facility; however, an evaluation of the Project's potential impacts on queuing at Caltrans intersections was prepared in order to determine if the Project would cause, or contribute towards, slowing or stopped traffic on freeway mainline travel lanes, off-ramps, and State highway lanes that could result in unsafe speed differentials between adjacent lanes.

As such, a Caltrans queueing analysis was conducted for the freeway off-ramps at the intersections of Archibald Avenue at SR-60 WB Ramps (#1) and Archibald Avenue at SR-60 EB Ramps (#2) using the Highway Capacity Manual (HCM) 95th percentile queue methodology for signalized intersections. The queuing analysis was based on the forecast weekday AM and PM intersection turning movement volumes utilized in the level of service analyses. The existing lane configurations and storage lengths were determined based on a review of aerial maps of the subject intersections obtained from Google Earth and on field reviews conducted by LLG Engineers. An average vehicle length of 25 feet is assumed for purposes of this analysis.

8.1.1 Existing with Project Caltrans Queueing Analysis

Table 8-1 presents the queueing analyses results for the two (2) Caltrans study intersections. Column (1) presents the queuing results for existing AM and PM peak hour traffic conditions. Column (2) presents the results for Existing With Project traffic conditions. Column (3) presents the anticipated queueing results for with planned and/or recommended improvements, if any.

Review of columns (1) and (2) of *Table 8-1* indicates that the two (2) study intersections have queues that are adequately accommodated by the existing storage provided for Existing With Project traffic conditions. *Appendix C* presents the Existing and Existing With Project queueing calculations for the key study intersections for the AM peak hour and PM peak hour.

8.1.2 Year 2026 Caltrans Queueing Analysis

Table 8-2 presents the queueing analyses results for the two (2) Caltrans study intersections. Column (1) presents the queuing results for Year 2026 AM and PM peak hour traffic conditions. Column (2) presents the results for Year 2026 With Project traffic conditions. Column (3) presents the anticipated queueing results for with planned and/or recommended improvements, if any.

Review of columns (1) and (2) of *Table 8-2* indicates that the two (2) study intersections have queues that are adequately accommodated by the existing storage provided for Year 2026 With Project traffic conditions. *Appendix E* presents the Year 2026 Without Project and Year 2026 With Project calculations for the key study intersections for the AM peak hour and PM peak hour.

8.1.3 Year 2050 Caltrans Queueing Analysis

Table 8-3 presents the queueing analyses results for the two (2) Caltrans study intersections. Column (1) presents the queuing results for Year 2050 AM and PM peak hour traffic conditions. Column (2) presents the results for Year 2050 With Project traffic conditions. Column (3) presents the anticipated queueing results for with planned and/or recommended improvements, if any.

Review of columns (1) and (2) of *Table 8-3* indicates that the two (2) study intersections have queues that are adequately accommodated by the existing storage provided for Year 2050 With Project traffic conditions. *Appendix F* presents the Year 2050 Without Project and Year 2050 With Project calculations for the key study intersections for the AM peak hour and PM peak hour.

TABLE 8-1
EXISTING PEAK HOUR CALTRANS OFF-RAMP QUEUING ANALYSIS

			(1) Existing Traffic Conditions) ting anditions			(2) Existing with Project Traffic Conditions	?) ith Project onditions		Existing	(3) y with Project Traffic C with Improvements	(3) Existing with Project Traffic Conditions with Improvements	suo
		AM Peak Hour	Hour	PM Peak Hour	Hour	AM Peak Hour	Hour	PM Peak Hour	Hour	AM Peak Hour	Hour	PM Peak Hour	Hour
Key Intersections	Storage Provided (feet)	Max. Queue/ Min. Storage Required	Adequate Storage (Yes/No)	Max. Queue/ Min. Storage Required	Adequate Storage (Yes/No	Max. Queue/ Min. Storage Required	Adequate Storage (Yes/No)	Max. Queue/ Min. Storage Required	Adequate Storage (Yes/No)	Max. Queue/ Min. Storage Required	Adequate Storage (Yes/No)	Max. Queue/ Min. Storage Required	Adequate Storage (Yes/No)
1. Archibald Avenue at													
SR-60 WB Ramps													
Westbound Left -Turn	360	295	Yes	961	Yes	297	Yes	861	Yes	1	1	ı	ı
Westbound Left/Through/Right	1,325	295	Yes	961	Yes	297	Yes	198	Yes	1	:	:	1
Eastbound Right-Turn	360	284	Yes	160	Yes	286	Yes	157	Yes	1	:	:	ı
2. Archibald Avenue at													
SR-60 EB Ramps													
Eastbound Left -Turn	325	236	Yes	125	Yes	238	Yes	117	Yes	ı	1	:	ı
Eastbound Left/Through/Right	1,265	221	Yes	188	Yes	222	Yes	198	Yes	1	:	:	ı
Eastbound Right-Turn	325	212	Yes	169	Yes	214	Yes	178	Yes	1	1	;	ŀ

				(1)				(2)				(3)		
				Year 2026 without Project Traffic Conditions	r 2026 without Project Traffic Conditions			Year 2026 with Project Traffic Conditions	vith Project onditions		Year 202	26 with Project Traffic With Improvements	Year 2026 with Project Traffic Conditions With Improvements	ions
			AM Peak Hour	Hour	PM Peak Hour	Hour	AM Peak Hour	Hour	PM Peak Hour	Hour	AM Peak Hour	Hour	PM Peak Hour	Hour
Key Intersections		Storage Provided (feet)	Max. Queue/ Min. Storage Required	Adequate Storage (Yes/No)	Max. Queue/ Min. Storage Required	Adequate Storage (Yes/No	Max. Queue/ Min. Storage Required	Adequate Storage (Yes/No)	Max. Queue/ Min. Storage Required	Adequate Storage (Yes/No)	Max. Queue/ Min. Storage Required	Adequate Storage (Yes/No)	Max. Queue/ Min. Storage Required	Adequate Storage (Yes/No)
 Archibald Avenue at 														
SR-60 WB Ramps														
	Westbound Left -Turn	360	441	Yes ¹⁵	301	Yes	463	Yes ¹⁵	330	Yes	1	:	1	1
Westboun	Westbound Left/Through/Right	1,325	441	Yes	539	Yes	463	Yes	591	Yes	1	:	1	1
, , , , , , , , , , , , , , , , , , ,	Eastbound Right-Turn	360	411	Yes ¹⁵	144	Yes	432	Yes ¹⁵	159	Yes		:	1	1
2. Archibald Avenue at														
SR-60 EB Ramps														
	Eastbound Left -Turn	325	406	Yes ¹⁵	129	Yes	406	Yes ¹⁵	127	Yes	1	1	ı	ŀ
Eastboun	Eastbound Left/Through/Right	1,265	557	Yes	720	Yes	578	Yes	725	Yes	!	:	ı	ı
7	Eastbound Right-Turn	325	444	Yes ¹⁵	635	Yes^{15}	451	Yes^{15}	640	Yes^{15}	-			

15 Although the anticipated queue exceeds the striped storage, the spillover queue can be accommodated within the off-ramp.

			(1) Year 2050 without Project Traffic Conditions	(1) r 2050 without Project Traffic Conditions			(2) Year 2050 with Project Traffic Conditions) ith Project anditions		Year 209	(3) (0 with Project Traffic (With Improvements	(3) Year 2050 with Project Traffic Conditions With Improvements	ions
		AM Peak Hour	Hour	PM Peak Hour	Hour	AM Peak Hour	Hour	PM Peak Hour	Hour	AM Peak Hour	Hour	PM Peak Hour	Hour
Key Intersections	Storage Provided (feet)	Max. Queue/ Min. Storage Required	Adequate Storage (Yes/No)	Max. Queue/ Min. Storage Required	Adequate Storage (Yes/No	Max. Queue/ Min. Storage Required	Adequate Storage (Yes/No)	Max. Queue/ Min. Storage Required	Adequate Storage (Yes/No)	Max. Queue/ Min. Storage Required	Adequate Storage (Yes/No)	Max. Queue/ Min. Storage Required	Adequate Storage (Yes/No)
1. Archibald Avenue at													
SR-60 WB Ramps													
Westbound Left -Turn	360	509	Yes^{16}	425	Yes^{16}	496	Yes16	431	Yes ¹⁶		:	1	ı
Westbound Left/Through/Right	1,325	509	Yes	989	Yes	496	Yes	712	Yes		:	1	ı
Eastbound Right-Turn	360	479	Yes^{16}	276	Yes	465	Yes16	276	Yes	1	1	ŀ	ŀ
2. Archibald Avenue at													
SR-60 EB Ramps													
Eastbound Left -Turn	325	612	Yes16	164	Yes	623	Yes16	164	Yes	:		1	1
Eastbound Left/Through/Right	1,265	612	Yes	738	Yes	623	Yes	793	Yes	:	1	1	ı
Eastbound Right-Turn	325	563	Yes16	859	Yes^{16}	572	Yes^{16}	714	Yes^{16}	1	1	ı	1

16 Although the anticipated queue exceeds the striped storage, the spillover queue can be accommodated within the off-ramp.

8.2 City of Ontario Turn Pocket Queueing Analysis

A vehicle queueing analysis was conducted at each signalized study intersection in addition to the intersection level of service analyses. The queueing analysis was prepared for the left-turn and right-turn pockets at each signalized intersection and was based on the Highway Capacity Manual (HCM) 95th percentile queue methodology for signalized intersections.

The queuing analysis was based on the forecast weekday AM and PM intersection turning movement volumes utilized in the level of service analyses. The existing lane configurations and storage lengths were determined based on a review of aerial maps of the subject intersections obtained from Google Earth and on field reviews conducted by LLG Engineers. An average vehicle length of 25 feet is assumed for purposes of this analysis.

8.2.1 Existing with Project Turn Pocket Queueing Analysis

Table 8-4 presents the queueing analyses results for the nine (9) signalized study intersections. Column (1) presents the queuing results for existing AM and PM peak hour traffic conditions. Column (2) presents the results for Existing With Project traffic conditions. Column (3) presents the anticipated queueing results for with planned and/or recommended improvements, if any.

Review of columns (1) and (2) of *Table 8-4* indicates that five (5) out of the nine (9) signalized study intersections have queues which exceed the provided storage for Existing With Project traffic conditions. However, for all of the deficient approaches/intersections, the proposed Project either does not contribute to or adds less than one (1) vehicle to the queue, and therefore it has been concluded that improvements related to queueing are not required for Existing With Project traffic conditions.

Appendix C presents the Existing and Existing With Project queueing calculations for the key study intersections for the AM peak hour and PM peak hour.

8.2.2 Year 2026 Turn Pocket Queueing Analysis

Table 8-5 presents the queueing analyses results for the nine (9) signalized study intersections. Column (1) presents the queuing results for Year 2026 AM and PM peak hour traffic conditions. Column (2) presents the results for Year 2026 With Project traffic conditions. Column (3) presents the anticipated queueing results for with planned and/or recommended improvements, if any.

Review of columns (1) and (2) of *Table 8-5* indicates that seven (7) out of the nine (9) signalized study intersections have queues which exceed the provided storage for Year 2026 With Project traffic conditions. However, for a number of deficient approaches, the proposed Project either does not contribute to or adds less than one (1) vehicle to the queue, and therefore it has been concluded that improvements are not required for those approaches. As such, the following four (4) intersections/approaches require improvements related to queuing:

- No. 1: Archibald Avenue at SR-60 WB Ramps
 - Northbound Left-Turn
- No. 2: Archibald Avenue at SR-60 EB Ramps
 - Northbound Right-Turn
- No. 3: Archibald Avenue at Riverside Drive
 - Northbound Left-Turn
 - Westbound Left-Turn
- No. 7: Archibald Avenue at Schaefer Avenue
 - Southbound Left-Turn
 - Southbound Right-Turn
 - Eastbound Left-Turn
 - Westbound Right-Turn

Review of column (3) of *Table 8-5* indicates that the implementation of planned and/or recommended improvements (detailed in *Section 9.0*) at the intersections of Archibald Avenue at SR-60 EB Ramps (#2), Archibald Avenue at Riverside Drive (#3), and Archibald Avenue at Ontario Ranch Road (#7) will offset the Project's cumulative effects and help improve the queues under near-term (Year 2026) traffic conditions.

The deficient queues for the northbound left-turn at Archibald Avenue at SR-60 WB Ramps (#1) is considered unavoidable since lengthening the turn pocket is considered infeasible. As such, improvements at this location are not recommended.

It should be noted that although the intersections of Archibald Avenue at Chino Avenue (#5), and Vineyard Avenue at Riverside Drive (#8) does not require improvements related to queueing, the implementation of planned and/or recommended improvements at the intersection will help improve the queues at the intersections.

Appendix E presents the Year 2026 Without Project and Year 2026 With Project calculations for the key study intersections for the AM peak hour and PM peak hour.

8.2.3 Year 2050 Turn Pocket Queueing Analysis

Table 8-6 presents the queueing analyses results for the nine (9) signalized study intersections. Column (1) presents the queuing results for Year 2050 AM and PM peak hour traffic conditions. Column (2) presents the results for Year 2050 With Project traffic conditions. Column (3) presents the anticipated queueing results for with planned and/or recommended improvements, if any.

Review of columns (1) and (2) of *Table 8-6* indicates that eight (8) out of the nine (9) signalized study intersections have queues which exceed the provided storage for Year 2050 With Project traffic conditions. However, for a number of deficient approaches, the proposed Project either does not contribute to or adds less than one (1) vehicle to the queue, and therefore it has been concluded that improvements are not required for those approaches. As such, the following five (5) intersections/approaches require improvements related to queuing:

- No. 1: Archibald Avenue at SR-60 WB Ramps
 - Northbound Left-Turn
- No. 2: Archibald Avenue at SR-60 EB Ramps
 - Northbound Right-Turn
- No. 3: Archibald Avenue at Riverside Drive
 - Northbound Left-Turn
 - Westbound Left-Turn
- No. 5: Archibald Avenue at Chino Avenue
 - Southbound Left-Turn
- No. 7: Archibald Avenue at Schaefer Avenue
 - Southbound Left-Turn
 - Southbound Right-Turn
 - Eastbound Left-Turn
 - Westbound Right-Turn

Review of column (3) of *Table 8-6* indicates that the implementation of planned and/or recommended improvements (detailed in *Section 9.0*) at the intersections of Archibald Avenue at SR-60 EB Ramps (#2), Archibald Avenue at Riverside Drive (#3), Archibald Avenue at Chino Avenue (#5), and Archibald Avenue at Ontario Ranch Road (#7) will offset the Project's cumulative effects and help improve the queues under long-term (Year 2050) traffic conditions.

The deficient queues for the northbound left-turn at Archibald Avenue at SR-60 WB Ramps (#1) is considered unavoidable since lengthening the turn pocket is considered infeasible. As such, improvements at this location are not recommended.

It should be noted that although the intersection of Vineyard Avenue at Riverside Drive (#8) does not require improvements related to queueing, the implementation of planned and/or recommended improvements at the intersection will help improve the queues at the intersection.

Appendix F presents the Year 2050 Without Project and Year 2050 With Project calculations for the key study intersections for the AM peak hour and PM peak hour.

				Ś										
				(1)				(2)				(3)	(
				Existing Traffic Conditions	ing inditions			Existing with Project Traffic Conditions	th Project anditions		Existing	g with Project Traffic C with Improvements	Existing with Project Traffic Conditions with Improvements	ons
			AM Peak Hour	Hour	PM Peak Hour	Hour	AM Peak Hour	Hour	PM Peak Hour	Hour	AM Peak Hour	Hour	PM Peak Hour	Hour
		Storage Provided	Max. Queue/	Adequate Storage	Max. Queue/	Adequate Storage	Max. Queue/	Adequate Storage	Max. Queue/	Adequate Storage	Max. Queue/	Adequate Storage	Max. Queue/	Adequate Storage
Key Intersections		(feet)	Required	(Yes/No)	Required	(Yes/No	Required	(Yes/No)	Required	(Yes/No)	Required	(Yes/No)	Required	(Yes/No)
 Archibald Avenue at 														
SR-60 WB Ramps			-											
Northbou	Northbound Left-Turn ¹⁷	305	258	Yes	200	Yes	265	Yes	206	Yes	1	1	1	1
Southbou	Southbound Right-Turn	125	08	Yes	130	Yes ¹⁸	81	Yes	135	Yes ¹⁸	1	1	:	1
2. Archibald Avenue at														
SR-60 EB Ramps														
Northbou	Northbound Right-Turn	250	272	Yes ¹⁸	703	oN.	281	Yes ¹⁸	707	°Z	1	1	ŀ	1
Southbo	Southbound Left-Turn	305	59	Yes	404	Š	59	Yes	389	No No		1	i	1
3. Archibald Avenue at														
Riverside Drive														
Northbo	Northbound Left-Turn	205	405	S.	250	Yes ¹⁸	413	N _o	255	Yes ¹⁸	ı	1	ı	1
Southbo	Southbound Left-Turn	150	260	Yes^{18}	263	Yes ¹⁸	260	Yes ¹⁸	272	Yes ¹⁸	1	1	:	1
Eastbo	Eastbound Left-Turn	150	276	No	314	N _o	276	No	314	No No	:		:	
Westba	Westbound Left-Turn	150	167	Yes ¹⁸	158	Yes^{18}	170	Yes ¹⁸	174	Yes ¹⁸	1	1	:	1
4. Archibald Avenue at														
Citrine Hills/Project Driveway19	19			-										
Northbo	Northbound Left-Turn	100	ı	ı	ı	1	25	Yes	36	Yes	1	1	:	1
Southbe	Southbound Left-Turn	195	ŀ	1	1	1	59	Yes	120	Yes	ı	ı	ı	ı
Archibald Avenue at														
Chino Avenue	,													
Northbo	Northbound Left-Turn	225	204	Yes	82	Yes	204	Yes	85	Yes	1	1	1	1
Southbe	Southbound Left-Turn	110	82	Yes	105	Yes	68	Yes	109	Yes	1	1	:	1
Eastbo	Eastbound Left-Turn	150	141	Yes	202	oN.	141	Yes	206	No	ı	ı	ŀ	1
Westbo	Westbound Left-Turn	160	32	Yes	25	Yes	32	Yes	25	Yes	ı	1	ŀ	1
Westbou	Westbound Right-Turn	160	154	Yes	55	Yes	156	Yes	61	Yes		1	ŀ	1

43

Movement consists of dual left-turn lanes.

Although the anticipated queue exceeds the striped storage, the spillover queue can be accommodated within the transition area of the turn pocket.

The proposed Project will include the installation of a five-phase traffic signal at the incresection of Archbald Avenue at Citrine Hills and restriping the intersection to accommodate a northbound left-turn pocket into the Project site.

				(1) Existing Traffic Conditions) ing inditions			(2) Existing with Project Traffic Conditions) ith Project onditions		Existing	(3) g with Project Traffic C with Improvements	(3) Existing with Project Traffic Conditions with Improvements	suc
			AM Peak Hour	Hour	PM Peak Hour	Hour	AM Peak Hour	Hour	PM Peak Hour	Hour	AM Peak Hour	Hour	PM Peak Hour	Hour
Key Intersections		Storage Provided (feet)	Max. Queue/ Min. Storage Required	Adequate Storage (Yes/No)	Max. Queue/ Min. Storage Required	Adequate Storage (Yes/No	Max. Queue/ Min. Storage Required	Adequate Storage (Yes/No)	Max. Queue/ Min. Storage Required	Adequate Storage (Yes/No)	Max. Queue/ Min. Storage Required	Adequate Storage (Yes/No)	Max. Queue/ Min. Storage Required	Adequate Storage (Yes/No)
6. Archibald Avenue at	e at													
Schaefer Avenue														
	Northbound Left -Turn	325	25	Yes	25	Yes	25	Yes	25	Yes	;	:	:	-
	Southbound Left-Turn	305	71	Yes	139	Yes	71	Yes	140	Yes	;	1	:	;
	Westbound Left-Turn	195	35	Yes	25	Yes	35	Yes	25	Yes	;	;	1	;
	Westbound Right-Turn	190		Yes	25	Yes	89	Yes	25	Yes	ı	ı	i	ı
7. Archibald Avenue at	e at													
Ontario Ranch Road	ad													
	Northbound Left-Turn	495	242	Yes	149	Yes	242	Yes	149	Yes	;	;	:	;
	Northbound Right-Turn	280	190	Yes	236	Yes	190	Yes	237	Yes	ı	ŀ	ı	
	Southbound Left-Turn	325	125	Yes	193	Yes	137	Yes	199	Yes	ı	ŀ	ł	ŀ
	Southbound Right-Turn	90	69	$ m Yes^{20}$	53	Yes^{20}	73	Yes^{20}	99	Yes^{20}	;	1	:	;
	Eastbound Left-Turn ²¹	250	34	Yes	91	Yes	36	Yes	96	Yes	i	;	ŀ	i
	Eastbound Right-Turn ²²	385	25	Yes	25	Yes	25	Yes	25	Yes	ı	1	ı	1
	Westbound Left-Turn ²¹	465	169	Yes	190	Yes	169	Yes	190	Yes	ı	1	ı	-
	Westbound Right-Turn	460	124	Yes	77	Yes	127	Yes	83	Yes	ı	ł	1	ł
8. Vineyard Avenue at	at													
Riverside Drive														
	Southbound Left-Turn	110	220	Yes^{23}	475	No	220	Yes^{23}	475	No.	ı	ŀ	ł	ŀ
	Southbound Right-Turn	110	252	Yes^{23}	125	Yes^{23}	252	Yes^{23}	125	Yes ²³	i	1	:	;
	Eastbound Left-Turn	55	231	Yes^{23}	184	Yes^{23}	231	Yes^{23}	184	Yes^{23}			-	:

Although the anticipated queue exceeds the striped storage, the spillover queue can be accommodated within the transition area of the turn pocket.
 Movement consists of dual left-turn lanes.
 Right-turn is a free movement.
 Although the anticipated queue exceeds the striped storage, the spillover queue can be accommodated upstream of the turn pocket.

TABLE 8-4 (CONTINUED)
EXISTING PEAK HOUR TURN POCKET QUEUING ANALYSIS

				(1) Existing Traffic Conditions) ting anditions			(2) Existing with Project Traffic Conditions	th Project		Existing	(3) g with Project Traffic C with Improvements	(3) Existing with Project Traffic Conditions with Improvements	suc
			AM Peak Hour	Hour	PM Peak Hour	Hour	AM Peak Hour	Hour	PM Peak Hour	Hour	AM Peak Hour	Hour	PM Peak Hour	Hour
Key Intersections		Storage Provided	Max. Queue/ Min. Storage Required	Adequate Storage (Ves/No)	Max. Queue/ Min. Storage Becuired	Adequate Storage (Ves/No	Max. Queue/ Min. Storage Required	Adequate Storage (Ves/No)	Max. Queue/ Min. Storage Required	Adequate Storage (Ves/No)	Max. Queue/ Min. Storage Required	Adequate Storage (Ves/No)	Max. Queue/ Min. Storage Required	Adequate Storage (Ves/No)
								`						
Turner Avenue at														
Riverside Drive														
No	Northbound Left-Turn	145	287	No	125	Yes	287	No	130	Yes	1	1	1	ı
So	Southbound Left-Turn	105	145	Yes^{24}	25	Yes	145	Yes^{24}	25	Yes	ı	:	ı	ı
F	Eastbound Left-Turn	100	208	Yes^{25}	142	Yes^{25}	208	Yes^{25}	142	Yes ²⁵	ı	ı	ı	I
***	Westbound Left-Turn	100	136	Yes^{24}	129	Yes^{24}	136	Yes^{24}	129	Yes ²⁴	ı	ı	1	ŀ

24 Although the anticipated queue exceeds the striped storage, the spillover queue can be accommodated within the transition area of the turn pocket.
25 Although the anticipated queue exceeds the striped storage, the spillover queue can be accommodated upstream of the turn pocket.

				(1) Year 2026 without Project Traffic Conditions) thout Project anditions			(2) Year 2026 with Project Traffic Conditions) ith Project inditions		Year 20.	(3) 26 with Project	(3) Year 2026 with Project Traffic Conditions	tions
			AM Peak Hour	Hour	PM Peak Hour	Hour	AM Peak Hour	Hour	PM Peak Hour	Hour	AM Peak Hour	Hour	PM Peak Hour	Hour
Key Intersections	21	Storage Provided (feet)	Max. Queue/ Min. Storage Required	Adequate Storage (Yes/No)	Max. Queue/ Min. Storage Required	Adequate Storage (Yes/No	Max. Queue/ Min. Storage Required	Adequate Storage (Yes/No)	Max. Queue/ Min. Storage Required	Adequate Storage (Yes/No)	Max. Queue/ Min. Storage Required	Adequate Storage (Yes/No)	Max. Queue/ Min. Storage Required	Adequate Storage (Yes/No)
1. Archibald Avenue at	Avenue at													
SR-60 WB Ramps	Ramps													
	Northbound Left-Turn ²⁶	305	361	No	403	N _o	387	No	446	No.	1	1	ı	1
	Southbound Right-Turn	125	122	Yes	319	Š	129	Yes ²⁷	341	No No	1		ı	1
2. Archibald Avenue at	Avenue at													
SR-60 EB Ramps	Ramps													
	Northbound Right-Turn ²⁸	250	1072	N _o	2715	Š	1113	No	2832	°N	25	Yes	25	Yes
	Southbound Left-Turn	305	93	Yes	068	Š	93	Yes	068	No.	65	Yes	343	No
3. Archibald Avenue at	Avenue at													
Riverside Drive	Drive													
	Northbound Left-Turn ²⁹	205	1262	No	1501	Š	1286	No	1521	No.	474	Š.	552	No
	Southbound Left-Turn	150	362	No	009	Š	412	No N	009	Š	262	Yes^{27}	357	No
	Southbound Right-Turn ³⁰	315	ı	ı	ı	ı	ı	ı	ı	ı	235	Yes	257	Yes
	Eastbound Left-Turn ²⁹	150	693	No	892	N _o	693	No	892	No	249	No	311	No
	Eastbound Right-Turn ³⁰	935	,	ı	ı	1	ı	ı	ı	ı	409	Yes	934	Yes
	Westbound Left-Turn	150	218	Yes^{27}	385	Š	224	Yes^{27}	419	No No	205	Yes ²⁷	309	No
4. Archibald Avenue at	Avenue at													
Citrine Hil	Citrine Hills/Project Driveway31													
	Northbound Left-Turn	100	1	1	1		25	Yes	20	Yes	1	1	ŀ	ı
	Southbound Left-Turn	195	1	1	1	1	73	Yes	183	Yes	1	1	1	1

Movement consists of dual left-turn lanes.

Although the anticipated queue exceeds the striped storage, the spillover queue can be accommodated within the transition area of the turn pocket.

Year 2026 with Project traffic conditions with improvements includes modifying the traffic signal to accommodate a free-right turn in the northbound direction.

Year 2026 with Project traffic conditions with improvements includes the construction of a second left-turn lane.

Year 2026 with Project traffic conditions with improvements includes the construction of a southbound and eastbound right-turn lane.

The proposed Project will include the installation of a five-phase traffic signal at the intersection of Archibald Avenue at Citrine Hills and restriping the intersection to accommodate a northbound left-turn pocket into the Project site.

47

				ì										
				(1)				(2)	()		700	(3)		
				Year 2026 without Project Traffic Conditions	thout Project anditions			Year 2026 with Proje Traffic Conditions	Year 2026 with Project Traffic Conditions		Year 202	to with Project Traffic with Improvements	Year 2026 with Project Traffic Conditions with Improvements	suoi
			AM Peak Hour	Hour	PM Peak Hour	Hour	AM Peak Hour	Hour	PM Peak Hour	Hour	AM Peak Hour	Hour	PM Peak Hour	Hour
Key Intersections		Storage Provided (feet)	Max. Queue/ Min. Storage Required	Adequate Storage (Yes/No)	Max. Queue/ Min. Storage Required	Adequate Storage (Yes/No	Max. Queue/ Min. Storage Required	Adequate Storage (Yes/No)	Max. Queue/ Min. Storage Required	Adequate Storage (Yes/No)	Max. Queue/ Min. Storage Required	Adequate Storage (Yes/No)	Max. Queue/ Min. Storage Required	Adequate Storage (Yes/No)
5. Archibald Avenue at				,	,		•	,		,		,	,	,
Chino Avenue														
North	Northbound Left-Turn	225	406	No No	230	Yes ³²	371	No	230	Yes ³²	253	Yes ³²	197	Yes
South	Southbound Left-Turn	110	157	Yes ³³	232	Yes ³³	186	Yes ³³	246	Yes ³³	135	Yes^{33}	246	Yes ³³
East	Eastbound Left-Turn	150	229	No	272	oN.	220	oN	357	No.	157	Yes ³²	172	Š
West	Westbound Left-Turn	160	09	Yes	34	Yes	63	Yes	34	Yes	49	Yes	34	Yes
Westb	Westbound Right-Turn	160	286	Yes ³³	174	Yes ³³	300	Yes ³³	174	Yes ³³	241	Yes ³³	164	Yes ³³
6. Archibald Avenue at														
Schaefer Avenue														
North	Northbound Left -Turn	325	25	Yes	25	Yes	25	Yes	25	Yes	ı	1	ı	
South	Southbound Left-Turn	305	78	Yes	194	Yes	83	Yes	561	Yes	ı	ł	1	ı
West	Westbound Left-Turn	195	170	Yes	961	Yes^{33}	181	Yes	961	Yes ³³	1	!	ı	1
Westb	Westbound Right-Turn	190	29	Yes	29	Yes	71	Yes	29	Yes	;	:	:	:
7. Archibald Avenue at														
Ontario Ranch Road														
Northbe	Northbound Left-Turn ³⁴	495	2550	No	1696	N _o	2550	o N	1733	oN.	1111	S.	969	Š
Northbou	Northbound Right-Turn35	280	877	No	2975	No	764	No	5302	°N	25	Yes	25	Yes
Southb	Southbound Left-Turn34	325	1286	No No	2192	oN.	1465	No	2210	°N	191	Š	1093	Š.
Southb	Southbound Right-Turn	50	2097	No	1164	°Z	2122	°Z	1185	N _o	1284	Š	623	Š
Eastb	Eastbound Left-Turn36	250	191	No	2139	N _o	773	oN.	2186	No	627	S _o	1999	N _o
Eastbou	Eastbound Right-Turn ³⁷	385	25	Yes	25	Yes	25	Yes	25	Yes	25	Yes	25	Yes
Westb	Westbound Left-Turn ²¹	465	2948	No	1563	oN.	2948	oN.	1563	No.	2880	Š	1483	Š.
Westh	Westbound Right-Turn	460	426	Yes	662	No	428	Yes	630	No	382	Yes	571	No

Although the anticipated queue exceeds the striped storage, the spillover queue can be accommodated within the transition area of the turn pocket.

Although the anticipated queue exceeds the striped storage, the spillover queue can be accommodated upstream of the turn pocket.

Year 2026 with Project tarfife conditions with improvements includes the construction of a second left-turn lane. It is assumed that the storage for each lane is consistent with the existing storage.

Year 2026 with Project tarfife conditions with improvements includes modifying the traffic signal to accommodate a free-right turn in the northbound direction.

Movement consists of dual left-turn lanes.

Right-turn is a free movement.

YEAR 2026 PEAK HOUR TURN POCKET QUEUING ANALYSIS TABLE 8-5 (CONTINUED)

			((1) ear 2026 without Pro Traffic Conditions	(1) Year 2026 without Project Traffic Conditions			(2) Year 2026 with Project Traffic Conditions	?) vith Project onditions		Year 202	(3) 6 with Project Traffic with Improvements	(3) Year 2026 with Project Traffic Conditions with Improvements	ions
			AM Peak Hour	Hour	PM Peak Hour	Hour	AM Peak Hour	Hour	PM Peak Hour	Hour	AM Peak Hour	Hour	PM Peak Hour	Hour
Key Intersections		Storage Provided (feet)	Max. Queue/ Min. Storage Required	Adequate Storage (Yes/No)	Max. Queue/ Min. Storage Required	Adequate Storage (Yes/No	Max. Queue/ Min. Storage Required	Adequate Storage (Yes/No)	Max. Queue/ Min. Storage Required	Adequate Storage (Yes/No)	Max. Queue/ Min. Storage Required	Adequate Storage (Yes/No)	Max. Queue/ Min. Storage Required	Adequate Storage (Yes/No)
8. Vineyard Avenue at	at													
Riverside Drive														
	Southbound Left-Turn ³⁸	110	274	Yes ³⁹	1173	No.	274	Yes ³⁹	1226	%	132	Yes ³⁹	425	No No
	Southbound Right-Turn	110	246	Yes ³⁹	181	Yes ³⁹	246	Yes^{39}	184	Yes ³⁹	261	Yes ³⁹	220	Yes ³⁹
	Eastbound Left-Turn	55	236	Yes ³⁹	239	Yes ³⁹	236	Yes ³⁹	242	Yes ³⁹	236	Yes ³⁹	239	Yes ³⁹
9. Turner Avenue at														
Riverside Drive														
	Northbound Left-Turn	145	240	No.	136	Yes	240	No	136	Yes	ı	1	ı	1
	Southbound Left-Turn	105	118	Yes^{40}	27	Yes	118	Yes^{40}	27	Yes	1	1	ı	ı
	Eastbound Left-Turn	100	171	Yes^{39}	154	Yes ³⁹	171	Yes^{39}	154	Yes ³⁹	ŀ	ł	ł	1
	Westbound Left-Turn	100	114	Yes^{39}	148	Yes ³⁹	114	Yes^{39}	148	Yes ³⁹	1	-	-	1

Year 2026 with Project traffic conditions with improvements includes the construction of a second left-turn lane. It is assumed that the storage for each lane is consistent with the existing storage.

Although the amticipated queue exceeds the striped storage, the spillover queue can be accommodated upstream of the turn pocket.

Although the amticipated queue exceeds the striped storage, the spillover queue can be accommodated within the transition area of the turn pocket.

TABLE 8-6

			YEA	2050 PEAK H	OUR TURN PO	YEAR 2050 PEAK HOUR TURN POCKET QUEUING ANALYSIS	ANALYSIS						
			(I)	•			(2)				(3)		
			Year 2050 without Project Traffic Conditions	hout Project anditions			Year 2050 with Project Traffic Conditions	ith Project inditions		Year 209	0 with Project Traffic with Improvements	Year 2050 with Project Traffic Conditions with Improvements	tions
		AM Peak Hour	Hour	PM Peak Hour	Hour	AM Peak Hour	Hour	PM Peak Hour	Hour	AM Peak Hour	Hour	PM Peak Hour	Hour
Key Intersections	Storage Provided (feet)	Max. Queue/ Min. Storage Required	Adequate Storage (Yes/No)	Max. Queue/ Min. Storage Required	Adequate Storage (Yes/No	Max. Queue/ Min. Storage Required	Adequate Storage (Yes/No)	Max. Queue/ Min. Storage Required	Adequate Storage (Yes/No)	Max. Queue/ Min. Storage Required	Adequate Storage (Yes/No)	Max. Queue/ Min. Storage Required	Adequate Storage (Yes/No)
1. Archibald Avenue at													
SR-60 WB Ramps													
Northbound Left-Turn ⁴¹	305	415	No	503	8	401	No	524	No	1	1	1	1
Southbound Right-Turn	125	155	No	345	N _o	149	No	345	No	1	1	1	1
2. Archibald Avenue at													
SR-60 EB Ramps													
Northbound Right-Turn ⁴²	250	11511	No	2966	^o Z	1190	No	3007	N _o	25	Yes	25	Yes
Southbound Left-Turn	305	174	Yes	1128	No	174	Yes	1128	N _o	116	Yes	415	No
3. Archibald Avenue at													
Riverside Drive													
Northbound Left-Turn ⁴³	205	1357	No	1617	Š	1382	No	1637	N _o	583	Š.	620	N _o
Southbound Left-Turn	150	228	No	410	Š	528	No	409	N ₀	414	ž	622	N _o
Southbound Right-Turn ⁴⁴	315	1	1	1	ı	ı	ı	ı	ı	260	Yes	313	Yes
Eastbound Left-Turn ⁴³	150	849	No	606	°Z	849	No	852	No	276	Š	261	N ₀
Eastbound Right-Turn ⁴⁴	935	1	ı	ı	ı	ı	ı	ı	ı	401	Yes	988	Yes
Westbound Left-Turn	150	509	No	629	N _o	519	No	859	No.	406	ž	485	No No
4. Archibald Avenue at													
Citrine Hills/Project Driveway45													
Northbound Left-Turn	100	1	1	1	1	25	Yes	50	Yes	1	1	ı	
Southbound Left-Turn	195	ı	1		1	7.5	Yes	189	Yes	1	ŀ	ı	1
													Ī

4 Year 2050 with Project traffic conditions with improvements includes modifying the traffic signal to accommodate a free-right turn in the northbound direction.

Year 2050 with Project traffic conditions with improvements includes the construction of a second left-turn lane. It is assumed that the storage for each lane is consistent with the existing storage.

Year 2050 with Project traffic conditions with improvements includes the construction of a southbound and eastbound right-turn lane.

Year 2050 with Project traffic conditions with improvements includes the construction of a southbound and eastbound right-turn lane.

The proposed Project will include the installation of a five-phase traffic signal at the intersection of Archibald Avenue at Citrine Hills and restriping the intersection to accommodate a northbound left-turn pocket into the Project site.

				EAL	LAN 2000 I EAR HOUR LONN I OCKET GOLDING ANALLSIS	JON LONN I	JOHN COLUMN							
				(1)	((2)	6			(3)	(1	
			(ear 2050 without Proj Traffic Conditions	Year 2050 without Project Traffic Conditions			Year 2050 with Proje Traffic Conditions	Year 2050 with Project Traffic Conditions		Year 206	50 with Proje with Impr	Year 2050 with Project Traffic Conditions with Improvements	ions
			AM Peak Hour	Hour	PM Peak Hour	Hour	AM Peak Hour	Hour	PM Peak Hour	Hour	AM Peak Hour	Hour	PM Peak Hour	Hour
Key Intersections		Storage Provided (feet)	Max. Queue/ Min. Storage Required	Adequate Storage (Yes/No)	Max. Queue/ Min. Storage Required	Adequate Storage (Yes/No	Max. Queue/ Min. Storage Required	Adequate Storage (Yes/No)	Max. Queue/ Min. Storage Required	Adequate Storage (Yes/No)	Max. Queue/ Min. Storage Required	Adequate Storage (Yes/No)	Max. Queue/ Min. Storage Required	Adequate Storage (Yes/No)
5. Archibald Avenue at	at													
Chino Avenue														
	Northbound Left-Turn	225	1077	No No	826	Š.	1077	No	826	No	728	Š	929	oN.
	Southbound Left-Turn	110	435	No.	308	oN.	458	No	325	No	371	S _o	250	No
	Eastbound Left-Turn	150	440	°N	285	°Z	440	No	287	No	533	S _o	369	N _o
	Eastbound Right-Turn46	300	ı	ı	ı	ı	ı	ı	ı	ı	178	Yes	298	Yes
	Westbound Left-Turn	160	99	Yes	126	Yes	99	Yes	126	Yes	99	Yes	126	Yes
	Westbound Right-Turn	160	422	No	201	Yes ⁴⁷	430	No	207	Yes ⁴⁷	376	Yes ⁴⁷	211	Yes ⁴⁷
6. Archibald Avenue at	at													
Schaefer Avenue														
	Northbound Left -Turn	325	25	Yes	26	Yes	25	Yes	27	Yes	1	1	ı	1
	Southbound Left-Turn	305	171	Yes	515	N _o	149	Yes	531	N ₀	1	1		ı
	Westbound Left-Turn	195	164	Yes	179	Yes	164	Yes	189	Yes	1	1	1	ı
	Westbound Right-Turn	190	259	Yes ⁴⁷	89	Yes	259	Yes^{47}	72	Yes	I	1	ı	ı
7. Archibald Avenue at	at													
Ontario Ranch Road	d													
	Northbound Left-Turn ⁴⁸	495	2666	oN N	1769	°Z	2667	No	1769	N ₀	1156	S _o	919	No
	Northbound Right-Turn ⁴⁹	280	903	No No	6095	Š.	825	No	2608	N ₀	25	Yes	25	Yes
	Southbound Left-Turn ⁴⁸	325	1445	No.	2282	°Z	1573	No	2304	No	795	No	1136	N _o
	Southbound Right-Turn	50	2175	°Z	1203	°Z	2206	No	1220	No	1326	N _o	643	N _o
	Eastbound Left-Turn50	250	797	No	2229	N _o	802	No	2245	No	646	Š	2081	No
	Eastbound Right-Turn ⁵¹	385	25	Yes	25	Yes	25	Yes	25	Yes	25	Yes	25	Yes
	Westbound Left-Turn ²¹	465	3005	°Z	1628	°Z	3005	No	1628	No	3005	No	1496	°
	Westbound Right-Turn	460	442	Yes	682	N ₀	444	Yes	700	No	396	Yes	592	No

84 64 7

Year 2050 with Project traffic conditions with improvements includes the construction of an eastbound right-turn lane.

Although the anticipated queue exceeds the striped storage, the spillover queue can be accommodated upstream of the turn pocket.

Year 2050 with Project traffic conditions with improvements includes the construction of a second left-turn lane, it is assumed that the storage for each lane is consistent with the existing storage. Year 2050 with Project traffic conditions with improvements includes modifying the traffic signal to accommodate a free-right turn in the northbound direction.

Movement consists of dual left-turn lanes.

Right-turn is a free movement.

20

YEAR 2050 PEAK HOUR TURN POCKET QUEUING ANALYSIS TABLE 8-6 (CONTINUED)

			(1) (ear 2050 with Traffic Con	(1) Year 2050 without Project Traffic Conditions			(2) Year 2050 with Project Traffic Conditions	(2) ar 2050 with Project Traffic Conditions		Year 205	(3) 0 with Project Traffic with Improvements	(3) Year 2050 with Project Traffic Conditions with Improvements	ions
		AM Peak Hour	Hour	PM Peak Hour	Hour	AM Peak Hour	Hour	PM Peak Hour	Hour	AM Peak Hour	Hour	PM Peak Hour	Hour
Key Intersections	Storage Provided (feet)	Max. Queue/ Min. Storage Required	Adequate Storage (Yes/No)	Max. Queue/ Min. Storage Required	Adequate Storage (Yes/No	Max. Queue/ Min. Storage Required	Adequate Storage (Yes/No)	Max. Queue/ Min. Storage Required	Adequate Storage (Yes/No)	Max. Queue/ Min. Storage Required	Adequate Storage (Yes/No)	Max. Queue/ Min. Storage Required	Adequate Storage (Yes/No)
8. Vineyard Avenue at													
Riverside Drive ⁵²													
Northbound Left-Turn	urn 110	110	Yes	49	Yes	110	Yes	64	Yes	110	Yes	49	Yes
Southbound Left-Turn ⁵³	n^{53} 110	902	No	2980	°Z	902	No	2980	%	293	No.	619	No No
Southbound Right-Turn ³⁴	n^{54} 295	ı	ı	ı	1	1	ı	ı	ı	289	Yes	294	Yes
Eastbound Left-Turn	urn 55	1106	No	480	Š	1106	No	480	Š.	943	N _o	331	Š.
$East bound Right-Turm^{54}$	n^{54} 150	ı	ı	ı	ı	ı	ı	ı	Ì	25	Yes	149	Yes
Westbound Left-Turn	urn 270	30	Yes	368	°Z	30	Yes	368	%	30	Yes	268	Yes
Westbound Right-Turn ⁵⁴	n^{54} 1,060	1	ı	1	1	ı	ı	ı	ı	1057	Yes	461	Yes
9. Turner Avenue at													
Riverside Drive													
Northbound Left-Turn	urn 145	260	No	154	Yes^{55}	260	N _o	158	Yes ⁵⁵	ı	1	1	1
Southbound Left-Turn	urn 105	194	oN.	55	Yes	194	o N	58	Yes	ı	1	:	
Eastbound Left-Turn	urn 100	219	Yes^{55}	171	Yes ⁵⁵	219	Yes ⁵⁵	181	Yes ⁵⁵	ı	ı	ı	ı
Westbound Left-Turn	urn 100	121	Yes^{55}	228	Yes^{55}	121	Yes^{55}	237	Yes^{55}	1	-	-	1

Consistent with The Ontario Plan (TOP), Year 2050 Buildout traffic conditions includes the extension of Vineyard Avenue south of Riverside Drive.
 Year 2050 with Project traffic conditions with improvements includes the construction of a second left-turn lane. It is assumed that the storage for each lane is consistent with the existing storage.
 Year 2050 with Project traffic conditions with improvements includes the construction of a southbound, eastbound, and westbound right-turn lane.
 Although the anticipated queue exceeds the striped storage, the spillover queue can be accommodated upstream of the turn pocket.

9.0 AREA-WIDE TRAFFIC IMPROVEMENTS

For the intersections where projected traffic volumes are expected to result in poor operating conditions, this report recommends (identifies) improvements, which change the intersection geometry to increase capacity. These capacity enhancing improvements usually involve roadway widening and/or restriping to reconfigure or add lanes to various approaches of a key intersection. The proposed improvements are expected to offset the impact of future traffic and improve Levels of Service to an acceptable range and/or to pre-Project conditions.

Transportation improvements throughout San Bernardino County are funded through a combination of direct implementation of recommended improvements by the Project, fair share contributions or development impact fee programs. Identification and timing of needed improvements is generally determined through local jurisdictions based upon a variety of factors.

9.1 Project Specific Improvements

The following Project design features are to be implemented in conjunction with development of the proposed Project to ensure adequate access and egress to the site is provided and have been included in Existing With Project, Year 2026 With Project and Year 2050 With Project traffic conditions:

■ No. 4 — Archibald Avenue at Citrine Hills/Project Driveway: Construct west leg and provide one shared eastbound left-turn/through/right-turn lane and one inbound lane. Widen and/or restripe to provide an exclusive northbound left-turn lane. Install a five-phase traffic signal.

9.2 Year 2050 Planned Improvements

The following improvements are planned to be implemented by The City of Ontario by Year 2050 traffic conditions and have been included as part of the background traffic conditions:

No. 8 — Vineyard Avenue at Riverside Drive: Construct south leg and provide one exclusive northbound left-turn lane, a northbound shared through/right lane, and one receiving lane. Restripe the southbound right-turn lane to a shared through/right lane. Widen and/or restripe to provide an exclusive westbound left-turn lane. Modify the existing traffic signal to incorporate eight-phase operation.

9.3 Recommended Improvements

9.3.1 Existing With Project Recommended Improvements

The results of the intersection level of service analyses for Existing With Project peak hour traffic conditions indicate that the twelve (12) study intersections are forecast to continue to operate at acceptable service levels. As there are no deficiencies, no traffic improvements are required under this traffic scenario.

9.3.2 Year 2026 With Project Recommended Improvements

The following improvements listed below have been identified to either improve the service levels to an acceptable LOS or to offset the effect of cumulative traffic and Project traffic, for Year 2026 With Project traffic conditions:

- No. 2 Archibald Avenue at SR-60 EB Ramps: Construct a third departure lane on the freeway on-ramp. Modify the existing traffic signal to include a free movement for the northbound right-turn. These improvements are subject to the approval of the Caltrans.
- No. 3 Archibald Avenue at Riverside Drive: Widen and/or restripe the south leg to provide a second northbound left-turn lane. Widen and/or restripe the north leg to provide an exclusive southbound right-turn lane. Widen and/or restripe the west leg to provide a second eastbound left-turn lane, a third eastbound through lane, an exclusive eastbound right-turn lane, and a third westbound departure lane. Widen and/or restripe the east leg to provide a third westbound through lane and a third eastbound departure lane. Modify the existing traffic signal and provide an eastbound right-turn overlap phase. These improvements are subject to the approval of the City of Ontario.
- No. 5 Archibald Avenue at Chino Avenue: Widen and/or restripe the north leg to provide a third southbound through lane. Widen and/or restripe the south leg to provide a third southbound departure lane. Modify the existing traffic signal as needed. These improvements are subject to the approval of the City of Ontario.
- No. 7 Archibald Avenue at Ontario Ranch Road: Restripe the south leg to provide a second northbound left-turn lane, a third northbound through lane, and a third southbound departure lane. Widen and/or restripe the north leg to provide a second southbound left-turn lane, a third southbound through lane, and a third northbound departure lane. Widen and/or restripe the west leg to provide two additional eastbound through lanes and three additional westbound departure lanes. Widen and/or restripe the east leg to provide three additional westbound through lanes and two additional eastbound departure lanes. Modify the existing traffic signal and provide a northbound free-right turn, a southbound right-turn overlap phase, and a westbound right-turn overlap phase. These improvements are subject to the approval of the City of Ontario.
- No. 8 Vineyard Avenue at Riverside Drive: Widen and/or restripe the north leg to provide a second southbound left-turn lane. Widen and/or restripe the east leg to provide a second eastbound departure lane. Modify the existing traffic signal as needed. These improvements are subject to the approval of the City of Ontario.

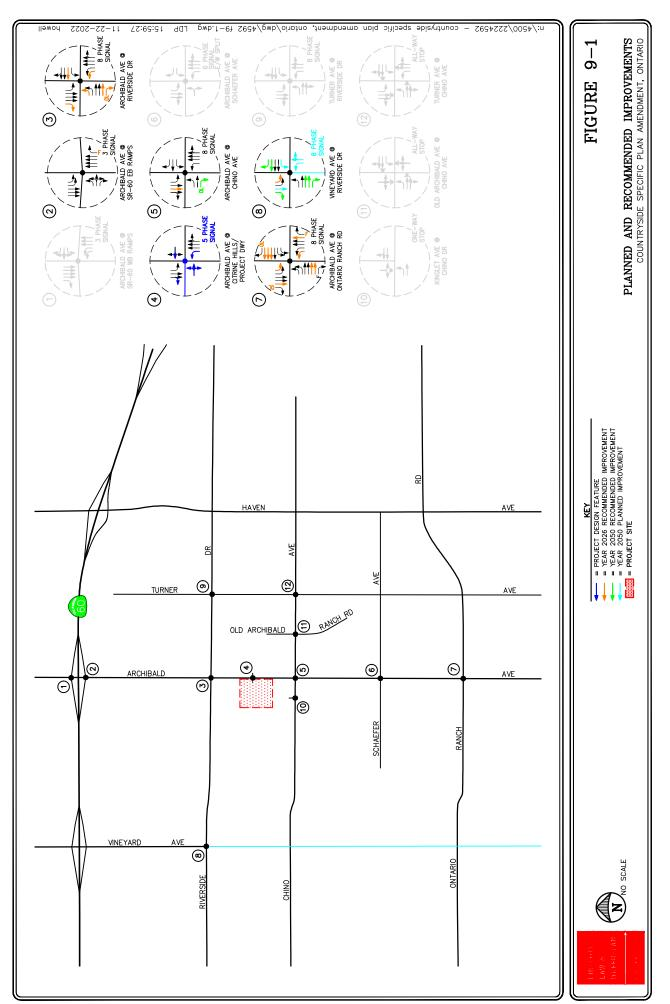
9.3.3 Year 2050 With Project Recommended Improvements

The following improvements listed below have been identified to either improve the service levels to an acceptable LOS or to offset the effect of cumulative traffic and Project traffic, for Year 2050 With Project traffic conditions:

- No. 2 Archibald Avenue at SR-60 EB Ramps: (Same as those identified in Section 9.3.2) Construct a third departure lane on the freeway on-ramp. Modify the existing traffic signal to include a free movement for the northbound right-turn. These improvements are subject to the approval of the Caltrans.
- No. 3 Archibald Avenue at Riverside Drive: (Same as those identified in Section 9.3.2) Widen and/or restripe the south leg to provide a second northbound left-turn lane. Widen and/or restripe the north leg to provide an exclusive southbound right-turn lane. Widen and/or restripe the west leg to provide a second eastbound left-turn lane, a third eastbound through lane, an exclusive eastbound right-turn lane, and a third westbound departure lane. Widen and/or restripe the east leg to provide a third westbound through lane and a third eastbound departure lane. Modify the existing traffic signal and provide an eastbound right-turn overlap phase. These improvements are subject to the approval of the City of Ontario.
- No. 5 Archibald Avenue at Chino Avenue: Widen and/or restripe the north leg to provide a third southbound through lane. Widen and/or restripe the south leg to provide a third southbound departure lane. Widen and/or restripe the west leg to provide an exclusive eastbound right-turn lane. Modify the existing traffic signal and provide an eastbound right-turn overlap phase. These improvements are subject to the approval of the City of Ontario.
- No. 7 Archibald Avenue at Ontario Ranch Road: (Same as those identified in Section 9.3.2) Restripe the south leg to provide a second northbound left-turn lane, a third northbound through lane, and a third southbound departure lane. Widen and/or restripe the north leg to provide a second southbound left-turn lane, a third southbound through lane, and a third northbound departure lane. Widen and/or restripe the west leg to provide two additional eastbound through lanes and three additional westbound departure lanes. Widen and/or restripe the east leg to provide three additional westbound through lanes and two additional eastbound departure lanes. Modify the existing traffic signal and provide a northbound free-right turn, a southbound right-turn overlap phase, and a westbound right-turn overlap phase. These improvements are subject to the approval of the City of Ontario.
- No. 8 Vineyard Avenue at Riverside Drive: Widen and/or restripe the north leg to provide a second southbound left-turn lane and an exclusive southbound right-turn lane. Widen and/or restripe the west leg to provide two eastbound through lanes, an exclusive eastbound right-turn lane, and a third westbound departure lane. Widen and/or restripe the east leg to provide a third westbound through lane, an exclusive westbound right-turn

lane, and two additional eastbound departure lanes. Modify the existing traffic signal to provide an eight-phase signal. These improvements are subject to the approval of the City of Ontario.

Figure 9-1 graphically illustrates the recommended improvements for Year 2026 With Project and Year 2050 With Project traffic conditions.



10.0 Project Fair Share Analysis

The transportation improvements associated with the development of the proposed Project were determined based on the future conditions analysis with and without the proposed Project. The key study locations forecast to operate at adverse levels of service are discussed below. As such, the proposed Project's "fair-share" of the recommended traffic improvements has been calculated for the key study locations that are forecast to operate at adverse levels of service in the Year 2026 and Year 2050 traffic conditions.

10.1 Year 2026 With Project Traffic Conditions

Table 10-1 presents the AM and PM peak hour Project fair share percentage at the key study intersections that are forecast to operate at adverse levels of service in the Year 2026 With Project traffic conditions. As presented in *Table 10-1*, the first column (1) presents a total of all intersection peak hour movements for existing conditions. The second column (2) presents Project traffic. The third column (3) presents future Year 2026 traffic conditions with Project traffic. The fourth column (4) represents the Project's fair share based on the following formula:

• Project Fair Share (4) = Column (2)/[Column (3) - Column (1)]*100

The Project fair share percentage (worse time period impacted) for the five (5) intersections forecast to operate at adverse levels of service for the Year 2026 With Project traffic conditions are shown below:

-	2. Archibald Avenue at SR-60 EB Ramps	3.99%
•	3. Archibald Avenue at Riverside Drive	3.44%
•	5. Archibald Avenue at Chino Avenue	2.45%
•	7. Archibald Avenue at Ontario Ranch Road	0.46%
•	8. Vineyard Avenue at Riverside Drive	1.09%

10.2 Year 2050 With Project Traffic Conditions

Table 10-2 presents the AM and PM peak hour Project fair share percentage at the key study intersections that are forecast to operate at adverse levels of service in the Year 2050 With Project traffic conditions and is similar in set up to *Table 10-1*.

The Project fair share percentage (worse time period impacted) for the five (5) intersections forecast to operate at adverse levels of service for the Year 2050 With Project traffic conditions are shown below:

	2. Archibald Avenue at SR-60 EB Ramps	3.27%
	3. Archibald Avenue at Riverside Drive	2.35%
	5. Archibald Avenue at Chino Avenue	1.66%
•	7. Archibald Avenue at Ontario Ranch Road	0.43%
•	8. Vineyard Avenue at Riverside Drive	0.38%

TABLE 10-1

YEAR 2026 WITH PROJECT TRAFFIC CONDITIONS INTERSECTION FAIR SHARE CONTRIBUTION

			(1)	(2)	(3)	(4)
		Impacted Time			Year 2026 With Project	Project Fair Share
Key	Key Intersection	Period	Existing Traffic	Project Traffic	Traffic	Responsibility
,	Archibald Avenue at	AM	:	1	1	-
4	SR-60 EB Ramps	PM	3,647	85	5,775	3.99%
,	Archibald Avenue at	AM	3,824	81	6,274	3.31%
·.	Riverside Drive	PM	4,006	104	7,025	3.44%
,	Archibald Avenue at	AM	1	1	1	ł
o.	Chino Avenue	PM	2,675	29	5,405	2.45%
,	Archibald Avenue at	AM	3,062	36	11,317	0.44%
	Ontario Ranch Road	PM	3,416	48	13,916	0.46%
G	Vineyard Avenue at	AM	1	1	1	ł
ó	Riverside Drive	PM	2,195	10	3,116	1.09%

Notes:

- Net Project Percent Increase (4) = Column (2) / [Column (3) Column (1)]
 - Bold Project Fair Share Responsibility is based on worse case

N:\4500\2224592 - Countryside Specific Plan Amendment, Ontario\Report\4592 - Countryside Specific Plan Amendment Traffic Study 11-23-22.doc

TABLE 10-2

YEAR 2050 WITH PROJECT TRAFFIC CONDITIONS INTERSECTION FAIR SHARE CONTRIBUTION

			(1)	(2)	(3)	(4)
		Impacted Time			Year 2050 With Project	Project Fair Share
Key	Key Intersection	Period	Existing Traffic	Project Traffic	Traffic	Responsibility
,	Archibald Avenue at	AM	:	1	:	-
7	SR-60 EB Ramps	PM	3,647	85	6,250	3.27%
,	Archibald Avenue at	AM	3,824	81	7,628	2.13%
٠.	Riverside Drive	PM	4,006	104	8,433	2.35%
,	Archibald Avenue at	AM	2,620	52	6,234	1.44%
o.	Chino Avenue	PM	2,675	29	6,707	1.66%
r	Archibald Avenue at	AM	3,062	36	12,495	0.38%
	Ontario Ranch Road	PM	3,416	48	14,627	0.43%
0	Vineyard Avenue at	AM	2,017	7	4,267	0.31%
ó	Riverside Drive	PM	2,195	10	4,806	0.38%

Notes:

- Net Project Percent Increase (4) = Column (2) / [Column (3) Column (1)]
 - Bold Project Fair Share Responsibility is based on worse case

N:\4500\2224592 - Countryside Specific Plan Amendment, Ontario\Report\4592 - Countryside Specific Plan Amendment Traffic Study 11-23-22.doc

11.0 SITE ACCESS AND INTERNAL CIRCULATION EVALUATION

11.1 Site Access

Access to the Project site, as currently proposed and allowed in the 2008 Specific Plan, will be provided via one (1) full access signalized driveway on Archibald Avenue opposite the Citrine Hills residential development, with secondary "cross access" provided through the adjacent residential communities as planned in the Countryside Specific Plan. It is assumed that secondary vehicular access from Chino Avenue would be provided via the intersection of Chino Avenue and Kinglet Avenue through the area of Neighborhood 4 that is now developed.

Tables 7-1, 7-2, and 7-3 summarize the intersection operations for the primary access off Archibald Avenue at Citrine Road/Project Driveway (#4), as well as the secondary access off Kinglet Avenue at Chino Avenue (#10), for Existing With Project, Year 2026 With Project and Year 2050 With Project traffic conditions upon completion of the proposed Project. Review of Tables 7-1, 7-2 and 7-3 shows that Archibald Avenue at Citrine Road/Project Driveway (#4) and Kinglet Avenue at Chino Avenue (#10) are both forecast to operate at acceptable LOS C or better during the AM and PM peak hours.

A queueing evaluation for Archibald Avenue at Citrine Road/Project Driveway (#4) was also completed to validate the storage requirements of the proposed Project. *Table 11-1* presents the queueing results at the Project driveway based on Year 2050 With Project traffic conditions. Review of *Table 11-1* indicates that the provided storage for the northbound left-turn and the eastbound left/through/right turn are adequate to accommodate the anticipated queues. *Appendix F* presents the Year 2050 With Project queuing calculations for the key study intersections for the AM peak hour and PM peak hour.

11.2 Internal Circulation

Access to the Project site for small service/delivery trucks (i.e. UPS and FedEx), trash trucks, and fire trucks will be provided via the Project driveway along Archibald Avenue, which has been evaluated in this report. Our evaluation of the circulation shown on the Project site plan was performed using the *Turning Vehicle Templates*, developed by Jack E. Leisch & Associates and *AutoTURN for AutoCAD* computer software that simulates turning maneuvers for various types of vehicles.

Figures 11-1, 11-2, and *11-3* illustrate the turning movements required of an SU-30 truck, a trash truck, and a fire truck as it accesses the project site, respectively. Overall, the turning maneuvers for an SU-30 truck, a trash truck, and a fire truck are considered adequate.

11.3 Sight Distance Evaluation

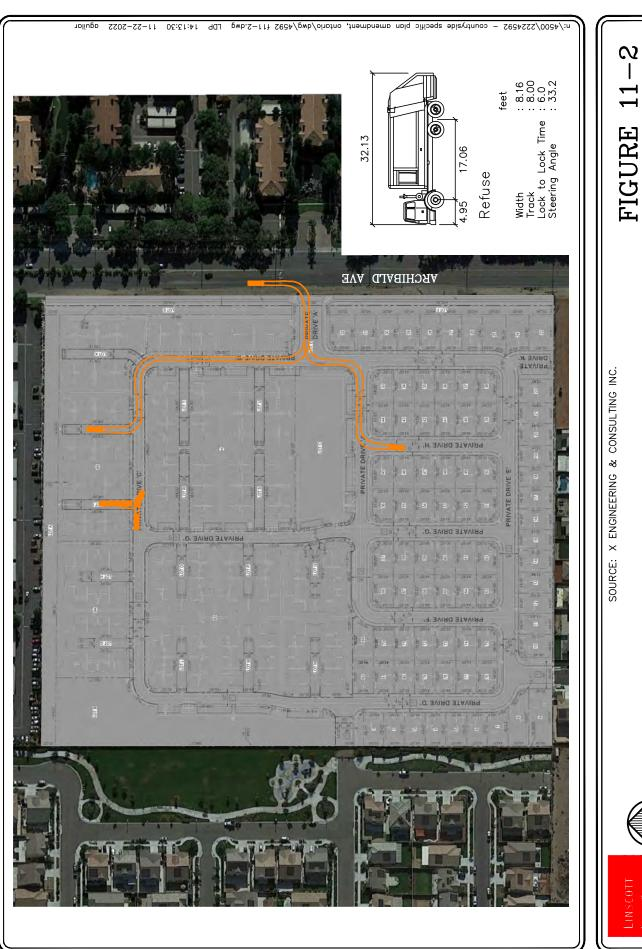
At intersections and/or project driveways, a substantially clear line of sight should be maintained between the driver of a vehicle waiting at the crossroad and the driver of an approaching vehicle. Adequate time must be provided for the waiting vehicle to either cross all lanes of through traffic, cross the near lanes and turn left, or turn right, without requiring through traffic to radically alter

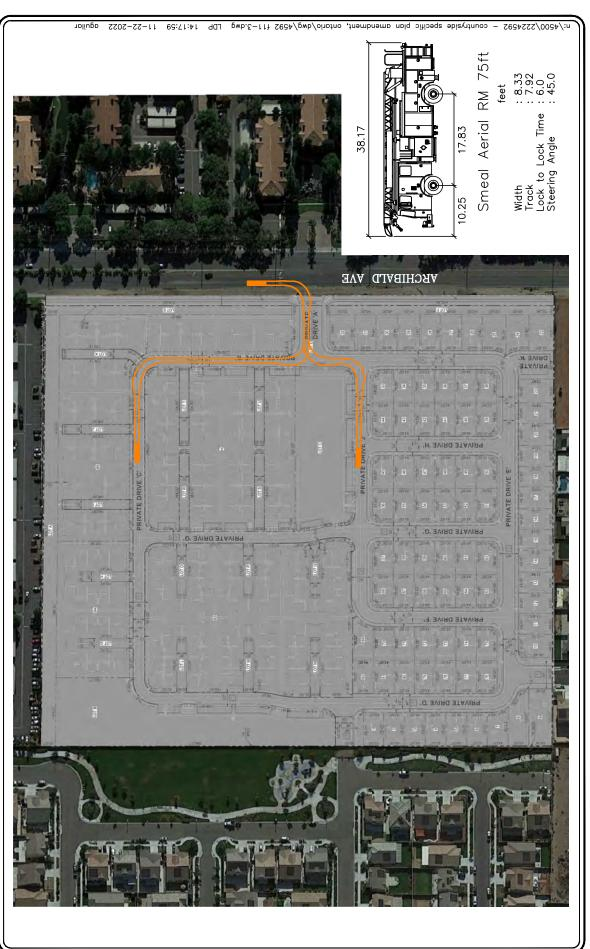
their speed. A sight distance evaluation has been performed for project driveway along Archibald Avenue.


The Sight Distance Evaluation prepared for the project driveways are based on the criteria and procedures set forth by the California Department of Transportation (Caltrans) in the State's *Highway Design Manual (HDM)*. Corner sight distance was utilized for the evaluation. Corner sight distance is defined in the Caltrans HDM to be the distance required by the driver of a vehicle, traveling at a given speed, to maneuver their vehicle and avoid an object without radically altering their speed. Line of sight for corner sight distance is to be determined from a $3\frac{1}{2}$ foot height at the location of the driver of a vehicle on a minor road to a $4\frac{1}{4}$ foot object height in the center of the approaching lane of the major road.

Based on the criteria set forth in Table 405.1A of the Caltrans HDM and a posted speed limit of 55 mph on Archibald Avenue, a corner sight distance of 526 feet for right-turning vehicles is required. *Figure 11-4* presents the results of the sight distance evaluation at the Project driveway based on the application of the corner sight distance criteria. The figure illustrates the limited use areas. As shown, the sight lines at the proposed Project driveway are expected to be adequate as long as obstructions within the sight triangles are minimized.












TABLE 11-1
PROJECT DRIVEWAY QUEUING ANALYSIS

			AM Paul	Year 2050 v Traffic C	vith Project onditions	
			AM Peak	I	PM Peak	I
Key	Intersections	Storage Provided (feet)	Max. Queue/ Min. Storage Required	Adequate Storage (Yes/No)	Max. Queue/ Min. Storage Required	Adequate Storage (Yes/No
4.	Archibald Avenue at					
	Citrine Hills/Project Driveway ⁵⁶					
	Northbound Left-Turn	100	25	Yes	50	Yes
	Eastbound Left/Through/Right	115	97	Yes	89	Yes

LINSCOTT, LAW & GREENSPAN, engineers

LLG Ref. 2-22-4592-1 Countryside Specific Plan Amendment, Ontario

The proposed Project will include the installation of a five-phase traffic signal at the intersection of Archibald Avenue at Citrine Hills and restriping the intersection to accommodate a northbound left-turn pocket into the Project site.

12.0 SUMMARY OF FINDINGS AND CONCLUSIONS

- Project Location The Countryside Specific Plan comprises approximately 178 acres of land that is located westerly of Interstate 15 (I-15), and southerly of State Route 60 (SR-60). The Specific Plan area lies within the 8,200-acre Ontario Ranch, in the southcentral portion of The Ontario Plan (TOP). The Specific Plan is located south of Riverside Drive, east of the Cucamonga Creek Channel and Basin, west of Archibald Avenue, and north of Schaefer Avenue; Chino Avenue bisects the Specific Plan, resulting in Planning Area 1 to the north and Planning Area 2 to the south.
- **Project Description** The 2008 Specific Plan allows for the development of up to 825 single family detached residential units within nine (9) neighborhoods. The 2022 Specific Plan Amendment concept provides for a maximum of 993 dwelling units (single family detached and attached residential types) within eleven (11) neighborhoods. The proposed Project within the Countryside Specific Plan includes an amendment related to Planning Area 1, Neighborhood 2, which now allows for the development of up to 106 single-family detached homes (RD 6,000 SF lots).

The Project would consist of the development of 274 residential unit within Neighborhood 2 that would consist of 96 Courtyard townhomes within Neighborhood 2A, 96 Row Townhomes within Neighborhood 2B and an additional 82 single-family detached homes within Neighborhood 2C. It is our understanding that the Project evaluated herein is consistent with the land uses shown in the adopted 2050 TOP.

The Project is expected to be constructed and open in the next couple years or so by Year 2026 but is dependent on several factors, including the timing of Project approval. Project funding, market conditions and/or the current environment which could delay Project completion. The Project, like most other proposed development, have experienced delays. As such, subject to confirmation by the Project Applicant, Year 2026 will be utilized to assess the Project's anticipated traffic impacts within a near-term traffic setting upon completion and full buildout/occupancy of the proposed residential development.

Access to the Project site, as currently proposed and allowed in the 2008 Specific Plan, will be provided via one (1) full access signalized driveway on Archibald Avenue opposite the Citrine Hills residential development, with secondary "cross access" provided through the adjacent residential communities as planned in the Countryside Specific Plan. It is noted that Archibald Avenue at Citrine Hills is currently unsignalized. The secondary access point would provide vehicular, pedestrian and bicycle connectivity to the south to access Chino Avenue. From a review of the current of the adjacent neighborhoods to the south, it is assumed that secondary vehicular access from Chino Avenue would be provided via the intersection of Chino Avenue and Kinglet Avenue through the area of Neighborhood 4 that is now developed.

The Project would construct bicycle and pedestrian access improvements within the Project site and frontage consistent with the Specific Plan Pedestrian and Bicycle Trails plan.

■ **Study Scope** — The twelve (12) study intersections were selected for evaluation based on the requirements of the City of Ontario (i.e. "50 peak hour trip criterion"), as well as proximity to the Project site. The twelve (12) existing key study intersections listed below provide local access to the study area and define the extent of the boundaries for this traffic impact investigation. The jurisdictions where the study intersections are located are identified as well:

Key Intersection	Jurisdiction
13. Archibald Avenue at SR-60 WB Ramps	Caltrans/Ontario
14. Archibald Avenue at SR-60 EB Ramps	Caltrans/Ontario
15. Archibald Avenue at Riverside Drive	Ontario
16. Archibald Avenue at Citrine Hills/Project Driveway	Ontario
17. Archibald Avenue at Chino Avenue	Ontario
18. Archibald Avenue at Schaefer Avenue	Ontario
19. Archibald Avenue at Ontario Ranch Road	Ontario
20. Vineyard Avenue at Riverside Drive	Ontario
21. Turner Avenue at Riverside Drive	Ontario
22. Kinglet Avenue at Chino Avenue	Ontario
23. Old Archibald Avenue at Chino Avenue	Ontario
24. Turner Avenue at Chino Avenue	Ontario

This traffic report analyzes existing and future weekday AM peak hour and PM peak hour traffic conditions for a near-term (Year 2026) and long-term (Year 2050) traffic setting upon completion of the proposed Project. Peak hour traffic forecasts for the Year 2026 horizon year have been projected by increasing existing traffic volumes by an annual growth rate of 2.0% per year and adding traffic volumes generated by twenty-one (21) cumulative projects. Long-term (Year 2050) traffic projections were derived from The Ontario Plan 2050 (TOP 2050) Model by San Bernardino County Traffic Analysis Model (SBTAM).

■ Existing Traffic Conditions – Eleven (11) of the twelve (12) study intersections currently operate at an acceptable level of service during the AM and PM peak hours. The intersection of Archibald Avenue/Citrine Hills currently operates at unacceptable LOS F during the AM peak hour.

Project Trip Generation – For the Entitled Land Use, a review of the middle portion of this table indicates that 106 single family detached homes generates 1,000 daily trips, with 74 trips (19 inbound, 55 outbound) produced in the AM peak hour and 100 trips (63 inbound, 37 outbound) produced in the PM peak hour on a typical weekday.

The proposed Project is forecast to generate 2,155 daily trips, with 149 trips (43 inbound, 106 outbound) produced in the AM peak hour and 187 trips (111 inbound, 76 outbound) produced in the PM peak hour on a typical weekday.

A comparison of the proposed Project's trip generation to that of the Entitled Land Use indicates that the Project will result in 1,155 <u>more</u> daily trips, 75 <u>more</u> AM peak hour trips and 87 <u>more</u> PM peak hour trips.

- Related Projects Traffic Characteristics Twenty-one (21) related projects located within the City of Ontario and City of Chino were considered as part of the cumulative background setting. The cumulative projects are forecast to generate a total of 248,305 daily trips, with 18,381 trips (10,510 inbound and 7,871 outbound) forecast during the AM peak hour and 22,614 trips (10,608 inbound and 12,006 outbound) forecast during the PM peak hour.
- Existing With Project Traffic Conditions The results of the traffic analysis indicates that the addition of proposed Project-generated traffic will not require improvements at any of the twelve (12) key study intersections.
- Year 2026 With Project Traffic Conditions The results of the traffic analysis indicates that traffic associated with the proposed Project will have an effect on the LOS at five (5) of the twelve (12) intersections, thus necessitating intersection improvements based on the City's LOS standards. These intersections include Archibald Avenue at SR-60 EB Ramps (#2), Archibald Avenue at Riverside Drive (#3), Archibald Avenue at Chino Avenue (#5), Archibald Avenue at Ontario Ranch Road (#7), and Vineyard Avenue at Riverside Drive (#8). The remaining key study intersections are forecast to operate at an acceptable LOS or remain the same with the addition of Project generated traffic.

Key Intersection

- 2. Archibald Avenue at SR-60 EB Ramps
- 3. Archibald Avenue at Riverside Drive
- 5. Archibald Avenue at Chino Avenue
- 7. Archibald Avenue at Ontario Ranch Road
- 8. Vineyard Avenue at Riverside Drive

The implementation of planned and/or recommended improvements at the four (4) intersections of Archibald Avenue at SR-60 EB Ramps (#2), Archibald Avenue at Riverside Drive (#3), Archibald Avenue at Chino Avenue (#5), and Vineyard Avenue at Riverside Drive (#8) will improve the service levels to an acceptable LOS based on the City's LOS standards. The intersection of Archibald Avenue at Ontario Ranch Road (#7) is forecast to continue to operate adversely with the implementation of planned and/or recommended improvements, however, the improvements offset the Project's cumulative effects on traffic under near-term (Year 2026) traffic conditions.

■ *Year 2050 With Project Traffic Conditions* – The results of the traffic impact analysis indicates that traffic associated with the proposed Project will have an effect on the LOS at five (5) of the twelve (12) intersections, thus necessitating intersection improvements based on the City's LOS standards. These intersections include Archibald Avenue at SR-60 EB Ramps (#2), Archibald Avenue at Riverside Drive (#3), Archibald Avenue at Chino Avenue (#5), Archibald Avenue at Ontario Ranch Road (#7), and Vineyard Avenue at Riverside Drive (#8).

Relative to Archibald Avenue at Citrine Hills/Project Driveway (#4), although this intersection is forecast to operate at LOS F without the Project, a five-phase traffic signal will be installed at the intersection as a project design feature which will improve the overall service levels at the intersection. The remaining key study intersections are forecast to operate at LOS D or better during the weekday AM and PM peak hours with the addition of Project traffic.

Key Intersection

Archibald Avenue at SR-60 EB Ramps Archibald Avenue at Riverside Drive Archibald Avenue at Chino Avenue Archibald Avenue at Ontario Ranch Road Vineyard Avenue at Riverside Drive

The implementation of planned and/or recommended improvements (detailed in *Section 9.0*) at the four (4) intersections of Archibald Avenue at SR-60 EB Ramps (#2), Archibald Avenue at Riverside Drive (#3), Archibald Avenue at Chino Avenue (#5), and Vineyard Avenue at Riverside Drive (#8) will improve the service levels to an acceptable LOS based on the City's LOS standards. The intersection of Archibald Avenue at Ontario Ranch Road (#7) is forecast to continue to operate adversely with the implementation of planned and/or recommended improvements, however, the improvements offset the Project's cumulative effects on traffic under long-term (Year 2050) traffic conditions.

- **Existing with Project Caltrans Queuing Analysis** The results of the Existing with Project Caltrans Queuing Analysis indicates that the two (2) study intersections have queues that are adequately accommodated by the existing storage provided for Existing With Project traffic conditions.
- **Year 2026 Caltrans Queuing Analysis** The results of the Existing with Project Caltrans Queuing Analysis indicates that the two (2) study intersections have queues that are adequately accommodated by the existing storage provided for Year 2026 With Project traffic conditions.
- **Year 2050 Project Caltrans Queuing Analysis** The results of the Existing with Project Caltrans Queuing Analysis indicates that the two (2) study intersections have queues that are adequately accommodated by the existing storage provided for Year 2050 With Project traffic conditions.
- **Existing with Project Turn Pocket Queuing Analysis** The results of the Existing with Project Turn Pocket Queuing Analysis 4 indicates that five (5) out of the nine (9) signalized study intersections have queues which exceed the provided storage for Existing With Project traffic conditions. However, for all of the deficient approaches/intersections, the proposed Project either does not contribute to or adds less than one (1) vehicle to the queue, and therefore it has been concluded that improvements related to queueing are not required for Existing With Project traffic conditions.
- *Year 2026 Turn Pocket Queuing Analysis* The results of the Existing with Project Turn Pocket Queuing Analysis indicates that seven (7) out of the nine (9) signalized study intersections have

queues which exceed the provided storage for Year 2026 With Project traffic conditions. However, for a number of deficient approaches, the proposed Project either does not contribute to or adds less than one (1) vehicle to the queue, and therefore it has been concluded that improvements are not required for those approaches. As such, the following four (4) intersections/approaches require improvements related to queuing:

- No. 1: Archibald Avenue at SR-60 WB Ramps
 - Northbound Left-Turn
- No. 2: Archibald Avenue at SR-60 EB Ramps
 - Northbound Right-Turn
- No. 3: Archibald Avenue at Riverside Drive
 - Northbound Left-Turn
 - Westbound Left-Turn
- No. 7: Archibald Avenue at Schaefer Avenue
 - Southbound Left-Turn
 - Southbound Right-Turn
 - Eastbound Left-Turn
 - Westbound Right-Turn

The implementation of planned and/or recommended improvements (detailed in *Section 9.0*) at the intersections of Archibald Avenue at SR-60 EB Ramps (#2), Archibald Avenue at Riverside Drive (#3), and Archibald Avenue at Ontario Ranch Road (#7) will offset the Project's cumulative effects and help improve the queues under near-term (Year 2026) traffic conditions.

- Year 2050 Turn Pocket Queuing Analysis— The results of the Year 2050 Turn Pocket Queuing Analysis indicates that eight (8) out of the nine (9) signalized study intersections have queues which exceed the provided storage for Year 2050 With Project traffic conditions. However, for a number of deficient approaches, the proposed Project either does not contribute to or adds less than one (1) vehicle to the queue, and therefore it has been concluded that improvements are not required for those approaches. As such, the following five (5) intersections/approaches require improvements related to queuing:
 - ➤ No. 1: Archibald Avenue at SR-60 WB Ramps
 - Northbound Left-Turn
 - No. 2: Archibald Avenue at SR-60 EB Ramps
 - Northbound Right-Turn
 - No. 3: Archibald Avenue at Riverside Drive
 - Northbound Left-Turn
 - Westbound Left-Turn
 - No. 5: Archibald Avenue at Chino Avenue
 - Southbound Left-Turn

- No. 7: Archibald Avenue at Schaefer Avenue
 - Southbound Left-Turn
 - Southbound Right-Turn
 - Eastbound Left-Turn
 - Westbound Right-Turn

The implementation of planned and/or recommended improvements (detailed in *Section 9.0*) at the intersections of Archibald Avenue at SR-60 EB Ramps (#2), Archibald Avenue at Riverside Drive (#3), Archibald Avenue at Chino Avenue (#5), and Archibald Avenue at Ontario Ranch Road (#7) will offset the Project's cumulative effects and help improve the queues under long-term (Year 2050) traffic conditions.

- Project Specific Improvements The following Project design features are to be implemented in conjunction with development of the proposed Project to ensure adequate access and egress to the site is provided and have been included in Existing With Project, Year 2026 With Project and Year 2050 With Project traffic conditions:
 - No. 4 Archibald Avenue at Citrine Hills/Project Driveway: Construct west leg and provide one shared eastbound left-turn/through/right-turn lane and one inbound lane. Widen and/or restripe to provide an exclusive northbound left-turn lane. Install a five-phase traffic signal.
- Year 2050 Planned Improvements The following improvements are planned to be implemented by The City of Ontario by Year 2050 traffic conditions and have been included as part of the background traffic conditions:
 - No. 8 Vineyard Avenue at Riverside Drive: Construct south leg and provide one exclusive northbound left-turn lane, a northbound shared through/right lane, and one receiving lane. Restripe the southbound right-turn lane to a shared through/right lane. Widen and/or restripe to provide an exclusive westbound left-turn lane. Modify the existing traffic signal to incorporate eight-phase operation.
- Existing With Project Recommended Intersections Improvements The results of the intersection level of service analyses for Existing With Project peak hour traffic conditions indicate that the twelve (12) study intersections are forecast to continue to operate at acceptable service levels. As there are no deficiencies, no traffic improvements are required under this traffic scenario.
- Year 2026 With Project Recommended Intersections Improvements The following improvements listed below have been identified to either improve the service levels to an acceptable LOS or to offset the effect of cumulative traffic and Project traffic, for Year 2026 With Project traffic conditions:
 - No. 2 Archibald Avenue at SR-60 EB Ramps: Construct a third departure lane on the freeway on-ramp. Modify the existing traffic signal to include a free movement for the northbound right-turn. These improvements are subject to the approval of the Caltrans.

- No. 3 Archibald Avenue at Riverside Drive: Widen and/or restripe the south leg to provide a second northbound left-turn lane. Widen and/or restripe the north leg to provide an exclusive southbound right-turn lane. Widen and/or restripe the west leg to provide a second eastbound left-turn lane, a third eastbound through lane, an exclusive eastbound right-turn lane, and a third westbound departure lane. Widen and/or restripe the east leg to provide a third westbound through lane and a third eastbound departure lane. Modify the existing traffic signal and provide an eastbound right-turn overlap phase. These improvements are subject to the approval of the City of Ontario.
- No. 5 Archibald Avenue at Chino Avenue: Widen and/or restripe the north leg to provide a third southbound through lane. Widen and/or restripe the south leg to provide a third southbound departure lane. Modify the existing traffic signal as needed. These improvements are subject to the approval of the City of Ontario.
- No. 7 Archibald Avenue at Ontario Ranch Road: Restripe the south leg to provide a second northbound left-turn lane, a third northbound through lane, and a third southbound departure lane. Widen and/or restripe the north leg to provide a second southbound left-turn lane, a third southbound through lane, and a third northbound departure lane. Widen and/or restripe the west leg to provide two additional eastbound through lanes and three additional westbound departure lanes. Widen and/or restripe the east leg to provide three additional westbound through lanes and two additional eastbound departure lanes. Modify the existing traffic signal and provide a northbound free-right turn, a southbound right-turn overlap phase, and a westbound right-turn overlap phase. These improvements are subject to the approval of the City of Ontario.
- No. 8 Vineyard Avenue at Riverside Drive: Widen and/or restripe the north leg to provide a second southbound left-turn lane. Widen and/or restripe the east leg to provide a second eastbound departure lane. Modify the existing traffic signal as needed. These improvements are subject to the approval of the City of Ontario.
- Year 2050 With Project Recommended Intersections Improvements The following improvements listed below have been identified to either improve the service levels to an acceptable LOS or to offset the effect of cumulative traffic and Project traffic, for Year 2050 With Project traffic conditions:
 - No. 2 Archibald Avenue at SR-60 EB Ramps: (Same as those identified in Section 9.3.2) Construct a third departure lane on the freeway on-ramp. Modify the existing traffic signal to include a free movement for the northbound right-turn. These improvements are subject to the approval of the Caltrans.
 - No. 3 Archibald Avenue at Riverside Drive: (Same as those identified in Section 9.3.2) Widen and/or restripe the south leg to provide a second northbound left-turn lane. Widen and/or restripe the north leg to provide an exclusive southbound right-turn lane. Widen and/or restripe the west leg to provide a second eastbound left-turn lane, a third eastbound through lane, an exclusive eastbound right-turn lane, and a third westbound

departure lane. Widen and/or restripe the east leg to provide a third westbound through lane and a third eastbound departure lane. Modify the existing traffic signal and provide an eastbound right-turn overlap phase. These improvements are subject to the approval of the City of Ontario.

- No. 5 Archibald Avenue at Chino Avenue: Widen and/or restripe the north leg to provide a third southbound through lane. Widen and/or restripe the south leg to provide a third southbound departure lane. Widen and/or restripe the west leg to provide an exclusive eastbound right-turn lane. Modify the existing traffic signal and provide an eastbound right-turn overlap phase. These improvements are subject to the approval of the City of Ontario.
- No. 7 Archibald Avenue at Ontario Ranch Road: (Same as those identified in Section 9.3.2) Restripe the south leg to provide a second northbound left-turn lane, a third northbound through lane, and a third southbound departure lane. Widen and/or restripe the north leg to provide a second southbound left-turn lane, a third southbound through lane, and a third northbound departure lane. Widen and/or restripe the west leg to provide two additional eastbound through lanes and three additional westbound departure lanes. Widen and/or restripe the east leg to provide three additional westbound through lanes and two additional eastbound departure lanes. Modify the existing traffic signal and provide a northbound free-right turn, a southbound right-turn overlap phase, and a westbound right-turn overlap phase. These improvements are subject to the approval of the City of Ontario.
- No. 8 Vineyard Avenue at Riverside Drive: Widen and/or restripe the north leg to provide a second southbound left-turn lane and an exclusive southbound right-turn lane. Widen and/or restripe the west leg to provide two eastbound through lanes, an exclusive eastbound right-turn lane, and a third westbound departure lane. Widen and/or restripe the east leg to provide a third westbound through lane, an exclusive westbound right-turn lane, and two additional eastbound departure lanes. Modify the existing traffic signal to provide an eight-phase signal. These improvements are subject to the approval of the City of Ontario.
- Project Site Evaluation Access to the Project site, as currently proposed and allowed in the 2008 Specific Plan, will be provided via one (1) full access signalized driveway on Archibald Avenue opposite the Citrine Hills residential development, with secondary "cross access" provided through the adjacent residential communities as planned in the Countryside Specific Plan. It is assumed that secondary vehicular access from Chino Avenue would be provided via the intersection of Chino Avenue and Kinglet Avenue through the area of Neighborhood 4 that is now developed.

A queueing evaluation for Archibald Avenue at Citrine Road/Project Driveway (#4) was also completed to validate the storage requirements of the proposed Project. The provided storage

for the northbound left-turn and the eastbound left/through/right turn are adequate to accommodate the anticipated queues.

• Internal Circulation Evaluation - Access to the Project site for small service/delivery trucks (i.e. UPS and FedEx), trash trucks, and fire trucks will be provided via the Project driveway along Archibald Avenue, which has been evaluated in this report. Our evaluation of the circulation shown on the Project site plan was performed using the Turning Vehicle Templates, developed by Jack E. Leisch & Associates and AutoTURN for AutoCAD computer software that simulates turning maneuvers for various types of vehicles.

Overall, the turning maneuvers for an SU-30 truck, a trash truck, and a fire truck are considered adequate.

• Sight Distance Evaluation - At intersections and/or project driveways, a substantially clear line of sight should be maintained between the driver of a vehicle waiting at the crossroad and the driver of an approaching vehicle. Adequate time must be provided for the waiting vehicle to either cross all lanes of through traffic, cross the near lanes and turn left, or turn right, without requiring through traffic to radically alter their speed. A sight distance evaluation has been performed for project driveway along Archibald Avenue.

Based on the criteria set forth in Table 405.1A of the Caltrans HDM and a posted speed limit of 55 mph on Archibald Avenue, a corner sight distance of 526 feet for right-turning vehicles is required. The sight lines at the proposed Project driveway are expected to be adequate as long as obstructions within the sight triangles are minimized.



DEVELOPMENT ADVISORY BOARD DECISION

May 1, 2023

303 East B Street, Ontario, California 91764 Phone: 909.395.2036 / Fax: 909.395.2420

DECISION NO.: [insert #]

FILE NO.: PMTT22-021 (TTM 20536)

DESCRIPTION: A public hearing to consider Tentative Tract Map No. 20536, subdividing 23.2 acres of land for condominium purposes, into 141 numbered lots and 27 lettered lots to facilitate the development of 265 dwellings, located approximately 875 feet south of the intersection of Riverside Drive and Archibald Avenue, within the Planning Area 1 Neighborhood 2 of the Countryside Specific Plan (APN: 0218-111-60 and 0218-111-61); **submitted by RB Ontario LLC. Planning Commission action is required.**

PART 1: BACKGROUND & ANALYSIS

RB ONTARIO LLC, (herein after referred to as "Applicant") has filed an application requesting approval of a Subdivision (Tentative Tract Map No. 20536), File No. PMTT22-021, as described in the subject of this Decision (herein after referred to as "Application" or "Project").

PROJECT SETTING: The Project site is comprised of 23.2 acres of land located approximately 875 feet south of the intersection of Riverside Drive and Archibald Avenue, and is depicted in Exhibit A: Project Location Map, attached. Existing land uses, Policy Plan (general plan) and zoning designations, and specific plan land uses on and surrounding the project site are as follows:

	Existing Land Use	Policy Plan Land Use Designation	Zoning Designation	Specific Plan Land Use Designation
Site:	Agriculture	Medium Density Residential (MDR; 11.1 – 25.0 du/ac); Low Medium Density Residential (LMDR; 5.1 – 11.0 du/ac)	Countryside Specific Plan (Planning Area 1)	Neighborhood 2 [RD-6,000]
North:	Multiple Family Residential	Medium Density Residential (MDR; 11.1 – 25.0 du/ac)	MDR-18 (Medium Density Residential - 11.1 – 18.0 du/ac)	N/A
South:	Single Family Residential, Agriculture	Low Density Residential (LDR; 2.1 – 5.0 du/ac)	Countryside Specific Plan (Planning Area 2)	Neighborhood 4 [RD-5,000]

	Existing Land Use	Policy Plan Land Use Designation	Zoning Designation	Specific Plan Land Use Designation
East:	Multiple Family Residential	Medium Density Residential (MDR; 11.1 – 25.0 du/ac)	MDR-18 (Medium Density Residential - 11.1 – 18.0 du/ac)	N/A
West:	Single Family Residential, Recreation	Low Density Residential (LDR; 2.1 – 5.0 du/ac)	Countryside Specific Plan (Planning Area 1)	Neighborhood 1 [RD-5,500]

PROJECT ANALYSIS:

(1) <u>Background</u> — The Countryside Specific Plan (File No. PSP04-001) was approved, and the related Environmental Impact Report ("Certified EIR"; State Clearinghouse No. 2004071001) was certified by the City Council on April 18, 2006. The Countryside Specific Plan established the land use designations, development standards, and design guidelines on 178 gross acres of land, which included the potential development of 819 dwelling units and approximately 9.4 acres of paseos and parks throughout the Specific Plan Area.

On August 16, 2022, the City Council certified The Ontario Plan 2050 Update Supplemental Environmental Impact Report ("SEIR") in conjunction with The Ontario Plan 2050 ("TOP 2050") (File No. PGPA20-002) General Plan update. Within the TOP 2050 and SEIR, the Project site land use was designated and analyzed as Low Medium Density Residential (5.1 to 11.0 du/ac) and Medium Density Residential (11.1 to 25.0 du/ac). The previous land use designation was Low Density Residential (2.1 to 5.0 du/ac).

On June 9, 2022, the Applicant submitted applications for a Specific Plan Amendment ("SPA") (File No. PSPA22-002) and Tentative Tract Map No. 20536 (File No. PMTT22-021) to facilitate the construction of 265 single-family and multiple-family dwellings on the Project site.

(2) <u>Specific Plan Amendment</u> — Pursuant to Development Code Table 2.02-1: Review Matrix, the Planning Commission is the advisory authority for specific plan amendments (SPA) and the City Council is the approving authority. The Project is associated with the SPA, a request to amend the Countryside Specific Plan Neighborhood 2 regulations to increase the number of allowable dwelling units to be consistent with the densities identified in The Ontario Plan 2050 ("TOP 2050") Policy Plan (General Plan) land use plan. The SPA proposes to delineate Neighborhood 2 into three areas, Neighborhoods 2a, 2b and 2c, include 3 residential Cluster Court types, and an update to park and open space area calculations. Proposed Neighborhoods 2a, 2b and 2c are intended for development of single-family detached units and row townhome units. The SPA is tentatively scheduled for the May 23, 2023, Planning Commission meeting for consideration.

- (3) <u>Tentative Tract Map</u> The proposed Project would subdivide two existing agricultural parcels into 141 numbered lots and 27 lettered lots (see Exhibit B: Tentative Tract Map). The numbered lots would accommodate 56 single-family detached parcels, 83 Cluster Court 3 single-family detached parcels, and 126 attached Row Townhome units on two parcels. The proposed lettered lots would accommodate park land, private recreation area, private drives, and private alleys. The tentative tract map also includes dedication of easements for reciprocal access, neighborhood edges, utilities, solid waste collection and public services.
- (4) <u>Site Design</u> The Project site is rectangular in shape with the proposed parcels and private drives in a grid pattern. Residential parcels will border the Project perimeter with the exception of the north half of the west perimeter where an existing park will be expanded into the Project site. The subdivision is designed with 24 feet wide private drives throughout and will provide direct access to single family driveways or common alleys for the Cluster Court 3 and Row Townhome dwelling units. Lot C, proposed as the subdivision's recreational center, is centrally located north of Private Drive 'J' and near the entry drive from Archibald Avenue.
- (5) <u>Site Access/Circulation</u> The Project will be accessed from Archibald Avenue to the east, Welsummer Avenue to the south and Lewiston Street to the west. Interior Private Drives 'B', 'C', 'D' and 'F' create a loop road for the subdivision. Private Drives 'G', 'H', 'I' and 'J' intersect the loop road and creates smaller residential blocks as well as provide access to a future recreational amenity.
- (6) <u>Utilities (drainage, sewer)</u> Public utilities (water and sewer) are available to serve the Project. Furthermore, the Applicant has submitted a Preliminary Water Quality Management Plan ("PWQMP"), which establishes the Project's compliance with storm water discharge/water quality requirements. The PWQMP includes site design measures that capture runoff and pollutant transport by minimizing impervious surfaces and maximizes low impact development ("LID") best management practices ("BMPs"), such as retention and infiltration, biotreatment, and evapotranspiration. The PWQMP proposes the use of the Mill Creek Wetland BMP, as planned in the NMC Builders, LLC, Stormwater Treatment Allocation Distribution Table, for stormwater retention and treatment. Any overflow drainage will be conveyed to the public street by way of parkway drains and culverts.

PUBLIC NOTIFICATION: Public notification is not required, as the Development Advisory Board is acting in its capacity as an advisory body to the Planning Commission. Public notification is required prior to the Planning Commission hearing on the Project.

CORRESPONDENCE: As of the preparation of this Decision, Planning Department staff has not received any written or verbal communications from the owners of properties surrounding the project site or from the public in general, regarding the subject application.

AGENCY/DEPARTMENT REVIEWS: Each City agency/department has been provided the opportunity to review and comment on the subject application and recommend conditions of approval to be imposed upon the application. At the time of the Decision preparation, recommended conditions of approval were provided and are included with this Decision.

AlrPORT LAND USE COMPATIBILITY PLAN (ALUCP) COMPLIANCE: The California State Aeronautics Act (Public Utilities Code Section 21670 et seq.) requires that an Airport Land Use Compatibility Plan be prepared for all public use airports in the State; and requires that local land use plans and individual development proposals must be consistent with the policies set forth in the adopted Airport Land Use Compatibility Plan.

On April 19, 2011, the City Council of the City of Ontario approved and adopted the ONT ALUCP, establishing the Airport Influence Area for Ontario International Airport, which encompasses lands within parts of San Bernardino, Riverside, and Los Angeles Counties, and limits future land uses and development within the Airport Influence Area, as they relate to noise, safety, airspace protection, and overflight impacts of current and future airport activity. As the recommending body for the Project, the Development Advisory Board has reviewed and considered the facts and information contained in the Application and supporting documentation against the ONT ALUCP compatibility factors, including [1] Safety Criteria (ONT ALUCP Table 2-2) and Safety Zones (ONT ALUCP Map 2-2), [2] Noise Criteria (ONT ALUCP Table 2-3) and Noise Impact Zones (ONT ALUCP Map 2-3), [3] Airspace protection Zones (ONT ALUCP Map 2-4), and [4] Overflight Notification Zones (ONT ALUCP Map 2-5). As a result, the Development Advisory Board, therefore, finds and determines that the Project, when implemented in conjunction with the conditions of approval, will be consistent with the policies and criteria set forth within the ONT ALUCP.

COMPLIANCE WITH THE ONTARIO PLAN: The proposed Project is consistent with the principles, goals and policies contained within the Vision, Governance, Policy Plan (general plan), and City Council Priorities components of The Ontario Plan ("TOP"). More specifically, the goals and policies of TOP that are furthered by the proposed Project are as follows:

(1) <u>City Council Goals</u>.

- Invest in the Growth and Evolution of the City's Economy
- Focus Resources in Ontario's Commercial and Residential Neighborhoods
- Invest in the City's Infrastructure (Water, Streets, Sewers, Parks, Storm Drains and Public Facilities)
- Ensure the Development of a Well Planned, Balanced, and Self-Sustaining Community in the New Model Colony

(2) <u>Vision</u>.

Distinctive Development:

- Commercial and Residential Development
- > Development quality that is broadly recognized as distinctive and not exclusively tied to the general suburban character typical of much of Southern California.

(3) <u>Governance</u>.

Decision Making:

- Goal G1: Sustained decision-making that consistently moves Ontario towards its Vision by using The Ontario Plan as a framework for assessing choices.
- ➤ <u>G 1-2. Long-term Benefit</u>. We require decisions to demonstrate and document how they add value to the community and support the Ontario Vision.

(4) <u>Policy Plan (General Plan)</u>

Land Use Element:

- <u>Goal LU-1 Balance</u>: A community that has a spectrum of housing types and price ranges that match the jobs in the City and that make it possible for people to live and work in Ontario and maintain a quality of life.
- ➤ <u>LU-1.1 Strategic Growth</u>. We concentrate growth in strategic locations that help create place and identity, maximize available and planned infrastructure, foster the development of transit, and support the expansion of the active and multimodal transportation networks throughout the City.
- ➤ <u>LU-1.6 Complete Community</u>. We incorporate a variety of land uses and building types in our land use planning efforts that result in a complete community where residents at all stages of life, employers, workers, and visitors have a wide spectrum of choices of where they can live, work, shop and recreate within Ontario.
- Goal LU-2 Compatibility: Compatibility between a wide range of uses and a resultant urban patterns and forms.
- ➤ <u>LU-2.6 Infrastructure Compatibility</u>. We require infrastructure to be aesthetically pleasing and in context with the community character.

Housing Element:

• Goal H-2 Housing Supply & Diversity: Diversity of types of quality housing that are affordable to a range of household income levels, accommodate changing demographics, and support and reinforce the economic sustainability of Ontario.

- ➤ <u>H-2.4 Ontario Ranch</u>. We support a premier lifestyle community in the Ontario Ranch, distinguished by diverse housing, highest design quality, and cohesive and highly amenitized neighborhoods.
- ➤ <u>H-2.5 Housing Design</u>. We require architectural excellence through adherence to City design guidelines, thoughtful site planning, environmentally sustainable practices, and other best practices.

Community Economics Element:

- Goal CE-1 Complete Community: A complete community that provides for all incomes and stages of life.
- ➤ <u>CE-1.6 Diversity of Housing</u>. We collaborate with residents, housing providers, and the development community to provide housing opportunities for every stage of life; we plan for a variety of housing types and price points to encourage the development of housing supportive of our efforts to attract business in growing sectors of the community while being respectful of existing viable uses.
- Goal CE-2 Placemaking: A City of distinctive neighborhoods, districts, corridors, and centers where people choose to be.
- ➤ <u>CE-2.1 Development Projects</u>. We require new development and redevelopment to create unique, high-quality places that add value to the community.
- ➤ <u>CE-2.2 Development Review</u>. We require those proposing new development and redevelopment to demonstrate how their projects will create appropriately unique, functional, and sustainable places that will compete well with their competition within the region.
- ➤ <u>CE-2.4 Protection of Investment</u>. We require that new development and redevelopment protect existing investment by providing architecture and urban design of equal or greater quality.
- ➤ <u>CE-2.5 Private Maintenance</u>. We require adequate maintenance, upkeep, and investment in private property because proper maintenance on private property protects property values.

Safety Element:

• Goal S-1 Seismic & Geologic Hazards: Minimized risk of injury, loss of life, property damage, and economic and social disruption caused by earthquake-induced and other geologic hazards.

> S-1.1 Implementation of Regulations and Standards. We require that all new habitable structures be designed in accordance with the most recent California Building Code adopted by the City, including provisions regarding lateral forces and grading.

Community Design Element:

- <u>Goal CD-2 Design Quality</u>: A high level of design quality resulting in neighborhoods, public spaces, parks, and streetscapes that are attractive, safe, functional, human-scale, and distinct.
- ➤ <u>CD-2.1 Quality Building Design and Architecture</u>. We encourage all development projects to convey visual interest and character through:
- Building volume, massing, and height to provide context-appropriate scale and proportion;
- A true architectural style which is carried out in plan, section, and elevation through all aspects of the building and site design and appropriate for its setting; and
- Exterior building materials that are articulated, high quality, durable, and appropriate for the architectural style.
- ➤ <u>CD-2.2 Neighborhood Design</u>. We create distinct residential neighborhoods that promote a sense of community and identity by emphasizing access, connectivity, livability, and social interaction through such elements as:
- A pattern of smaller, walkable blocks that promote activity, safety, and access to nearby amenities and services;
- Varied parcel sizes and lot configurations to accommodate a diversity of housing types;
- Traffic calming measures to slow traffic and promote walkability while maintaining acceptable traffic flows and emergency evacuation access;
- Floor plans that encourage views onto the street and de-emphasize the visual and physical dominance of garages (introducing the front porch as the "outdoor living room"), as appropriate; and
- Landscaped parkways, with sidewalks separated from the curb and designed to maximize safety, comfort, and aesthetics for all users.
- ➤ <u>CD-2.7 Sustainability</u>. We collaborate with the development community to design and build neighborhoods, streetscapes, sites, outdoor spaces, landscaping, and buildings to reduce energy demand through solar orientation, maximum use of natural daylight, passive solar and natural ventilation, building form, mechanical and structural systems, building materials, and construction techniques.
- ➤ <u>CD-2.8 Safe Design</u>. We incorporate defensible space design into new and existing developments to ensure the maximum safe travel and visibility on pathways, corridors, and open space and at building entrances and parking areas by avoiding

physically and visually isolated spaces, maintaining visibility and accessibility, and using lighting.

- ➤ <u>CD-2.9 Landscape Design</u>. We encourage durable, sustainable, and drought-tolerant landscaping materials and designs that enhance the aesthetics of structures, create and define public and private spaces, and provide shade and environmental benefits.
- ➤ <u>CD-2.10 Parking Areas</u>. We require all development, including single-family residential, to minimize the visual impact of surface, structured, and garage parking areas visible from the public realm in an aesthetically pleasing, safe and environmentally sensitive manner. Examples include:
- Surface parking: Shade trees, pervious surfaces, urban run-off capture and infiltration, and pedestrian paths to guide users through the parking field;
- Garage parking: providing access to single-family residential garages through alley access, recessing garages from the frontage to emphasize front doors or active living spaces.
- ➤ <u>CD-2.11 Entry Statements</u>. We encourage the inclusion of amenities, signage, and landscaping at the entry to neighborhoods, commercial centers, mixed use areas, industrial developments, and public places that reinforce them as uniquely identifiable places.
- ➤ <u>CD-2.12 Site and Building Signage</u>. We encourage the use of sign programs that utilize complementary materials, colors, and themes. Project signage should be designed to effectively communicate and direct users to various aspects of the development and complement the character of the structures.
- ➤ <u>CD-2.13 Entitlement Process</u>. We work collaboratively with all stakeholders to ensure a high degree of certainty in the efficient review and timely processing of all development plans and permits.
- <u>Goal CD-5 Protection of Investment</u>: A sustained level of maintenance and improvement of properties, buildings, and infrastructure that protects the property values and encourages additional public and private investments.
- ➤ <u>CD-5.1 Maintenance of Buildings and Property</u>. We require all public and privately-owned buildings and property (including trails and easements) to be properly and consistently maintained.
- ➤ <u>CD-5.2 Maintenance of Infrastructure</u>. We require the continual maintenance of infrastructure.

HOUSING ELEMENT COMPLIANCE: The Project is consistent with the Housing Element of the Policy Plan (general plan) component of The Ontario Plan, as the project site is not one

of the properties in the Housing Element Sites contained in Tables B-1 and B-2 (Housing Element Sites Inventory) of the Housing Element Technical Report.

PART 2: RECITALS

WHEREAS, the Application is a Project pursuant to the California Environmental Quality Act (Public Resources Code Section 21000 et seq.) ("CEQA") and an initial study has been prepared to determine possible environmental impacts; and

WHEREAS, the Countryside Specific Plan Environmental Impact Report (State Clearinghouse No. 2004071001) was certified on April 18, 2006, (hereinafter referred to as "Certified EIR"), in which development and use of the Project site was discussed; and

WHEREAS, the Planning Director of the City of Ontario prepared and approved for attachment to the certified Environmental Impact Report, an Addendum to the Certified EIR (hereinafter referred to as "EIR Addendum") in accordance with the requirements of the California Environmental Quality Act of 1970, together with State and local guidelines implementing said Act, all as amended to date (collectively referred to as "CEQA"); and

WHEREAS, the environmental impacts of this Project were thoroughly analyzed in the EIR Addendum, which concluded that implementation of the Project could result in a number of significant effects on the environment that were previously analyzed in the Certified EIR, and that the Certified EIR identified mitigation measures that would reduce each of those significant effects to a less-than-significant level; and

WHEREAS, the City's "Local Guidelines for the Implementation of the California Environmental Quality Act (CEQA)" provide for the use of a single environmental assessment in situations where the impacts of subsequent projects are adequately analyzed; and

WHEREAS, Ontario Development Code Table 2.02-1 (Review Matrix) grants the Development Advisory Board (hereinafter referred to as "DAB") the responsibility and authority to review and make recommendation to the Planning Commission on the subject Application; and

WHEREAS, all members of the DAB of the City of Ontario were provided the opportunity to review and comment on the Application, and no comments were received opposing the proposed development; and

WHEREAS, the Project has been reviewed for consistency with the Housing Element of the Policy Plan component of The Ontario Plan, as State Housing Element law (as prescribed in Government Code Sections 65580 through 65589.8) requires that development projects must be consistent with the Housing Element, if upon consideration of all its aspects, it is found to further the purposes, principals, goals, and policies of the Housing Element; and

WHEREAS, the Project is located within the Airport Influence Area of Ontario International Airport, which encompasses lands within parts of San Bernardino, Riverside, and Los Angeles Counties, and is subject to, and must be consistent with, the policies and criteria set forth in the Ontario International Airport Land Use Compatibility Plan (hereinafter referred to as "ONT ALUCP"), which applies only to jurisdictions within San Bernardino County, and addresses the noise, safety, airspace protection, and overflight impacts of current and future airport activity; and

WHEREAS, City of Ontario Development Code Division 2.03 (Public Hearings) prescribes the manner in which public notification shall be provided and hearing procedures to be followed, and all such notifications and procedures have been completed; and

WHEREAS, as the first action on the Project, on May 1, 2023, the DAB issued a Decision recommending the Planning Commission adopt, the EIR Addendum, finding that the proposed Project introduces no new significant environmental impacts and applying all previously adopted mitigation measures to the Project, which were incorporated by reference; and

WHEREAS, on May 1, 2023, the DAB of the City of Ontario conducted a hearing on the Application and concluded said hearing on that date; and

WHEREAS, approval of this Project is contingent upon the City Council approving a Specific Plan Amendment (File No. PSPA22-002), Development Agreement (File No. PDA22-005 and an EIR Addendum to the Countryside Specific Plan Environmental Impact Report (State Clearinghouse No. SCH# 2004071001), which was certified on April 18, 2006; and

WHEREAS, all legal prerequisites to the adoption of this Decision have occurred.

PART 3: THE DECISION

NOW, THEREFORE, IT IS HEREBY FOUND, DETERMINED AND DECIDED by the Development Advisory Board of the City of Ontario as follows:

SECTION 1: Environmental Determination and Findings. As the recommending body for the Project, the DAB has reviewed and considered the information contained in the Addendum, the initial study, and the administrative record for the Project, including all written and oral evidence provided during the comment period. Based upon the facts and information contained in the Addendum, the initial study, and the administrative record, including all written and oral evidence presented to the DAB, the DAB finds as follows:

(1) The environmental impacts of the Project were reviewed in conjunction with an Addendum to Countryside Specific Plan Environmental Impact Report (State

Clearinghouse No. 2004071001; certified by the Ontario City Council on April 18, 2006), in conjunction with File Nos. PSPA22-002 and PMTT22-021; and

- (2) The EIR Addendum and administrative record have been completed in compliance with CEQA, the State CEQA Guidelines, and the City of Ontario Local CEQA Guidelines; and
- (3) The City's "Guidelines for the Implementation of the California Environmental Quality Act (CEQA)" provide for the use of a single environmental assessment in situations where the impacts of subsequent projects are adequately analyzed. This Application introduces no new significant environmental impacts; and
- (4) All previously adopted mitigation measures shall be a condition of project approval, as they are applicable to the Project, and are incorporated herein by this reference; and
- (5) The EIR Addendum contains a complete and accurate reporting of the environmental impacts associated with the Project, and reflects the independent judgment of the Development Advisory Board; and
- (6) There is no substantial evidence in the administrative record supporting a fair argument that the Project may result in significant environmental impacts.
- <u>SECTION 2</u>: <u>Subsequent or Supplemental Environmental Review Not Required.</u> Based on the EIR Addendum, all related information presented to the DAB, and the specific findings set forth in Section 1, above, the DAB finds that the preparation of a subsequent or supplemental Certified EIR is not required for the Project, as the Project:
- (1) Does not constitute substantial changes to the Certified EIR that will require major revisions to the Certified EIR due to the involvement of new significant environmental effects or a substantial increase in the severity of previously identified significant effects; and
- (2) Does not constitute substantial changes with respect to the circumstances under which the Certified EIR was prepared, that will require major revisions to the Certified EIR due to the involvement of new significant environmental effects or a substantial increase in the severity of the previously identified significant effects; and
- (3) Does not contain new information of substantial importance that was not known and could not have been known with the exercise of reasonable diligence at the time the Certified EIR was certified/adopted, that shows any of the following:
- (a) The Project will have one or more significant effects not discussed in the Certified EIR; or

- (b) Significant effects previously examined will be substantially more severe than shown in the Certified EIR; or
- (c) Mitigation measures or alternatives previously found not to be feasible would in fact be feasible and would substantially reduce one or more significant effects of the Project, but the City declined to adopt such measures; or
- (d) Mitigation measures or alternatives considerably different from those analyzed in the Certified EIR would substantially reduce one or more significant effects on the environment, but which the City declined to adopt.
- <u>SECTION 3</u>: <u>Concluding Facts and Reasons</u>. Based upon the substantial evidence presented to the DAB during the above-referenced hearing and upon the facts and information set forth in Parts I (Background and Analysis) and II (Recitals), above, and the determinations set forth in Sections 1 through 2, above, the DAB hereby concludes as follows:
- (1) The proposed Tentative Tract Map is consistent with the goals, policies, plans, and exhibits of the Vision, Policy Plan (General Plan), and City Council Priorities components of The Ontario Plan, and applicable area and specific plans, and planned unit developments. The proposed Tentative Tract Map is located within the Low Medium Density Residential and Medium Density Residential land use districts of the Policy Plan Land Use Map, and the Countryside Specific Plan. The proposed subdivision is consistent with the goals, policies, plans, and exhibits of the Vision, Policy Plan (General Plan), and City Council Priorities components of The Ontario Plan, as the Project will contribute to providing "a spectrum of housing types and price ranges that match the jobs in the City, and that make it possible for people to live and work in Ontario and maintain a quality of life" (Goal LU-1). Furthermore, the Project will promote the City's policy to "incorporate a variety of land uses and building types in our land use planning efforts that result in a complete community where residents at all stages of life, employers, workers, and visitors have a wide spectrum of choices of where they can live, work, shop, and recreate within Ontario" (Policy LU-1.6 Complete Community); and
- (2) The design or improvement of the proposed Tentative Tract/Parcel Map is consistent with the goals, policies, plans and exhibits of the Vision, Policy Plan (General Plan), and City Council Priorities components of The Ontario Plan, and applicable specific plans and planned unit developments. The proposed Tentative Tract Map is located within the Low Medium Density Residential and Medium Density Residential land use districts of the Policy Plan Land Use Map, and the Countryside Specific Plan. The proposed design or improvement of the subdivision is consistent with the goals, policies, plans, and exhibits of the Vision, Policy Plan (General Plan), and City Council Priorities components of The Ontario Plan, as the Project will contribute to providing "[a] high level of design quality resulting in neighborhoods, commercial areas, public spaces, parks, and streetscapes that are attractive, safe, functional, human-scale, and distinct" (Goal CD-2). Furthermore, the Project will promote the City's policy to "create distinct residential

neighborhoods that promote a sense of community and identity by emphasizing access, connectivity, livability, and social interaction through such elements as:

- A pattern of smaller, walkable blocks that promote activity, safety, and access to nearby amenities and services;
- Varied parcel sizes and lot configurations to accommodate a diversity of housing types;
- Traffic calming measures to slow traffic and promote walkability while maintaining acceptable traffic flows and emergency evacuation access;
- Floor plans that encourage views onto the street and de-emphasize the visual and physical dominance of garages (introducing the front porch as the "outdoor living room"), as appropriate; and
- Landscaped parkways, with sidewalks separated from the curb and designed to maximize safety, comfort, and aesthetics for all users." (Policy CD-2.2 Neighborhood Design); and
- (3) The site is physically suitable for the type of development proposed. The Project site meets the minimum lot area and dimensions of the Countryside Specific Plan, and is physically suitable for the type of residential development proposed in terms of zoning, land use and development activity proposed, and existing and proposed site conditions; and
- (4) The site is physically suitable for the density/intensity of development proposed. The Project site is proposed for residential development at a density of 8.86 DUs/acre for Low Medium Density Residential, and 11.73 DUs/acre for Medium Density Residential]. The Project site meets the minimum lot area and dimensions of the Countryside Specific Plan and is physically suitable for this proposed density / intensity of development; and
- (5) The design of the subdivision or the proposed improvements thereon, are not likely to cause substantial environmental damage, or substantially and avoidably injure fish or wildlife, or their habitat. The Project site is not located in an area that has been identified as containing species identified as a candidate, sensitive, or special status species in local or regional plans, policies or regulations or by the California Department of Fish and Wildlife or the U.S. Fish and Wildlife Service, nor does the site contain any riparian habitat or other sensitive natural community, and no wetland habitat is present on site; therefore, the design of the subdivision, or improvements proposed thereon, are not likely to cause substantial environmental damage, or substantially and avoidably injure fish or wildlife, or their habitat; and
- (6) The design of the subdivision, or the type of improvements thereon, are not likely to cause serious public health problems. The design of the proposed subdivision, and the residential improvements existing or proposed on the Project site, are not likely to cause serious public health problems, as the Project is not anticipated to involve the transport, use, or disposal of hazardous materials during either construction or Project implementation, include the use of hazardous materials or volatile fuels, nor are there any known stationary commercial or industrial land uses within close proximity to the subject

Development Advisory Decision File No. PMTT22-021 (TTM 20536) May 1, 2023

site that use/store hazardous materials to the extent that they would pose a significant hazard to visitors or occupants to the Project site; and

(7) The design of the subdivision, or the type of improvements thereon, will not conflict with easements acquired by the public at large for access through, or use of property within, the proposed subdivision. The proposed subdivision has provided for all necessary public easements and dedications for access through, or use of property within, the proposed subdivision. Furthermore, all such public easements and dedications have been designed pursuant to: (a) the requirements of the Policy Plan component of The Ontario Plan and applicable area plans; (b) applicable specific plans or planned unit developments; (c) applicable provisions of the City of Ontario Development Code; (d) applicable master plans and design guidelines of the City; and (e) applicable Standard Drawings of the City.

<u>SECTION 4</u>: <u>Development Advisory Board Action</u>. Based on the findings and conclusions set forth in Sections 1 through 3, above, the DAB hereby recommends the Planning Commission APPROVES the Application subject to each and every condition set forth in the Conditions of Approval included as Attachment A of this Decision, and incorporated herein by this reference.

<u>SECTION 5</u>: <u>Indemnification</u>. The Applicant shall agree to defend, indemnify and hold harmless, the City of Ontario or its agents, officers, and employees from any claim, action or proceeding against the City of Ontario or its agents, officers or employees to attack, set aside, void or annul this approval. The City of Ontario shall promptly notify the applicant of any such claim, action or proceeding, and the City of Ontario shall cooperate fully in the defense.

<u>SECTION 6</u>: <u>Custodian of Records</u>. The documents and materials that constitute the record of proceedings on which these findings have been based are located at the City of Ontario City Hall, 303 East "B" Street, Ontario, California 91764. The custodian for these records is the City Clerk of the City of Ontario. The records are available for inspection by any interested person, upon request.

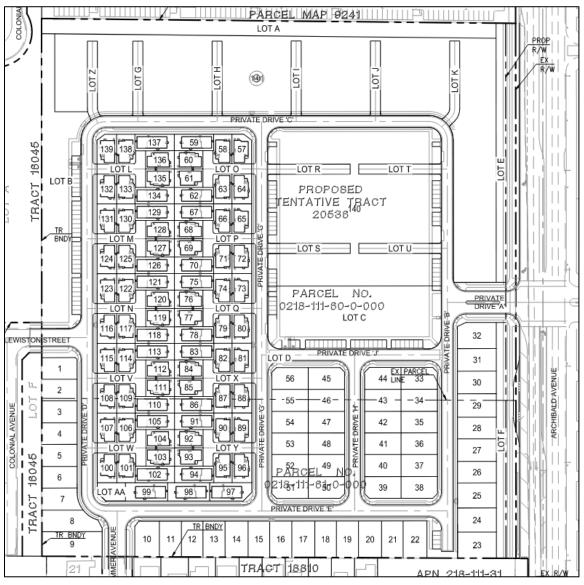
APPROVED AND ADOPTED this 1st day of May 2023.

Development Advisory Board Chairman

Exhibit A: PROJECT LOCATION MAP



Exhibit B: TENTATIVE TRACT MAP NO. 20536



LEGEND	
TRACT BOUNDARY	
PROPOSED LOT	
EXISTING RIGHT-OF-WAY	
PROPOSED RIGHT-OF-WAY	
EXISTING EASEMENT	
EXISTING WATER	
PROPOSED WATER	w
EXISTING SEWER	s
PROPOSED SEWER	s
EXISTING RECLAIMED WATER	
EXISTING STORM DRAIN	
PROPOSED STORM DRAIN	
TRASH ENCLOSURE	<u> </u>
TRANSFORMER	

ZONING

EXISTING ZONING: COUNTRY-SIDE SPECIFIC PLAN ZONE
EXISTING LAND USE: AGRICULTURAL
PROPOSED LAND USE: SINGLE FAMILY ATTACHED & DETACHED
PROPOSED DENSITY: TOP 2:050 LOW MEDIUM AND MEDIUM DENSITY
PROVUED OFF--STREET PARKING:

LETTERED LOT SUMMARY

 LETTERED LOTS:
 27 LOTS

 TOTAL AREA FOR LETTERED LOTS:
 8.41 AC

 TOTAL AREA FOR PRINATE DRIVE AISLES & ALLEYS:
 5.44 AC

 TOTAL AREA FOR OPEN SPACE/PARK AREA:
 2.97 AC



NUMBERED LOT SUMMARY ATTACHED RESIDENTIAL

NUMBER OF LOTS: 141 LOTS

NUMBER OF UNITS: 265 UNITS

MAXIMUM AREA: 149,796 SF

AVERAGE AREA: 2,081 SF

AVERAGE AREA: 4,452 SF

TOTAL AREA: 14.30 AC

TENTATIVE TRACT MAP SUMMARY

 NUMBERED LOTS:
 141 LOTS

 LETTERED LOTS:
 27 LOTS

 TOTAL AREA GROSS:
 23.2 & C

 TOTAL AREA TO SE DEDICATED:
 22.7 AC

 TOTAL AREA TO SE NUMBERED LOTS:
 14.30 AC

 TOTAL AREA FOR INTERED LOTS:
 8.41 AC

Development Advisory Decision
File No. PMTT22-021 (TTM 20536)
May 1, 2023

Attachment A: Conditions of Approval

(Conditions of Approval follow this page)



LAND DEVELOPMENT DIVISION CONDITIONS OF APPROVAL

303 East B Street, Ontario, California 91764 Phone: 909.395.2036 / Fax: 909.395.2420

Date Prepared: 3/27/2023

File No: PMTT22-021

Related Files: PSPA22-002

Project Description: Tentative Tract Map No. 20536, subdividing 23.2 acres of land for condominium purposes, into 141 numbered lots and 27 lettered lots to facilitate the development of 265 dwellings, located approximately 875 feet south of the intersection of Riverside Drive and Archibald Avenue, within the Planning Area 1 Neighborhood 2 of the Countryside Specific Plan; (APNs: 0218-111-60 and 0218-111-61); **submitted by RB Ontario LLC.**

Prepared By: Edmelynne V. Hutter

<u>Phone</u>: 909.395.2429 (direct) Email: ehutter@ontarioca.gov

The Planning Department, Land Development Section, conditions of approval applicable to the above-described Project, are listed below. The Project shall comply with each condition of approval listed below:

- **1.0 Standard Conditions of Approval.** The project shall comply with the *Standard Conditions* for New Development, adopted by City Council Resolution No. 2017-027 on April 18, 2017. A copy of the *Standard Conditions* for New Development may be obtained from the Planning Department or City Clerk/Records Management Department.
- **2.0 Special Conditions of Approval.** In addition to the *Standard Conditions for New Development* identified in condition no. 1.0, above, the project shall comply with the following special conditions of approval:

2.1 Time Limits.

(a) Tentative Tract Map approval shall become null and void 2 years following the effective date of application approval, unless the final parcel/tract map has been recorded, or a time extension has been approved by the Planning Commission pursuant to Development Code Section 2.02.025 (Time Limits and Extensions). This Permit does not supersede any individual time limits specified herein for performance of specific conditions or improvements.

2.2 <u>Subdivision Map</u>.

(a) The Final Tract Map shall be in conformance with the approved Tentative Tract Map on file with the City. Variations rom the approved Tentative Tract Map may be reviewed and approved by the Planning Department. A substantial variation from the approved Tentative Tract Map may require review and approval by the Planning Commission, as determined by the Planning Director.

- **(b)** Tentative Tract Map approval shall be subject to all conditions, requirements and recommendations from all other departments/agencies provided on the attached reports/memorandums.
- **(c)** The subject Tentative Tract Map for condominium purposes shall require the recordation of a condominium plan subsequent to the recordation of the Final Tract Map and CC&Rs.
- (d) Pursuant to California Government Section 66474.9, the subdivider agrees that it will defend, indemnify, and hold harmless the City of Ontario or its agents, officers and employees from any claim, action or proceeding against the City of Ontario or its agents, officers or employees to attack, set aside, void or annul any approval of the City of Ontario, whether by its City Council, Planning Commission or other authorized board or officer of this subdivision, which action is brought within the time period provided for in Government Code Section 66499.37. The City of Ontario shall promptly notify the subdivider of any such claim, action or proceeding and the City of Ontario shall cooperate fully in the defense.
- **2.3** <u>General Requirements.</u> The Project shall comply with the following general requirements:
- (a) All construction documentation shall be coordinated for consistency, including, but not limited to, architectural, structural, mechanical, electrical, plumbing, landscape and irrigation, grading, utility and street improvement plans. All such plans shall be consistent with the approved entitlement plans on file with the Planning Department.
- **(b)** The project site shall be developed in conformance with the approved plans on file with the City. Any variation from the approved plans must be reviewed and approved by the Planning Department prior to building permit issuance.
- **(c)** The herein-listed conditions of approval from all City departments shall be included in the construction plan set for project, which shall be maintained on site during project construction.

2.4 <u>Landscaping</u>.

- (a) The Project shall provide and continuously maintain landscaping and irrigation systems in compliance with the provisions of Ontario Development Code Division 6.05 (Landscaping).
- **(b)** Comply with the conditions of approval of the Planning Department; Landscape Planning Division.
- **(c)** Landscaping shall not be installed until the Landscape and Irrigation Construction Documentation Plans required by Ontario Development Code Division 6.05 (Landscaping) have been approved by the Landscape Planning Division.
- **(d)** Changes to approved Landscape and Irrigation Construction Documentation Plans, which affect the character or quantity of the plant material or irrigation

File No.: PMTT22-021

system design, shall be resubmitted for approval of the revision by the Landscape Planning Division, prior to the commencement of the changes.

2.5 Walls and Fences.

(a) All Project walls and fences shall comply with the requirements of Ontario Development Code Division 6.02 (Walls, Fences and Obstructions).

2.6 Parking, Circulation and Access.

- (a) The Project shall comply with the applicable off-street parking, loading and lighting requirements of City of Ontario Development Code Division 6.03 (Off-Street Parking and Loading).
- **(b)** All drive approaches shall be provided with an enhanced pavement treatment. The enhanced paving shall extend from the back of the approach apron, into the site, to the first intersecting drive aisle or parking space.
- (c) Areas provided to meet the City's parking requirements, including off-street parking and loading spaces, access drives, and maneuvering areas, shall not be used for the outdoor storage of materials and equipment, nor shall it be used for any other purpose than parking.
- (d) The required number of off-street parking spaces and/or loading spaces shall be provided at the time of site and/or building occupancy. All parking and loading spaces shall be maintained in good condition for the duration of the building or use.
- **(e)** Parking spaces specifically designated and conveniently located for use by the physically disabled shall be provided pursuant to current accessibility regulations contained in State law (CCR Title 24, Part 2, Chapters 2B71, and CVC Section 22507.8).
- **(f)** Bicycle parking facilities, including bicycle racks, lockers, and other secure facilities, shall be provided in conjunction with development projects pursuant to current regulations contained in CALGreen (CAC Title 24, Part 11).

2.7 Signs.

- (a) All Project signage shall comply with the requirements of Ontario Development Code Division 8.1 (Sign Regulations).
- **2.8** <u>Sound Attenuation</u>. The Project shall be constructed and operated in a manner so as not to exceed the maximum interior and exterior noise levels set forth in Ontario Municipal Code Title 5 (Public Welfare, Morals, and Conduct), Chapter 29 (Noise).
- **2.9** Covenants, Conditions and Restrictions (CC&Rs)/Mutual Access and Maintenance Agreements.
- (a) CC&Rs shall be prepared for the Project and shall be recorded prior to the issuance of a building permit.

File No.: PMTT22-021

- **(b)** The CC&Rs shall be in a form and contain provisions satisfactory to the City. The articles of incorporation for the property owners association and the CC&Rs shall be reviewed and approved by the City.
- **(c)** CC&Rs shall ensure reciprocal parking and access between parcels, and common maintenance of:
 - (i) Landscaping and irrigation systems within common areas;
- (ii) Landscaping and irrigation systems within parkways adjacent to the project site, including that portion of any public highway right-of-way between the property line or right-of-way boundary line and the curb line and also the area enclosed within the curb lines of a median divider (Ontario Municipal Code Section 7-3.03), pursuant to Ontario Municipal Code Section 5-22-02;
 - (iii) Shared parking facilities and access drives; and
 - (iv) Utility and drainage easements.
- (d) CC&Rs shall include authorization for the City's local law enforcement officers to enforce City and State traffic and penal codes within the project area.
- **(e)** The CC&Rs shall grant the City of Ontario the right of enforcement of the CC&R provisions.
- **(f)** A specific methodology/procedure shall be established within the CC&Rs for enforcement of its provisions by the City of Ontario, if adequate maintenance of the development does not occur, such as, but not limited to, provisions that would grant the City the right of access to correct maintenance issues and assess the property owners association for all costs incurred.

2.10 Disclosure Statements.

- (a) A copy of the Public Report from the Department of Real Estate, prepared for the subdivision pursuant to Business and Professions Code Section 11000 et seq., shall be provided to each prospective buyer of the residential units and shall include a statement to the effect that:
- (i) This tract is subject to noise from the Ontario International Airport and may be more severely impacted in the future.
- (ii) Some of the property adjacent to this tract is zoned for agricultural uses and there could be fly, odor, or related problems due to the proximity of animals.
- (iii) The area south of Riverside Drive lies within the San Bernardino County Agricultural Preserve. Dairies currently existing in that area are likely to remain for the foreseeable future.
- (iv) This tract is part of a Landscape Maintenance District. The homeowner(s) will be assessed through their property taxes for the continuing maintenance of the district.

2.11 Environmental Requirements.

(a) The environmental impacts of this project were reviewed in conjunction with an Addendum to the Countryside Specific Plan Environmental Impact Report (State

Clearinghouse No. 2004071001). This Application introduces no new significant environmental impacts. The City's "Guidelines for the Implementation of the California Environmental Quality Act (CEQA)" provide for the use of a single environmental assessment in situations where the impacts of subsequent projects are adequately analyzed. All previously adopted mitigation measures are a condition of approval and are incorporated herein by this reference.

- **(b)** If human remains are found during project grading/excavation/construction activities, the area shall not be disturbed until any required investigation is completed by the County Coroner and Native American consultation has been completed (if deemed applicable).
- (c) If any archeological or paleontological resources are found during project grading/excavation/construction, the area shall not be disturbed until the significance of the resource is determined. If determined to be significant, the resource shall be recovered by a qualified archeologist or paleontologist consistent with current standards and guidelines, or other appropriate measures implemented.
- **2.12** <u>Indemnification</u>. The applicant shall agree to defend, indemnify and hold harmless, the City of Ontario or its agents, officers, and employees from any claim, action or proceeding against the City of Ontario or its agents, officers or employees to attack, set aside, void or annul any approval of the City of Ontario, whether by its City Council, Planning Commission or other authorized board or officer. The City of Ontario shall promptly notify the applicant of any such claim, action or proceeding, and the City of Ontario shall cooperate fully in the defense.

2.13 Additional Fees.

- (a) Within 5 days following final application approval, the Notice of Determination ("NOD") filing fee shall be provided to the Planning Department. The fee shall be paid by check, made payable to the "Clerk of the Board of Supervisors", which shall be forwarded to the San Bernardino County Clerk of the Board of Supervisors, along with all applicable environmental forms/notices, pursuant to the requirements of the California Environmental Quality Act ("CEQA"). failure to provide said fee within the time specified will result in the extension of the statute of limitations for the filing of a CEQA lawsuit from 30 days to 180 days.
- **(b)** After the Project's entitlement approval, and prior to issuance of final building permits, the Planning Department's <u>Plan Check</u> and <u>Inspection</u> fees shall be paid at the rate established by resolution of the City Council.

2.14 Related Applications.

- (a) Tentative Tract Map approval shall not be final and complete until such time that related File No. PSPA22-002 has been approved by the City Council.
- **(b)** Tentative Tract Map approval shall not be final and complete until such time that related File No. PDA22-005 has been approved by the City Council, executed and recorded.

Planning Department – Land Development Division Conditions of Approval File No.: PMTT22-021

2.15 <u>Additional Requirements.</u>

- (a) The Applicant shall revise plans to show 6 FT high block walls along the interior perimeter walls for each Cluster Court 3 (8-pack Single Family Detached cluster) configuration.
- **(b)** The Applicant shall consult with Gabrieleno Band of Mission Indians Kizh Nation regarding potential Tribal Resources being discovered on the Project site and potential need for Tribal monitoring.
- **(c)** Prior to Final Tract Map approval, the Applicant shall initiate the cancellation process for the Williamson Act Contracts that currently apply to the Project site. Prior to permit issuance, the Williamson Act Contract cancellations shall be executed and recorded.

CITY OF ONTARIO

LANDSCAPE PLANNING DIVISION

303 East "B" Street, Ontario, CA 91764

PRELIMINARY TRACT MAP CONDITIONS OF APPROVAL

Sign Off	
Q:P:	4/25/2023
Jamie Richardson, Sr. Landscape Planner	Date

Reviewer's Name: Phone: Jamie Richardson, Sr. Landscape Planner (909) 395-2615 D.A.B. File No.: Related Files: Case Planner: PMTT22-021 PSPA22-002 Edmelynne Hutter Project Name and Location: Tentative Tract Map – subdivide 24/3 acres into 107 lots Tract 20536 Applicant/Representative: RB Ontatio LLC – Jeff Ragland jeff@thelandmarkcompany.com (858) 610-0600 555 N El Camino Real, #A285 San Clemente, CA 92672 A Tentative Tract/Parcel Map (dated 04/24/2023) has been approved, considering that \boxtimes the following conditions below be met upon submittal of the landscape construction documents. A Tentative Tract Map/Parcel (dated) has not been approved. Corrections noted below are required before DAB approval.

CORRECTIONS REQUIRED

Conditions of Approval 04/25/2023

- 1. Where Required WQMP, "Peak Storm Infiltration Facility": For stormwater chambers, the design will need to be configured to allow for required trees and landscape within common open space areas. For basins or swales for water quality areas in open spaces shall be designed as dual-use open spaces.
- 2. Locate utilities to minimum clearances to allow parkway trees. Show and note a 10' parkway tree space, 5' clearance each side of the tree from any utility or hardscape including water, sewer, drain lines, and driveways; and min. 10' clear from street lights. Parkway trees are to be 30' apart.
- The area between the sidewalk and single-family residence side yard wall shall be HOA maintained landscape and recycled water irrigation. Separate with mow curb or property wall.
- 4. New residential projects shall use recycled water for HOA maintained property (parks, parkways, neighborhood edges, common areas). Potable water with a backflow shall only be used on single-family detached properties even if HOA maintained.

On Grading or Utility Construction Plans:

- 5. Stormwater infiltration devices located in parkways or other landscape areas shall be routed to this department to be reviewed and approved before permit approval or installation.
- 6. Note decorative paving for all motor courts, including the lots facing the parking rows aisles.
- 7. Note for compaction to not be greater than 85% at landscape areas; all finished grades 1 ½" below finished surfaces; landscaped slopes to be max 3:1.
- 8. Show or note transformers shall be located in planter areas and set back 3' from paving for small transformers less than 4' high and 5' setback for large transformers greater than 4' high. Coordinate with landscape plans. Locate on level grade.

- 9. Show or note backflow devices shall be located in planter areas and set back min 3' from paving. Locate on level grade. Coordinate with landscape plans.
- 10. Show light standards 15' away from required tree locations.
- 11. Wall footings shall not restrict landscape; max 12" in front of footing with 12" of cover.
- 12. Show on plans step-outs at parking spaces adjacent to planters; 12" wide monolithic curb, 12" compacted decomposed granite or pavers adjacent to the 6" curb.
- 13. AC units shall be located in areas that allow for landscape screening if visible from the street.
- 14. Provide a tree inventory for existing trees, including genus, species, trunk diameter, canopy width, and condition. Show and note existing trees in good condition to remain and note trees proposed to be removed. Include existing trees within 15' of adjacent property that would be affected by new walls, footings, or on-site tree planting. Add tree protection notes on construction and demo plans.
- 15. Add notes for any tree removal to occur outside of the typical nesting season (February 1 through August 31) or per the specific plan EIR mitigation Measures.
- 16. After a project's entitlement approval, the applicant shall pay all applicable fees at a rate established by resolution of the City Council.
 - Once items are complete, you may email an electronic set to: landscapeplancheck@ontarioca.gov

AIRPORT LAND USE COMPATIBILITY PLANNING CONSISTENCY DETERMINATION REPORT



Project File No.:	PMTT22-021			Reviewed By:
Address:	NEC of Colonial Ave & Lewiston Street			Lorena Mejia
APN:	0218-111-60 & 61			Contact Info:
Existing Land Use:	·			909-395-2276
				Project Planner:
Proposed Land Use:	Tentative Tract	Map to subdivide 24.3 acres into 107 re	esidential lots	Edmelynne Hutter
Site Acreage:	24.3	Proposed Structure Heig	ht: N/A	Date: 1/30/2023
ONT-IAC Projec	t Review:	N/A		CD No.: 2022-053
Airport Influence	Area: (ONT		PALU No.: N/A
Ti	ne project i	s impacted by the followi	ing ONT ALUCP Compa	tibility Zones:
Safe	ty	Noise Impact	Airspace Protection	Overflight Notification
Zone 1		75+ dB CNEL	High Terrain Zone	Avigation Easement Dedication
Zone 1A		70 - 75 dB CNEL	FAA Notification Surfaces	Recorded Overflight
Zone 2		65 - 70 dB CNEL	Airspace Obstruction	Notification
Zone 3		60 - 65 dB CNEL	Surfaces	Real Estate Transaction Disclosure
H		00 - 03 dB CNEL	Airspace Avigation Easement Area	
Zone 4				
Zone 5			Allowable 200 FT +	
	The proje	ct is impacted by the foll	owing Chino ALUCP Saf	fety Zones:
Zone 1	Z	one 2 Zone 3	Zone 4 Zone	25 Zone 6
Allowable Heig	ght:			
		CONSISTENCY	DETERMINATION	
This proposed Pr	olect is:	Company of the ALLICE		
Tills proposed i i	OJECT IS. DEX	empt from the ALUCP Cons	sistent	nditions
		ed within the Airport Influence Aith the policies and criteria of the		
Airport Planner S	Signature:	Laneva 1	efijie	

AIRPORT LAND USE COMPATIBILITY PLANNING CONSISTENCY DETERMINATION REPORT

CD No.:	2022-053
PALU No.:	

PROJECT CONDITIONS

1. The applicant is required to meet the Real Estate Transaction Disclosure in accordance with California Codes (Business and Professions Code Section 11010-11024). New residential subdivisions within an Airport Influence Area are required to file an application for a Public Report consisting of a Notice of Intention (NOI) and a completed questionnaire with the Department of Real Estate and include the following language within the NOI:

NOTICE OF AIRPORT IN VICINITY

This property is presently located in the vicinity of an airport, within what is known as an airport influence area. For that reason, the property may be subject to some of the annoyances or inconveniences associated with proximity to airport operations (for example: noise, vibration, or odors). Individual sensitivities to those annoyances can vary from person to person. You may wish to consider what airport annoyances, if any, are associated with the property before you complete your purchase and determine whether they are acceptable to you.



ENGINEERING DEPARTMENT CONDITIONS OF APPROVAL

(Engineering Services Division [Land Development Section and Environmental Section], Traffic & Transportation Division, Ontario Municipal Utilities Company and Broadband Operations & Investment and Revenue Resources Department Conditions incorporated)

☐ DEVELOPMENT PLAN ☐ OTHER		EL MAP ONDOMINIUN	⊠ TRAC		
PROJECT FILE NO. TM-20536					
RELATED FILE NO(S). <u>PMTT22-021 & PSPA22-002</u>					
ORIGINAL REVISED: _/_/_					
CITY PROJECT ENGINEER 8	Angela Truong	ı (909) 395-2134		
CITY PROJECT PLANNER & PHONE NO:		Edmelynne Hu	tter (9	909) 395-2429	
DAB MEETING DATE:	May 1 st , 2023				
PROJECT NAME / DESCRIPTION:		TM-20536, a Tentative Tract Map to subdivide 24.3 acres of land into 141 numbered lots and 26 lettered lots within the Planning Area 1 Neighborhood 2 of the Countryside Specific Plan			
LOCATION:		West of Archibald Avenue, North of Chino Avenue			
APPLICANT:		RB Ontario LL	С		
REVIEWED BY:		Raymond Lee,	P.E.	4/17/23 Date	
APPROVED BY:		Assistant City Khoi Do, P.E. City Engineer		4-18:33 Date	

Last Revised: 4/17/2023

Project File No. <u>TM-20536 (PMTT22-021)</u> Project Engineer: <u>Angela Truong</u> DAB Date: <u>May 1, 2023</u>



THIS PROJECT SHALL COMPLY WITH THE REQUIREMENTS SET FORTH IN THE GENERAL STANDARD CONDITIONS OF APPROVAL ADOPTED BY THE CITY COUNCIL (RESOLUTION NO. 2017-027) AND THE PROJECT SPECIFIC CONDITIONS OF APPROVAL SPECIFIED HEREIN. ONLY APPLICABLE CONDITIONS OF APPROVAL ARE CHECKED. THE APPLICANT SHALL BE RESPONSIBLE FOR THE COMPLETION OF ALL APPLICABLE CONDITIONS OF APPROVAL PRIOR TO FINAL MAP OR PARCEL MAP APPROVAL, ISSUANCE OF PERMITS AND/OR OCCUPANCY CLEARANCE, AS SPECIFIED IN THIS REPORT.

1.	PRIO	Complete	"
\boxtimes	1.01	Dedicate to the City of Ontario, the right-of-way, described below:	
		 An additional 20 feet along Archibald Avenue project frontage for an ultimate right-of- way of 74 feet from street centerline 	
	1.02	Dedicate to the City of Ontario, the following easement(s): a. For sewer, water, fiber optic, and access purposes i. All private drives from property line to property line ii. Lewiston Street and South Wellsummer Avenue from property line to property line b. For neighborhood edge purposes i. 19 feet wide on Lots E and F	
	1.03	Restrict vehicular access to the site as follows:	
	1.04	 Vacate the following street(s) and/or easement(s): a. All interfering on-site easements shall be quitclaimed, vacated, and/or submit non-interference letter from affected owner/utility company. b. 10 feet wide easement for public utilities and incidental purposes, recorded as Instrument No. 85-267576, in favor of Southern California Edison Company c. 20 feet wide easement for a wellsite together with the construction and maintenance of water pipe lines along such rights appurtenant to the repair and maintenance of pumping plant equipment together with all necessary rights of ingress and egress 	
	1.05	Submit a copy of a recorded private reciprocal use agreement or easement. The agreement or easement shall ensure, at a minimum, common ingress and egress and joint maintenance of all common access areas and drive aisles.	
	1.06	Provide (original document) Covenants, Conditions and Restrictions (CC&Rs) as applicable to the project and as approved by the City Attorney and the Engineering and Planning Departments, ready for recordation with the County of San Bernardino. The CC&Rs shall provide for, but not be limited to, common ingress and egress, joint maintenance responsibility for all common access improvements, common facilities, parking areas, utilities, median and landscaping improvements and drive approaches, in addition to maintenance requirements established in the Water Quality Management Plan (WQMP), as applicable to the project. The CC&Rs shall also address the maintenance and repair responsibility for public improvements/utilities (sewer, water, storm drain, recycled water, etc.) located within open space/easements. In the event of any maintenance or repair of these facilities, the City shall only restore disturbed areas to current City Standards.	
	1.07	For all development occurring south of the Pomona Freeway (60-Freeway) and within the specified boundary limits (per Boundary Map found at http://tceplumecleanup.com/), the property developer/owner is made aware of the South Archibald Trichloroethylene (TCE) Plume "Disclosure Letter". Property owner may wish to provide this Letter as part of the Real Estate Transfer Disclosure requirements under California Civil Code Section 1102 et seq. This may include notifications in the Covenants, Conditions and Restrictions (CC&Rs) or other documents related to property transfer and disclosures. Additional information on the plume is available from the Santa Ana Regional Water Quality Control Board at http://geotracker.waterboards.ca.gov/profile_report?global_id=T10000004658 .	

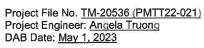
Last Revised 4/17/2023 Page 2 of 13



	1.08	File an application for Reapportionment of Assessment, together with payment of a reapportionment processing fee, for each existing assessment district listed below. Contact the Financial Services Department at (909) 395-2124 regarding this requirement. (1)	
	4.00		
\boxtimes	1.09	Prepare a fully executed Subdivision Agreement (on City approved format and forms) with accompanying security as required, or complete all public improvements.	Ш
	1.10	Provide a monument bond (i.e. cash deposit) in an amount calculated by the City's approved cost estimate spreadsheet (available for download on the City's website: www.ontarioca.gov) or as specified in writing by the applicant's Registered Engineer or Licensed Land Surveyor of Record and approved by the City Engineer, whichever is greater.	
\boxtimes	1.11	Provide a preliminary title report current to within 30 days.	
	1.12	File an application, together with an initial deposit (if required), to establish a Community Facilities District (CFD) pursuant to the Mello-Roos Community Facilities District Act of 1982. The application and fee shall be submitted a minimum of four (4) months prior to final subdivision map approval, and the CFD shall be established prior to final subdivision map approval or issuance of building permits, whichever occurs first. The CFD shall be established upon the subject property to provide funding for various City services. An annual special tax shall be levied upon each parcel or lot in an amount to be determined. The special tax will be collected along with annual property taxes. The City shall be the sole lead agency in the formation of any CFD. Contact Investment and Revenue Resources at (909) 395-2341 to initiate the CFD application process.	
\boxtimes	1,13	Ontario Ranch Developments:	
		☐ 1) Provide evidence of final cancellation of Williamson Act contracts associated with this tract, prior to approval of any final subdivision map. Cancellation of contracts shall have been approved by the City Council.	
		☑ 2) Provide evidence of sufficient storm water capacity availability equivalents (Certificate of Storm Water Treatment Equivalents).	
		☑ 3) Provide evidence of sufficient water availability equivalents (Certificate of Net MDD Availability).	
	1.14	 Other conditions: a. The Tract Map shall comply with all the Requirements and Conditions of Approval of related entitlements, PDA_22-005, and the Countryside Specific Plan, as amended. Any conflict in Conditions of Approval and requirements, the Conditions of Approval for this Tentative Tract Map will supersede. b. The Applicant/Developer shall obtain all off-site right-of-way/easements necessary to construct the required public improvements identified within Section 2 of these Conditions of Approval. 	
2.		R TO ISSUANCE OF ANY PERMITS, APPLICANT SHALL:	
		NERAL its includes Grading, Building, Demolition and Encroachment)	
\boxtimes	2.01	Record Tract Map No. 20536 pursuant to the Subdivision Map Act and in accordance with the City of Ontario Municipal Code.	
\boxtimes	2.02	Submit a PDF of the recorded map to the City Engineer's office.	
	2.03	Note that the subject parcel is a recognized parcel in the City of Ontario	
	2.04	Note that the subject parcel is an 'unrecognized' parcel in the City of Ontario and shall require a Certificate of Compliance to be processed unless a deed is provided confirming the existence of the parcel prior to the date of March 4, 1972.	



	2.05	Apply for a:	
		☐ Certificate of Compliance with a Record of Survey;	
		Lot Line Adjustment (Record a Conforming Deed with the County of San Bernardino within six months of the recordation of the Lot Line Adjustment to conform the new LLA legal description. Submit a copy of the recorded Conforming Deed to the Engineering Department.);	
		☐ Make a Dedication of Easement.	
	2.06	Provide (original document) Covenants, Conditions and Restrictions (CC&R's), as applicable to the project, and as approved by the City Attorney and the Engineering and Planning Departments, ready for recordation with the County of San Bernardino. The CC&R's shall provide for, but not be limited to, common ingress and egress, joint maintenance of all common access improvements, common facilities, parking areas, utilities and drive approaches in addition to maintenance requirements established in the Water Quality Management Plan (WQMP), as applicable to the project.	
	2.07	For all development occurring south of the Pomona Freeway (60-Freeway) and within the specified boundary limits (per Boundary Map found at http://tceplumecleanup.com/), the property developer/owner is made aware of the South Archibald Trichloroethylene (TCE) Plume "Disclosure Letter". Property owner may wish to provide this Letter as part of the Real Estate Transfer Disclosure requirements under California Civil Code Section 1102 et seq. This may include notifications in the Covenants, Conditions and Restrictions (CC&Rs) or other documents related to property transfer and disclosures. Additional information on the plume is available from the Santa Ana Regional Water Quality Control Board at http://geotracker.waterboards.ca.gov/profile_report?global_id=T10000004658 .	
\boxtimes	2.08	Submit a soils/geology report.	
	2.09	Other Agency Permit/Approval: Submit a copy of the approved permit and/or other form of approval of the project from the following agency or agencies:	
		State of California Department of Transportation (Caltrans) San Bernardino County Road Department (SBCRD) San Bernardino County Flood Control District (SBCFCD) Federal Emergency Management Agency (FEMA) Cucamonga Valley Water District (CVWD) for sewer/water service United States Army Corps of Engineers (USACE) California Department of Fish & Game Inland Empire Utilities Agency (IEUA) Other:	
	2.10	Dedicate to the City of Ontario the right-of-way described below:	
		feet on	
		Property line corner 'cut-back' required at the intersection of	
	2.11	Dedicate to the City of Ontario the following easement(s):	
	2.12	Vacate the following street(s) and/or easement(s):	
		 All interfering on-site easements shall be quitclaimed, vacated, and/or submit non-interference letter from affected owner/utility company. 	
\boxtimes	2.13	Ontario Ranch Developments:	
		1) Submit a copy of the permit from the San Bernardino County Health Department to the Engineering Department and the Ontario Municipal Utilities Company (OMUC) for the destruction/abandonment of the on-site water well. The well shall be destroyed/abandoned in	





		accordance with the San Bernardino County Health Department guidelines.	
		☐ 2) Make a formal request to the City of Ontario Engineering Department for the proposed temporary use of an existing agricultural water well for purposes other than agriculture, such as grading, dust control, etc. Upon approval, the Applicant shall enter into an agreement with the City of Ontario and pay any applicable fees as set forth by said agreement.	
		☑ 3) Design proposed retaining walls to retain up to a maximum of three (3) feet of earth. In no case shall a wall exceed an overall height of nine (9) feet (i.e. maximum 6-foot high wall on top of a maximum 3-foot high retaining wall.	
	2.14	Submit a security deposit to the Engineering Department to guarantee construction of the public improvements required herein valued at% of the approved construction cost estimate. Security deposit shall be in accordance with the City of Ontario Municipal Code. Security deposit will be eligible for release, in accordance with City procedure, upon completion and acceptance of said public improvements.	
\boxtimes	2.15	The applicant/developer shall submit all necessary survey documents prepared by a Licensed Surveyor registered in the State of California detailing all existing survey monuments in and around the project site. These documents are to be reviewed and approved by the City Survey Office.	
\boxtimes	2.16	Pay all Development Impact Fees (DIF) to the Building Department. Storm Drain Development Impact Fee shall be paid to the Building Department. Final fee shall be determined based on the approved site plan and the DIF rate at the time of payment.	
	2.17	Other conditions:	



B. P	UBLIC IMPROVEMENTS	
(See	attached Exhibit 'A' for plan check submittal requirements.)	,

∇	2.18	Design and construct full public improvements in accordance with the City of Ontario Municipal
		Code, current City standards and specifications, master plans and the adopted specific plan for
		the area, if any. These public improvements shall include, but not be limited to, the following
		(checked boxes):

Improvement	Archibald (Public)	Lewiston (Private)	Wellsummer (Private)	All Private Drives
Curb and Gutter	New; 48 ft. from C/L Replace damaged Remove and replace	New; ft. from C/L Replace damaged Remove and replace	New; ft. from C/L Replace damaged Remove and replace	New; ft. from C/L Replace damaged Remove and replace
AC Pavement	Replacement Widen to ultimate street width along frontage, including pavm't transitions	Replacement Widen additional feet along frontage, including pavm't transitions	Replacement Widen additional feet along frontage, including pavm't transitions	Replacement Widen additional feet along frontage, including pavm't transitions
PCC Pavement (Truck Route Only)	New, Sec. 2.F Modify existing	New Modify existing	New Modify existing	New Modify existing
Drive Approach	New Remove and replace	New Remove and replace	New Remove and replace	New Remove and replace
Sidewalk	New Remove and replace	New Remove and replace	New Remove and replace	New Remove and replace
ADA Access Ramp	New Remove and replace	New Remove and replace	New Remove and replace	New Remove and replace
Parkway	 ☑ Trees ☑ Landscaping (w/irrigation) ☑ Neighborhood Edge & MPT* 	Trees Landscaping (w/irrigation)	Trees Landscaping (w/irrigation)	Trees Landscaping (w/irrigation)
Raised Landscaped Median	New, Sec. 2.F Remove and replace	New Remove and replace	New Remove and replace	New Remove and replace

Page 6 of 13 Last Revised 4/18/2023

DAB Date: May 1, 2023



Fire Hydrant	New Relocation	New / Upgrade Relocation	New / Upgrade Relocation	New Relocation
Sewer (see Sec. 2.C)	Main Lateral	Main Lateral	Main Lateral	Main Lateral
Water (see Sec. 2.D)	Main Service	Main Service	Main Service	Main Service
Recycled Water (see Sec. 2.E)	Main Service	Main Service	Main Service	Main Service
Traffic Signal System (see Sec. 2.F)	New Modify existing	New Modify existing	New Modify existing	New Modify existing
Traffic Signing and Striping (see Sec. 2.F)	New Modify existing	New Modify existing	New Modify existing	New Modify existing
Street Light (see Sec. 2.F)	New / Upgrade Relocation			
Bus Stop Pad or Turn-out (see Sec. 2.F)	New Modify existing	New Modify existing	New Modify existing	New Modify existing
Storm Drain (see Sec. 2G)	Main Lateral	Main Lateral	Main Lateral	Main Lateral
Fiber Optics (see Sec. 2K)	Conduit / Appurtenances	Conduit / Appurtenances	Conduit / Appurtenances	Conduit / Appurtenances
Overhead Utilities	Underground Removal	Underground Relocate	Underground Relocate	Underground Relocate
Removal of Improvements				
Other Improvements				

*MPT = multi-purpose trail

Specific notes for improvements listed in item no. 2.18, above:

1) Remove the existing overhead line and power pole on the west side of Archibald Avenue along the project frontage.

2.19 Construct a 2" asphalt concrete (AC) grind and overlay from centerline to new AC pavement, including pavement transitions, along Archibald Avenue project frontage.

Project File No. <u>TM-20536 (PMTT22-021)</u> Project Engineer: <u>Angela Truong</u> DAB Date: <u>May 1, 2023</u>



	2.20	Reconstruction of the full pavement structural section, per City of Ontario Standard Drawing number 1011, may be required based on the existing pavement condition and final street design. Minimum limits of reconstruction shall be along property frontage, from street centerline to curb/gutter.		
	2.21	Make arrangements with the Cucamonga Valley Water District (CVWD) to provide water service sewer service to the site. This property is within the area served by the CVWD and Applicant shall provide documentation to the City verifying that all required CVWD fees have been paid.		
	2.22	Overhead utilities shall be under-grounded, in accordance with Title 7 of the City's Municipal Code (Ordinance No. 2804 and 2892). Developer may pay in-lieu fee, approximately, for undergrounding of utilities in accordance with Section 7-7.302.e of the City's Municipal Code.		
	2.23	Other conditions:		
	C. SE	WER		
	2.24	An 8-inch sewer main is available for connection by this project in South Wellsummer Avenue (Ref: Sewer Drawing Number: S16289). Sewer infrastructure in TM-18810 is required to support this development. If the sewer infrastructure required for TM-18810 is not accepted by the City, this development is subject to the improvements required.		
	2.25	Design and construct a sewer main extension. A sewer main is not available for direct connection. The closest main is approximately feet away.		
	2.26	Submit documentation that shows expected peak loading values for modeling the impact of the subject project to the existing sewer system. The project site is within a deficient public sewer system area. Applicant shall be responsible for all costs associated with the preparation of the model. Based on the results of the analysis, Applicant may be required to mitigate the project impact to the deficient public sewer system, including, but not limited to, upgrading of existing sewer main(s), construction of new sewer main(s) or diversion of sewer discharge to another sewer.		
	2.27	Other conditions: 1) See Exhibit B for additional Sewer Conditions of Approval from OMUC.		
	D. WATER			
	D. WA	ATER CONTROL OF THE C		
\boxtimes	D. WA 2.28	ATER An 8-inch water main is available for connection by this project in Lewiston Street (Ref: Water Drawing Number: Unknown). A 12-inch water main is available for connection by this project in Archibald Avenue (Ref: Water Drawing Number: W10072, W100073).		
		An 8-inch water main is available for connection by this project in Lewiston Street (Ref: Water Drawing Number: Unknown). A 12-inch water main is available for connection by this project in Archibald Avenue (Ref: Water Drawing Number: W10072, W100073). Design and construct a water main extension. A water main is not available for direct connection. The closest main is approximately feet away.		
	2.28	An 8-inch water main is available for connection by this project in Lewiston Street (Ref: Water Drawing Number: Unknown). A 12-inch water main is available for connection by this project in Archibald Avenue (Ref: Water Drawing Number: W10072, W100073). Design and construct a water main extension. A water main is not available for direct connection. The		
	2.282.292.30	An 8-inch water main is available for connection by this project in Lewiston Street (Ref: Water Drawing Number: Unknown). A 12-inch water main is available for connection by this project in Archibald Avenue (Ref: Water Drawing Number: W10072, W100073). Design and construct a water main extension. A water main is not available for direct connection. The closest main is approximately feet away. Other conditions:		
	2.282.292.30	An 8-inch water main is available for connection by this project in Lewiston Street (Ref: Water Drawing Number: Unknown). A 12-inch water main is available for connection by this project in Archibald Avenue (Ref: Water Drawing Number: W10072, W100073). Design and construct a water main extension. A water main is not available for direct connection. The closest main is approximately feet away. Other conditions: 1) See Exhibit B for additional Water Conditions of Approval from OMUC.		
	2.28 2.29 2.30 E. RE	An 8-inch water main is available for connection by this project in Lewiston Street (Ref: Water Drawing Number: Unknown). A 12-inch water main is available for connection by this project in Archibald Avenue (Ref: Water Drawing Number: W10072, W100073). Design and construct a water main extension. A water main is not available for direct connection. The closest main is approximately feet away. Other conditions: 1) See Exhibit B for additional Water Conditions of Approval from OMUC. CYCLED WATER A 24-inch recycled water main is available for connection by this project in Archibald Avenue		
	2.28 2.29 2.30 E. RE 2.31	An 8-inch water main is available for connection by this project in Lewiston Street (Ref: Water Drawing Number: Unknown). A 12-inch water main is available for connection by this project in Archibald Avenue (Ref: Water Drawing Number: W10072, W100073). Design and construct a water main extension. A water main is not available for direct connection. The closest main is approximately feet away. Other conditions: 1) See Exhibit B for additional Water Conditions of Approval from OMUC. CYCLED WATER A 24-inch recycled water main is available for connection by this project in Archibald Avenue (Ref: Recycled Water Drawing Number: P10157). Design and construct an on-site recycled water system for this project. A recycled water main does		
	2.28 2.29 2.30 E. RE 2.31 2.32	An 8-inch water main is available for connection by this project in Lewiston Street (Ref: Water Drawing Number: Unknown). A 12-inch water main is available for connection by this project in Archibald Avenue (Ref: Water Drawing Number: W10072, W100073). Design and construct a water main extension. A water main is not available for direct connection. The closest main is approximately feet away. Other conditions: 1) See Exhibit B for additional Water Conditions of Approval from OMUC. CYCLED WATER A 24-inch recycled water main is available for connection by this project in Archibald Avenue (Ref: Recycled Water Drawing Number: P10157). Design and construct an on-site recycled water system for this project. A recycled water main does exist in the vicinity of this project. Design and construct an on-site recycled water ready system for this project. A recycled water main does not currently exist in the vicinity of this project, but is planned for the near future. If Applicant would like to connect to this recycled water main when it becomes available, the cost for the connection		
	2.28 2.29 2.30 E. RE 2.31 2.32 2.33	An 8-inch water main is available for connection by this project in Lewiston Street (Ref: Water Drawing Number: Unknown). A 12-inch water main is available for connection by this project in Archibald Avenue (Ref: Water Drawing Number: W10072, W100073). Design and construct a water main extension. A water main is not available for direct connection. The closest main is approximately feet away. Other conditions: 1) See Exhibit B for additional Water Conditions of Approval from OMUC. CYCLED WATER A 24-inch recycled water main is available for connection by this project in Archibald Avenue (Ref: Recycled Water Drawing Number: P10157). Design and construct an on-site recycled water system for this project. A recycled water main does exist in the vicinity of this project. Design and construct an on-site recycled water ready system for this project. A recycled water main does not currently exist in the vicinity of this project, but is planned for the near future. If Applicant would like to connect to this recycled water main when it becomes available, the cost for the connection shall be borne solely by the Applicant. Submit two (2) hard copies and one (1) electronic copy, in PDF format, of the Engineering Report (ER), for the use of recycled water, to the OMUC for review and subsequent submittal to the California		
	2.28 2.29 2.30 E. RE 2.31 2.32 2.33	An 8-inch water main is available for connection by this project in Lewiston Street (Ref: Water Drawing Number: Unknown). A 12-inch water main is available for connection by this project in Archibald Avenue (Ref: Water Drawing Number: W10072, W100073). Design and construct a water main extension. A water main is not available for direct connection. The closest main is approximately feet away. Other conditions: 1) See Exhibit B for additional Water Conditions of Approval from OMUC. CYCLED WATER A 24-inch recycled water main is available for connection by this project in Archibald Avenue (Ref: Recycled Water Drawing Number: P10157). Design and construct an on-site recycled water system for this project. A recycled water main does exist in the vicinity of this project. Design and construct an on-site recycled water ready system for this project. A recycled water main does not currently exist in the vicinity of this project, but is planned for the near future. If Applicant would like to connect to this recycled water main when it becomes available, the cost for the connection shall be borne solely by the Applicant. Submit two (2) hard copies and one (1) electronic copy, in PDF format, of the Engineering Report (ER), for the use of recycled water, to the OMUC for review and subsequent submittal to the California Department of Public Health (CDPH) for final approval. Note: The OMUC and the CDPH review and approval process will be approximately three (3) months.		

Last Revised 4/17/2023 Page 8 of 13



2.36	Submit a focused traffic impact study, prepared and signed by a Traffic/Civil Engineer registered in the State of California. The study shall address, but not be limited to, the following issues as required by the City Engineer: 1. On-site and off-site circulation 2. Traffic level of service (LOS) at 'build-out' and future years 3. Impact at specific intersections as selected by the City Engineer	
2.37	New traffic signal installations shall be added to Southern California Edison (SCE) customer account number # 2-20-044-3877.	
2.38	Other conditions: 1) Design and construct half-width frontage improvements along Archibald Avenue, including the raised median from the northerly property line to just north of the southerly property line in accordance with conditions issued by City's Land Development Division. These, and all other street Improvements required herein, shall include, but not be limited to, concrete curb and gutter, sidewalk, LED street lights, signing and striping paymal the project frontage. 2) Design and construct the ultimate signing and necessary pavement transitions and striping beyond the project frontage. 2) Design and construct the ultimate signing and striping improvements along the project frontage of Archibald Avenue, including the southbound section of Archibald Avenue from approximately 600-feet north of project frontage. 3) Revise the striping for the No. 3 southbound lane as a trap right-only lane. The No. 3 southbound receiving lane shall be revised with diagonal striping to ensure only 2 southbound through lanes are entering/exiting the intersection. 4) Design and construct a new traffic signal system at Archibald Avenue and the proposed/existing tract entry streets to the satisfaction of the City Engineer. The new traffic signal shall include video detection, CCTV, interconnect/fiber optic communication equipment, cable and conduit, emergency vehicle preemption systems, and bicycle detection to the satisfaction of the City Engineer. All new signal equipment shall be installed at its ultimate location, unless precluded by right-of-way limitations. 5) Construct concrete approaches for southbound direction on Archibald Avenue at the proposed/existing tract entry streets since Archibald Avenue is a truck route in accordance with the City of Ontario Standard Drawing No. 1207. 6) Design and construct in-fill public street lights and a potential new service pedestal along its project frontage on Archibald Avenue. Street lighting shall be LED-type and in accordance with City's Approved Material List LED Luminair	
2.39	A 36-inch storm drain main is available to accept flows from this project in South Wellsummer	
2.33	Avenue upon acceptance of TM-18810 (Ref: Storm Drain Drawing Number: D14111). Storm drain infrastructure in TM-18810 is required to support this development. If the storm drain infrastructure required for TM-18810 is not accepted by the City, this development is subject to the improvements required.	
2.40	Submit a hydrology study and drainage analysis, prepared and signed by a Civil Engineer registered in the State of California. The study shall be prepared in accordance with the San Bernardino County Hydrology Manual and City of Ontario standards and guidelines. Additional drainage facilities, including, but not limited to, improvements beyond the project frontage, may be required to be designed and constructed, by Applicant, as a result of the findings of this study.	

Last Revised 4/17/2023 Page 9 of 13 Project File No. <u>TM-20536 (PMTT22-021)</u> Project Engineer: <u>Angela Truong</u> DAB Date: <u>May 1, 2023</u>



2.41	An adequate drainage facility to accept additional runoff from the site does not currently exist downstream of the project. Design and construct a storm water detention facility on the project site. 100-year post-development peak flow shall be attenuated such that it does not exceed 80% of predevelopment peak flows, in accordance with the approved hydrology study and improvement plans.	
2.42	Submit a copy of a recorded private drainage easement or drainage acceptance agreement to the Engineering Department for the acceptance of any increase to volume and/or concentration of historical drainage flows onto adjacent property, prior to approval of the grading plan for the project.	
2.43	Comply with the City of Ontario Flood Damage Prevention Ordinance (Ordinance No. 2409). The project site or a portion of the project site is within the Special Flood Hazard Area (SFHA) as indicated on the Flood Insurance Rate Map (FIRM) and is subject to flooding during a 100-year frequency storm. The site plan shall be subject to the provisions of the National Flood Insurance Program.	
2.44	Other conditions:	
H. ST	ORM WATER QUALITY / NATIONAL POLLUTANT DISCHARGE AND ELIMINATION SYSTEM	
2.45	401 Water Quality Certification/404 Permit – Submit a copy of any applicable 401 Certification or 404 Permit for the subject project to the City project engineer. Development that will affect any body of surface water (i.e. lake, creek, open drainage channel, etc.) may require a 401 Water Quality Certification from the California Regional Water Quality Control Board, Santa Ana Region (RWQCB) and a 404 Permit from the United States Army Corps of Engineers (USACE). The groups of water bodies classified in these requirements are perennial (flow year round) and ephemeral (flow during rain conditions, only) and include, but are not limited to, direct connections into San Bernardino County Flood Control District (SBCFCD) channels. If a 401 Certification and/or a 404 Permit are not required, a letter confirming this from Applicant's engineer shall be submitted. Contact information: USACE (Los Angeles District) (213) 452-3414; RWQCB (951) 782-4130.	
2.46	Submit a Water Quality Management Plan (WQMP). This plan shall be approved by the Engineering Department prior to approval of any grading plan. The WQMP shall be submitted, utilizing the current San Bernardino County Stormwater Program template, available at: http://www.sbcounty.gov/dpw/land/npdes.asp .	
2.47	Design and construct a Connector Pipe Trash Screen or equivalent Trash Treatment Control Device, per catch basin located within or accepting flows tributary of a Priority Land Use (PLU) area that meets the Full Capture System definition and specifications, and is on the Certified List of the State Water Resources Control Board. The device shall be adequately sized per catch basin and include a deflector screen with vector control access for abatement application, vertical support bars, and removable component to facilitate maintenance and cleaning.	
2.48	Other conditions:	
J. SPI	ECIAL DISTRICTS	
2.49	File an application, together with an initial deposit (if required), to establish a Community Facilities District (CFD) pursuant to the Mello-Roos Community Facilities District Act of 1982. The application and fee shall be submitted a minimum of four (4) months prior to final subdivision map approval, and the CFD shall be established prior to final subdivision map approval or issuance of building permits, whichever occurs first. The CFD shall be established upon the subject property to provide funding for various City services. An annual special tax shall be levied upon each parcel or lot in an amount to be determined. The special tax will be collected along with annual property taxes. The City shall be the sole lead agency in the formation of any CFD. Contact Investment and Revenue Resources at (909) 395-2341 to initiate the CFD application process.	
2.50	Other conditions:	
	SER OPTIC	
2.51	A fiber optic line is available for connection by this project in (Ref: Fiber Optic Drawing Number:)	

Page 10 of 13 Last Revised 4/17/2023

Project File No. TM-20536 (PMTT22-021)
Project Engineer: Angela Truong
DAB Date: May 1, 2023



	2.52	Design and construct fiber optic system to provide access to the City's conduit and fiber optic system per the City's Fiber Optic Master Plan. Building entrance conduits shall start from the closest OntarioNet hand hole constructed along the project frontage in the ROW and shall terminate in the main telecommunications room for each building. Conduit infrastructure shall interconnect with the primary and/or secondary backbone fiber optic conduit system at the nearest OntarioNet hand hole. Generally located at South Wellsummer Avenue, Lewiston Street, and the NEC and SEC of the project along Archibald Avenue.	
	2.53	Refer to the City's Fiber Optic Master Plan for design and layout guidelines. Contact the Broadband Operations Department at (909) 395-2000, regarding this requirement.	
3.	PRIO	R TO ISSUANCE OF A CERTIFICATE OF OCCUPANCY, APPLICANT SHALL:	
	3.01	Set new monuments in place of any monuments that have been damaged or destroyed as a result of construction of the subject project. Monuments shall be set in accordance with City of Ontario standards and to the satisfaction of the City Engineer.	
\boxtimes	3.02	Complete all requirements for recycled water usage.	
		☑ 1) Procure from the OMUC a copy of the letter of confirmation from the California Department of Public Health (CDPH) that the Engineering Report (ER) has been reviewed and the subject site is approved for the use of recycled water.	
		☑ 2) Obtain clearance from the OMUC confirming completion of recycled water improvements and passing of shutdown tests and cross connection inspection, upon availability/usage of recycled water.	
	3.03	☑ 3) Complete education training of on-site personnel in the use of recycled water, in accordance with the ER, upon availability/usage of recycled water. The applicant/developer shall submit all final survey documents prepared by a Licensed Surveyor registered in the State of California detailing all survey monuments that have been preserved, revised, adjusted or set along with any maps, corner records or Records of Survey needed to comply with these Conditions of Approvals and the latest edition of the California Professional Land Survey Act. These documents are to be reviewed and approved by the City Office. **Control of the California of the	
	3.04	Survey Office. Ontario Ranch Projects: For developments located at an intersection of any two collector or arterial streets, the applicant/developer shall set a monument if one does not already exist at that intersection. Contact the City Survey office for information on reference benchmarks, acceptable methodology and required submittals.	
\boxtimes	3.05	Confirm payment of all Development Impact Fees (DIF) to the Building Department.	
\boxtimes	3.06	Submit electronic copies (PDF and Auto CAD format) of all approved improvement plans, studies and reports (i.e. hydrology, traffic, WQMP, etc.).	
4.	PRIO	R TO FINAL ACCEPTANCE, APPLICANT SHALL:	
\boxtimes	4.01	Complete all Conditions of Approval listed under Sections 1-3 above.	
\boxtimes	4.02	Pay all outstanding fees pursuant to the City of Ontario Municipal Code, including but not limited to, plan check fees, inspection fees and Development Impact Fees.	
	4.03	The applicant/developer shall submit a written request for the City's final acceptance of the project addressed to the City Project Engineer. The request shall include a completed Acceptance and Bond Release Checklist, state that all Conditions of Approval have been completed and shall be signed by the applicant/developer. Upon receipt of the request, review of the request shall be a minimum of 10 business days. Conditions of Approval that are deemed incomplete by the City will cause delays in the acceptance process.	
	4.04	Submit record drawings (PDF) for all public improvements identified within Section 2 of these Conditions of Approval.	

Last Revised 4/17/2023 Page 11 of 13 DAB Date: May 1, 2023



EXHIBIT 'A'

ENGINEERING DEPARTMENT First Plan Check Submittal Checklist

Project Number: Tract Map No. TM-20536 and/or PMTT22-021, PSPA22-002

The following items are required to be included with the first plan check submittal:

- 1. A copy of this check list
- 2.

 Payment of fee for Plan Checking
- 3. 🛛 One (1) copy of Engineering Cost Estimate (on City form) with engineer's wet signature and stamp.
- 5. 🛮 Include a PDF (electronic submittal) of each required improvement plan at every submittal.

- 9. Four (4) sets of Recycled Water improvement plan (include recycled water demand calculations showing low, average and peak water demand in GPM for the proposed development and proposed water meter size and an exhibit showing the limits of areas being irrigated by each recycled water meter)
- 10. X Four (4) sets of Public Sewer improvement plan
- 11. Five (5) sets of Public Storm Drain improvement plan
- 12.

 Three (3) sets of Public Street Light improvement plan
- 13. Mark Three (3) sets of Signing and Striping improvement plan
- 14.

 Three (3) sets of Fiber Optic plan (include Auto CAD electronic submittal)
- 15. Three (3) sets of HOA Landscape improvement plans. Show corner sight line distance per engineering standard drawing 1309.
- 16. ☑ Five (5) sets of CFD Landscape improvement plans. Show corner sight line distance per engineering standard drawing 1309.
- 17. A Three (3) sets of Dry Utility plans within public right-of-way (at a minimum the plans must show existing and ultimate right-of-way, curb and gutter, proposed utility location including centerline dimensions, wall to wall clearances between proposed utility and adjacent public line, street work repaired per Standard Drawing No. 1306. Include Auto CAD electronic submittal)
- 18. Three (3) sets of Traffic Signal improvement plan and One (1) copy of Traffic Signal Specifications with modified Special Provisions. Please contact the Traffic Division at (909) 395-2154 to obtain Traffic Signal Specifications.

Last Revised 4/17/2023 Page 12 of 13

DAB Date: May 1, 2023



- 20. One (1) copy of Hydrology/Drainage study
- 21. One (1) copy of Soils/Geology report
- 22.

 Payment for Final Map/Parcel Map processing fee
- 23. Three (3) copies of Final Map/Parcel Map
- 24. One (1) copy of approved Tentative Map
- 25. M One (1) copy of Preliminary Title Report (current within 30 days)
- 26. One (1) copy of Traverse Closure Calculations
- 27. One (1) set of supporting documents and maps (legible copies): referenced improvement plans (full size), referenced record final maps/parcel maps (full size, 18"x26"), Assessor's Parcel map (full size, 11"x17"), recorded documents such as deeds, lot line adjustments, easements, etc.
- 28.

 Two (2) copies of Engineering Report and an electronic file (include PDF format electronic submittal) for recycled water use.
- 29. Other: Final Utility Systems Map (USM) per Conditions of Approval from OMUC.



CITY OF ONTARIO MEMORANDUM



DATE: April 14, 2023

TO: Angela Truong, Engineering Department
CC: Edmelynne Hutter, Planning Department
FROM: Heather Young, Utilities Engineering Division

Christy Stevens, Utilities Engineering Division

SUBJECT: DPR#4 REV2 - Utilities Engineering Conditions of Approval (COA) (#9117)

PROJECT NO.: TM-20536 (PMTT22-021)

BRIEF DESCRIPTION:

A Tentative Tract Map No. 20536, subdividing 23.2 acres of land for condominium purposes, into 107 lots to facilitate the development of 274 dwellings, located approximately 875 feet south of the intersection of Riverside Drive and Archibald Avenue, within the Planning Area 1 Neighborhood 2 of the Countryside Specific Plan (APN(s): 0218-111-60, 0218-111-61). Related File: PSPA22-002.

OMUC UTILITIES ENGINEERING DIVISION CONDITIONS OF APPROVAL

CONDITIONS OF APPROVAL: The Ontario Municipal Utilities Company (OMUC) Utilities Engineering Division recommends this application for approval subject to the Conditions of Approval outlined below and compliance with the City's Design Development Guidelines, Specifications Design Criteria, and City Standards. The Applicant shall be responsible for the compliance with and the completion of all the following applicable Conditions of Approval prior to the following milestones and subject to compliance with City's Design Development Guidelines, Specifications Design Criteria, and City Standards:

General Conditions:

 Standard Conditions of Approval: Project shall comply with the requirements set forth in the Amendment to the Standard Conditions of Approval for New Development Projects adopted by the City Council (Resolution No. 2017-027) on April 18, 2017, or as amended or superseded by Council Resolution; as well as project-specific conditions/requirements as outlined below.

Prior to Issuance of Any Permits (Grading, Building, Demolition and Encroachment), unless other timeline milestones are specified by individual conditions below, the Applicant Shall:

General Conditions (Section 2.A, Other conditions): The Applicant shall comply with the following:

- Inherited Requirements and Conditions of Approval: This project is subject to all the Requirements and Conditions of Approval of related entitlements, PDA_22-005, and the Countryside Specific Plan, as amended. Any conflict in Conditions of Approval and requirements, the Conditions of Approval below for this Project will supersede.
- 3. <u>Final Utilities Systems Map (USM):</u> Submit a Final Utilities Systems Map (USM) as part of the precise grading plan submittal that meets all the City's USM requirements. These requirements include to show and label all existing and proposed utilities (including all appurtenances such as backflow devices, DCDAs, etc.), sizes, points of connection, and any easements. The final utility design shall comply with all Division of Drinking Water (CCR §64572) Separation Requirements. See Utility Systems Map (USM) Requirements document for details.
- 4. Note the following definitions and concepts for Public Utility Improvements and Private Utility Improvements:

 Public Improvements shall be designed per City Public Design Guidelines and City Standards and constructed through a City Encroachment Permit; and Private Onsite Improvements shall be designed per Building Code and Plumbing Code and constructed through a City Building Permit.

- a. Public Utility Improvements include the following: water main pipelines and sewer main pipelines; sewer laterals connecting to a Public Sewer Main up to the Cleanout (or Manhole) at PL/RoW; water services and connected appurtenances (Meters/Meter Boxes, Fire Hydrants, Airvacs, Blowoffs, etc.) connecting to a Public Water Main per City Standards; and Fire Services connecting to a Public Water Main from the Main up to the DCDA. Public Water Improvements and Public Sewer Improvements are required to be designed and constructed through Public Improvement Plans with Plan View and Profile View per City Standards, Guidelines, and Requirements.
- b. Private Utility Improvements include the following: onsite water plumbing lines after a Public Meter, or after the Fire DCDA and including the DCDA; Backflow Devices and other Cross-Connection Prevention; onsite sewer upstream of the Public Sewer Lateral, including the Cleanout (or Manhole) at PL/RoW/PUE Edge; Monitoring Manholes and other Wastewater Pretreatment Facilities. Private Onsite Utility Improvements are required to be designed and constructed per Building and Plumbing Plans with: the Backflows, DCDAs, Cleanout (or Manhole) at PL/RoW/PUE Edge, and Monitoring Manholes being designed and constructed through a Precise Grading Plan; and, the other Pretreatment Devices (Grease Interceptor, Sand, Oil Interceptors, etc.) and the connections to the buildings and structures through a building Plumbing Plan.
- 5. Public Utilities and Public Right-of-Way including Public Utility Easements (PUE): All City of Ontario Public Utilities shall be installed within a Public Right-of-Way (RoW), or within a Public Utility Easements (PUE), or within a combination of RoW and PUE. In this case, Public Utilities is referring to the mains and connected appurtenances of the following City of Ontario/OMUC Utilities: Public Potable Water; Public Recycled Water; and Public Sanitary Sewer. Public Utilities shall be subject to the Minimum RoW/PUE Area Requirements and PUE Restrictions:
 - a. Minimum RoW Area Requirements: Public Utilities shall be installed within in existing RoW/PUE in alignments/locations that meet the following minimum RoW/PUE areas surrounding the Public Utilities, and/or additional RoW/PUE shall be dedicated/granted to the City to provide the following minimum RoW/PUE areas surrounding the Public Utilities:
 - i. For each main, the RoW/PUE Area shall be a minimum of 20 feet wide, centered on the utility main with a minimum of 10 feet of RoW/PUE on each side of the main and this minimum area shall extend a minimum for 10 feet past the end of a main;
 - ii. For each Service/Lateral, the RoW/PUE Area shall be a minimum of 10 feet wide, centered on the service/lateral with a minimum of 5 feet of PRoW on each side of each service/lateral;
 - iii. For each water meter box, the RoW/PUE Area shall be a minimum of 5 feet behind and 5 feet on each side of a water meter box;
 - iv. For each water appurtenances (fire hydrants, blowoffs, airvacs, etc), the RoW/PUE Area shall be a minimum of 5 feet on each side surrounding the water appurtenances (fire hydrants, blowoffs, airvacs, etc);
 - v. The RoW/PUE minimum areas for separate Public Utilities may overlap, provide that all minimum separations and PUE Restrictions are met.
 - b. <u>PUE Restrictions:</u> The Minimum PUE Area required surrounding Public Utilities shall be subject to the following restrictions:
 - i. The Minimum PRoW Area required surrounding Public Utilities shall not contain;
 - A. Any storm water quality improvements (infiltration, detention, retention, bioswale, etc);
 - B. Landscaping with thick or intrusive root structures,
 - C. Any trees;
 - D. Any private utilities, plumbing lines, private fire system, or irrigation lines; or,
 - E. Any permanent structures or overhangs of permanent structures.
 - ii. The PUE surface shall be designed to allow vehicle access over and along the full length of the utility main by any City maintenance vehicle.
 - iii. Minimum Separations: Within a PUE, all Department of Drinking Water (DDW) Water Main Separations per California Code of Regulations (CCR) §64572 shall be met for all Public Potable Water Mains and Services between: all Public City Utilities; Non-City Utilities; and Private Utilities. Additionally, the following Minimum Separations shall be met:
 - A. At minimum there shall be a 4 feet horizontal separation between each utility as measured between the outside walls of the utility pipelines, or in the case of a Joint Utility Trench, between the outside edge of the Joint Utility Trench and the outside wall of the Utility Pipeline.
 - B. Public Utility mains shall not be located behind curb or under curb & gutter and shall be located at minimum of 5 feet from curbface.

6. <u>Well Abandonment</u>: All existing Ground Water Wells shall be abandoned per County and State requirements prior to grading if they are not authorized to remain in service by the City's Water Resources Section.

Sanitary Sewer Conditions (Section 2.C): The Applicant shall comply with the following:

- 7. <u>Sewer Sub-Area Master Plans (SSAMP):</u> Convert the Conceptual Sewer Sub-Area Master Plan to a Final SSAMP pursuant to Section 4-8 of the Sewer Master Plan (SMP) and submit it to OMUC for review and approval with the first submittal of the sewer plans and prior to issuance of any permits.
- 8. <u>Sanitary Sewer Infrastructure:</u> Sanitary sewer infrastructure in TM18810 is required to support this development. If the sanitary sewer infrastructure is not completed by TM18810 and accepted by the City, this development is subject to the improvements required.
 - a. Install 8-inch sewer mains (or approved size per Final SSAMP) throughout the Tract Map streets, with point of connection to the existing 8-inch sewer main in S. Wellsummer Avenue. Public sewer mains installed in private drives shall be within a Public Sewer Easement.

9. Sanitary Sewer Service:

- Each single family detached residence in Lots 1-59 and 97-99 and its onsite private sewer system shall discharge wastewater to the Public Sanitary Sewer System through a Public Sewer Lateral per Standard #2003.
- b. Cluster detached residences and multifamily attached residential buildings and its onsite private sewer system shall discharge wastewater to the Public Sanitary Sewer System through a Public Sewer Lateral per Standard #2003.
- 10. <u>Septic Tank Abandonment</u>: All existing septic tank(s) on the property shall be abandoned per County standards.

Potable Water Conditions (Section 2.D): The Applicant shall comply with the following:

11. Potable Water Infrastructure:

a. Install 8-inch potable water mains throughout the Tract Map streets, with two points of connection by connecting to the existing 12-inch potable water main in Archibald Avenue and the existing 8-inch potable water main in Lewiston Street. Public potable water mains installed in private drives shall be within a Public Water Easement.

12. Potable Water Service:

a. Domestic Service:

- i. Each single family detached residence shall have its own domestic potable water service and meter connected to the Public Potable Water System.
- ii. Multifamily attached residential buildings shall have a domestic potable water service and public master meter connected to the Public Potable Water System with onsite private backflow prevention device and submetering.
- iii. Any Non-Residential Uses needing a potable water service shall have its own potable water service and meter with backflow prevention device connected to the Public Potable Water System.
- b. <u>Backflow Prevention:</u> Each Meter connected to the Public Potable Water System that serves any use that is more than one (1) single family residential unit or any non-residential use requires a backflow prevention device. A Meter connected to the Public Potable Water System that serves only one (1) single family residential unit (and an ADU and/or JADU) in most cases does not require a backflow device.
- c. Fire Water Service: For onsite private Fire System uses:
 - i. Where the domestic water service and meters connected to the Public Potable Water System that serves any use that is more than one (1) single family detached residential unit, or any non-residential use: if an onsite private fire system is required, then a separate Fire Service with Double Check Detector Assembly (DCDA) per City Standard #4208 connected to the Public Potable Water System is required, to serve the onsite private fire system. The onsite fire system and onsite domestic water plumbing system shall be separate.

1. In certain residential cases where a separate fire service with DCDA connected to the Public Potable Water System is not required by above the requirement, and approved by the City Fire Department and the City Building Department, then the California Residential Code must be followed for the residential buildings; if the California Residential Code is not followed for the residential buildings; then a separate fire service with DCDA is required.

Recycled Water Conditions (Section 2.E): The Applicant shall comply with the following:

- 13. <u>City Ordinance 2689:</u> This development shall comply with City Ordinance 2689 and make use of recycled water for all approved uses, including but not limited to landscape irrigation for HOA maintained areas and parks. Appropriately sized public and private mains shall be installed throughout the Project to meet this requirement, as approved by the City.
- 14. Recycled Water Infrastructure:
 - Install recycled water main in Private Drive 'A' to Project's point of service in order to comply with City Ordinance 2689 from the point of connection to the existing 24-inch recycled water main in Archibald Avenue.
- 15. <u>RW Program Requirements:</u> In order to receive RW service, the applicant shall comply with each of the following:
 - a. Prior to Precise Grading Plan Approval and Building Permits Issuance:
 - i. Provide two hard copies and the digital files (in PDF and AutoCAD format) for both on-site and offsite utility plans, including landscape and irrigation improvements.
 - ii. Submit an <u>Engineering Report (ER)</u> to the City detailing recycled water usage for review and approval by the City and the State. The review process for the ER is typically 3 months. City will coordinate the State's approval of the ER.
 - iii. For details, contact OMUCWQPlanCheck@ontarioca.gov.
 - b. Prior to Occupancy Release/Finalizing:
 - i. Pass start-up and cross-connection test successfully.
 - ii. Provide evidence demonstrating the training of on-site supervisor or designee as determined in the ER.



Department

CITY OF ONTARIO

MEMORANDUM

то:	Scott Murphy, Community Development Director (Copy of memo only) Rudy Zeledon, Planning Director (Copy of memo only) Diane Ayala, Advanced Planning Division (Copy of memo only) Charity Hernandez, Economic Development James Caro, Building Department Raymond Lee, Engineering Department Jamie Richardson, Landscape Planning Division Dennis Mejia, Municipal Utility Company Jeremy Phillips, Police Department Paul Erhman, Deputy Fire Chief/Fire Marshal Jay Bautista, Traffic/Transportation Manager Lorena Mejia, Airport Planning Tricia Espinoza, Engineering/NPDES Angela Magana, Community Improvement (Copy of memo only) Jimmy Chang, IPA Department Ben Mayorga, Integrated Waste
FROM:	Edmelynne Hutter, Senior Planner
DATE:	June 27, 2022
SUBJECT:	FILE #: PMTT22-021 Finance Acct#:
_	g project has been submitted for review. Please send one (1) copy and email one (1) copy of port to the Planning Department by .
Note:	Only DAB action is required
	Both DAB and Planning Commission actions are required
	Only Planning Commission action is required
	DAB, Planning Commission and City Council actions are required
	Only Zoning Administrator action is required
ots, located a within the Pla	ESCRIPTION: A Tentative Tract Map (TTM 20536) to subdivide 24.3 acres of land into 107 approximately 875 feet south of the intersection of Riverside Drive and Archibald Avenue, anning Area 1 Neighborhood 2 of the Countryside Specific Plan (APN: 0218-111-60 APN:). Related File: PSPA22-002.
The plan	n does adequately address the departmental concerns at this time.
	No comments
	Report attached (1 copy and email 1 copy)
Z	Standard Conditions of Approval apply
☐ The plan	n does not adequately address the departmental concerns.
	The conditions contained in the attached report must be met prior to scheduling for Development Advisory Board.
Department	O POCICE ANTONIO GAUSAN POLICE OFFICER 7 7 75 77 Signature Title Date



CITY OF ONTARIO MEMORANDUM

TO: Edmelynne Hutter, Senior Planner

Planning Department

FROM: Paul Ehrman, Sr. Deputy Fire Chief/Fire Marshal

Fire Department

DATE: March 14, 2023

SUBJECT: PSPA22-002 - An Amendment to the Countryside Specific Plan, for the

following changes: [1] Divide Neighborhood 2 into different subsets: Neighborhood 2A, 2B, and 2C; [2] increase the unit count in Planning Area 1 (PA 1) from 173 units to 451 units and density from 5.56 du/ac to 7.90 du/ac; [3] change PA1 to uses to include Attached Homes and eliminating the RD 6000-square-foot lot size; and [4] various text changes to be consistent with TOP Policy Plan (APNs:0218-111-60 and 0218-111-61).

(Rev. 3).

☐ The plan <u>does</u> adequately address Fire Department requirements at this time.

⊠ See previous report for conditions.



CITY OF ONTARIO MEMORANDUM

TO: Edmelynne Hutter, Senior Planner

Planning Department

FROM: Paul Ehrman, Sr. Deputy Fire Chief/Fire Marshal

Fire Department

DATE: July 14, 2022

SUBJECT: PMTT22-021 - A Tentative Tract Map (TTM 20536) to subdivide 24.3

acres of land into 107 lots, located approximately 875 feet south of the intersection of Riverside Drive and Archibald Avenue, within the

Planning Area 1 Neighborhood 2 of the Countryside Specific Plan (APN:

0218-111-60 APN: 0218-111-61). Related File: PSPA22-002.

☐ The plan <u>does</u> adequately address Fire Department requirements at this time.

Standard Conditions of Approval apply, as stated below.

SITE AND BUILDING FEATURES:

A. 2019 CBC Type of Construction: Type V-B wood frame

B. Type of Roof Materials: non-rated, ordinary

C. Ground Floor Area(s): Various

D. Number of Stories: Varies

E. Total Square Footage: Various

F. 2019 CBC Occupancy Classification(s): R-2, R-3

CONDITIONS OF APPROVAL:

1.0 GENERAL

- ☑ 1.1 The following are the Ontario Fire Department ("Fire Department") requirements for this development project, based on the current edition of the California Fire Code (CFC), and the current versions of the Fire Prevention Standards ("Standards.") It is recommended that the applicant or developer transmit a copy of these requirements to the on-site contractor(s) and that all questions or concerns be directed to the Bureau of Fire Prevention, at (909) 395-2029. For copies of Ontario Fire Department Standards please access the City of Ontario website at www.ontarioca.gov/Fire/Prevention.

2.0 FIRE DEPARTMENT ACCESS

- ∑ 2.1 Fire Department vehicle access roadways shall be provided to within 150 ft. of all portions of the exterior walls of the first story of any building, unless specifically approved. Roadways shall be paved with an all-weather surface and shall be a minimum of twenty-four (24) ft. wide. See Standard #B-004.

3.0 WATER SUPPLY

4.0 FIRE PROTECTION SYSTEMS

5.0 BUILDING CONSTRUCTION FEATURES

- ∑ 5.1 The developer/general contractor is to be responsible for reasonable periodic cleanup of the development during construction to avoid hazardous accumulations of combustible trash and debris both on and off the site.
- ∑ 5.3 Single station smoke alarms and carbon monoxide alarms are required to be installed per the California Building Code and the California Fire Code.
- ∑ 5.5 All residential chimneys shall be equipped with an approved spark arrester meeting the requirements of the California Building Code.



DEVELOPMENT ADVISORY BOARD DECISION

May 1, 2023

303 East B Street, Ontario, California 91764 Phone: 909.395.2036 / Fax: 909.395.2420

DECISION NO.: [insert #]

FILE NO.: PDEV22-022

DESCRIPTION: A public hearing to consider a Development Plan to construct a monopine wireless telecommunications facility (AT&T) and a 660 square foot ground-mounted equipment enclosure on 4.46 acres of land, located at 648 West D Street (James R. Bryant Park), within the OS-R (Open Space-Recreation) zoning district. (APN: 1048-331-13 and 1048-331-14); submitted by New Cingular Wireless PCS, LLC dba AT&T Mobility. Planning Commission action is required.

PART 1: BACKGROUND & ANALYSIS

NEW CINGULAR WIRELESS PCS, LLC DBA AT&T MOBILITY, (herein after referred to as "Applicant") has filed an application requesting approval of a Development Plan, File No. PDEV22-022, as described in the subject of this Decision (herein after referred to as "Application" or "Project").

PROJECT SETTING: The Project site is comprised of 4.46 acres of land located at 648 West D Street (James R. Bryant Park), which is depicted in Exhibit A: Project Location Map, attached. The properties to the north of the Project site are located within the LDR-5 (Low-Density Residential) zoning district and are developed with single-family homes. Existing land uses, Policy Plan (general plan) and zoning designations, and specific plan land designations on and surrounding the Project site are as follows:

	Existing Land Use	Policy Plan Land Use Designation	Zoning Designation	Specific Plan Land Use Designation
Site:	James R. Bryant Park	OS-R (Open Space – Recreation)	OS-R (Open Space- Recreation)	N/A
North:	Single Family Residential	LDR (Low-Density Residential)	LDR-5 (Low-Density Residential, 2.1-5 DU/Acre)	N/A
South:	Multiple Family Residential	High Density Residential	HDR-45 (High Density Residential—25.1 to 45.0 DU/Acre)	N/A
East:	Single Family Residential	Low Density Residential	LDR-5 (Low Density Residential – 2.1 to 5.0 DU/Acre)	N/A

	Existing Land Use	Policy Plan Land Use Designation	Zoning Designation	Specific Plan Land Use Designation
West:	Single Family Residential	Low Density Residential	LDR-5 (Low Density Residential – 2.1 to 5.0 DU/Acre)	N/A

(1) <u>Background</u> — On April 12, 2022, the Applicant submitted a Development Plan application requesting approval to construct a 65-foot-tall stealth wireless telecommunications facility (monopine) and a 660-square foot equipment enclosure on the Project site.

The Development Code established a 3-tier review process for all wireless telecommunications facilities. The proposed Project is a stealth wireless telecommunication facility located less than 500 feet from existing residential properties and falls under the Tier 3 Review category. Tier 3 review requires Development Plan review, Development Advisory Board recommendation, and Planning Commission project approval.

- (2)Design/Building Layout The proposed monopine wireless telecommunications facility is located on the northeast area of the existing park, with the equipment enclosure located adjacent to the east of the D Street parking at the southeast corner of the Park. The monopine will be centrally located, just to the north of the existing tennis courts. The monopine will be located 274 feet from the southern boundary of the park along D Street, 171 feet from the northern boundary of the park along G Street, and 84 feet from the eastern boundary of the park, adjacent to residential homes. The 660 square foot (22 feet x 30 feet) equipment enclosure area contains the wireless facilities operating equipment and will be set back approximately 15 feet from D Street and 7.5 feet from the eastern property line. The equipment enclosure will be screened from public view by a decorative masonry block wall and existing landscaping. The monopine wireless facility will measure 58 feet to the top of the proposed antennas and the overall height will measure 65 feet to the top of the artificial foliage. The Project site plan is depicted in Exhibit B: Site Plan and Exhibit C: Enlarged Site Plan. The proposed facility will increase wireless coverage within the immediate vicinity of the Project site, as illustrated in Exhibit G: Propagation Map (existing and proposed wireless coverage).
- (3) <u>Site Access/Parking</u> The wireless telecommunications facility will be accessed from D Street via an existing 10-foot-wide driveway located along the southern property line. The Development Code requires one off-street parking space to be provided for wireless carrier personnel to be able to access and maintain the site, which has been provided adjacent to the proposed equipment enclosure.
- (4) <u>Wireless Facility Design</u> The Applicant is proposing the construction of a monopine design for the wireless telecommunications antenna (see Exhibits D and E: Elevations and Photo Simulations). The monopine design mimics the shape and appearance of a live pine tree and uses faux branches and foliage to screen the antenna from public view. The length of branches and artificial foliage have been

conditioned to extend up to seven feet above the antenna and their mounting brackets to provide a natural appearance. Branches are also required to protrude horizontally beyond the radio units and mounting brackets, to screen the equipment. The radio units will be screened with "socks," or pieces of foliage designed to mask the units and the trunk (pole) will be covered in faux bark.

The facility includes a 660 square foot equipment enclosure area, to be constructed of split-face concrete block, with a corrugated metal gate. The equipment enclosure serves to protect the monopine's ground-mounted equipment, such as backup generators and equipment cabinets, from vandalism, vagrancy, or other potential nuisance activities. The facility, which will be set back approximately 15 feet from D Street and 7.5 feet from the eastern property line and located adjacent to the east of the parking lot.

- (5) <u>Landscaping</u> The Development Code requires wireless telecommunications facilities to be landscaped, and to be provided with appropriate screening trees and plantings. The Applicant has proposed three Coast Live Oaks and three Aleppo Pines as the screening trees, as they are compatible with the overall visual aesthetic of the surrounding area (see Exhibit F: Landscape Plan).
- (6) <u>Signage</u> Pursuant to Development Code requirements, an informational sign (measuring 2 feet x 2 feet), which includes the carrier's information and an emergency contact number, will be installed outside the facility enclosure. All other Project signage is required to comply with sign regulations provided in Ontario Development Code Division 8.1. Prior to the issuance of a Building Permit for the installation of any new on-site signage, the Applicant is required to submit Sign Plans for Planning Department review and approval.
- (7) <u>Community Outreach</u> On March 27, 2023, community notices were mailed to all property owners located within 500 feet of the Project site (see Attachment A: Correspondence from Community Outreach Mailers, attached). The intent of the notice was to inform the surrounding community of the proposed Project and answer any questions. A total of five residents provided comments opposing the Project. Below is a summary of concerns/comments raised by the residents and staff responses:
- (a) Concerns about health and safety impacts of the monopine located within the park and in close proximity to an existing residential neighborhood.

According to the Federal Communications Commission (FCC), radiofrequency emissions from antennas used for cellular and PCS transmissions result in exposure levels on the ground that are typically thousands of times below safety limits. These safety limits were adopted by the FCC based on the recommendations of expert organizations and endorsed by agencies of the Federal government responsible for health and safety.

(1) The Federal government has made the determination that wireless telecommunication facilities do not generate harmful or hazardous effects that could or would be detrimental to the public health, safety, or welfare or materially injurious to the

properties or improvements in the vicinity. The Applicant shall comply with all the conditions of approval.

(b) Reduction in residential property values due to the proximity of the monopine wireless facility.

There is no evidence that a wireless facility, within an existing park, will lower property values. In fact, homes values increase with a nearby park. Wireless telecommunications facilities are required to be developed in harmony with the surrounding environment and be as unobtrusive as possible when located in visually prominent locations such as public parks and within or adjacent to residential communities. The proposed monopine wireless telecommunications facility is a stealth design centrally located within the park, and will be surrounded by existing mature trees, with additional screening through the installation of dense landscaping including three Coast Live Oaks and three Aleppo Pine trees. The proposed equipment enclosure is designed with decorative masonry block to be consistent with existing structures within the park.

(8) <u>Land Use Compatibility</u> — The intent of a Conditional Use Permit ("CUP") application and review is to ensure that the proposed use will be operated in a manner consistent with local regulations and to ensure that the use will not be detrimental to the public health, safety, or welfare, or materially injurious to uses, properties or improvements in the vicinity. The City of Ontario's Development Code describes a CUP as the following:

Division 4.02, Section 4.02.015: Conditional Use Permit Purposes – The purpose of this Section is to establish a procedure to ensure that a degree of compatibility is maintained with respect to certain uses on certain properties, due to their nature, intensity or size, or to compensate for variations and degrees of technological processes and equipment as related to the generation of noise, smoke, dust, fumes, vibration, odors and other practical hazards.

Approval of a CUP first requires making certain findings which show that the proposed use is consistent with all City of Ontario codes, land uses, and other applicable requirements. Additionally, the use must be compatible with the other surrounding uses; therefore, approving a CUP is discretionary in nature. The project site is located within the OS-R (Open Space-Recreation) zoning district. Because the project site is located within 500 of residentially zoned properties, a CUP is required. Telecommunication wireless facilities may be established within 500 of residentially zoned properties with a CUP if it is demonstrated that the wireless facility design and operations will have no impact to the surrounding community and it's compatible with the other surrounding developments. The monopine is located on the northeast portion of the existing park, approximately 84 feet from residential homes to the east, 237 feet from residential homes (across D Street) to the north and 320 feet residential homes to the west (across San Antonio Avenue). The monopine wireless telecommunications facility is a stealth design that will be centrally located within the park. The monopine will be surrounded by existing mature trees, with additional screening through the installation of dense landscaping including three Coast Live Oaks and three Aleppo Pine trees. Based upon the monopine location, which is setback a minimum of 84 feet from the nearest residential home, staff believes that proposed wireless monopine will not visually or negatively impact the surrounding residential neighborhoods. The equipment enclosure facility, which will be set back approximately 15 feet from D Street and 7.5 feet from the existing residential homes on the east, will be screened from public view by a decorative masonry block wall and existing landscaping. The Project is consistent with similar wireless facilities constructed at City public parks including two existing stealth wireless telecommunication facilities located within Westwind Park and one facility within Anthony Munoz Park. Incorporation of recommended conditions of approval will provide mitigation to potential impacts associated with the proposed use.

PUBLIC NOTIFICATION: The subject application was advertised as a hearing in at least one newspaper of general circulation in the City of Ontario (the <u>Inland Valley Daily Bulletin</u> newspaper).

AGENCY/DEPARTMENT REVIEWS: Each City agency/department has been provided the opportunity to review and comment on the subject application and recommend conditions of approval to be imposed upon the application. At the time of the Decision preparation, recommended conditions of approval were provided and are included with this Decision.

AlrPORT LAND USE COMPATIBILITY PLAN (ALUCP) COMPLIANCE: The California State Aeronautics Act (Public Utilities Code Section 21670 et seq.) requires that an Airport Land Use Compatibility Plan be prepared for all public use airports in the State; and requires that local land use plans and individual development proposals must be consistent with the policies set forth in the adopted Airport Land Use Compatibility Plan.

On April 19, 2011, the City Council of the City of Ontario approved and adopted the ONT ALUCP, establishing the Airport Influence Area for Ontario International Airport, which encompasses lands within parts of San Bernardino, Riverside, and Los Angeles Counties, and limits future land uses and development within the Airport Influence Area, as they relate to noise, safety, airspace protection, and overflight impacts of current and future airport activity. As the recommending body for the Project, the Development Advisory Board has reviewed and considered the facts and information contained in the Application and supporting documentation against the ONT ALUCP compatibility factors, including [1] Safety Criteria (ONT ALUCP Table 2-2) and Safety Zones (ONT ALUCP Map 2-2), [2] Noise Criteria (ONT ALUCP Table 2-3) and Noise Impact Zones (ONT ALUCP Map 2-3), [3] Airspace protection Zones (ONT ALUCP Map 2-4), and [4] Overflight Notification Zones (ONT ALUCP Map 2-5). As a result, the Development Advisory Board, therefore, finds and determines that the Project, when implemented in conjunction with the conditions of approval, will be consistent with the policies and criteria set forth within the ONT ALUCP.

COMPLIANCE WITH THE ONTARIO PLAN: The proposed Project is consistent with the principles, goals and policies contained within the Vision, Governance, Policy Plan (general plan), and City Council Priorities components of The Ontario Plan ("TOP"). More

specifically, the goals and policies of TOP that are furthered by the proposed Project are as follows:

(1) <u>City Council Goals</u>.

- Invest in the Growth and Evolution of the City's Economy
- Operate in a Businesslike Manner
- Focus Resources in Ontario's Commercial and Residential Neighborhoods

(2) <u>Governance</u>.

Decision Making:

- Goal G1: Sustained decision-making that consistently moves Ontario towards its Vision by using The Ontario Plan as a framework for assessing choices.
- ➤ <u>G 1-2. Long-term Benefit</u>. We require decisions to demonstrate and document how they add value to the community and support the Ontario Vision.

(3) Policy Plan (General Plan)

Land Use Element:

- Goal LU-2 Compatibility: Compatibility between a wide range of uses and a resultant urban patterns and forms.
- ➤ <u>LU-2.6 Infrastructure Compatibility</u>. We require infrastructure to be aesthetically pleasing and in context with the community character.

Community Economics Element:

- ➤ <u>CE-2.1 Development Projects</u>. We require new development and redevelopment to create unique, high-quality places that add value to the community.
- ➤ <u>CE-2.4 Protection of Investment</u>. We require that new development and redevelopment protect existing investment by providing architecture and urban design of equal or greater quality.
- ➤ <u>CE-2.5 Private Maintenance</u>. We require adequate maintenance, upkeep, and investment in private property because proper maintenance on private property protects property values.

Community Design Element:

➤ <u>CD-1.3 Existing Neighborhoods</u>. We require the existing character of viable residential and non-residential neighborhoods be preserved, protected, and enhanced.

- Goal CD-2 Design Quality: A high level of design quality resulting in neighborhoods, public spaces, parks, and streetscapes that are attractive, safe, functional, human-scale, and distinct.
- ➤ <u>CD-2.1 Quality Building Design and Architecture</u>. We encourage all development projects to convey visual interest and character through:
- Building volume, massing, and height to provide context-appropriate scale and proportion;
- A true architectural style which is carried out in plan, section, and elevation through all aspects of the building and site design and appropriate for its setting; and
- Exterior building materials that are articulated, high quality, durable, and appropriate for the architectural style.
- ➤ <u>CD-2.8 Safe Design</u>. We incorporate defensible space design into new and existing developments to ensure the maximum safe travel and visibility on pathways, corridors, and open space and at building entrances and parking areas by avoiding physically and visually isolated spaces, maintaining visibility and accessibility, and using lighting.
- ➤ <u>CD-2.9 Landscape Design</u>. We encourage durable, sustainable, and drought-tolerant landscaping materials and designs that enhance the aesthetics of structures, create and define public and private spaces, and provide shade and environmental benefits.
- ➤ <u>CD-2.13 Entitlement Process</u>. We work collaboratively with all stakeholders to ensure a high degree of certainty in the efficient review and timely processing of all development plans and permits.
- ➤ <u>CD-3.6 Managed Infrastructure</u>. We collaborate with developers and property owners to facilitate development that realizes the envisioned character and functionality of the Place Type through the use of green and shared infrastructure within each Place Type.
- <u>Goal CD-5 Protection of Investment</u>: A sustained level of maintenance and improvement of properties, buildings, and infrastructure that protects the property values and encourages additional public and private investments.
- ➤ <u>CD-5.1 Maintenance of Buildings and Property</u>. We require all public and privately-owned buildings and property (including trails and easements) to be properly and consistently maintained.
- ➤ <u>CD-5.2 Maintenance of Infrastructure</u>. We require the continual maintenance of infrastructure.

HOUSING ELEMENT COMPLIANCE: The Project is consistent with the Housing Element of the Policy Plan (general plan) component of The Ontario Plan, as the Project site is not one of the properties in the Housing Element Sites contained in Tables B-1 and B-2 (Housing Element Sites Inventory) of the Housing Element Technical Report.

PART 2: RECITALS

WHEREAS, the Project is exempt from CEQA pursuant to a categorical exemption (listed in CEQA Guidelines Article 19, commencing with Section 15300) and the application of that categorical exemption is not barred by one of the exceptions set forth in CEQA Guidelines Section 15300.2; and

WHEREAS, Ontario Development Code Table 2.02-1 (Review Matrix) grants the Development Advisory Board (hereinafter referred to as "DAB") the responsibility and authority to review and make recommendation to the Planning Commission on the subject Application; and

WHEREAS, all members of the DAB of the City of Ontario were provided the opportunity to review and comment on the Application, and no comments were received opposing the proposed development; and

WHEREAS, the Project has been reviewed for consistency with the Housing Element of the Policy Plan component of The Ontario Plan, as State Housing Element law (as prescribed in Government Code Sections 65580 through 65589.8) requires that development projects must be consistent with the Housing Element, if upon consideration of all its aspects, it is found to further the purposes, principals, goals, and policies of the Housing Element; and

WHEREAS, the Project is located within the Airport Influence Area of Ontario International Airport, which encompasses lands within parts of San Bernardino, Riverside, and Los Angeles Counties, and is subject to, and must be consistent with, the policies and criteria set forth in the Ontario International Airport Land Use Compatibility Plan (hereinafter referred to as "ONT ALUCP"), which applies only to jurisdictions within San Bernardino County, and addresses the noise, safety, airspace protection, and overflight impacts of current and future airport activity; and

WHEREAS, City of Ontario Development Code Division 2.03 (Public Hearings) prescribes the manner in which public notification shall be provided and hearing procedures to be followed, and all such notifications and procedures have been completed; and

WHEREAS, on May 1, 2023, the DAB of the City of Ontario conducted a hearing on the Application and concluded said hearing on that date; and

WHEREAS, all legal prerequisites to the adoption of this Decision have occurred.

PART 3: THE DECISION

NOW, THEREFORE, IT IS HEREBY FOUND, DETERMINED AND DECIDED by the Development Advisory Board of the City of Ontario as follows:

SECTION 1: Environmental Determination and Findings. As the recommending body for the Project, the DAB has reviewed and considered the information contained in the administrative record for the Project, including all written and oral evidence provided during the comment period. Based upon the facts and information contained in the administrative record, including all written and oral evidence presented to the DAB, the DAB finds as follows:

- (1) The Project is categorically exempt from the requirements of the California Environmental Quality Act (CEQA) pursuant to Section 3 (Class 15303, New Construction or Conversion of Small Structures) of the CEQA Guidelines, which consists of the construction and location of limited numbers of new, small facilities or structures; installation of small new equipment and facilities in small structures; and the conversion of existing small structures from one use to another where only minor modifications are made in the exterior of the structure.
- (2) The application of the categorical exemption is not barred by one of the exceptions set forth in CEQA Guidelines Section 15300.2; and
- (3) The determination of CEQA exemption reflects the independent judgment of the DAB.

<u>SECTION 2</u>: <u>Concluding Facts and Reasons</u>. Based upon the substantial evidence presented to the DAB during the above-referenced hearing and upon the facts and information set forth in Parts I (Background and Analysis) and II (Recitals), above, and the determinations set forth in Sections 1, above, the DAB hereby concludes as follows:

- (1) The proposed development at the proposed location is consistent with the goals, policies, plans and exhibits of the Vision, Policy Plan (General Plan), and City Council Priorities components of The Ontario Plan. The proposed Project is located within the OS-R (Open Space Recreation) land use district of the Policy Plan Land Use Map, and the OS-R (Open Space-Recreation) zoning district. The development standards and conditions under which the proposed Project will be constructed and maintained, is consistent with the goals, policies, plans, and exhibits of the Vision, Policy Plan (General Plan), and City Council Priorities components of The Ontario Plan; and
- (2) The proposed development is compatible with those on adjoining sites in relation to location of buildings, with particular attention to privacy, views, any physical constraint identified on the site and the characteristics of the area in which the site is located. The Project has been designed consistent with the requirements of the City of Ontario Development Code and the OS-R (Open Space-Recreation) zoning district, including

standards relative to the particular land use proposed (monopine wireless telecommunications facility), as-well-as building intensity, building and parking setbacks, building height, number of off-street parking and loading spaces, on-site and off-site landscaping, and fences, walls and obstructions; and

- (3) The proposed development will complement and/or improve upon the quality of existing development in the vicinity of the Project and the minimum safeguards necessary to protect the public health, safety and general welfare have been required of the proposed Project. The Development Advisory Board has required certain safeguards, and impose certain conditions of approval, which have been established to ensure that: [ii] the purposes of the Development Code are maintained; [iii] the Project will not endanger the public health, safety or general welfare; [iii] the Project will not result in any significant environmental impacts; [iv] the Project will be in harmony with the area in which it is located; and [v] the Project will be in full conformity with the Vision, City Council Priorities and Policy Plan components of The Ontario Plan; and
- (4) The proposed development is consistent with the development standards and design guidelines set forth in the Development Code, or applicable specific plan or planned unit development. The proposed Project has been reviewed for consistency with the general development standards and guidelines of the Development Code that are applicable to the proposed Project, including building intensity, building and parking setbacks, building height, amount of off-street parking design and landscaping, on-site landscaping, and fences and walls, as-well-as those development standards and guidelines specifically related to the particular land use being proposed (monopine wireless telecommunications facility). As a result of this review, the Development Advisory Board has determined that the Project, when implemented in conjunction with the conditions of approval, will be consistent with the development standards and guidelines described in the Development Code.
- <u>SECTION 3</u>: <u>Development Advisory Board Action</u>. Based on the findings and conclusions set forth in Sections 1 and 2, above, the DAB hereby recommends the Planning Commission APPROVES the Application subject to each and every condition set forth in the Conditions of Approval included as Attachment B of this Decision, and incorporated herein by this reference.
- <u>SECTION 4</u>: <u>Indemnification</u>. The Applicant shall agree to defend, indemnify, and hold harmless, the City of Ontario or its agents, officers, and employees from any claim, action or proceeding against the City of Ontario or its agents, officers or employees to attack, set aside, void or annul this approval. The City of Ontario shall promptly notify the applicant of any such claim, action or proceeding, and the City of Ontario shall cooperate fully in the defense.
- <u>SECTION 5</u>: <u>Custodian of Records</u>. The documents and materials that constitute the record of proceedings on which these findings have been based are located at the City of Ontario City Hall, 303 East "B" Street, Ontario, California 91764. The custodian for

Development Advisory Board Decision File No. PDEV22-022 May 1, 2023

1VIQ 1, 2020	
these records is the City Clerk of the City of inspection by any interested person, upon requ	Ontario. The records are available for lest.
APPROVED AND ADOPTED this 1st day of	f May 2023.
	David and Advisor David Chaire
	Development Advisory Board Chairman

Exhibit A: PROJECT LOCATION MAP



Exhibit B: SITE PLAN

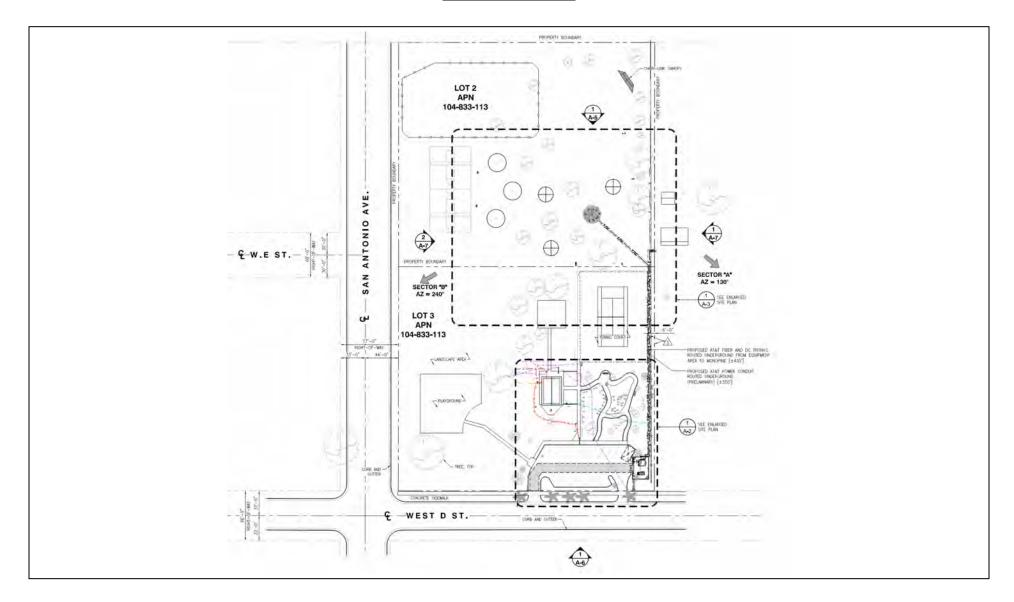


Exhibit C: ENLARGED SITE PLAN (EQUIPMENT ENCLOSURE LOCATION)

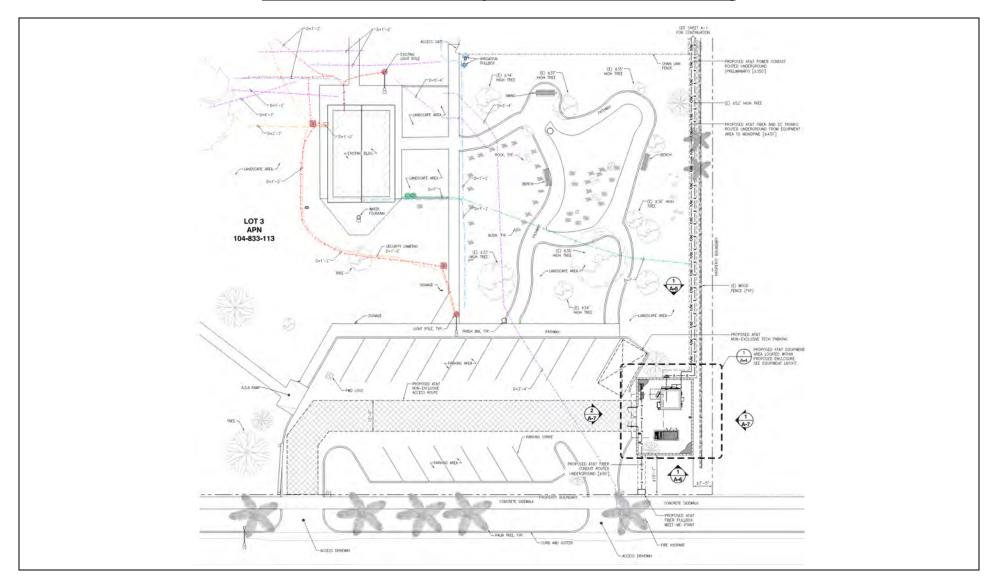


Exhibit C: ENLARGED SITE PLAN (MONOPINE LOCATION)

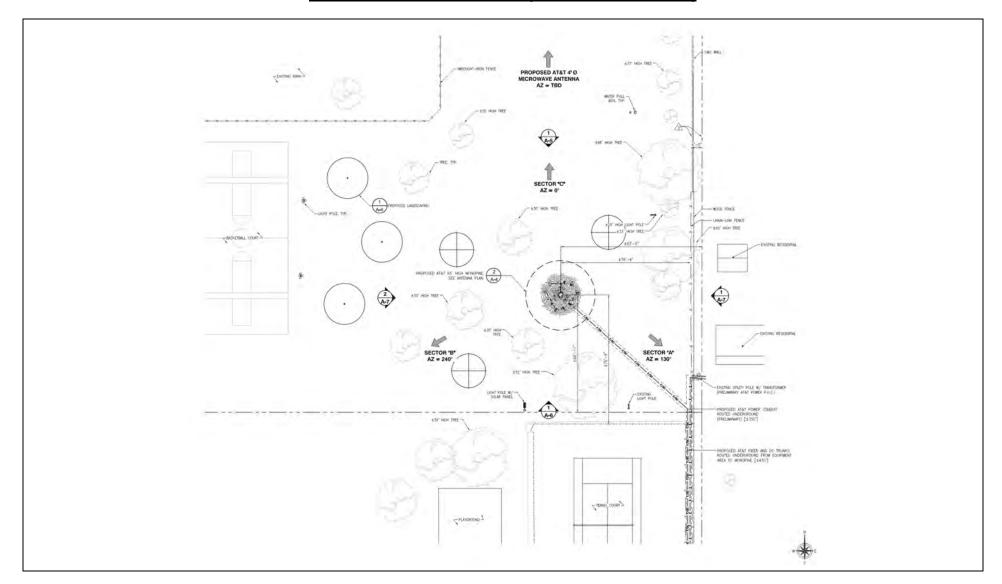


Exhibit D: ELEVATIONS (NORTH)

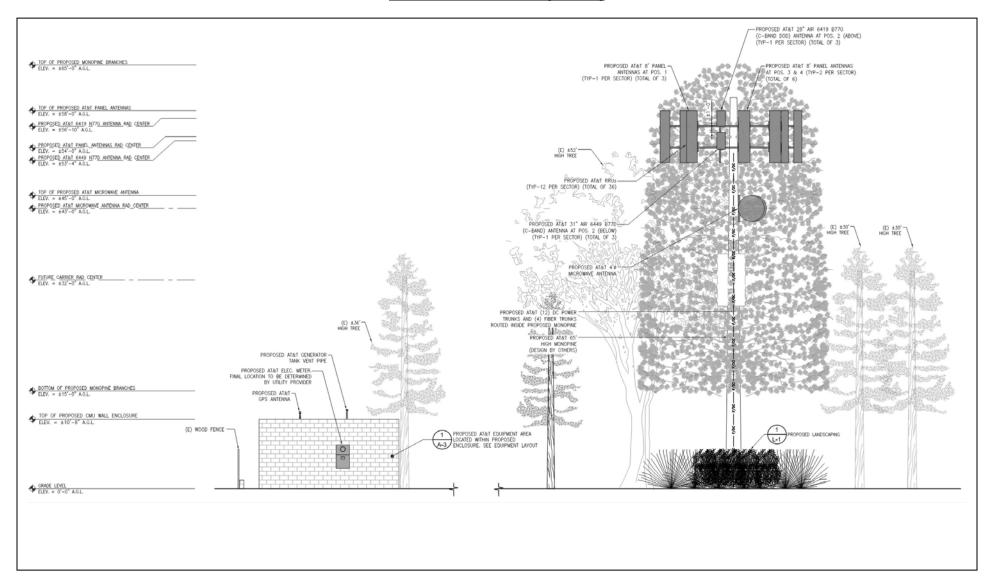


Exhibit D: ELEVATIONS (NORTH - CONTINUED)

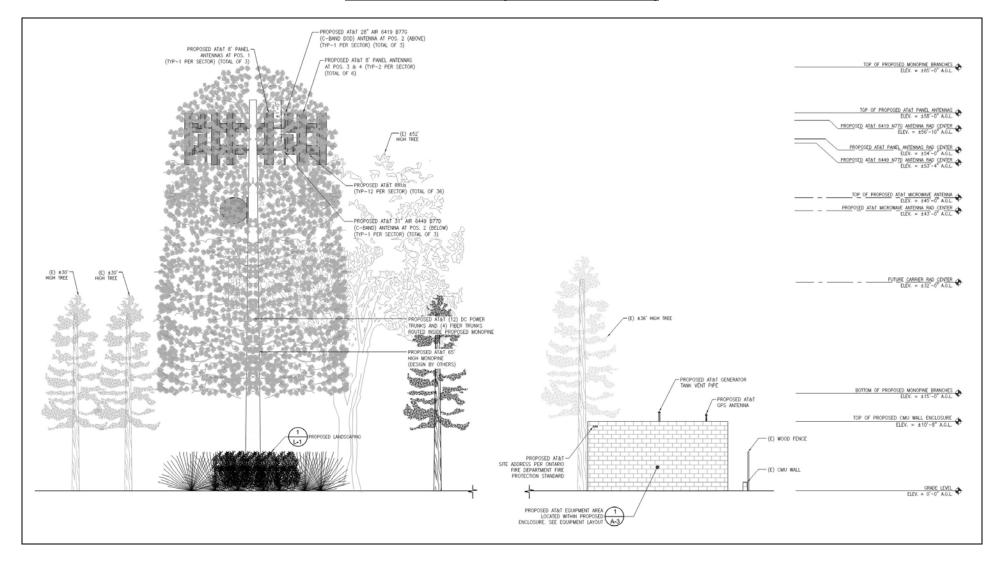


Exhibit D: ELEVATIONS (EAST - CONTINUED)

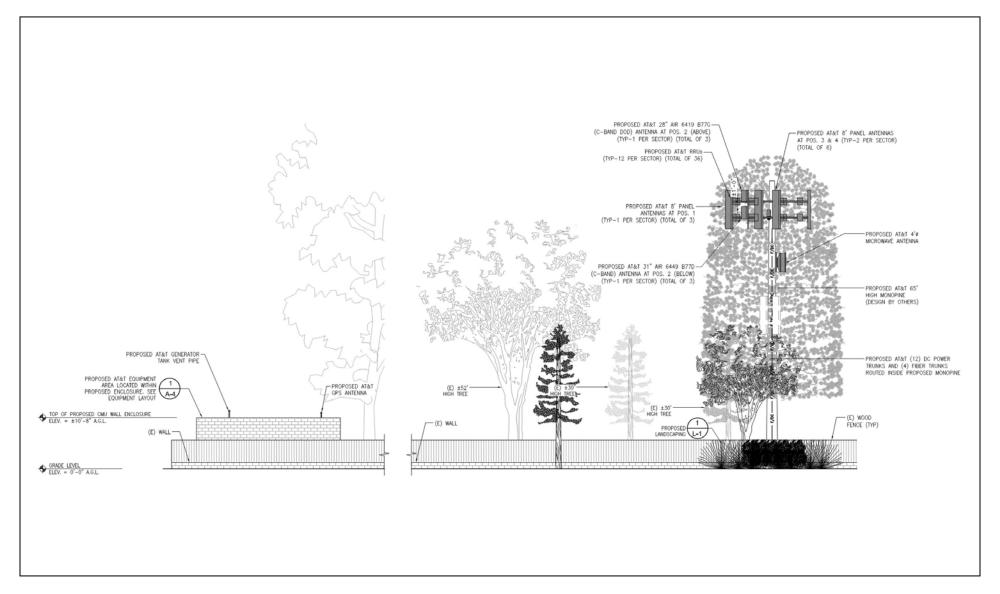


Exhibit D: ELEVATIONS (WEST - CONTINUED)

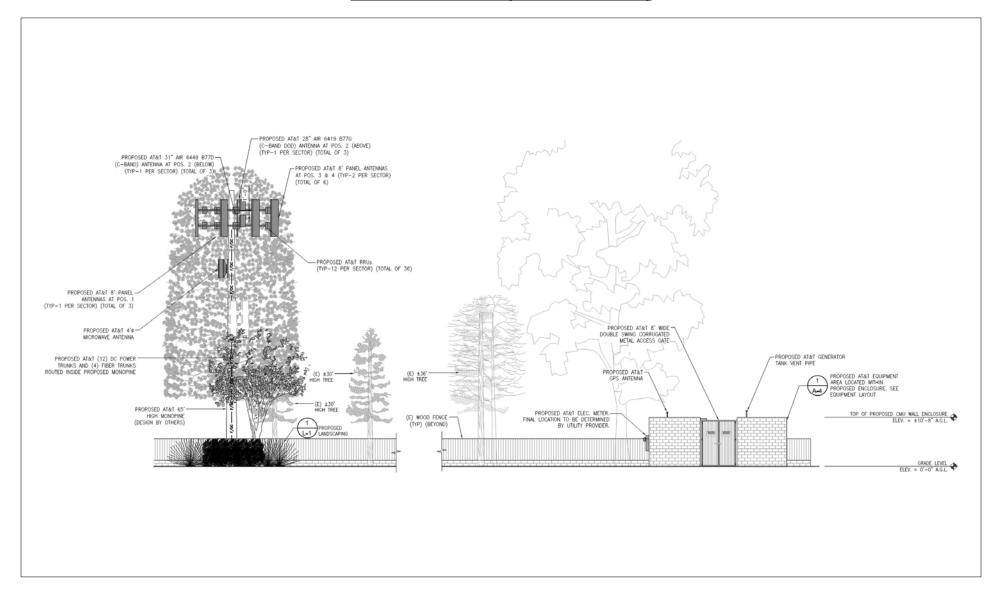


Exhibit E: PHOTO SIMULATIONS




Exhibit F: LANDSCAPE PLAN

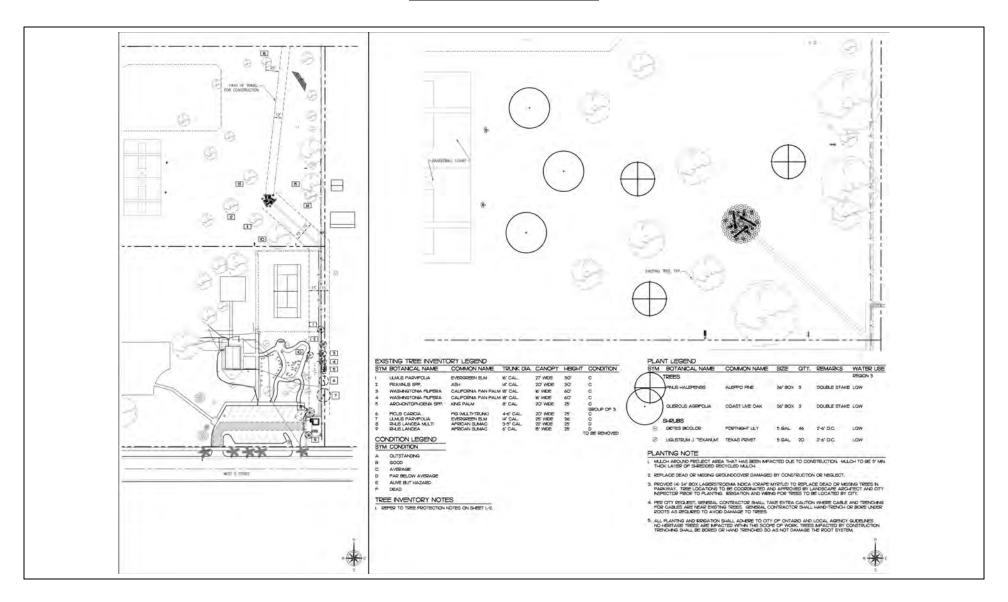


Exhibit G: PROPAGATION MAPS (WITHOUT PROPOSED MONOPINE COVERAGE)

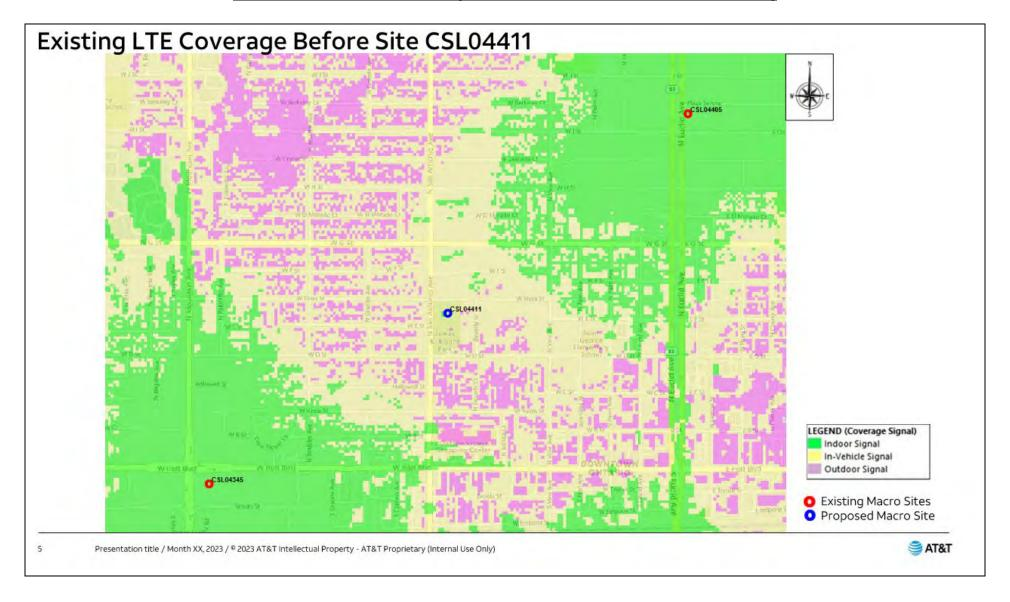
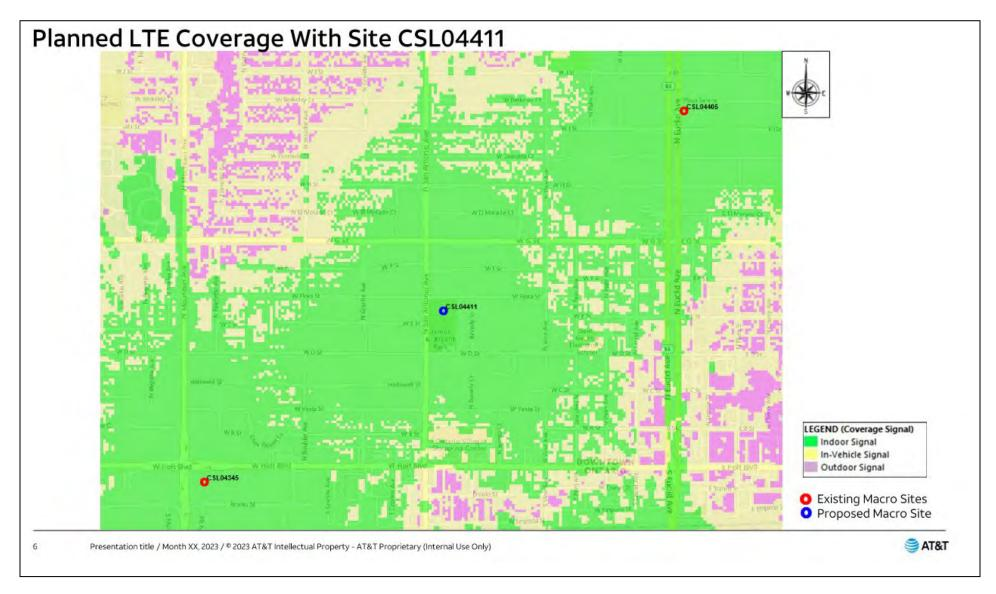


Exhibit G: PROPAGATION MAPS (WITH PROPOSED MONOPINE COVERAGE)



Attachment A: Correspondence from Community Outreach Mailers

(Correspondence to follow this page)

From: Tony T. <tonytrujillo61@gmail.com>
Sent: Saturday, April 1, 2023 1:17 PM

To: Jeanie Irene T. Aguilo **Subject:** Cell tower proposal

Follow Up Flag: Flag for follow up

Flag Status: Flagged

I have just received a notice informing me that the city is planning to put up a cell tower at James Bryant Park. I have been researching the risks of living near one of these towers and the common opinion is that the technology is still fairly new.

That being said, why would the city planners then, risk the health of it's residents by putting one so close to us? I live a block away and frequent this park with my dog, as do many nearby residents.

Wouldn't it make more sense to put a tower up in ANY of the surrounding industrial areas or the many vacant sections of land near the Ontario Airport flight path? Once again, a lower income and less desirable area of the city, is chosen by its leaders for a potentially risky experiment. We may not know the possible harm to residents for years to come. How many city leaders live near cell towers?

Please consider a less populated area for this tower.

Sincerely, Tony Trujillo

From: chelo <consuelocardona1974@gmail.com>

Sent: Thursday, April 6, 2023 9:02 PM

To: Jeanie Irene T. Aguilo

Subject: Proposed Project (Wireless Facility (PDEV22-022)

Follow Up Flag: Flag for follow up

Flag Status: Flagged

Sent from Mail [go.microsoft.com] for Windows

Hello Ms. Jeanie Irene Agilo,

This email is in regards to the proposed wireless project to be installed at the 648 W D St. I am opposed to this project. As a nearby resident to this area, I have many concerns regarding this project. The most important one is the health impact it will have on those of us who live near the area. Research has demonstrated a connection between living near these towers and the increase risk of contracting cancer and other immune deficiency illnesses, headaches, memory loss and cardiovascular stress illnesses. Aside from the health impact it will have on the residents, children will be impacted not only because it will be built on the park section but also in their health leading to an increase risk of Autism Disorders, birth defects, Leukemia, brain tumors, depression, neurological problems, dizziness, and irritability. Regarding the financial impact it will have on the city, it will also impact housing sales leading to a decrease home value making it difficult to buy or sale homes in the area due to the being near a wireless tower.

For these reasons and many more to mention in this e-mail, I strongly oppose the development of this project and request further investigations take place preventing this project from going through.

Attentively, Consuelo Cardona

From: chelo <jgar69377@gmail.com>
Sent: Thursday, April 6, 2023 9:09 PM

To: Jeanie Irene T. Aguilo **Subject:** Project PDEV22-022

Follow Up Flag: Flag for follow up

Flag Status: Flagged

Ms. Aguilo,

This email regarding my disapproval of the proposed wireless project at the 648 W D St site. I live in this a nearby area and am aware of the impact will have on those who live here. There is a high risk for cancer children getting autism and leukemia along with mental health disorders like sleep problems and depression. There are also cardiovascular stress illnesses that occur when living near a wireless tower. No no one wants to live near these areas and our housing market will be impacted greatly. I am opposed to the development of this project.

Attentively, Jessica Garcia

Sent from Mail [go.microsoft.com] for Windows

From: Greg Surmi <greg.surmi@yahoo.com>

Sent: Friday, April 7, 2023 11:16 AM

To: Jeanie Irene T. Aguilo

Subject: Development Plan File No PDEV22-022 Information Request

Follow Up Flag: Flag for follow up

Flag Status: Flagged

Jeanie,

As discussed, please email me the information regarding the time and agenda for the open planning meeting where the proposal to build a cell tower at the James R. Bryant Park will take place.

Thank you, Greg Surmi greg.surmi@yahoo.com 739 W. E Street Ontario, CA 91762

From: Roy Luevano <roy@socaltitlecompany.com>

Sent: Friday, April 7, 2023 3:45 PM

To: Jeanie Irene T. Aguilo **Subject:** proposed project

Follow Up Flag: Flag for follow up

Flag Status: Flagged

Hello Mrs. Aguilo,

This communication is to voice my "opposition" to the proposed construction of a 65 foot monopine cellular antenna (Development Plan/File NO. pdeV22-022) to be located within the James R. Bryant Park, here in the city of Ontario.

After much discussion with various residents in my surrounding community, I am finding much opposition to this proposed development. As you know, there are major health concerns when living near these antennas as they emit large amounts of radiation. Living within 500 feet of this cannot be good for my health or the health of my family, not to mention the health of those utilizing the park on a daily basis. We have many kids there daily playing soccer and baseball, along with people taking their dogs to the dog park for hours on end.

Aside from my health concerns, they are an eyesore in an already troubled park and I have been told they are likely to cause interference with my existing electronics devices.

I honestly feel there are many other, much less populated areas where a tower like this can be erected and still provide a strong signal for cellular use.

One last note, many did not receive your letter regarding this issue and giving everyone only a week to respond is "NOT" ample or sufficient time to respond.

Looking forward to speaking more on this matter at any city council meeting you may schedule.

Thanks for your time!

Roy Luevano 448 N Beverly Sq. Ontario Ca, 91762 909 957-8631

Attachment B: Conditions of Approval

(Conditions of Approval follow this page)



LAND DEVELOPMENT DIVISION CONDITIONS OF APPROVAL

303 East B Street, Ontario, California 91764 Phone: 909.395.2036 / Fax: 909.395.2420

Date Prepared: 4/17/2023

File No: PDEV22-022

Project Description: A public hearing Development Plan to construct a monopine wireless telecommunications facility (AT&T) and a 660 square foot ground-mounted equipment enclosure on 4.46 acres of land, located at 648 West D Street (James R. Bryant Park), within the OS-R (Open Space-Recreation) zoning district. (APN: 1048-331-13 and 1048-331-14); **submitted by New Cingular Wireless PCS, LLC dba AT&T Mobility.**

Prepared By: Jeanie Irene Aguilo, Associate Planner

<u>Phone</u>: 909.395.2418 (direct) <u>Email</u>: jaguilo@ontarioca.gov

The Planning Department, Land Development Section, conditions of approval applicable to the above-described Project, are listed below. The Project shall comply with each condition of approval listed below:

1.0 Standard Conditions of Approval. The project shall comply with the *Standard Conditions* for *New Development*, adopted by City Council Resolution No. 2017-027 on April 18, 2017. A copy of the *Standard Conditions* for *New Development* may be obtained from the Planning Department or City Clerk/Records Management Department.

1.1 <u>Time Limits</u>.

- (a) Development Plan approval shall become null and void 2 years following the effective date of application approval, unless a building permit is issued and construction is commenced, and diligently pursued toward completion, or a time extension has been approved by the Planning Director. This condition does not supersede any individual time limits specified herein, or any other departmental conditions of approval applicable to the Project, for the performance of specific conditions or improvements.
- **1.2** <u>General Requirements.</u> The Project shall comply with the following general requirements:
- (a) All construction documentation shall be coordinated for consistency, including, but not limited to, architectural, structural, mechanical, electrical, plumbing, landscape and irrigation, grading, utility and street improvement plans. All such plans shall be consistent with the approved entitlement plans on file with the Planning Department.
- **(b)** The project site shall be developed in conformance with the approved plans on file with the City. Any variation from the approved plans must be reviewed and approved by the Planning Department prior to building permit issuance.

(c) The herein-listed conditions of approval from all City departments shall be included in the construction plan set for project, which shall be maintained on site during project construction.

1.3 Landscaping.

- (a) The Project shall provide and continuously maintain landscaping and irrigation systems in compliance with the provisions of Ontario Development Code Division 6.05 (Landscaping).
- **(b)** Comply with the conditions of approval of the Planning Department; Landscape Planning Division.
- **(c)** Landscaping shall not be installed until the Landscape and Irrigation Construction Documentation Plans required by Ontario Development Code Division 6.05 (Landscaping) have been approved by the Landscape Planning Division.
- **(d)** Changes to approved Landscape and Irrigation Construction Documentation Plans, which affect the character or quantity of the plant material or irrigation system design, shall be resubmitted for approval of the revision by the Landscape Planning Division, prior to the commencement of the changes.
- **1.4** <u>Walls and Fences</u>. All Project walls and fences shall comply with the requirements of Ontario Development Code Division 6.02 (Walls, Fences and Obstructions).

1.5 Parking, Circulation and Access.

(a) The Project shall comply with the applicable off-street parking, loading and lighting requirements of City of Ontario Development Code Division 6.03 (Off-Street Parking and Loading).

1.6 Site Lighting.

- (a) All off-street parking facilities shall be provided with nighttime security lighting pursuant to Ontario Municipal Code Section 4-11.08 (Special Residential Building Provisions) and Section 4-11.09 (Special Commercial/Industrial Building Provisions), designed to confine emitted light to the parking areas. Parking facilities shall be lighted from sunset until sunrise, daily, and shall be operated by a photocell switch.
- **(b)** Unless intended as part of a master lighting program, no operation, activity, or lighting fixture shall create illumination on any adjacent property.

1.7 Mechanical and Rooftop Equipment.

(a) All exterior roof-mounted mechanical, heating and air conditioning equipment, and all appurtenances thereto, shall be completely screened from public view by parapet walls or roof screens that are architecturally treated so as to be consistent with the building architecture.

(b) All ground-mounted utility equipment and structures, such as tanks, transformers, HVAC equipment, and backflow prevention devices, shall be located out of view from a public street, or adequately screened through the use of landscaping and/or decorative low garden walls.

1.8 <u>Security Standards</u>. The Project shall comply with all applicable requirements of Ontario Municipal Code Title 4 (Public Safety), Chapter 11 (Security Standards for Buildings).

1.9 Signs.

- (a) All Project signage shall comply with the requirements of Ontario Development Code Division 8.1 (Sign Regulations).
- 1.10 <u>Sound Attenuation</u>. The Project shall be constructed and operated in a manner so as not to exceed the maximum interior and exterior noised levels set forth in Ontario Municipal Code Title 5 (Public Welfare, Morals, and Conduct), Chapter 29 (Noise).

1.11 <u>Environmental Requirements.</u>

- (a) The proposed project is categorically exempt from the requirements of the California Environmental Quality Act of 1970 (CEQA), as amended, and the Guidelines promulgated thereunder, pursuant to Section 15303 (Class 3, New Construction or Conversion of Small Structures) of the CEQA Guidelines, which consists of construction and location of limited numbers of new, small facilities or structures as well as the installation of small new equipment and facilities in small structures.
- **(b)** If human remains are found during project grading/excavation/construction activities, the area shall not be disturbed until any required investigation is completed by the County Coroner and Native American consultation has been completed (if deemed applicable).
- (c) If any archeological or paleontological resources are found during project grading/excavation/construction, the area shall not be disturbed until the significance of the resource is determined. If determined to be significant, the resource shall be recovered by a qualified archeologist or paleontologist consistent with current standards and guidelines, or other appropriate measures implemented.
- 1.12 <u>Indemnification</u>. The applicant shall agree to defend, indemnify and hold harmless, the City of Ontario or its agents, officers, and employees from any claim, action or proceeding against the City of Ontario or its agents, officers or employees to attack, set aside, void or annul any approval of the City of Ontario, whether by its City Council, Planning Commission or other authorized board or officer. The City of Ontario shall promptly notify the applicant of any such claim, action or proceeding, and the City of Ontario shall cooperate fully in the defense.

1.13 Additional Fees.

(a) Within 5 days following final application approval, the Notice of Exemption ("NOE") filing fee shall be provided to the Planning Department. The fee shall be paid by check, made payable to the "Clerk of the Board of Supervisors", which shall be forwarded to the San Bernardino County Clerk of the Board of Supervisors, along with all applicable environmental

forms/notices, pursuant to the requirements of the California Environmental Quality Act ("CEQA"). The filing of a NOE is voluntary; however, failure to provide said fee within the time specified will result in the extension of the statute of limitations for the filing of a CEQA lawsuit from 30 days to 180 days.

- **(b)** After the Project's entitlement approval, and prior to issuance of final building permits, the Planning Department's <u>Plan Check</u> and <u>Inspection</u> fees shall be paid at the rate established by resolution of the City Council.
- 1.14 <u>Final Occupancy</u>. The Project Architect of record will certify that construction of each building site and the exterior elevations of each structure shall be completed in compliance with the approved plans. Any deviation to approved plans shall require a resubmittal to the Planning Department for review and approval prior to construction. The Occupancy Release Request Form/Architect Certificate of Compliance shall be provided prior to final occupancy. After the receipt of this Certification, the Planning Department will conduct a final site and exterior elevations inspection. The Owner's Representative and Contractor shall be present.



Department

CITY OF ONTARIO

MEMORANDUM

TO:	Scott Murphy, Community Development Director (Copy of memo only) Rudy Zeledon, Planning Director (Copy of memo only) Diane Ayala, Advanced Planning Division (Copy of memo only) Charity Hernandez, Economic Development James Caro, Building Department Raymond Lee, Engineering Department Jamie Richardson, Landscape Planning Division Dennis Mejia, Municipal Utility Company Jeremy Phillips, Police Department Paul Erhman, Deputy Fire Chief/Fire Marshal Jay Bautista, Traffic/Transportation Manager Lorena Mejia, Airport Planning Tricia Espinoza, Engineering/NPDES Angela Magana, Community Improvement (Copy of memo only) Jimmy Chang, IPA Department Ben Mayorga, Integrated Waste
FROM:	Jeanie Irene Aguilo, Associate Planner
DATE:	April 14, 2022
SUBJECT:	FILE #: PDEV22-022 Finance Acct#:
	g project has been submitted for review. Please send one (1) copy and email one (1) copy of eport to the Planning Department by .
Note:	Only DAB action is required
X	Both DAB and Planning Commission actions are required
	Only Planning Commission action is required
	DAB, Planning Commission and City Council actions are required
	Only Zoning Administrator action is required
facility (Tier square feet of	DESCRIPTION: A Development Plan to construct an unmanned wireless communications 3), with a 63-foot mono-pine and ancillary ground-mounted equipment, on approximately 750 of leased space within 2.24 acres of land located at 648 W D Street, within the OS-R (Open eation) zoning district (APN: 1048-331-13).
The plan	n does adequately address the departmental concerns at this time.
Z	No comments
	Report attached (1 copy and email 1 copy)
	Standard Conditions of Approval apply
The plan	n does not adequately address the departmental concerns.
	The conditions contained in the attached report must be met prior to scheduling for Development Advisory Board.

Signature

Date

Assistant City Orginal

Title



CITY OF ONTARIO

MEMORANDUM

TO:	Scott Murphy, Community Development Director (Copy of memo only) Rudy Zeledon, Planning Director (Copy of memo only) Diane Ayala, Advanced Planning Division (Copy of memo only) Charity Hernandez, Economic Development James Caro, Building Department Raymond Lee, Engineering Department Jamie Richardson, Landscape Planning Division Dennis Mejia, Municipal Utility Company Jeremy Phillips, Police Department Paul Erhman, Deputy Fire Chief/Fire Marshal Jay Bautista, Traffic/Transportation Manager Lorena Mejia, Airport Planning Tricia Espinoza, Engineering/NPDES Angela Magana, Community Improvement (Copy of memo only) Jimmy Chang, IPA Department Ben Mayorga, Integrated Waste
FROM:	Jeanie Irene Aguilo, Associate Planner
DATE:	April 14, 2022
SUBJECT:	FILE #: PDEV22-022 Finance Acct#:
	g project has been submitted for review. Please send one (1) copy and email one (1) copy of port to the Planning Department by .
Note:	Only DAB action is required
X	Both DAB and Planning Commission actions are required
	Only Planning Commission action is required
	DAB, Planning Commission and City Council actions are required
	Only Zoning Administrator action is required
acility (Tier 3 square feet c	ESCRIPTION: A Development Plan to construct an unmanned wireless communications B), with a 63-foot mono-pine and ancillary ground-mounted equipment, on approximately 750 of leased space within 2.24 acres of land located at 648 W D Street, within the OS-R (Open eation) zoning district (APN: 1048-331-13).
The plar	does adequately address the departmental concerns at this time.
	No comments
<u> </u>	Report attached (1 copy and email 1 copy)
	Standard Conditions of Approval apply
The plan	does not adequately address the departmental concerns.
	The conditions contained in the attached report must be met prior to scheduling for Development Advisory Board.
2017 6.	ng Clingal engast. 5/3/22



Department

CITY OF ONTARIO

MEMORANDUM

TO:	Scott Murphy, Community Development Director (Copy of memo only) Rudy Zeledon, Planning Director (Copy of memo only) Diane Ayala, Advanced Planning Division (Copy of memo only) Charity Hernandez, Economic Development James Caro, Building Department Raymond Lee, Engineering Department Jamie Richardson, Landscape Planning Division Dennis Mejia, Municipal Utility Company Jeremy Phillips, Police Department
ò	Paul Erhman, Deputy Fire Chief/Fire Marshal Jay Bautista, Traffic/Transportation Manager Lorena Mejia, Airport Planning Tricia Espinoza, Engineering/NPDES Angela Magana, Community Improvement (Copy of memo only) Jimmy Chang, IPA Department Ben Mayorga, Integrated Waste
FROM:	Jeanie Irene Aguilo, Associate Planner
DATE:	April 14, 2022
SUBJECT:	FILE #: PDEV22-022 Finance Acct#:
	g project has been submitted for review. Please send one (1) copy and email one (1) copy of port to the Planning Department by
Note:	Only DAB action is required
X	Both DAB and Planning Commission actions are required
	Only Planning Commission action is required
	DAB, Planning Commission and City Council actions are required
	Only Zoning Administrator action is required
facility (Tier : square feet o	ESCRIPTION: A Development Plan to construct an unmanned wireless communications 3), with a 63-foot mono-pine and ancillary ground-mounted equipment, on approximately 750 of leased space within 2.24 acres of land located at 648 W D Street, within the OS-R (Open eation) zoning district (APN: 1048-331-13).
The plan	n does adequately address the departmental concerns at this time.
凶	No comments
	Report attached (1 copy and email 1 copy)
	Standard Conditions of Approval apply
The plan	n does not adequately address the departmental concerns.
	The conditions contained in the attached report must be met prior to scheduling for Development Advisory Board.
Engineeri Vanspoi Secti	rg/ion Engineering H/28/2022 Intern H/28/2022

Title

Signature

Date



CITY OF ONTARIO MEMORANDUM



DATE: February 13, 2023

TO: Raymond Lee, Engineering

CC: Jeanie Aguilo, Planning

FROM: Peter Tran, Utilities Engineering

SUBJECT: DPR #2 – Conditions of Approval (COA) Utilties Comments REVISED (#8998)

PDEV22-022 (A Development Plan to construct one 63-foot mono-pine at 648 W. D Street,

PROJECT NO.: James R. Bryant Park)

BRIEF DESCRIPTION

A Development Plan to construct a wireless communications facility (Tier 3), with a stealth, 63-foot-tall monopine antenna and ancillary ground-mounted equipment, on approximately 750 square feet of leased space within 2.24 acres of land located at 648 West D Street, within the OS-R (Open Space-Recreation) zoning district (APN: 1048-331-13).

OMUC UTILITIES ENGINEERING DIVISION CONDITIONS OF APPROVAL

CONDITIONS OF APPROVAL: The Ontario Municipal Utilities Company (OMUC) Utilities Engineering Division recommends this application for approval subject to the Conditions of Approval outlined below and compliance with the City's Design Development Guidelines, Specifications Design Criteria, and City Standards. The Applicant shall be responsible for the compliance with and the completion of all the following applicable Conditions of Approval prior to the following milestones and subject to compliance with City's Design Development Guidelines, Specifications Design Criteria, and City Standards:

 Standard Conditions of Approval: Project shall comply with the requirements as set forth in the Amendment to the Standard Conditions of Approval for New Development Projects adopted by the City Council (Resolution No. 2017-027) on April 18, 2017, or as amended or superseded by Council Resolution; as well as the project-specific conditions/requirements as outlined below.

Prior to Issuance of Any Permits (Grading, Building, Demolition and Encroachment), unless other timeline milestones are specified by individual conditions below, the Applicant Shall:

General Conditions (Section 2.A, Other conditions): The Applicant shall comply with the following:

2. <u>Final Utilities Systems Map (USM)</u>: Submit a Final Utilities Systems Map (FUSM) as part of the precise grading plan submittal that meets all the City's USM requirements. These requirements include to show and label all existing and proposed utilities (including all appurtenances such as backflow devices, DCDAs, etc.), sizes, points of connection, and any easements. The final utility design shall comply with all Division of Drinking Water (CCR §64572) Separation Requirements. See Utility Systems Map (USM) Requirements document for details.

Sanitary Sewer Conditions (Section 2.C): The Applicant shall comply with the following:

3. <u>Proposed Mono-pine Location:</u> The proposed mono-pine will be required a minimum of 20 feet away from the onsite, existing public sewer and to protect it in place.

AIRPORT LAND USE COMPATIBILITY PLANNING CONSISTENCY DETERMINATION REPORT



Project File No.:	PDEV22-022			Reviewed By:						
Address:	648 West D Street			Lorena Mejia						
APN:	1048-331-13									
Existing Land Use:	James R Bryant	City Park		Contact Info: 909-395-2276						
				Project Planner:						
Proposed Land Use:	roposed Land Development Plan to construct a 63 FT mono-pine wireless facility lse:			Jeanie Aguilo						
Site Acreage:	8.43	Proposed Structure Heig	ht: Existing Building: 104 FT	Date: 6/9/2022 CD No: 2022-020						
ONT-IAC Projec	t Review: n	v/a		<u> </u>						
Airport Influence	Area:	ONT		PALU No.: n/a						
Ti	The project is impacted by the following ONT ALUCP Compatibility Zones:									
Safe	ty	Noise Impact	Airspace Protection	Overflight Notification						
Zone 1 Zone 1A Zone 2 Zone 3 Zone 4 Zone 5 Zone 1 Allowable Heigh	Zo	75+ dB CNEL 70 - 75 dB CNEL 65 - 70 dB CNEL √ 60 - 65 dB CNEL ct is impacted by the follone 2 Zone 3	High Terrain Zone FAA Notification Surfaces Airspace Obstruction Surfaces Airspace Avigation Easement Area Allowable Height: 200 FT + owing Chino ALUCP Sate Zone 4 Zone							
		CONSISTENCY	DETERMINATION							
This proposed Pr	oject is: OEx	empt from the ALUCP Con	sistent	nditions						
		ed within the Airport Influence and cri								
The project applicant is required to file a FAA Form 7460-1 due to potential electronic interference to aircraft in flight and receive a determination of "No Hazard" from FAA prior to building permit issuance.										
Airport Planner S	Signature:	Lanen	effice							

CITY OF ONTARIO LANDSCAPE PLANNING DIVISION

CONDITIONS OF APPROVAL

Sign Off

02/28/2023

Jamie Richardson, Sr. Landscape Planner
Date

303 East "B" Street, Ontario, CA 91764

oto Eust B Stroot, Strains, Strong	Jamie Richardson, Sr. Landscape Planner	Date			
Reviewer's Name:	Phone:				
Jamie Richardson, Sr. Landscape Planner	(909) 395-2	615			
D.A.B. File No.:	Case Planner:				
PDEV22-022	Jeanie Aguile	0			
Project Name and Location:					
City of Ontario					
648 W D Street					
Applicant/Representative:					
New Cingular Wireless PCS, LLC AT&T Mobility w	<u>vill.kazimi@smartlinkgroup.com</u> 925.6	99.2227			
1452 Edinger Ave.					
Newport Beach, Ca 92660					
A Preliminary Plan (dated 01/19/2023) meets the Standard Conditions for New Development and has been approved considering that the following conditions below be met upon submittal of the landscape construction documents.					
1 1 1 1	A Preliminary Plan (dated) has not been approved. Corrections noted below are required before Preliminary Landscape Plan approval.				
A RESPONSE SHEET IS REQUIRED WITH RESUBMITTAL, OR PLANS WILL BE RETURNED AS					

- 1. Add tree planting detail for rootball anchors.
- 2. Irrigation plans shall meet the City of Ontario Landscape Development Guidelines.
- 3. Coordinate to add street trees missing with 24" box size, 25-30' apart. Replace any dead trees and repair broken irrigation
- 4. Replace dead or missing groundcover damaged by construction or neglect.
- 5. Provide a tree inventory for existing trees, including genus, species, trunk diameter, canopy width, and condition. Show and note existing trees in good condition to remain and note trees proposed to be removed. Include existing trees within 15' of adjacent property that would be affected by new walls, footings, or on-site tree planting. Add tree protection notes on construction and demo plans to protect trees to remain. Replacement and mitigation for removed trees shall equal the trunk diameter of heritage trees removed per the Development Code Tree Preservation Policy and Protection Measures, section 6.05.020. Show on demo plans and landscape construction plans trees to be preserved, removed or mitigation measures for trees removed.

SAN BERNARDINO COUNTY FIRE PROTECTION DISTRICT



620 South "E" Street ● San Bernardino, CA 92415-0153 ● (909) 386-8401 ● Fax (909) 386-8460

Office of the Fire Marshal Hazardous Materials Section sbcfire.org

Daniel R. Munsey Fire Chief/Fire Warden

Monica S. Ronchetti Interim Fire Marshal

DATE: April 10, 2023 **PHONE:** 909.386.8401

FROM: Alyssa Parsons, Hazardous Materials Specialist

San Bernardino County Fire Protection District 620 South E Street San Bernardino, CA 92415

TO: Jeanie Aguilo, Associate Planner

City of Ontario Planning Department 303 East B Street Ontario, CA 91764

SUBJECT: PDEV22-022, APN: 1048-331-13, New Cingular Wireless PCS, LLC dba AT&T Mobility

San Bernardino County Fire Protection District, Office of the Fire Marshal, Hazardous Materials Section has the following conditions for this project:

- Prior to occupancy, a business or facility that handles hazardous materials in quantities at or exceeding 55 gallons, 500 pounds, or 200 cubic feet (compressed gas) at any one time or generates any amount of hazardous waste shall obtain hazardous material permits from this department.
 Prior to occupancy, the <u>business operator</u> shall apply for permits (Hazardous Material Handler Permit, Hazardous Waste Generator Permit, Aboveground Petroleum Storage Tank Permit, Underground Storage Tank Permit, or other applicable permits) or apply for exemption from permitting requirements.
- Prior to occupancy, an application for one or more of these permits shall be obtained by submitting a complete hazardous materials business plan using the California Environmental Reporting System (CERS) at http://cers.calepa.ca.gov/

"Hazardous Material" means any material that because of its quantity, concentration, physical characteristics or chemical characteristics poses a significant present or potential hazard to human health and safety or to the environment if released into the workplace. Hazardous Materials include but are not limited to, hazardous substances, hazardous waste, or any material which the administering agency has a reasonable basis for believing would be injurious to human health or the environment.

Additional information can be found at https://sbcfire.org/hazmatcupa/ or you may contact the Office of the Fire Marshal, Hazardous Materials Section at (909) 386-8401.

1 | Page | Item D - 41 of 44



CITY OF ONTARIO MEMORANDUM

TO: Jeanie Irene Aguilo, Associate Planner

Planning Department

FROM: Paul Ehrman, Sr. Deputy Fire Chief/Fire Marshal

Fire Department

DATE: May 4, 2022

SUBJECT: PDEV22-022 - A Development Plan to construct an unmanned wireless

communications facility (Tier 3), with a 63-foot mono-pine and ancillary ground-mounted equipment, on approximately 750 square feet of leased space within 2.24 acres of land located at 648 W D Street, within the OS-R

(Open Space-Recreation) zoning district (APN: 1048-331-13).

☐ The plan <u>does</u> adequately address the departmental concerns at this time.

Report below.

CONDITIONS OF APPROVAL:

- 8. Hand-portable fire extinguishers are required to be installed <u>PRIOR</u> to occupancy. Contact the Bureau of Fire Prevention Bureau during the latter stages of construction to determine the exact number, type and placement required per Ontario Fire Department Standard #C-001. (Available upon request from the Fire Department or on the internet at https://www.ontarioca.gov/Fire/Prevention, under Fire Extinguishing Systems Standards Files.)
- 9. "No Parking/Fire Lane" signs and /or Red Painted Curbs with lettering are required to be installed in interior access roadways, in locations where vehicle parking would encroach on the 24-foot clear width requirement per Ontario Fire Department. Install per Ontario Fire Department Standards #B-001 and #B-004. (Available upon request from the Fire Department or on the internet at https://www.ontarioca.gov/Fire/Prevention, under Fire Department Access Standards Files.)
- 10. Approved numbers or addresses shall be placed on all new and existing buildings in such a position as to be plainly visible and legible from the street or road fronting the property. Multi-tenant or building projects shall have addresses and/or suite numbers provided on the rear of the building. Said numbers shall contrast with their background. (See Section 9-1 6.06 Street Naming and Street Address Numbering of the Ontario Municipal Code and Ontario Fire Department Standards #H-003 and #H-002, on the internet at https://www.ontarioca.gov/Fire/Prevention, under Development Standards Files.)
- 21. The developer/general contractor is to be responsible for reasonable periodic cleanup of the development during construction to avoid hazardous accumulations of combustible trash and debris both on and off the site.
- 28. The developer shall transmit a copy of these requirements to his on-site contractor to foster a mutual understanding between on-site personnel and the Fire Marshal's office. It is highly recommended that the developer and fire protection designer obtain a copy of the Ontario Fire Department Fire Protection System Information Checklist to aid in system design. Development Advisory Board comments are to be included on the construction drawing.

ADDITIONAL COMMENTS:

If the equipment cabinets are to contain any stationary storage battery systems, said systems shall comply with section 608 of the 2019 California Fire Code

For copies of Ontario Fire Department Standards please access the City of Ontario web site at www.ontarioca.gov/Fire/Prevention.



CITY OF ONTARIO

MEMORANDUM

TO:	Scott Murphy, Community Development Director (Copy of memo only) Rudy Zeledon, Planning Director (Copy of memo only) Diane Ayala, Advanced Planning Division (Copy of memo only) Charity Hernandez, Economic Development James Caro, Building Department Raymond Lee, Engineering Department Jamie Richardson, Landscape Planning Division Dennis Mejia, Municipal Utility Company Jeremy Phillips, Police Department Paul Erhman, Deputy Fire Chief/Fire Marshal Jay Bautista, Traffic/Transportation Manager Lorena Mejia, Airport Planning Tricia Espinoza, Engineering/NPDES Angela Magana, Community Improvement (Copy of memo only) Jimmy Chang, IPA Department Ben Mayorga, Integrated Waste	
FROM:	Jeanie Irene Aguilo, Associate Planner	
DATE:	April 14, 2022	
SUBJECT:	FILE #: PDEV22-022 Finance Acct#:	
	g project has been submitted for review. Please send one (1) copy and email one (1) copy of eport to the Planning Department by .	
Note:	Only DAB action is required	
X	Both DAB and Planning Commission actions are required	
	Only Planning Commission action is required	
	DAB, Planning Commission and City Council actions are required	
	Only Zoning Administrator action is required	
facility (Tier square feet	DESCRIPTION: A Development Plan to construct an unmanned wireless communications (3), with a 63-foot mono-pine and ancillary ground-mounted equipment, on approximately 750 of leased space within 2.24 acres of land located at 648 W D Street, within the OS-R (Open eation) zoning district (APN: 1048-331-13).	
The pla	n does adequately address the departmental concerns at this time.	
Z	No comments	
	Report attached (1 copy and email 1 copy)	
Æ	Standard Conditions of Approval apply	
The pla	in does not adequately address the departmental concerns.	
	The conditions contained in the attached report must be met prior to scheduling for Development Advisory Board.	
POCICE Department	ANTONIO GALBAN PAICE OFFICER Signature Title	4/21/22