

Arts District West - The Vault Planned Unit Development

Prepared By: RWSS Development 1405 Fairplex Drive, Suite B3 La Verne, CA 91750 and City of Ontario Planning Department

Approved: April 5, 2022

TABLE OF CONTENTS

1. INTRODUCTION	4
2. PUD OBJECTIVES	5
2.1 THE ONTARIO PLAN (TOP) CONSISTENCY	5
2.2 CENTER CITY REDEVELOPMENT PLAN OBJECTIVES	14
2.3 MU-1 (Downtown Mixed Use) Art District North LUA-2N	14
2.4 PUD DISTRICT PURPOSE AND OBJECTIVES	15
	10
3. LAND USE PLAN	17
3.1 LAND USE DESIGNATION	17
3.2 Permitted Uses	18
4. DEVELOPMENT REGULATIONS	22
4.1 Intensity	22
4.2 BUILDING HEIGHT	22
4.3 BUILDING/PARKING SETBACKS	22
4.4 LANDSCAPING	23
4.5 EQUIPMENT/MECHANICAL SCREENING	24
4.6 FENCING AND WALLS	24
4.7 CAR CONDO (VEHICLE) STORAGE REGULATIONS	25
5. CIRCULATION AND PARKING	27
5.1 Pedestrian Connections	27
5.2 PUBLIC RIGHT-OF-WAY IMPROVEMENTS	27
5.3 INFRASTRUCTURE	27
5.4 Parking	28
6. DESIGN GUIDELINES	29
6.1 SITE DESIGN	29
6.2 BUILDING ORIENTATION	29
6.3 BUILDING STREET SIDE SETBACKS	29
6.4 STREET FRONTAGE AND PARKING LOTS	29
6.5 SERVICE AND STORAGE AREA	30
6.6 Refuse Containers	30

6.7 Sidewalks	30
6.8 ARCHITECTURE CHARACTER\DETAILS	30
6.9 OUTDOOR DINING AREAS	33
6.10 Signs	33
6.11 LIGHTING	33
7. HISTORIC PRESERVATION	34
7.1 HISTORIC CONTEXT AND BACKGROUND	33
7.2 EXISTING HISTORIC RESOURCES	34
8. ADMINISTRATION	36
8.1 Items Not Addressed in PUD	36
8.2 DEVELOPMENT APPLICATIONS	36
8.3 Administrative Exceptions	36

LIST OF EXHIBITS AND TABLES

EXHIBIT 1-1: PUD LOCATION MAP	4
EXHIBIT 1-2: TOP POLICY PLAN DOWNTOWN MIXED-USE AREA	5
EXHIBIT 1-3: MU-1 (DOWNTOWN MIXED-USE) DISTRICTS MAP	15
EXHIBIT 1-4: PUD LAND USE PLAN	17
TABLE 3-1: Permitted Uses	18
TABLE 4-1: BUILDING(S) SETBACKS	23

1. INTRODUCTION

This document is intended to function as a set of planning and design principles, development regulations and performance standards to guide and govern the development of a 0.86-acre parcel of land located on the southeast corner of Laurel Avenue and Emporia Street (see Exhibit 1-1, PUD Location Map).

The project site is located within the Ontario Plan Downtown Mixed-Use District, which requires the establishment of a Planned Unit Development (PUD) prior to development. The PUD fulfills the requirements of MU-1/LUA-2N (Downtown Mixed-Use/Arts District – North) zoning district, as set forth in Ontario Development Code Section 4.01.030 (Planned Unit Developments (PUD) and Amendments). The Art District West Planned Unit Development (PUD) will replace the existing zone district designations and zoning standards that apply to the affected property. Unless otherwise defined herein, definitions and interpretations contained in the Development Code shall apply. City staff and private developers will rely on this PUD to determine whether precise plans for development ("Development Plans") will adequately meet the City's land use and design objectives.

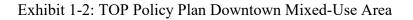
Exhibit 1-1: PUD Location Map

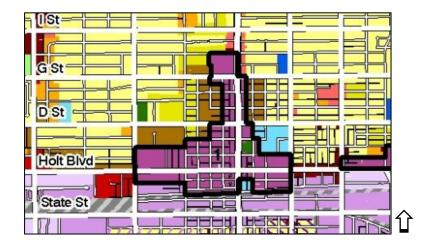


2. PUD OBJECTIVES

2.1 THE ONTARIO PLAN (TOP) CONSISTENCY

The Ontario Plan (TOP) Policy Plan (General Plan) designates the project area and surrounding properties as MU-1 (Downtown Mixed-Use). The Ontario Plan describes the Downtown Mixed-Use Area as an intensive vertical and horizontal mixture of retail, office, and residential uses in a pedestrian friendly atmosphere where the historic character is prominent. The most intensive uses are envisioned along Euclid Avenue and Holt Boulevard. The Downtown Mixed-Use Area is the historic heart of Ontario, which has a unique blend of historic, social and cultural uses set in a compact street grid. The Downtown Mixed-Use Area includes the Civic Center, City library and surrounding diverse residential neighborhoods that provide increased demand for retail opportunities along Euclid Avenue, Holt Boulevard and B Street. The densities and intensities of the mixed-use designation represented within The Ontario Plan (TOP) are the intended level of anticipated development; however, individual projects may vary depending upon an approved master plan, such as an area plan, specific plan, or planned unit development.





The West Art District PUD is consistent with the principles, goals, and policies contained within the components that make up The Ontario Plan (TOP), including: (1) Vision, (2) Policy Plan (General Plan), and (3) City Council Priorities. The policies furthered by this PUD are as follows:

1. Vision

On February 13, 2007, the Ontario City Council adopted The Ontario Vision. The central theme that motivates the Vision is – "A sustained, community-wide prosperity which continuously adds value and yields benefits." Everything the City does and every action the City takes is done with the simple yet comprehensive theme in mind, from the design quality of the built environment, to the intent of designing socio-economic

programs, to the way in which its leaders govern as a community. In discussing a Vision that would endure for the lifetime of The Ontario Plan (30 years or more), the City Council recognized that there are four components that serve as the basic building blocks that set the foundation for a unified and prosperous community. These foundational blocks must be expressed and widely accepted throughout the Plan's lifetime. They are:

- 1. A **Dynamic Balance** that enables our community to confront the continued dynamic growth of the region and technological change with confidence and a sense of opportunity.
- 2. A **Prosperous Economy** that sustains the perception and reality of prosperity across our entire community that positively impacts all the people of Ontario and is broadly though not uniformly shared.
- 3. **Distinctive Development** that integrates our varied and diverse focal points, districts, villages, and neighborhoods to provide a feeling of coherence without sacrificing uniqueness.
- 4. **Recognized Leadership** in local governance that stimulates excellence and serves to unify the people of Ontario in support of best practices in conducting public endeavors.

The Art District West PUD will implement the Ontario Vision in several ways that will further the City's desire to be a sustainable and prosperous community.

DISTINCTIVE DEVELOPMENT

Commercial and Residential Development

- The PUD will support, the City's Civic Center area, new multifamily developments and surrounding existing residential neighborhoods by providing the increased demand for retail uses and artistic uses in a more pedestrian friendly atmosphere.
- The PUD will seek to ensure additional mix of retail uses in the downtown that will provide additional services to the surrounding community and Civic Center area.

Design Quality

- The PUD will require a well-designed project(s) that covey's visual interest and character through:
 - Appropriate scale and massing
 - Architectural style and design that are complementary and appropriate for its setting.
 - > The use of high-quality materials that will create visual interest, high quality, durable and appropriate for the architectural style.
 - Appropriate Site Planning to ensure building orientation visibility from the street, adequate number of driveways, sidewalks, building setbacks,

parking lot orientation, adequate refuse storage areas and well-designed street frontages.

Public Safety

• The PUD will ensure that proper exterior lighting standards be located and designed to minimize direct glare beyond parking lots and future residential development/ or mixed-use projects in the downtown area. In addition, the Ontario Police Department requires that all lighting standards comply with a one-foot candle illumination to provide a level of security and public safety within the retail center.

2. Policy Plan

LAND USE ELEMENT

LU1 Balance

<u>Goal LU1:</u> A community that has a spectrum of housing types and price ranges that match the jobs in the City and that make it possible for people to live and work in Ontario and maintain a quality of life.

The PUD, through the development of retail, commercial uses and artistic uses, will help provide jobs to support the existing and new development within the surrounding downtown area.

Policies

• LU1-3 Adequate Capacity. We require adequate infrastructure and services for all development.

The PUD, along with the future development entitlements for the site, will require the necessary infrastructure to serve the site and provide the necessary right-of-way dedication for street widening.

• LU1-4 Mobility. We require development and urban design, where appropriate, that reduces reliance on the automobile and capitalizes on multi-modal transportation opportunities.

TOP Mobility Element System (Figure M-1) identifies Holt Boulevard as a future Bus Rapid Transit (BRT) Corridor. The PUD will seek to capitalize pedestrian traffic, vehicle and future BRT ensuring a mix of retail, commercial and artistic uses that will provide a variety of goods and services to the surrounding community and the future Buss Rapid Transit (BRT) users.

LU2 Compatibility

Goal LU2: Compatibility between a wide range of uses.

The PUD, through land use regulations for permitted uses, have ensured that those permitted uses allowed within the PUD are compatible with the MU-1/LUA-2N (Downtown Mixed-Use/Arts District – North) and surrounding area and not allow those uses that may have potential to create adverse impacts to the surrounding area.

Policies:

• LU2-1: Land Use Decisions: We minimize adverse impacts on adjacent properties when considering land use and zoning requests.

The project area is zoned MU-1/LUA-2N (Downtown Mixed-Use/Arts District – North) and requires that a PUD be implemented for the project area to establish the development standards, land use regulations and design guidelines. The permitted uses within PUD have been established to provide retail, commercial and artistic uses to serve the downtown, Civic Center and surrounding residential area. Careful consideration has been given to ensure that permitted uses that may have potential to create adverse impacts to the surrounding area are not allowed.

• LU2-2 Buffers. We require new uses to provide mitigation or buffers between existing uses where potential adverse impacts could occur.

The PUD, through the site planning, requires the that future building(s) developed on the site shall be placed along the frontage of Emporia Street to keep a buffer between the Southern Pacific Railroad to the south of the project and the future and existing developments to the north.

• LU2-4 Regulation of Nuisances. We regulate the location, concentration and operations of potential nuisances.

The project area is zoned MU-1/LUA-2N (Downtown Mixed-Use/Arts District – North) and requires that a PUD be implemented for the project area to establish the development standards, land use regulations and design guidelines. The permitted uses within PUD have been established to provide retail, commercial and artistic uses to serve the downtown, Civic Center and surrounding residential area. Careful consideration has been given to ensure that permitted uses that may have potential to create adverse impacts to the surrounding area are not allowed. Those uses with operations that may have potential to create nuisances, will require discretionary approval through the Conditional Use Permit process.

• LU2-5 Regulation of Uses. We regulate the location, concentration and operations of uses that have impacts on surrounding land uses. The project area is zoned MU-1/LUA-2N (Downtown Mixed-Use/Arts District – North) and requires that a PUD be implemented for the project area to establish the development standards, land

use regulations and design guidelines. The permitted uses within PUD have been established to provide retail, commercial and artistic uses to serve the downtown, Civic Center and surrounding residential area. Careful consideration has been given to ensure that permitted uses that may have potential to create adverse impacts to the surrounding area are not allowed.

LU3 Flexibility

<u>Goal LU3</u>: Staff, regulations and processes that support and allow flexible response to conditions and circumstances in order to achieve the Vision.

• LU3-1 Development Standards. We maintain clear development standards which allow flexibility to achieve our Vision.

To provide flexibility the densities and intensities of the mixed-use designation represented within TOP are the intended level of anticipated development; however, individual projects may vary depending upon an approved master plan, such as an area plan, specific plan, or planned unit development. The project area is zoned MU-1/LUA-2N (Downtown Mixed-Use/Arts District – North) and requires that a PUD be implemented for the project area to establish the development standards, land use regulations and design guidelines. The development standards within the PUD are intended to ensure quality and appropriate development to achieve TOP Vision for well-designed projects that covey visual interest.

COMMUNITY ECONOMICS ELEMENT

CE1 Complete Community

Goal CE1: A complete community that provides for all incomes and stages of life.

The permitted uses within PUD have been established to provide retail, commercial and artistic uses to enhance the economic growth of downtown and serve the surrounding residential areas.

Policies:

• *CE1-7 Retail Goods and Services. We seek to ensure a mix of retail businesses that provide the full continuum of goods and services for the community.*

The permitted uses within PUD have been established to provide retail, commercial and artistic uses to serve the downtown and surrounding residential areas. These retail, commercial and artistic uses that will help to revitalize the downtown area and enhance its economic growth by much needed commercial and retail opportunities.

CE2 Place-Making

<u>Goal CE2</u>: A City of distinctive neighborhoods, districts, and corridors, where people choose to be.

The PUD will seek to ensure a mix a retail, commercial and artistic uses that will provide a variety of goods and services for the downtown and surrounding area. The PUD will seek to help revitalize the downtown area and enhance its economic growth by creating retail, commercial and artistic uses that provide opportunities within a historic downtown setting. The PUD area will be distinctive through the requirement of well-designed project(s) that respect and complement the historic context of downtown consist with the Downtown Ontario Design Guidelines (Adopted in 1998) through:

- Appropriate scale and massing
- Architectural style and design that are complementary and appropriate to for its setting.
- The use of high-quality materials that will create visual interest, high quality, durable and appropriate for the architectural style.
- Appropriate site planning to ensure building orientation visibility from the street, adequate number of driveways and sidewalks. Building setbacks, parking lot orientation, adequate refuse storage areas and well-designed street frontages.

MOBILITY ELEMENT

M3 Public Transit

<u>Goal M3</u>: A public transit system that is a viable alternative to automobile travel and meets basic transportation needs of the transit dependent.

TOP Mobility Element System (Figure M-1) identifies Euclid Avenue as a future Bus Rapid Transit (BRT) Corridor. The PUD will seek to capitalize pedestrian traffic, vehicle and future BRT ensuring a mix of retail and commercial uses and business that will provide a variety of goods and service to the surrounding community and the future Buss Rapid Transit (BRT) users. The PUD, along with the future development entitlements for the site, will require the necessary infrastructure to serve the site and provide the necessary rightsof-way dedication for street widening.

Policies:

• M3-4 Bus Rapid Transit (BRT) Corridors. We work with regional transit agencies to implement BRT service to target destinations and along corridors, as shown in the Transit Plan.

TOP Mobility Element System (Figure M-1) identifies Euclid Avenue as future Bus Rapid Transit (BRT) Corridor. The PUD will seek to capitalize pedestrian traffic,

vehicle and future BRT ensuring a mix of retail, commercial and artistic uses and business that will provide a variety of goods and service to the surrounding community and the future Buss Rapid Transit (BRT) users. The PUD, along with the future development entitlements for the site, will require the necessary infrastructure to serve the site and provide the necessary rights-of-way dedication for street widening.

COMMUNITY DESIGN

CD1 Image & Identity

<u>Goal CD1</u>: A dynamic, progressive city containing distinct neighborhoods and commercial districts that foster a positive sense of identity and belonging among residents, visitors, and businesses.

• To provide flexibility the densities and intensities of the mixed-use designation represented within TOP are the intended level of anticipated development; however, individual projects may vary depending upon an approved master plan, such as an area plan, specific plan, or planned unit development. The project area is zoned MU-1/LUA-2N (Downtown Mixed-Use/Arts District – North) and requires that a PUD be implemented for the project area to establish the development standards, land use regulations and design guidelines. The development standards within the PUD are intended to ensure quality and appropriate development to achieve TOP Vision for well-designed projects that covey visual that respect and complement the historic context of downtown.

Policies:

• *CD1-2* Growth Areas. We require development in growth areas to be distinctive and unique places within which there are cohesive design themes.

The PUD will seek to ensure a mix a retail, commercial and artistic uses that will provide a variety of goods and services for the downtown and surrounding area. The PUD will seek to help revitalize the downtown area and enhance its economic growth by creating retail, commercial and artistic uses that will provide opportunities within a historic downtown setting. The PUD area will be distinctive through the requirement of well-designed project(s) that respect and complement the historic context of downtown consist with the Downtown Ontario Design Guidelines (Adopted in 1998) through:

- Appropriate scale and massing
- Architectural style and design that are complementary and appropriate to for its setting.
- ➤ The use of high-quality materials that will create visual interest, high quality, durable and appropriate for the architectural style.

- Appropriate site planning to ensure building orientation visibility from the street, adequate number of driveways and sidewalks. Building setbacks, parking lot orientation, adequate refuse storage areas and well-designed street frontages.
- *CD1-4 Transportation Corridors. We will enhance our major transportation corridors within the City through landscape, hardscape, signage and lighting.*

TOP Mobility Element System (Figure M-1) identifies Holt Boulevard as future Bus Rapid Transit (BRT) Corridor. The PUD will seek to capitalize pedestrian traffic, vehicle and future BRT ensuring a mix of retail, commercial and artistic business that will provide a variety of goods and service to the surrounding community and the future Buss Rapid Transit (BRT) users.

CD2 Design Quality

<u>Goal CD2</u>: A high level of design quality resulting in public spaces, streetscapes, and developments that are attractive, safe, functional and distinct.

Policies:

- *CD2-1 Quality Architecture.* We encourage all development projects to convey visual interest and character through:
 - Building volume, massing, and height to provide appropriate scale and proportion;
 - A true architectural style which is carried out in plan, section and elevation through all aspects of the building and site design and appropriate for its setting; and
 - Exterior building materials that are visually interesting, high quality, durable, and appropriate for the architectural style.

The PUD will seek to help revitalize the downtown area and enhance its economic growth by creating retail, commercial and artistic opportunities within a historic downtown setting. The PUD area will be distinctive through the requirement of well-designed project(s) that respect and complement the historic context of downtown consist with the Downtown Ontario Design Guidelines (Adopted in 1998) through:

- Appropriate scale and massing
- Architectural style and design that are complementary and appropriate to for its setting.
- > The use of high-quality materials that will create visual interest, high quality, durable and appropriate for the architectural style.
- Appropriate site planning to ensure building orientation visibility from the street, adequate number of driveways and sidewalks. Building setbacks,

parking lot orientation, adequate refuse storage areas and well-designed street frontages.

• CD2-3 Commercial Centers. We desire commercial centers to be distinctive, pedestrian friendly, functional and vibrant with a range of businesses, places to gather, and connectivity to the neighborhoods they serve.

The permitted uses within PUD have been established to provide retail, commercial and artistic uses to serve the downtown, Civic Center, Arts District and surrounding residential area. The PUD will seek to capitalize on the downtown location by ensuring a mix a retail, commercial and artistic uses that will easily accessed by pedestrians through downtowns unique grid street pattern design.

• CD2-5 Streetscapes. We design new and, when necessary, retrofit existing streets to improve walkability, bicycling and transit integration, strengthen connectivity, and enhance community identity through improvements to the public right of way such as sidewalks, street trees, parkways, curbs, street lighting and street furniture.

The PUD, along with the future development entitlements for the site, will require the necessary infrastructure to serve the site and provide the necessary right-of-way dedication and/or improvements.

• CD2-9 Landscape Design. We encourage durable landscaping materials and designs that enhance the aesthetics of structures, create and define public and private spaces, and provide shade and environmental benefits.

The PUD development standards will ensure landscape design and materials will be used to enhance the aesthetics of structure(s), create and define public and private spaces, and provide shade and environmental benefits.

• CD2-10 Surface Parking Areas. We require parking areas visible to or used by the public to be landscaped in an aesthetically pleasing, safe and environmentally sensitive manner. Examples include shade trees, pervious surfaces, urban run-off capture and infiltration, and pedestrian paths to guide users through the parking field.

The PUD development standards will ensure water conservation be provided through low water using plant materials, hydro zones, water efficient irrigation and weather-based controllers. Landscaped areas may be used for storm water infiltration through vegetated swales, retention basins, or dry wells as needed with the use of appropriate planting materials. Broad canopy shade trees will be used to reduce heat gain on buildings, paving and parking areas

City Council Priorities

- Invest in the Growth and Evolution of the City's Economy
- Maintain the Current High Level of Public Safety
- Operate in a Businesslike Manner
- Pursue City's Goals and Objectives by Working with Other Governmental Agencies
- Focus Resources in Ontario's Commercial and Residential Neighborhoods
- Invest in the City's Infrastructure (Water, Streets, Sewers, Parks, Storm Drains and Public Facilities)
- Encourage, Provide or Support Enhanced Recreational, Educational, Cultural and Healthy City Programs, Policies and Activities
- Ensure the Development of a Well Planned, Balanced, and Self-Sustaining Community in Ontario Ranch

2.2 CENTER CITY REDEVELOPMENT PLAN OBJECTIVES

The Center City Project Area encompasses the historic Euclid Avenue District, as well as East Holt Boulevard. Ontario's City Hall and surrounding Civic Center, Senior Center, Ovitt Family Community Library, the Museum of History and Art, Ontario Town Square, and the Law School of the University of La Verne are all within the Center City Project Area. Development is designed to create an immediate and positive identity transforming the area into a comfortable place to stroll and be seen.

The current goals of the Center City Project include:

- Encourage development of a high intensity, multi-use central business district and surrounding neighborhoods that maximize the economic productivity of the commercial areas and maximize the housing opportunities of the residential areas.
- Apply innovative mixed-use urban design that maintains a flexible approach to allow for changing opportunities over a long-term, phased revitalization effort.
- Create a healthy and exciting urban environment, with the ability to work, live, shop and play within a small area, combine daytime and nighttime use and conserve energy and resources through mixed use development.
- Cluster activity centers within walking distance of each other, supported by a pedestrian network that provides an enjoyable pedestrian flow.

2.3 MU-1/LUA-2N (Downtown Mixed-Use/Arts District – North)

The project is located within MU-1/LUA-2N (Downtown Mixed-Use/Arts District – North) zoning district (see Exhibit 1-3, MU-1 (Downtown Mixed Use) Districts Map). The Arts District is intended as a dynamic destination for locals and tourists, while creating a fulfilling urban experience energized by artistic, educational, and commercial participants. The focus of the Area

is to increase the number of collaborated events and programs within the Area, with the intent to attract visitors, promote economic vitality, and boost revenue. Street fairs, artist festivals, restaurants, galleries, work/live lofts, breweries, and artisan co-ops will contribute to the physical and cultural diversity of the Arts District.

The Arts District North is intended to accommodate a mix of work/live lofts, artisan co-ops, restaurants, galleries, breweries, and other commercial uses intended to strengthen the economic base of the area.

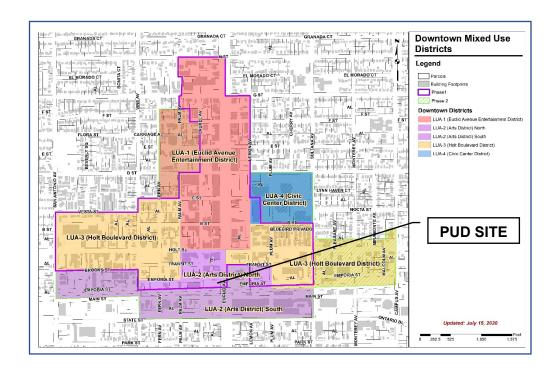


Exhibit 1-3: MU-1 (Downtown Mixed Use) Districts Map

2.3 PUD DISTRICT PURPOSE AND OBJECTIVES

The Art District West Planned Unit Development (PUD) is intended to function as a set of planning and design principles, development regulations, and performance standards to guide and govern the development of the 0.86-acre site. This PUD will facilitate the development of retail, commercial and artistic services that will help achieve the City's goals to economically revitalize and aesthetically enhance the historic downtown area.

The objectives of the PUD District are to:

- Promote development projects that are consistent with the land use/downtown revitalization objectives of the Center City Redevelopment Project area.
- Promote the revitalization the downtown area and enhance its economic growth by creating retail uses within a historic downtown setting.

- Promote community retail, commercial and artistic uses to meet the needs of the downtown residents, Civic Center visitors and surrounding residential neighborhoods.
- Promote the development of outdoor patio as part of the commercial development providing for social and pedestrian interaction.
- Orient commercial buildings along the frontage of Emporia Street and Euclid Avenue to create an accessible urban edge and sense of arrival and appropriate relationships among new and existing adjacent land uses.
- Provide for a circulation network which promotes pedestrian walkways and bicycle activity as alternative modes of travel while also providing for safe and efficient movement of automobile travel through the project site.
- Incorporate a landscape to enhance and compliment the urban environment along Emporia Street and the Euclid Avenue slope along the eastern boundary of the site.

3. LAND USE PLAN

3.1 LAND USE DESIGNATION

This PUD establishes the MU-1 Commercial district and the land use designations, as shown on Exhibit 1-4, Permitted Use Table, for the project limits. Retail, commercial and artistic uses are strongly encouraged to accommodate a mix of artisan co-ops, restaurants, galleries, breweries, and other commercial uses intended to strengthen the economic base of the downtown area.





3.2 PERMITTED USES

Table 3-1 (Permitted Uses) shows the allowable land use, activity or facility permitted within the Mixed Use 1 (MU-1) Commercial District of the Art District West PUD. A land use not listed in Table 3-1 shall be considered a prohibited land use. For a land uses like those listed in Table 3-1, but not expressly stated in the PUD, the Planning Director or her/his designee has the authority to make a determination of applicability of the similar land uses.

"P" (Permitted) shall mean the land use, activity, or facility within the specified zoning district is permitted by right of being in the proper zoning district.

"C" (Conditionally Permitted) shall mean the land use, activity, or facility within the specified zoning district is subject to the granting of a Conditional Use Permit pursuant to Section 4.02.015 (Conditional Use Permits) of the Ontario Development Code.

"A" (Administratively Permitted) shall mean the land use, activity, or facility within the specified zoning district is subject to the granting of an Administrative Use Permit pursuant to Section 4.03.015 (Administrative Use Permits) of the Ontario Development Code.

"NP" (Not Permitted) shall mean the land use, activity, or facility within the specified zoning district is not permitted by right of being in the proper zoning district.

All other uses not listed as Permitted or Conditional are prohibited unless a finding can be made by the Planning Director that the use is similar to, and no more objectionable than, a permitted or conditional use.

Land Use	MU-1 Commercial	Notes
MEDICAL		
Animal Hospital/Veterinarian	NP	
Medical Office	NP	
MEDICAL OFFICE/FAMILY CLINIC		
Pharmacies and Drug Stores	NP	
Pharmacies and Drug Stores with Drive-thru Facilities	NP	
Industrial Clinic	NP	
PUBLIC FACILITIES		
Police / Fire Station	Р	
Police Storefront / Substation	Р	
RELIGIOUS		
Religious Assembly	С	
NON-PROFIT/SERVICE ORGANIZATIONS 501 (C) (3)		
(PER DEVELOPMENT CODE SECTION 9-101305 N)		
Campaign Offices	Р	
Charitable, Philanthropic, Service and Other Non-Profit Organization Offices	Р	
Charitable Distribution Services (i.e. Food Banks, etc.)	NP	
ALCOHOL		
Alcoholic Beverage Sales for Off-Premise Consumption	С	
Alcoholic Beverage Sales for On-Premise Consumption GFA than 10,000 SF	A/C	1
Alcoholic Beverage Sales for On-Premise Consumption GFA more than 10,000 SF	С	1
Liquor Store	NP	
AUTOMOBILE RELATED SERVICES		
Automotive Parts and Accessories Stores (Retail Sales Only)	Р	
Indoor Vehicle (Car Condos) storage and display	Р	3
Automotive Services (i.e. Tune-Up, Emission Tests, Batteries, etc.		
No use of impact wrenches or other equipment that could create noise impacts.)	NP	
Minor Repair (i.e. Brakes, tires, radiators, electrical, etc.)	NP	
Gas Stations	NP	
Tire Stores	NP	
Car Wash – Full	NP	
TELECOMMUNICATIONS FACILITIES		
Wireless Telecommunications Facility (Refer to the Development Code)		

"P" (Permitted) shall mean the land use, activity, or facility within the specified zoning district is permitted by right of being in the proper zoning district.

"C" (Conditionally Permitted) shall mean the land use, activity, or facility within the specified zoning district is subject to the granting of a Conditional Use Permit pursuant to Section 4.02.015 (Conditional Use Permits) of the Ontario Development Code.

"A" (Administratively Permitted) shall mean the land use, activity, or facility within the specified zoning district is subject to the granting of an Administrative Use Permit pursuant to Section 4.03.015 (Administrative Use Permits) of the Ontario Development Code.

"NP" (Not Permitted) shall mean the land use, activity, or facility within the specified zoning district is not permitted by right of being in the proper zoning district.

All other uses not listed as Permitted or Conditional are prohibited unless a finding can be made by the Planning Director that the use is similar to, and no more objectionable than, a permitted or conditional use.

Land Use	MU-1 Commercial	Notes
DAY CARE FACILITIES		
Commercial Daycare	NP	
EATING DRINKING PLACES AND FOOD SERVICES		
Restaurants (Sit Down / Full Service)	Р	
Banquet Facilities in conjunction with a restaurant	Р	
Bar/Cocktail Lounge	С	
Tap Room, Pub, Wine Bar (Including Tastings)	Α	
Fast Food	Р	
Fast Food with Drive-thru Facilities	NP	
Caterers	Р	
ENTERTAINMENT AND RECREATION		
Live Entertainment (in conjunction with restaurant use only) – GFA than 10,000 SF	A/P	
Live Entertainment (in conjunction with restaurant use only) – GFA 10,000 or more SF	С	
OFFICES		
Administrative, Professional, and Other Offices	Р	
RETAIL		
Antique Stores	Р	
Art Galleries and Art Supply Store	Р	
Art Dealers	Р	
Beauty Supply Store	Р	
Book Stores	Р	
Hardware Store	Р	
Camera and Photographic Supply Store	Р	
Cigar and other Tobacco Products Store	NP	
Clothing and Accessory Stores	Р	
Computer and Home Electronic Stores	Р	
Convenience Store	Р	
Florist	Р	
Furniture Stores	Р	
General Merchandise Stores	Р	
Department Store	Р	
Discount Variety Store	NP	
Guns and Ammunition Stores	NP	
Hobby, Toy and Game Store	Р	

"P" (Permitted) shall mean the land use, activity, or facility within the specified zoning district is permitted by right of being in the proper zoning district.

"C" (Conditionally Permitted) shall mean the land use, activity, or facility within the specified zoning district is subject to the granting of a Conditional Use Permit pursuant to Section 4.02.015 (Conditional Use Permits) of the Ontario Development Code.

"A" (Administratively Permitted) shall mean the land use, activity, or facility within the specified zoning district is subject to the granting of an Administrative Use Permit pursuant to Section 4.03.015 (Administrative Use Permits) of the Ontario Development Code.

"NP" (Not Permitted) shall mean the land use, activity, or facility within the specified zoning district is not permitted by right of being in the proper zoning district.

All other uses not listed as Permitted or Conditional are prohibited unless a finding can be made by the Planning Director that the use is similar to, and no more objectionable than, a permitted or conditional use.

Land Use	MU-1	Notes
	Commercial	INULES
Home Appliance Store	Р	
Jewelry Store	Р	
Luggage and Leather Goods	Р	
Music and Video Stores	Р	
Office Supply, Stationery & Gift Stores	Р	
Pawnshop / Pawnbroker	NP	
Pet and Pet Supply Store	Р	
Shoe Store	Р	
FOOD AND BEVERAGE STORES		
Bakery	Р	
Delicatessen	Р	
Convenience Market	Р	
Grocery Store	Р	
Specialty Food Stores	Р	
SERVICES		
Advertising Agency	Р	
Data Processing Services	Р	
Photography Studio	Р	
Photocopying and Duplicating Services	Р	
FINANCIAL SERVICES		
Banks, Credit Unions and other Depository Institutions	Р	
Banks, Credit Unions and other Depository Institutions with Drive-thru Facilities	NP	
Check Cashing	NP	
Check / Payday Advance	NP	
Money Transmitting	NP	
Other Financial Services	NP	
PERSONAL SERVICES		
Barber Shop and Beauty / Nail Salon	Р	
Dry Cleaners	Р	
Laundry - Commercial	NP	
Pet Grooming	Р	
Tailor	Р	
Travel Agency	Р	
REPAIR SERVICES		

"P" (Permitted) shall mean the land use, activity, or facility within the specified zoning district is permitted by right of being in the proper zoning district.

"C" (Conditionally Permitted) shall mean the land use, activity, or facility within the specified zoning district is subject to the granting of a Conditional Use Permit pursuant to Section 4.02.015 (Conditional Use Permits) of the Ontario Development Code.

"A" (Administratively Permitted) shall mean the land use, activity, or facility within the specified zoning district is subject to the granting of an Administrative Use Permit pursuant to Section 4.03.015 (Administrative Use Permits) of the Ontario Development Code.

"NP" (Not Permitted) shall mean the land use, activity, or facility within the specified zoning district is not permitted by right of being in the proper zoning district.

All other uses not listed as Permitted or Conditional are prohibited unless a finding can be made by the Planning Director that the use is similar to, and no more objectionable than, a permitted or conditional use.

Land Use	MU-1 Commercial	Notes
Computer, Home Electronics, and Small Home Appliances	NP	
(when ancillary to another use)		
Electrical Equipment	NP	
Jewelry and Watches / Clocks	Р	
Locksmith / Key Shop	Р	
MANUFACTURING		
Boutique/Artisan Small-Scale and Micro Manufacturing Facilities	Р	2
INFORMATION		
Sound (Audio) Recording Studio	Р	
RESIDENTIAL		
Multiple Family Dwellings	NP	
Second Dwelling Units	NP	
Senior Housing Developments	NP	
Single-Family Dwellings	NP	
Single Room Occupancy Facilities	NP	
Supportive Housing	NP	
Work/Live Units	С	
EDUCATIONAL SERVICES, SCHOOLS AND INSTRUTION		
Public/Private Fine Arts Schools (nonacademic instruction, including music, dance,	Р	
performing arts, drama, photography, ceramics, painting and sculpture)		
Arts, Entertainment and Recreation		
Promotors of Preforming Arts, Sports and Similar (offices only)	Р	
Independent Artist, Writers, and Performers (office only)	Р	

Notes

1. In the MU-1 zoning district, live entertainment is administratively permitted only in conjunction with a bona fide restaurant or alcoholic beverage manufacturer's tasting room, tap room, pub or wine room.

2. See Ontario Development Code Section 5.03.037 (Artisan Small-Scale and Micro Manufacturing Facilities)

3. See Section 4.4 Car Condo (Vehicle) Store Regulations

4. DEVELOPMENT REGULATIONS

This section sets forth the standards to govern the placement, height, and bulk of permitted buildings and structures; to establish locational criteria for vehicular access to site, parking and loading requirements, landscape, sign standards; and identify historic preservation features to be incorporated and/or considered for development plans. Unless otherwise stated herein, all development within the project area shall meet the applicable standards and requirements of the Ontario Development Code.

4.1 INTENSITY

Commercial retail uses within the mixed-use district are allowed a Floor Area Ratio (FAR) of up to 1.0. Floor Area Ratio is calculated by dividing the building square footage by the net lot area (after right-of-way dedications).

4.2 BUILDING HEIGHT

The buildings within the MU-1 PUD Commercial district area shall be a maximum of 35 feet or consistent with scale and height of the adjacent buildings along Emporia Street. Architectural projections, such as parapet articulations, cornices, towers, etc. may be constructed at a height of 25% above the prescribed height of the zoning district.

4.3 BUIDING\PARKING SETBACKS

All setbacks shall be measured from the ultimate property lines after all dedications to develop streets to the ultimate right-of-way width (Table 4-1, Building Setback(s)). Placement of buildings, structures, fences, walls, utility facilities, yards, etc. will be based on the street right-of-way and property line dimensions.

	Table 4-1: Building(s) Setbacks		
	MU-1 Commercia	l District Developm	ent Standards
	Requirements	MU-1 Commercial District	Additional Requirements
Build	ing Development Standards		
1.	Emporia Street Setback	0 Feet Minimum 3.5 Feet Maximum	Building Architectural features/ awnings may encroach into the right- of-way, subject to the California Building Code requirements.
2.	Euclid Avenue Street Setback	0 Feet Minimum 5 Feet Maximum	Building Architectural features/ awnings may encroach into the right- of-way, subject to the California Building Code requirements. Edge of slope (right-of -way), along the Euclid Avenue Street side frontage, shall be landscaped.
3.	Interior Side Property Setbacks	0 Feet Minimum	Setback areas shall be landscaped
4.	Rear Property Setbacks	0 Feet Minimum	
Site De	evelopment Standards		
1.	Minimum Landscape Coverage	N/A	All setback areas, building entry areas shall be landscaped.
2.	Minimum Parking Space or Drive Aisle Setbacks to face of curb	5 feet	Setback areas shall be landscaped.
3.	Minimum Parking Space or Drive Aisle Setbacks to Interior Side Property Lines	5 Feet	Setback areas shall be landscaped.
4.	Minimum Parking Space or Drive Aisle to buildings, walls or fences	5 Feet	Setback areas shall be landscaped.

4.4 LANDSCAPING

Landscaping elements provide significant contributions to the aesthetic quality and character of the Art District West PUD, with respect to public and private spaces. Detailed landscape/irrigation plans shall be included in the Development Plan submittals for the PUD. The plan shall specify all landscape and hardscape elements for the development plan site and indicate how the improvements will coordinate with the other sites within the PUD. The landscape plans shall show the location of all ground mounted utility structures such as transformers, back flow prevention devices, trash enclosures, and HVAC equipment and indicate the methods for screening these items. All utility structures and equipment shall be screened from view of the public streets and adjacent development.

Water conservation shall be provided through low water using plant materials, hydro zones, water efficient irrigation and weather-based controllers. Landscaped areas may be used for storm water infiltration through vegetated swales, retention basins, or dry wells as needed with the use of appropriate planting materials. Broad canopy shade trees shall be used to reduce heat gain on buildings, paving and parking areas. The plan shall identify all existing trees on site and preserve them where possible. The landscape design shall meet the requirements of the Landscape Development Standards outlined in the Ontario Development Code and shall create well-functioning spaces within a sustainable design.

Landscaping shall be used on the site to show transition from adjacent uses, define a circulation pattern on the lot, screen the parking lot from the street, highlight entries, provide shade for parking as well as outdoor seating areas, and to soften the appearance of the building.

Developments shall comply with the following:

- All setback areas, building entry areas shall be landscaped.
- At a minimum, landscaping shall include 15-gallon trees planted no more than 20 FT on center, within minimum 5-FT wide planters.
- A suitable plant material (grasses, ivy, etc.) should be used as ground cover in planters.

Street trees shall comply with the variety, size, and spacing as directed by the City of Ontario Master Street Tree Plan.

4.5 EQUIPMENT AND MECHANICAL SCREENING

All roof mounted and ground mounted equipment shall be fully screened from view of the public street and adjacent developments. The location of items shall be designed to allow screening with landscape materials, walls, architectural features, parapet walls, etc. Screening shall be designed to be integrated into the design of the project.

Ladders for roof access shall be mounted on the inside of the building or shall be completely concealed from public view.

4.6 FENCES AND WALLS

Fences and walls within the project area shall be made of decorative materials which are compatible with the overall architectural character of the development within the PUD area. All fences and walls shall be in scale with the development to fulfill such needs as screening and security.

Fences, walls and hedges within the project area shall comply with Engineering Corner Sight Distance Standards and other applicable standards. All decorative walls, monuments and/or other similar features shall not encroach into the public street right-of-way.

Walls shall be limited to a maximum of four (4) feet in height within any street frontage areas. Interior or rear walls shall be a maximum of six (6) feet in height.

Walls shall be an integral design of the building architecture and feature similar finished material, reveal lines, trim, etc.

4.5 CAR CONDO (VEHICLE) STORAGE REGULATIONS

Car Condominiums are space you own and customize – much more than just a place to house your car; they're a lifestyle (Artform) that is being embraced by car aficionados of all sports, classic, racing, exotics, hot rods and collectible cars. Car Condos works similar to a regular condominium. The developer handles the permits and construction, and then the buyer builds out the inside of the unit the way they want.

Car Condos offer car enthusiasts a safe, secure and private space to store and display their vehicles, other motorized toys and treasures. The condo units can be customized to include a loft area for an office, TV viewing area and refreshment kitchenette area.



The following standards shall govern the establishment and operation of Car Condos (Vehicle Storage) are intended to result in facilities that are well designed, maintained and enhance the Arts Districts area in which they are located in.

Car Condo (Vehicle Storage) facilities shall comply with the following:

1. Covenants, Conditions, and Restrictions (CC&Rs) will be required to be recorded for the condominium car units and subject to City review and approval. CC&Rs shall include the following:

(a) CC&Rs shall be prepared for the Project and shall be recorded prior to the issuance of a building permit.

(b) The CC&Rs shall be in a form and contain provisions satisfactory to the City. The articles of incorporation for the property owner's association and the CC&Rs shall be reviewed and approved by the City.

CC&Rs shall ensure reciprocal parking and access between parcels, and common maintenance of: (i) Landscaping and irrigation systems within common areas:

(ii) Landscaping and irrigation systems within parkways adjacent to the

project site, including that portion of any public highway right-of-way between the property line

or right-of-way boundary line and the curb line and also the area enclosed within the curb lines of a median divider (Ontario Municipal Code Section 7-3.03), pursuant to Ontario Municipal Code Section 5-22-02;

- (iii) Shared parking facilities and access drives; and
- (iv) Utility and drainage easements.

(c) CC&Rs shall include authorization for the City's local law enforcement officers to enforce City and State traffic and penal codes within the project area.

(d) The CC&Rs shall grant the City of Ontario the right of enforcement of the CC&R provisions.

(e) A specific methodology/procedure shall be established within the CC&Rs for enforcement of its provisions by the City of Ontario, if adequate maintenance of the development does not occur, such as, but not limited to, provisions that would grant the City the right of access to correct maintenance issues and assess the property owners association for all costs incurred.

- 2. All motor vehicle storage shall include the keeping of automobiles, trucks, vans, recreational vehicles and watercraft, motorcycles, trailers, forklifts, and any inoperative vehicle, regardless of vehicle type.
- 3. The indoor storage of motor vehicles shall comply with all applicable requirements of the fire and building codes.
- 4. Any use that creates excessive noise, dust, hazardous materials or pollutants, or result in obvious fire hazards or negatively impact the reasonable use and enjoyment of other units are not permitted.
- 5. Minor vehicle maintenance (oil change, detailing, tune-ups, etc.) is allowed provided that the work does not reasonable interfere or negatively impact other units. Painting, bodywork or welding is not permitted.
- 6. Car washing is allowed, subject to National Pollutant Discharge Elimination System (NPDES) and City regulations.
- 7. The units may not be used for residential living. Loft office areas, kitchenette (sink, refrigerator, microwave) TV lounge areas, bathrooms and showers are permitted.
- 8. All vehicles, trailers and/or accessories must be stored within the enclosed unit. No outside storage is allowed.
- 9. Retail sales or commercial office uses from units is prohibited.
- 10. Retail or wholesale sales of vehicles from units is prohibited.
- 11. No exterior sign, placard, picture, advertisement, name or notice may be installed or displayed on any part of the outside exterior of a unit.

5. CIRCULATION, PARKING, & INFRASTRUCTURE

Access to the site will be limited to Emporia Street only.

5.1 PEDESTRIAN CONNECTIONS

Pedestrian connections shall be provided to each building from the public street within the PUD site. The Mixed-Use Commercial land use district shall also provide pedestrian pathways/sidewalks, along Emporia Street, to connect to the residential, work\live lofts and commercial developments surrounding the PUD area.

5.2 PUBLIC RIGHT-OF-WAY IMPROVEMENTS

The public right-of-way shall be improved with each proposed development. The public right-ofway improvements required are to include but are not limited to the following: street pavement, curb and gutter, parkway landscaping, parkway irrigation, public sidewalk, traffic signing and striping, streetlights, bus stop, bus shelter and amenities. The extent of the required improvements shall be determined for each development plan. At a minimum, the improvements shall incorporate all items along the street frontages of the properties to be developed with proper transitioning if the entire block frontage is not being installed with a development.

5.3 INFRASTRUCTURE

There is an existing 6-inch water line within Emporia Street that shall serve the PUD site, which connects to a 4-inch STL in Laurel Avenue (undersized). The water main will be required to be upsized, possibly to a 12-inch - required size and limits to be determined by the fire flow test. However, it is likely that the upsize will take place from the intersection of Holt Boulevard and Laurel Avenue, south to the intersection of Emporia Street and Laurel Avenue, due east to the end of the cul-de-sac to provide adequate fire service.

Wastewater flows for the PUD site will be designed to use an existing 8-inch sewer line located within Emporia Street.

On-site stormwater drainage facilities shall be provided to capture and infiltrate a 2-yr, 24-hour storm event, consistent with the San Bernardino County Stormwater Program's Water Quality Management Plan (WQMP) requirements for new development projects. Stormwater capture and infiltration facilities may include the utilization of vegetated swales, depressed landscaped basins, pervious concrete pavement or underground stormwater retention/infiltration vaults. All building roof and paved area runoff shall be directed into depressed landscaped swales, trenches or basins, within the development, in order to comply with the requirement to capture and infiltrate the 2-yr, 24-hour storm event runoff.

The Applicant/Developer will be responsible to design and construct street improvements, along property frontage of Emporia Street, in accordance with conditions issued by City's Engineering Land Development Division. These, and all other street improvements required herein, shall include, but not limited to, concrete curb and gutter, sidewalk, LED streetlights, signing and striping, and parkway landscaping.

Existing Street light fixtures, along Emporia Street will be required to be replaced with Cityapproved LED equivalent fixtures. Refer to the Traffic and Transportation Design Guidelines for LED fixture requirements. The type of street lighting will be determined at the time of development.

5.4 PARKING

Parking shall be provided on-site at the rates required by the City of Ontario Development Code. One parking space within each Car Condo Unit may be counted towards required parking for vehicle storage use. In addition, the Downtown Parking Model may be used to obtain required parking for uses within the PUD.

The Downtown Ontario Parking Model was created in 2002 to provide a means of assessing parking demand and capacity in the downtown area. As in most downtowns, on-site parking is not typically attainable due to as-built conditions, including small lots, historic buildings with no setbacks, alley loaded streets, and excessive lot coverage. The Excel-based parking model specifically evaluates demand based on land use and capacity at maximum build out on an hourby-hour and block-by-block basis. The model provides an estimate of parking availability (on-site and street parking combined) with shared parking within the downtown district as the premise.

6. DESIGN GUIDELINES

The following design guidelines are intended as a reference to assist the designer in understanding the City's goals and objectives for high quality commercial development. The guidelines compliment the mandatory development standards contained in Subsection 4 (Development Regulation) above.

Design principles and examples of desired styling elements to guide the development within the downtown are set forth in the Downtown Ontario Design Guidelines ("Guidelines"), adopted by the Ontario City Council on August 18, 1998. The design guidelines in this PUD are general in nature and may be interpreted with some flexibility in their application to specific projects. The guidelines will be utilized during the City's development review process to encourage the highest level of design quality, while at the same time providing the flexibility necessary to encourage creativity on the part of the project designer(s). As such, some variations from the Guidelines are permitted, provided that the integrity of the urban design and historic preservation principles is not compromised. To safeguard the integrity of the historic district, a Certificate of Appropriateness is required for development.

6.1 SITE DESIGN

The site design shall minimize pedestrian/vehicle conflicts by creating opportunities for building entry plazas, outdoor dining, and landscaped pathways that promote safe and convenient pedestrian movement.

6.2 BUILDING ORIENTATION

Buildings should be oriented towards Emporia Street. Frontages should be enhanced with entry elements, interesting architecture, enhanced materials, and pedestrian scale to provide connection between the development and the street. Windows and entries should face the street avoiding blank walls dominating public views. Stores with entries not visible from the street may be oriented towards pedestrian open space. The building entries may be located on the side of the building so long as strong pedestrian connection is maintained through wide walkways, enhanced pavers, plazas, appropriately scaled lighting and/or other similar features. Rear entrances, if needed, should be secondary in nature.

6.3 BUILDING STREET SIDE SETBACKS

The sides of buildings along street edges shall be landscaped within the setback to soften the building's appearance as well as designed with windows or design elements.

6.4 STREET FRONTAGE AND PARKING LOTS

Parking lots should generally be placed away from streets. Street frontages shall be broken up with buildings, landscaping, plazas, and other pedestrian features. Continuous parking lots along the street frontage should be avoided. Any parking along street edges shall be setback with a landscaped buffer to minimize the dominant feeling of the automobile along the street. Continuous

parking stalls may be interrupted by landscaped islands no more than 10 stalls apart. Parking lots are encouraged to be interconnected rather than separated for each building. Separated parking lots encourage customers to drive from store to store. Parking lots shall not be visible from the Euclid Avenue corridor.

6.5 SERVICE AND STORAGE AREAS

Loading areas and storage areas are to be located behind or to the side of buildings (West side) siting onto Emporia Street. These features must be screened with walls and landscaping as much as possible from public view of streets, residences, and pedestrian walkways. Loading areas and storage areas should not conflict with pedestrian walkways.

6.6 REFUSE CONTAINERS

Refuse containers and equipment shall be easily accessed by service vehicles. Service facilities such as trash enclosures, loading zones and yard areas shall be designed, located and oriented to have a minimal visual impact on the development within the PUD area. Trash enclosures shall be designed to coordinate with the architecture, colors and materials of the style of the development and shall be located to provide adequate access for trash pickup without encroaching on access drives or landscaped areas. Trash enclosures shall be designed and constructed with a solid roof cover which shall also be designed to match the architecture of the development. The enclosure may be designed to be incorporated into the building, subject to City review/approval, in order to scree the enclosure appropriately.

6.7 SIDEWALKS

Sidewalks shall be located along natural pedestrian travel paths. Sidewalks should be a minimum of 5' wide along pedestrian pathways.

6.8 ARCHITECTURAL CHARACTER\DETAILS

The project area is located within Ontario's historic downtown area and shall comply with the Downtown Ontario Design Guidelines. The Downtown Ontario Design Guidelines were adopted in 1998 to guide the physical revitalization of Ontario's historic downtown. The Guidelines provide architectural and design principals, as well as design concepts for downtown districts. The project area is located within the Education Center, a mixed-use area with a focus on commercial, retail, public, and educational uses.

The design principles and desired architectural features for the mixed-use blocks are derived from the architectural style and elements set forth in Section 3.5.3 of the Downtown Design Guidelines, with respect to storefront modulation, entrances, roof design, mechanical equipment, building elements (cornices, storefront frame, mid-floor panel, transom windows, bulkheads), awnings, materials and colors. Those guidelines, together with the following, shall be incorporated into the Development Plans and Certificates of Appropriateness for each block, subject to final interpretation by the Planning/Historic Preservation Commission and City Council.

Architectural Character

- Create an architectural character that compliments the various styles within the historic downtown by using similar proportions, building details and building material.
- New buildings should appear to fit in contextually with existing historic buildings by using similar proportions, articulation, building details and building material.
- The overall character should feel like a modern interpretation of a traditional American small town.
- Create compatibility between the mixed-use architecture and the residential architecture within the downtown area; the introduction of unifying elements such as similar materials and colors should be considered; however, "sameness" is discouraged.

Massing & Scale

- Employ simple, yet varied massing, with wall openings that create shadow line and provide visual relief. Monolithic buildings and extensive blank wall surfaces are not allowed.
- Emphasize massing and height of corner elements
- Building increments should be a maximum of 50 feet in width. Buildings that exceed fifty
- (50) feet of frontage should use various architectural devices to replicate the building
 increments and pattern of the existing downtown including horizontal breaks and offsets
 every 25 to 50 feet
- The upper portion of the buildings should reflect the same increment of articulation as the ground level (storefront level)
- The cornices and moldings at the top of facades should also reflect the vertical massing (increments) of the building
- Use strong and identifiable building forms to demarcate street intersections for instance, a taller building mass, tower element/clock tower, or cupola may be considered.
- Where adjacent buildings will be of varying heights, they should be sensitively designed to promote a compatible transition in massing and avoid abrupt changes in scale along the streetscape.

Articulation & Fenestration

- Design buildings with 3-dimensional quality; building facades should be based upon a pleasing set of proportions and a clear pattern of building openings.
- Differentiate between the base, middle and top levels of a building; for instance, streetoriented shops may feature a 1) a bulkhead; 2) display windows; and 3) transom and detailed cornice.
- Avoid monotonous or blank facades on a building; buildings shall be articulated on all sides. Use fenestration (windows and doors), as well as changes in wall plane, material, texture, color, etc. to create shadow lines and articulate building walls.
- Provide highly visible public entrances, preferably oriented to streets and outdoor spaces; shop entrances may be clearly expressed with recesses, overhangs, special materials, and/or detailing.

• Require a high degree of street level transparency, especially along sidewalks, important outdoor spaces and heavily trafficked areas; the use of reflective, opaque, and darkly tinted glass should be restricted.

Architectural Details

- Use architectural details to enhance a building's appearance. Careful detailing is especially
 appropriate at the base of buildings, along cornices, eaves, parapets or ridge tops, and
 around entries and windows.
- Incorporate human-scaled details such as canopies and awnings, transparent windows and windows displays. These are required at public entrances and along heavily trafficked outdoor areas.
- Design architectural features and details as an integral part of the building; architectural features, including canopies and awnings, should not appear "tacked-on."

Storefront Guidelines

- Storefronts should provide an individual look for each store or establishment while still blending in with the overall design.
- Storefronts shall incorporate high quality building materials. A durable base material (18 inches high min.) such as brick, tile, exterior cement plaster, or pre-cast architectural concrete shall be used. Storefront glazing and exterior plaster shall not terminate at the ground plane.
- Storefront glazing shall be clear glass to permit clear views into the interior space. The amount of such glass shall provide a balance between high visibility into the store interior and architectural character/quality.
- Entrance doors shall be of a traditional style and transparent as possible; however, an all glass door is prohibited.
- No part of any open doors shall extend into the public right-of-way.
- Storefront openings should not exceed 30 feet in width without the interruption of a vertical building element (column or wall).
- Storefront openings may extend up to 16 feet in height; the height should range from 8 to 16 feet.

Materials & Colors

- Use materials that exhibit permanence and quality, and that unify a building's appearance on all sides; materials and colors should accentuate the architectural details of the building and promote visual harmony. Brick, tile, pre-cast architectural concrete, wood, stone veneers or stucco are preferred.
- To create visual interest, use at least 3 different building materials on building facades. Materials may be used to highlight a building entrance or distinguish the building base.
- Any awnings shall be comprised of durable, heat, dust and mildew-resistant canvas materials that are designed to withstand the rigors of the Ontario climate. Vinyl or other shiny materials are prohibited. However, canopies are preferred over awnings.

Roofs/Rooftop Equipment

- Express roofs in a visually interesting manner that complements the composition of the building and surrounding area, (i.e., use sculpted roof forms or a strong and attractively detailed cornice).
- Locate and/or screen rooftop equipment, including ladders and antenna devices, so that it is not visible from streets and adjacent buildings; methods of rooftop screening should be integral to the building's form.
- All mechanical units shall be screened from public view and from adjacent existing buildings (preferably with roof forms).
- When roof decks and mechanical units are visible from adjacent developments, they should be as unobtrusive as possible and painted to match finish roof material.

6.9 OUTDOOR DINING AREAS

Outdoor dining areas adjacent to a street level eating or drinking establishment are encouraged along Emporia Street and Euclid Avenue. Any such areas shall be designed in accordance with the provisions set forth in Section 2A.7 of the Downtown Ontario Design Guidelines, plus any additional features that may be required as part of on-sale alcoholic beverages. Outdoor dining along Euclid Avenue, if proposed within the rights-of way, will require an agreement with the California Department of Transportation, since this is street is within a State right-of-<u>6.10 SIGNS</u>

All commercial signs shall be designed in accordance with the criteria set forth in Section 2C of the Downtown Ontario Design Guidelines.

6.11 LIGHTING

All lighting of facades, decorative fixtures, store window interiors, awnings, and signs shall be designed in accordance with the criteria set forth in Section 2D of the Downtown Ontario Design Guidelines.

On-site lighting must be directed away or shielded from adjacent streets, and adjacent properties. All exterior lighting shall be of an indirect nature, coming from under eaves and canopies, or at ground level, with in landscaped areas.

Exterior lighting fixtures should be a decorative and reinforce the architectural style of the building.

Light standards less than 15 FT in height (including lighting bollards) should illuminate all street sidewalks and connecting walkways and are encouraged throughout the project.

7. HISTORIC PRESERVATION

7.1 HISTORIC CONTEXT AND BACKGROUND

The project area that comprises the PUD established by this document is located within the City's Historic Downtown District. Founded by the Chaffey Brothers in the 1880's, Ontario was a coined a "model irrigation colony" by an Act of Congress in 1904. The Chaffey Brothers bought 6,218 acres of the Cucamonga Ranch in 1882 after the Southern Pacific Railway extended its service to the west. Approximately 640 acres were set aside for the community of Ontario, with half of that endowed to the Chaffey Agricultural College. The rest of the acreage was utilized as agricultural land. The primary feature of the Chaffey city plan was the two-hundred-foot-wide Euclid Avenue. Several innovations included the provision for water rights for each landowner, electric lights, and an electric railway. The gravity Mule Car that ran along the length of Euclid from 1888 to 1895 provided interest to its visitors as did the historic fountain that displayed Ontario's water supply system. The median still exists today and has been a center of public activity since its inception. The present downtown took shape from the original irrigation system and land subdivision pattern established by the Chaffey Brothers in the 1880's as it grew evenly northwards away from the railroad lines. The area within the current Downtown almost exactly matches the original boundaries of the Model Colony.

As a part of the recognition of Ontario's rich heritage, the City Council in July 1991 adopted a Historic Preservation Ordinance. The purpose of the Ordinance was:

- 1. To safeguard the City's unique historical heritage as embodied and reflected in the City's architectural history and patterns of cultural development;
- 2. To foster civic and neighborhood pride and a sense of identity based on the recognition and use of Historical Resources; and
- 3. To preserve diverse architectural styles, patterns of development, and design preferences reflecting phases of the City's history and to encourage complementary contemporary design and construction and inspire a more livable urban environment.

The PUD area has side street frontage along Euclid Avenue. The public right-of-way of Euclid Avenue from Philadelphia Street to the I-10 was designated as Local Landmark No. 67 on January 16, 2001 by the Ontario City Council. On August 10, 2005, the public right-of-way of Euclid Avenue from Philadelphia Street in Ontario to 24th Street in Upland was listed on the National Register of Historic Places as a significant cultural landscape. The public right-of way includes north and south bound streets, sidewalks, light fixtures, parkways, median, trees, and stone and concrete curbs and gutters. Contributing character-defining features include the 60-foot wide median, historic rock curb, scored sidewalks, King standard light posts, double planting of California pepper trees (Schinus molle), silk oaks trees (Grevillea robusta), and other mature vegetation such as deodar trees (Cedrus deodara) and Canary Island palms (Phoenix canariensis). All proposed developments within the PUD area will require a Certificate of Appropriateness to

ensure alterations and building forms (design, scale/massing and site layout) are appropriate to the character of the historic Euclid Avenue frontage (Right-of-way).

7.2 EXISTING HISTORIC RESOURCES

The PUD area does not contain any potential or proposed historic resources. However, the area is located within the Proposed Downtown Historic District. As such, a Certificate of Appropriateness will be required with all proposed developments within the PUD area to ensure no adverse impacts to the proposed and designated historic resources occur as a result of development. Infill and new construction, including building forms (design, scale/massing and site layout) and architectural elements, shall be developed in a manner that adheres to the Secretary of Interior Standards for the Treatment of Historic Resources, the City of Ontario Development Code, and the Ontario Design Guidelines.

8. ADMINISTRATION

8.1 ITEMS NOT ADDRESSED IN PUD

Any terms, requirements, or regulations not addressed within the PUD document shall be governed by the City of Ontario Development Code, the regulations of the Mixed-Use zones and City Standards.

8.2 DEVELOPMENT APPLICATIONS

Development Plans for the development of each individual parcel within the PUD area, along with fees and other required items, shall be submitted for review and approval per the requirements contained in Chapter 2, *Administration and Procedures*, of the City of Ontario Development Code and the General Application.

8.3 ADMINISTRATIVE EXCEPTIONS

Deviation from the development standards set forth in this document may be granted up to a maximum of ten (10%) percent by the Zoning Administrator. Any deviation that is greater than (10%) percent shall require Variance approval.