APPENDIX J
WATER SUPPLY ASSESSMENT





# WATER SUPPLY ASSESSMENT AND WRITTEN VERIFICATION OF SUFFICIENT WATER SUPPLY

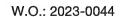
EUCLID MIXED USE SPECIFIC PLAN (FILE NO. PSP22-001)
CITY OF ONTARIO

# Prepared for:



May 3, 2023







**Corporate Headquarters** 3788 McCray Street Riverside, CA 92506 951.686.1070

Palm Desert Office 36-951 Cook Street #103 Palm Desert, CA 92211 760.568.5005

Murrieta Office 41391 Kalmia Street #320 Murrieta, CA 92562 951.686.1070 May 3, 2022

Christopher Quach, P.E.
Senior Associate Engineer
ONTARIO MUNICIPAL UTILITIES COMPANY
1425 S. Bon View Avenue
Ontario, CA 91761

Re: Water Supply Assessment and Written Verification of Sufficient Water Supply for Euclid Mixed Use Specific Plan

Dear Mr. Quach,

Pursuant to our agreement and notice to proceed received on February 28, 2023, transmitted herewith is the Water Supply Assessment (WSA) and Written Verification (WV) for the subject project prepared pursuant to Senate Bill 610 and Senate Bill 221.

Sincerely,

**ALBERT A. WEBB ASSOCIATES** 

Autumn DeWoody Senior Environmental Analyst

Man V III

Sam I. Gershon, RCE Senior Vice President





# **TABLE OF CONTENTS - WATER SUPPLY ASSESSMENT**

SECT	TION 1 - INTRODUCTION	1
	Law	1
1.1	Purpose	
1.2	Proposed Project	
1.3	Prior Water Supply Assessment	
	Law	
1.4	Project Relation to the Urban Water Management Plan	
	Relation of Water Supplier to other Urban Water Management Plans	11
	Law	11
1.5	Statewide and Local Water Conservation Efforts	12
1.6	Methodology of Analysis	13
SECT	TION 2 - WATER DEMAND ANALYSIS	15
	Law	15
2.1		
	Climate	16
	Population	16
2.2	City of Ontario's Current and Future Water Demand	17
2.3	Project Site Land Use Assumed in the UWMP	21
2.4	Proposed Project Water Demand	21
	Conclusion	22
SECT	TION 3 - WATER SUPPLY ANALYSIS	23
	Law	23
3.1.	Documenting Wholesale Water Supplies	24
	Wholesale Supplies Received	24
	Dry Year Yield Storage Program	26
3.2.	Documenting Water Supplies	28
	Water Supply Capacities	30
3.3.	Descriptions of All Water Supply Projects	32
	City Well Production	32
	Chino Basin Desalter Authority (CDA) Groundwater Production	33
	Inland Empire Utilities Agency (IEUA) Recycled Water Supply	35
	San Antonio Water Company (SAWCo) Potable Water Supply	
3.4	Documenting Normal Year Water Supply and Demand	
3.5	Documenting Dry Year Water Supply and Demand	
3.6	Documenting Multiple Dry Year Supply and Demand	

3.7	Comparison of Available Water Supply and Demand	_ 40
SECT	ION 4 - GROUNDWATER ANALYSIS	. 44
	Law	_ 44
4.1		
4.2	Groundwater Basin Descriptions (CWC Section 10910(f)(2))	
	Chino Groundwater Basin Description	
	Legal Right to Pump from the Chino Basin	
4.3.	Recorded Use of Groundwater by City of Ontario (CWC Section 10910 (f)(3))_	
4.4.	Projected Use of Groundwater by the City of Ontario (CWC Section 10910(f)(4	4))
		_ 55
4.5.	Sufficiency of Groundwater Basin (CWC Section 10910(f)(5))	_ 56
	Conclusion	
SECT	ION 5 - PRIMARY ISSUE FOR ASSESSMENT	. 64
	Law	
5.1	Findings	65
SECT	ION 6 - REFERENCES	. 68
SECT	ION 7 - SPREADSHEETS	. 70

of Recharged Reclaimed Water

#### **APPENDICES**

Α	City of Ontario 2020 Urban Water Management Plan (UWMP)
В	2020 City of Ontario Water Master Plan Update
С	2020 City of Ontario Recycled Water Master Plan Update
D	The Metropolitan Water District of Southern California 2020 UWMP
E	Inland Empire Utilities Agency (IEUA) 2020 UWMP
F	Water Facilities Authority (WFA) 2020 UWMP
G	Chino Basin Desalter Authority 2020 UWMP
Н	San Antonio Water Company 2020 UWMP
I	IEUA Resolution No. 2014-12-1
J	1985 Installment Purchase Agreement Relating to WFA Water Treatment Plan by and between WFA and the City of Ontario
K	WFA Ordinance No. 99-07-02
L	2003 Local Agency Agreement by and between IEUA and the City of Ontario
М	Chino Basin 1978 Judgment and amendments thereto.
N	City of Fontana 2008 Agreement Regarding Transfer of Right of First Purchase

#### **FIGURES**

Figure 1 – Regional Map	4
Figure 2 – Aerial View	5
Figure 3 - Project Land Use Plan	6
Figure 4 - Land Use Plan Used for 2020 UWMP Projections	10
Figure 5 – Existing (2017) Land Uses in the City (acres)	20
Figure 6 – Land Use in the City at Buildout (acres)	20
Figure 7 – Chino Basin Management Zones	48
CHARTS	
Chart 4-1 - Annual OMUC Groundwater Production, 2000 - 2022, (AFY)	55

### **TABLES**

Table 2-1	OMUC Service Area Population Estimates, 2010-2040	16
Table 2-2	Recorded Citywide Water Demand	18
Table 2-3	Future Citywide Water Demand (AFY)	19
Table 2-4	Water Demand of the Project Site Land Uses Assumed in the UWMP.	21
Table 2-5	Proposed Project Water Demand	22
Table 3-1	Wholesale Water Supplies Available to WFA (AFY)	26
Table 3-2	Recorded OMUC Water Supplies (AFY)	29
Table 3-3	Projected OMUC Water Supplies (AFY)	30
Table 3-4	Existing (2020) Supply Capacities	31
Table 3-5	Ultimate Supply Capacities	32
Table 3-6	Recorded Groundwater Production, 2016-2022 (AFY)	33
Table 3-7	Recorded and Future Recycled Water Supply (AFY)	36
Table 3-8	OMUC Projected Normal Year Supply and Demand (AFY)	38
Table 3-9	OMUC Projected Single Dry Year Supply and Demand (AFY)	39
Table 3-10	OMUC Projected Multiple Dry Year Supply and Demand (AFY)	40
Table 4-1	Ontario Groundwater Rights Summary	54

#### **SB 610 WATER SUPPLY ASSESSMENT**

#### **SECTION 1 - INTRODUCTION**

Senate Bill 610 (SB 610) was signed into California state law with an effective date of January 1, 2002. SB 610 amended existing legal requirements for confirmation of water supply sufficiency as a condition of approval for development projects. The confirmation of water supply sufficiency is achieved through an assessment of the water supplier's existing and future water sources, and existing and projected water demand in relation to a "project" as defined by California Water Code (CWC) section 10912, resulting in the production of a project-specific Water Supply Assessment ("WSA" or "Assessment"). Additional analysis is required in the WSA if any portion of the water supply includes groundwater. The WSA is prepared and adopted by the water supplier and included in the California Environmental Quality Act (CEQA) analysis for the project. The CEQA Lead Agency must then independently determine, based on the entire record, whether water supplies will be sufficient to satisfy the demands of the project, in addition to existing and planned future uses (CWC section 10911). The WSA is not a commitment by the water supplier to serve the proposed project.

#### Law

CWC section 10910:

(a) Any city or county that determines that a project, as defined in Section 10912, is subject to the California Environmental Quality Act (Division 13 (commencing with Section 21000) of the Public Resources Code) under Section 21080 of the Public Resources Code shall comply with this part.

CWC section 10912:

For the purpose of this part, the following terms have the following meanings:

(a) "Project" means any of the following:

- (1) A proposed residential development of more than 500 dwelling units.
- (2) A proposed shopping center or business establishment employing more than 1,000 persons or having more than 500,000 square feet of floor space.
- (3) A proposed commercial office building employing more than 1,000 persons or having more than 250,000 square feet of floor space.
- (4) A proposed hotel or motel, or both, having more than 500 rooms.
- (5) A proposed industrial, manufacturing, or processing plant, or industrial park planned to house more than 1,000 persons, occupying more than 40 acres of land, or having more than 650,000 square feet of floor area.
- (6) A mixed-use project that includes one or more of the projects specified in this subdivision.
- (7) A project that would demand an amount of water equivalent to, or greater than, the amount of water required by a 500-dwelling unit project.

#### CWC section 10914:

- (a) Nothing in this part is intended to create a right or entitlement to water service or any specific level of water service.
- (b) Nothing in this part is intended to either impose, expand, or limit any duty concerning the obligation of a public water system to provide certain service to its existing customers or to any future potential customers.
- (c) Nothing in this part is intended to modify or otherwise change existing law with respect to projects which are not subject to this part.
- (d) This part applies only to a project for which a notice of preparation is submitted on or after January 1, 1996.

#### 1.1 Purpose

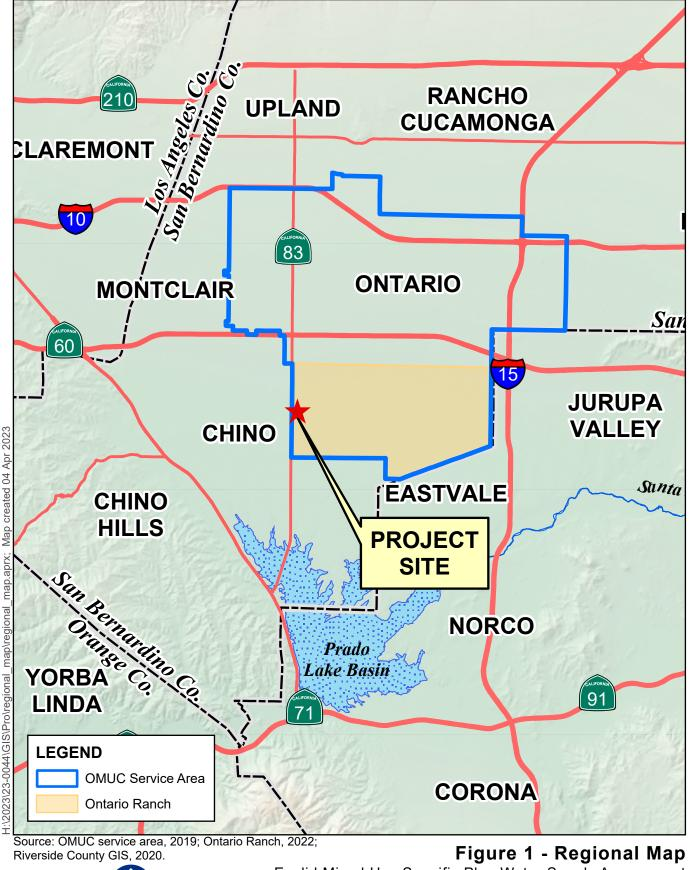
The Ontario Municipal Utilities Company (OMUC) is a department of the City of Ontario (City) and the City water supplier (see **Figure 1 – Regional Map**). OMUC commissioned this Assessment from Albert A. Webb Associates (WEBB) on February 28, 2023, to answer the following key question pursuant to SB 610: whether the projected supply for the next 20 years, based on normal, single dry and multiple dry years, will meet the demand projected for the project plus existing and planned future uses, including agricultural and manufacturing uses.

#### 1.2 Proposed Project

The City is preparing an Environmental Impact Report (EIR) pursuant to CEQA for the proposed *Euclid Mixed Use Specific Plan* ("Project") to redevelop the site from agricultural uses (i.e., livestock, dairy farming, and commercial nursery) to accommodate up to 290,110 square feet (sf) of commercial retail/office uses, up to 466 residential dwelling units (du), and 1,386,776 sf of business park uses on 84.1 acres of land (see **Figure 2 – Aerial View** and **Figure 3 - Proposed Land Use Plan**). The Project is located at the northeast corner of Euclid Avenue and Ontario Ranch Road (Edison Avenue) within Ontario Ranch (Figure 1).

This Project is considered to be "subject to CEQA" pursuant to CWC section 10910. The Project is considered a "project" under SB 610 pursuant to the following CWC section 10912 definitions:

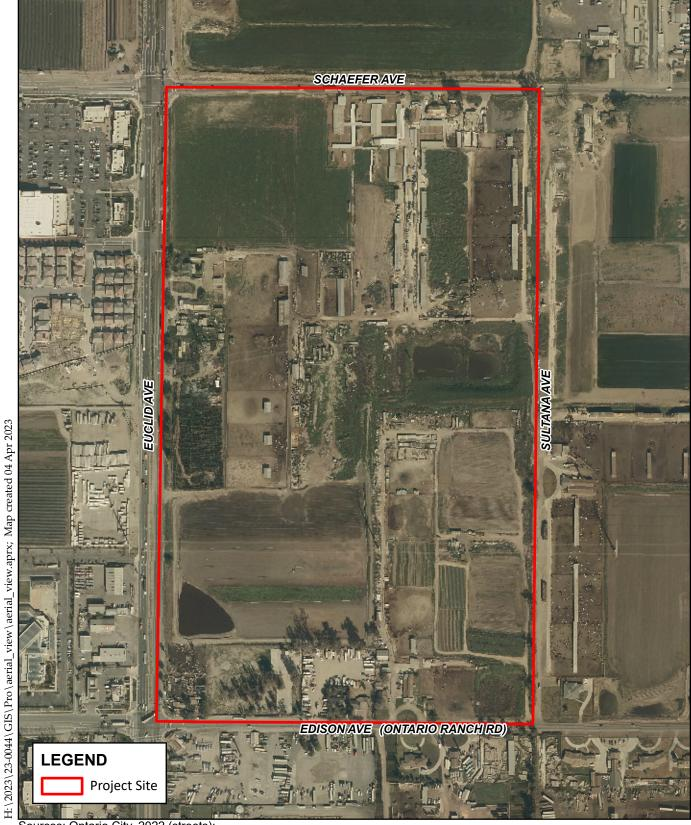
- A proposed shopping center or business establishment employing more than 1,000 persons or having more than 500,000 square feet of floor space.
- A proposed commercial office building employing more than 1,000 persons or having more than 250,000 square feet of floor space.
- A mixed-use project that includes one or more of the projects specified in this subdivision.



Euclid Mixed Use Specific Plan Water Supply Assessment

0 2 4 6 Miles



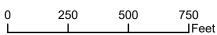


Sources: Ontario City, 2022 (streets); San Bernardino Co. GIS, 2020 (imagery).

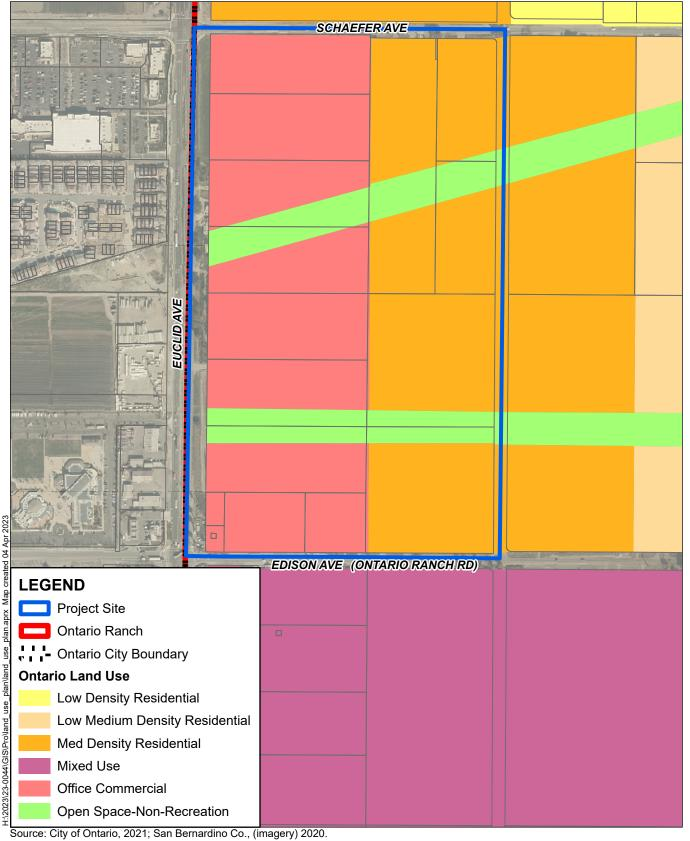
Figure 2 - Aerial Map

Euclid Mixed Use Specific Plan Water Supply Assessment










# Figure 3 - Land Use Plan Used for 2020 UWMP

Euclid Mixed Use Specific Plan Water Supply Assessment





OMUC will provide potable and recycled water service to the Project. City Ordinance No. 2689 requires all new development to connect to, and use recycled water for all approved uses, including but not limited to landscape irrigation (codified in City Municipal Code Sections 6-8.7 to 6-8.279).

#### 1.3 Prior Water Supply Assessment

A WSA and Written Verification of Sufficient Water Supply (WV) dated October 27, 2004, were prepared for the 8,200-acre Ontario Ranch by WEBB on behalf of the City (Figure 1). Because the Project proposes different land uses then those analyzed in the 2004 WSA/WV, and the City has updated its water use and water supply information since 2004, a new WSA is prepared herein consistent with CWC section 10910(3).

#### Law

#### CWC Section 10910:

- (h) Notwithstanding any other provision of this part, if a project has been the subject of a water supply assessment that complies with the requirements of this part, no additional water supply assessment shall be required for subsequent projects that were part of a larger project for which a water supply assessment was completed and that has complied with the requirements of this part and for which the public water system, or the city or county if either is required to comply with this part pursuant to subdivision (b), has concluded that its water supplies are sufficient to meet the projected water demand associated with the proposed project, in addition to the existing and planned future uses, including, but not limited to, agricultural and industrial uses, unless one or more of the following changes occurs:
  - (1) Changes in the project that result in a substantial increase in water demand for the project.
  - (2) Changes in the circumstances or conditions substantially affecting the ability of the public water system, or the city or county if either is required to comply

with this part pursuant to subdivision (b), to provide a sufficient supply of water for the project.

(3) Significant new information becomes available that was not known and could not have been known at the time when the assessment was prepared.

#### 1.4 Project Relation to the Urban Water Management Plan

On June 15, 2021, the City adopted its *2020 Urban Water Management Plan* (UWMP) by Resolution No. 2021-059, a copy of which is located in Appendix A.¹ The City recently prepared updates to its *Water Master Plan* and *Recycled Water Master Plan* in June 2020, which include the current unit water demand factors for potable and recycled water as well as ultimate buildout water demand projections (AKM and Stantec, respectively) .The projected water demands of the 2020 UWMP are based on the City's 2020 master plan updates (pertinent excerpts of the master plans are located in Appendix E and K of the 2020 UWMP). The Specific Plan Land Use Plan that was used in the master plan updates and 2020 UWMP is shown in **Figure 4 – Land Use Plan Used for 2020 UWMP Projections**.

This WSA will rely on the 2020 UWMP and updated information from OMUC for 2021 and 2022 data has been added where possible. The assumptions on ultimate (buildout) water demand in the 2020 UWMP for Ontario Ranch were derived from land use-based water demand factors according to the City's 2020 Water Master Plan (AKM).

As stated in the 2020 Water Master Plan, "For future developments, water unit demand factors were used to estimate future water use. Potable water unit demand factors are generally based on the factors that were developed as a part of a study completed in May 2016 entitled "Ultimate Citywide Water Demand Estimate" (AKM, p. 4-9). Further, "The residential unit demand factors were first developed in terms of gpd/person. Then the maximum densities (people/du and du/ac) were applied to determine the factors in

Albert A. WEBB Associates

<sup>&</sup>lt;sup>1</sup> The City Council also passed on June 15, 2021, Resolution No. 2021-061 to amend the 2015 UWMP to reflect consistency with the Delta Plan, and Resolution No. 2021-060 to adopt the 2020 Water Shortage Contingency Plan.

other units. The resulting unit factors in terms of gpd/du and gpd/ac represent the maximum expected demand factors" (*ibid*). Lastly, the unit water demand factors used for the 2020 UWMP, 2020 Water Master Plan, and herein use recent actual projections of residential densities that are more than those included in the TOP (2010 General Plan) at the time the plans were written (*ibid*).

According to the Water Code, if a project's water demand has been accounted for in the water supplier's most recent UWMP, then the WSA may use the UWMP as the source of the information required in the WSA. The determination as to whether the Project's water demand has been accounted for in the most recent UWMP is located in Section 2 – Water Demand Analysis.

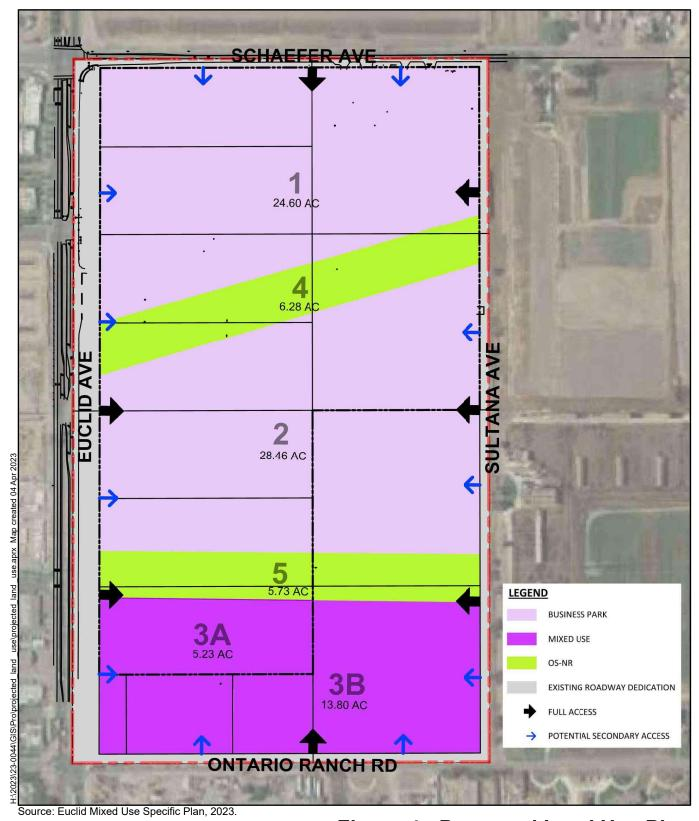


Figure 4 - Proposed Land Use Plan
Euclid Mixed Use Specific Plan Water Supply Assessment

NTS



#### Relation of Water Supplier to other Urban Water Management Plans

The City is a member agency of several water suppliers: Inland Empire Utilities Agency (IEUA), Water Facilities Authority (WFA), Chino Basin Desalter Authority (CDA), and San Antonio Water Company (SAWCo). IEUA obtains water from The Metropolitan Water District of Southern California (MWD). In addition, WFA obtains MWD water through IEUA. Each of these water suppliers has adopted individual 2020 UWMPs (copies of said plans are provided in Appendix D through Appendix H). Further, each of these agencies documented coordination with the City for preparation of said UWMP's and included the City's projected water demands into their individual UWMPs (MWD (p. 1-9), IEUA (p. 2-7), SAWCO (p. 4-6), WFA (p. 4-10), and CDA (p. 4-8)).

#### Law

#### CWC Section 10910:

- (c) (1) The city or county, at the time it makes the determination required under Section 21080.1 of the Public Resources Code [CEQA], shall request each public water system identified pursuant to subdivision (b) to determine whether the projected water demand associated with a proposed project was included as part of the most recently adopted urban water management plan adopted pursuant to Part 2.6 (commencing with Section 10610).
- (2) If the projected water demand associated with the proposed project was accounted for in the most recently adopted urban water management plan, the public water system may incorporate the requested information from the urban water management plan in preparing the elements of the assessment required to comply with subdivisions (d), (e), (f), and (g).
- (3) If the projected water demand associated with the proposed project was not accounted for in the most recently adopted urban water management plan, or the public water system has no urban water management plan, the water supply assessment for the project shall include a discussion with regard to whether the

public water system's total projected water supplies available during normal, single dry, and multiple dry water years during a 20-year projection will meet the projected water demand associated with the proposed project, in addition to the public water system's existing and planned future uses, including agricultural and manufacturing uses.

(4) If the city or county is required to comply with this part pursuant to subdivision (b), the water supply assessment for the project shall include a discussion with regard to whether the total projected water supplies, determined to be available by the city or county for the project during normal, single dry, and multiple dry water years during a 20-year projection, will meet the projected water demand associated with the proposed project, in addition to existing and planned future uses, including agricultural and manufacturing uses.

#### 1.5 Statewide and Local Water Conservation Efforts

The Ontario City Council adopted Ordinance No. 3027 on September 1, 2015, in response to the statewide Emergency Conservation Regulations mandated at that time by the State Water Resources Control Board. Ordinance 3027 updated the City's Water Conservation Plan that is codified in Chapter 8A, Title 6 of the City's Municipal Code ("Water Conservation Plan").

The City Council adopted its 2020 Water Shortage Contingency Plan in June 2021, which describes the methods to achieve and the implications of reducing water supplies to at least 50 percent (the plan is located in Chapter 8 of the 2020 UWMP). The City and OMUC implement various programs to reduce customer water consumption, including stringent use restrictions, actions, and penalties, as well as public outreach, education, and communication programs.

As of May 2023, the City entered into a Voluntary Conservation Stage where the public is encouraged to voluntarily conserve water by reducing the amount of potable water

used through various water saving strategies (WSCP, p. 8-8). This includes the following:

- Avoid hose-washing of sidewalks, driveways, and other parking/paved surfaces.
- Cars and other vehicles should be washed by hand, rinsed with a hose with a positive shutoff nozzle, at a commercial car wash, or with recycled water.
- Avoid using water to clean, fill or maintain levels in decorative fountains or ponds unless it has a water recycling system.
- Encourage restaurants to serve drinking water only to customers who request it.
- Promptly repair leaks from indoor and outdoor plumbing fixtures.
- Avoid watering lawns, and the like, between 6:00 AM and 6:00 PM.

Prevent water from running off from landscaped areas due to incorrectly directed or maintained sprinklers or excessive watering. With the signing of Assembly Bill (AB) 1668 and SB 606, the state has set an Indoor Residential Standard of 55 gallons per capita per day (GPCD) beginning January 1, 2025, which will decrease to 50 GPCD beginning January 1, 2030 (CWC section 10609.4(a)). The per person unit water use factors used by the City in the 2020 UWMP for water demand planning purposes are based on a minimum of 60 gpd/person for high density residential with recycled water, up to 172 gpd/person for rural residential (UWMP, p. 4-10).

#### 1.6 Methodology of Analysis

This Assessment follows DWR's, *Guidebook for Implementation of Senate Bill 610 and Senate Bill 221 of 2001* (DWR 2003). Water Code citations contained herein are current as of January 1, 2023. Section 1 of this Assessment describes the existing and proposed land use designations of the Project site, the proposed Project's relation to a previous WSA and the water supplier's most recent UWMP. Section 2 provides the water demand analysis of the Project; Section 3 reviews the projected water supplies for the Project; Section 4 contains the required discussion of the water supplier's groundwater supplies; and Section 5 concludes the Assessment by answering the primary question at hand.

Introduction

This Page Intentionally Left Blank

#### **SECTION 2 - WATER DEMAND ANALYSIS**

The purpose of this section is to evaluate whether the proposed Project was considered in the water supplier's planning for water demand. This section will: 1) identify the various water use sectors, 2) identify water demand by those sectors for the next twenty years, and 3) compare the calculated water demand of the proposed Project to the water demand assumed in the most recent UWMP for the same property.

#### Law

CWC Section 10910:

- (c) (2) If the projected water demand associated with the proposed project was accounted for in the most recently adopted urban water management plan, the public water system may incorporate the requested information from the urban water management plan in preparing the elements of the assessment required to comply with subdivisions (d), (e), (f), and (g).
- (3) If the projected water demand associated with the proposed project was not accounted for in the most recently adopted urban water management plan, or the public water system has no urban water management plan, the water supply assessment for the project shall include a discussion with regard to whether the public water system's total projected water supplies available during normal, single dry, and multiple dry water years during a 20-year projection will meet the projected water demand associated with the proposed project, in addition to the public water system's existing and planned future uses, including agricultural and manufacturing uses.

#### 2.1 Citywide Demographic Factors

A variety of demographic factors may affect water use. The UWMP Act lists several demographic factors to be detailed in UWMP's including climate, current and projected

population, density, income, and the mix of customer types (CWC sections 10631(e)(1)-(2)). As suggested by DWR, these data are provided herein and are taken generally from City's 2020 UWMP (Appendix A).

#### **Climate**

The climate of the City including the Project site can be described as generally mild temperatures and virtually no days below freezing. Summers are dry with average maximum daily temperatures in the high 80s to low 90s. The average annual rainfall is roughly 10.68 inches. (UWMP, p. 3-5)

#### **Population**

The City is divided into two distinct areas: Old Model Colony (OMC) and Ontario Ranch, which is where the Project is located (Figure 1). The OMC mostly consists of residential, commercial, and industrial developments including the Ontario Airport. Ontario Ranch is currently in the process of a planned conversion from agriculture to residential, commercial, industrial, and public uses.

The OMUC water service area population as of 2020, including both OMC and Ontario Ranch, is estimated at 178,409 persons (UWMP, p. 3-6). Based on the City General Plan ("TOP 2010") and anticipated development patterns, population at citywide buildout in 2040 is estimated at 362,903 persons as shown in **Table 2-1**, which is an increase of more than 103 percent over 20 years. Most of the anticipated growth will occur through infill, densification in the OMC, and development in Ontario Ranch.

 Table 2-1
 OMUC Service Area Population Estimates, 2010-2040

Population Served <sup>(a)</sup>	2010	2015	2020 2025		2030	2035	2040 <sup>(b)</sup>
Population Served®	163,924	168,777	178,409	232,583	266,339	300,095	362,903

Source: UWMP, p. 3-7.

(a) Does not include the portion of the City that receives water service from Cucamonga Valley Water District.

(b) The City estimates buildout by 2040.

The City has considered certain demographic factors in its water management planning, including special housing needs (e.g., low-income earners, single-parent

families, large families, seniors, people with disabilities, and homeless persons) (UWMP, p. 3-7).

# 2.2 City of Ontario's Current and Future Water Demand

As shown in **Table 2-2** (next page), OMUC serves at least 41,539 potable water connections and 521 non-potable connections and the total potable water demand in CY 2022 in the OMUC service area was approximately 31,130 acre-feet (AF) and the recycled water demand was 10,066.4 AF.

Remainder of Page Intentionally Left Blank

Water Demand Analysis

**Table 2-2** Recorded Citywide Water Demand

	2005 <sup>(a)</sup>		2010 <sup>(a)</sup>		2015 <sup>(b)</sup>		FY 19/20 <sup>(d)</sup>		CY 2021 <sup>(e)</sup>		CY 2022 <sup>(f)</sup>	
Customer Type	Volume (AF)	No. of Connections	Volume (AF)	No. of Connections	Volume (AF)	No. of Connections <sup>(e)</sup>	Volume (AF)	No. of Connections	Volume (AF)	No. of Connections	Volume (AF)	No. of Connections
					Potab	le Water					T	I
Single-Family Residential	16,421	28,932	13,253	29,473	10,941	26,838	12,502	31,626	12,883.96	31,626	12,596.29	34,286
Multi-Family Residential	6,147	2,244	5,425	2,069	4,839	1,968	5,068	2,164	4,968.58	2,164	5,314.40	2,245
Commercial	8,369	3,095	6,692	3,285	6,584	3,201	5,359	3,255	5,150.44	3,255	5,403.43	3,445
Industrial	2,402	327	2,044	278	1,471	268	2,078	332	1,638.97	332	577.36	337
Governmental	1,178	320	0	-	-	-	538		-		-	
Landscape	6,813	1,246	7,170	1,245	4,564	1,100	4,631	1,469	5,560.93	1,469	4,414.76	1,226
Agriculture	0	0	0	-	-	-	-	-		-		-
Other	378	161	819	308	340	66	368	-	2,679.90	-	2,823.61	-
Loss	3,154	-	-	-	-	-	1,565	-	-	-	-	-
S/T/E	0	-	0	-	206	-	-	-		-		-
Subtotal												
Potable	44,863	36,325	35,403	36,658	28,945	33,441	32,109	38,846	32,882.78	38,846	31,129.85	41,539
Recycled Water	1,829	-	1,547	178	7,208	279	7,812	444	9,108.67	444	10,066.40	521
Total	46,692	36,325	36,950	36,836	36,153	33,720	39,921	39,290	41,991.43	39,290	41,196.25	42,060

Note: AFY = acre feet; S/T/E = sales/transfers/exchanges.

- (a) AKM 2011, pp. 3-2, 3-5.
- (b) UWMP 2016, pp. 2-1, 4-2, Appendix B.
- (c) CY 2015 Annual Report to Division of Drinking Water.
- (d) 2020 UWMP, pp. 4-3 and 4-5.
- (e) From OMUC 2020 Annual Report to Division of Drinking Water, which is reported on Calendar Year basis. Recycled water data from IEUA internal recycled water reconciliation 2021 document.
- (f) From OMUC 2022 Internal Billing System Data. Recycled water data from IEUA internal recycled water reconciliation document.

The OMUC water demands from 2025 to 2045 as forecasted in the 2020 UWMP are shown in **Table 2-3** (UWMP, p. 4-3).

**Table 2-3** Future Citywide Water Demand (AFY)

Customer Type	2025	2030	2035	2040	2045
Single Family Residential	15,723	17,540	19,109	22,431	22,431
Multifamily Residential	6,374	7,110	7,746	9,093	9,093
Commercial	6,740	7,519	8,191	9,615	9,615
Industrial	2,613	2,915	3,176	3,728	3,728
Institutional / Governmental	677	755	822	965	965
Landscape	5,824	6,497	7,078	8,309	8,309
Losses	1,968	2,196	2,392	2,808	2,808
Other	463	5156	562	660	660
Subtotal Potable Demand <sup>(a)</sup>	40,382	45,048	49,076	57,609	57,609
Recycled Water Demand <sup>(b)</sup>	12,168	13,465	14,762	16,059	16,059
Total Water Demand	52,550	58,513	63,838	73,668	73,668

Notes: AFY = acre-feet per year; Does not include areas within the City that are not served by OMUC. Buildout assumed for 2040.

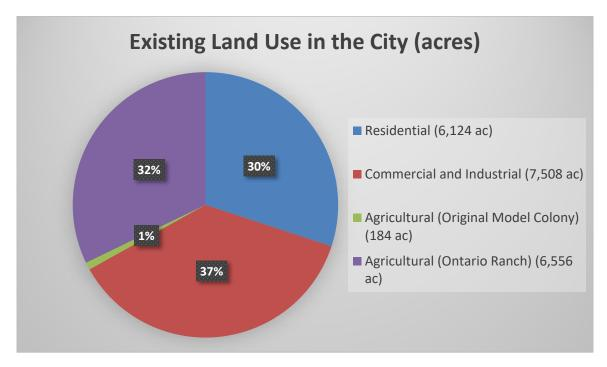
Water use patterns change during dry years. The expected changes to water demand and water supply during dry years are provided in Section 3 – Water Supply Analysis.

The City's 2020 UWMP and 2020 Water Master Plan assume the same trend in future land use changes within the City. Namely, land uses are currently a nearly equal balance of residential, commercial / industrial, and agricultural as shown in **Figure 5**. However, agricultural use is projected to be completely replaced with residential, commercial, and industrial by buildout (2040) as shown in **Figure 6**.

<sup>(</sup>a) 2020 UWMP, p. 4-4.

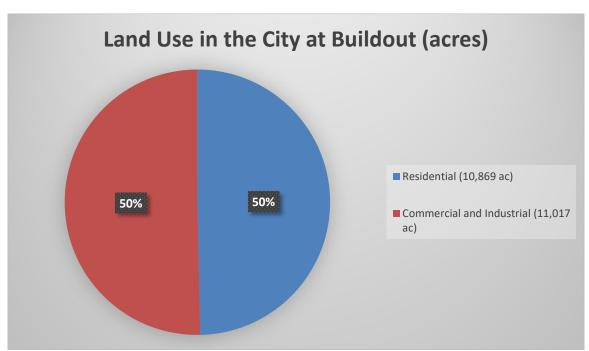
<sup>(</sup>b) 2020 UWMP, p. 4-5. Agricultural water demands are included in recycled water retail demands.

Figure 5 – Existing (2017) Land Uses in the City (acres)



Source: 2020 UWMP, p. 3-8.

Figure 6 - Land Use in the City at Buildout (acres)



Source: 2020 UWMP, p. 3-8.

#### 2.3 Project Site Land Use Assumed in the UWMP

The City's 2020 Water Master Plan and 2020 UWMP used the current (current as of May 2017) General Plan land use plan to calculate projected water demands (see Figure 4). Using the City's unit water demand factors, the estimated potable and recycled water demands for the parcels within the Project limits that was accounted for in the 2020 UWMP is shown in **Table 2-4**. Refer to **Spreadsheet 1** at the end of the report for detailed calculations.

Table 2-4 Water Demand of the Project Site Land Uses Assumed in the UWMP

Land Use Designation <sup>(a)</sup>	Acres	Potable Water Demand (AFY) <sup>(b)</sup>	Recycled Water Demand (AFY) <sup>(c)</sup>	Total Water Demand (AFY)
Office Commercial (0.75 FAR)	40	112	67	179
Medium Density Residential (11.1 - 25 du/ac)	32	240	27	267
Open Space-Non Recreational	12.01	13	0	13
Total	84.01	365	94	459

Notes: AFY = acre feet per year; FAR = floor to area ratio; du/ac = dwelling unit per acre. Refer to Spreadsheet 1.

#### 2.4 Proposed Project Water Demand

The potable and recycled water demands of the proposed Project as shown in Figure 3 using the City's current unit water demand factors for potable and recycled water is detailed in **Spreadsheet 2** and summarized in **Table 2-5**.

<sup>(</sup>a) Source: "Figure 1.5 Existing and Proposed Policy Plan Land Use Designation" from page 8 of "City of Ontario RFP for Preparation of an EIR for the Euclid Mixed Use Specific Plan".

<sup>(</sup>b) Potable unit water demand factors from AKM 2020, p. 4-10.

<sup>(</sup>c) Recycled water demand factors from Stantec 2020, p. 5.26.

Water Demand Analysis

**Table 2-5** Proposed Project Water Demand

Euclid Mixed Use Specific Plan	Acres	Potable Water Demand (AFY)	Recycled Water Demand (AFY)	Total Water Demand (AFY)
Business Park (PA 1 and PA 2)	53.06	107	71	178
Mixed Use (PA 3)	19.03	85	32	117
Open Space Non- Recreational	12.01	13	32	45
Total	84.10	205	135	340

Notes: PA = Planning Area; AFY = acre feet per year. Refer to Spreadsheet 2.

The following assumptions were made to estimate water demand for the Project:

- Potable and recycled water demands were calculated on a per-acre basis.
- The calculations of water use in the Open Space-Non Recreational areas of the Specific Plan conservatively assume both potable and recycled water use.

#### Conclusion

The estimated total water demand for the Project site that was assumed in the 2020 UWMP is approximately 459 AFY (Table 2-4) and the proposed Project's total water demand is approximately 340 AFY (Table 2-5). Because the City's water demand projections in the 2020 UWMP were based on a land use scenario with a greater water demand than that which is proposed by the Project, it can be deduced that the water demand for the proposed Project was accounted for in the most recently adopted 2020 UWMP.

<sup>(</sup>a) Calculations conservatively assume potable and recycled water use in the OS-NR areas.

#### **SECTION 3 - WATER SUPPLY ANALYSIS**

This section identifies the sources of potable water utilized and available to the water supplier of the proposed Project. The purpose of this section is to evaluate the water supplies that could be utilized by the proposed Project during normal, single-dry, and multiple-dry water years during a 20-year projection.

OMUC is the City water supplier and hence the proposed Project. OMUC has the following sources of water supply: City wells in the Chino Groundwater Basin; treated groundwater from the Chino Desalter Authority (CDA); recycled water from Inland Empire Utilities Agency (IEUA); purchased water from San Antonio Water Company (SAWCo); and imported wholesale water from the Water Facilities Authority (WFA).

#### Law

#### CWC Section 10910:

- (d) (1) The assessment required by this section shall include an identification of any existing water supply entitlements, water rights, or water service contracts relevant to the identified water supply for the proposed project, and a description of quantities of water received in prior years by the public water system, or the city or county if either is required to comply with this part pursuant to subdivision (b), under the existing water supply entitlements, water rights, or water service contracts.
- (2) An identification of existing water supply entitlements, water rights, or water service contracts held by the public water system, or the city or county if either is required to comply with this part pursuant to subdivision (b), shall be demonstrated by providing information related to all of the following:
- (A) Written contracts or other proof of entitlement to an identified water supply.
- (B) Copies of a capital outlay program for financing the delivery of a water supply that has been adopted by the public water system.

- (C) Federal, state, and local permits for construction of necessary infrastructure associated with delivering the water supply.
- (D) Any necessary regulatory approvals that are required in order to be able to convey or deliver the water supply.

#### 3.1. Documenting Wholesale Water Supplies

Many retail water suppliers in California including OMUC, receive supplies from one or more water wholesalers. SB 610 requires the WSA to document wholesale supplies received by: 1) describing the quantities of water received from each wholesaler in prior years; 2) identifying existing entitlements, water rights, and/or water service contracts held by the City for the wholesale supply; 3) provide proof of entitlements, water rights, service contracts, relevant capital outlay programs, and construction permits for necessary infrastructure to deliver wholesale supplies, if any; and 4) regulatory approvals required to convey or deliver the wholesale supply.

#### Wholesale Supplies Received

OMUC receives wholesale water from the WFA who purchases untreated imported water from IEUA, who in turn obtains it from The Metropolitan Water District of Southern California (MWD). WFA and IEUA are both wholesale water suppliers and IEUA is a member agency of MWD. MWD is a wholesaler and contractor for State Water Project water imported from northern California. State Water Project water is available as stipulated by DWR in response to the hydrology and environmental regulations that can change available supply.<sup>2</sup> Therefore, imported water supplies to southern California can be highly variable; in January 2014 for example, the allocation of State Water Project water to all contractors was temporarily reduced to 0 percent due to persistent drought conditions. Nonetheless, MWD has projected in its 2020 UWMP, 100 percent water supply reliability over the next 20 years (2025-2045) during average, single-dry, and multiple-dry years (MWD UWMP, pp. ES-6 and ES-7).

<sup>&</sup>lt;sup>2</sup> DWR, State Water Project Delivery Capability Report, published every 2 years, as well as "Notice to State Water Project Contractors" issued as often as needed.

The amount of imported water purchased by IEUA from MWD is limited by a purchase order agreement that allows IEUA to purchase up to 93,283 acre-feet per year (AFY) at its lowest rate (Tier I) through Dec. 31, 2024 (IEUA Resolution no. 2014-12-1 located in Appendix I). The purchase order agreement includes an annual minimum purchase commitment of 39,835 AFY, which is slightly less than the minimum operational need of the region's water treatment facilities (i.e., 40,000 AFY; WFA's Agua de Lajos Treatment Plan (81 mgd capacity), Fontana Water Company's Sandhill Surface Water Treatment Plant (29 mgd capacity), CVWD's Lloyd W. Michael Water Treatment Plant (60 mgd capacity) (IEUA 2016 IWRP, p. 36). Resolution 2014-12-1 also establishes how much water WFA, Cucamonga Valley Water District, and Fontana Water Company may purchase from IEUA, up to 69,572 AFY (IEUA 2020 UWMP, p. 2-6).

The WFA was formed in 1980 as a Joint Powers Authority by the cities of Chino, Chino Hills, Ontario, Upland, and the Monte Vista Water District in order to construct and operate water treatment facilities for providing supplemental potable water to the member agencies. In 1985, the City established an agreement to purchase capacity in the WFA water treatment plant; a copy of which is located in Appendix J. Then, in 1988 the WFA finished construction of the Agua de Lejos Water Treatment Plant (WTP) in Upland to treat the imported water from IEUA and MWD to meet drinking water standards.

Currently, the Agua de Lejos WTP has the capacity to treat and disinfect 81 million gallons per day (mgd). Recorded flows through the Agua de Lejos WTP have ranged from 40 to 50 mgd during the peak summer months and can be as low as 9-12 mgd during winter months (http://www.wfajpa.org/#Facilities). As documented in WFA Ordinance No. 99-07-02 (located in Appendix K), the City owns 31.4 percent of the plant capacity of the Agua de Lejos WTP. As of 2020, that proportion is equivalent to approximately 25 mgd (28,004 AFY) (AKM 2020, p. 3-2). OMUC can purchase up to 9,915 AFY (8.9 mgd) of imported supply through WFA at Tier 1 rates. Beyond that amount, OMUC could continue to purchase at Tier 2 rates.

As of FY 21/22, OMUC purchased 5,687 AF of wholesale water from the WFA (OMUC(a)). The actual and projected wholesale water supplies available to WFA through 2045 are shown in **Table 3-1**.

Table 3-1 Wholesale Water Supplies Available to WFA (AFY)

Wholesale	2015 <sup>(a)</sup> 2020 <sup>(b)</sup>		2025	2030	2040	2045			
Water	Act	cual	Projected <sup>(b)</sup>						
WFA (potable)			30,651	31,997	33,435	34,829	36,280		

Note: WFA = Water Facilities Authority; AFY = acre feet per year.

To reduce dependence on imported water supplies, OMUC joined the "Dry Year Yield Storage Program," which is described below.

#### Dry Year Yield Storage Program

The Dry Year Yield (DYY) storage program is a cooperative Conjunctive Use Program Agreement between MWD, IEUA, Chino Basin Watermaster, Three Valleys Municipal Water District, and the Chino Basin groundwater producers (Agreement No. 49960 [DYY 2014]). Under the DYY Program, MWD can store up to 100,000 AFY of water in the Chino Groundwater Basin during wet years when surplus water is available, and to reduce imported water deliveries up to 33,000 AFY in dry, drought, or emergency periods, but not to exceed the amount of water in the MWD storage account (OMUC 2020 UWMP, p. 6-18).

In 2003, the City executed an agreement with IEUA to participate in the DYY program. The DYY Agreement was amended in September 2014 to clarify storage measurement and extraction from the MWD storage account, define baseline conditions in calculations of performance targets, define procedures for variances in performance targets, revise administrative milestones, and make miscellaneous updates (refer to Appendix L for original agreement and amendments). The 2014 DYY amendments also

<sup>(</sup>a) Data for 2015 Actual from IEUA and WFA 2015 UWMP, pp. 3-9 - 3-10.

<sup>(</sup>b) Data for 2020 Actual and 2025 through 2045 Projected from WFA 2020 UWMP (p. 6-18, (Appendix F)).

provided for a minimum imported water delivery of 40,000 AFY during "call" years, establishing minimum needs for direct deliveries from MWD. As of June 30, 2020, the storage balance in the DYY account is 45,961 AF (OMUC 2020 UWMP, p. 6-18).

Participation in the DYY program obligates OMUC to reduce its use of imported water from WFA by a fixed amount, known as the "shift obligation" when MWD makes a "call" for their water stored in the Chino Basin. OMUC's shift obligation is 8,076 AFY, which is the amount OMUC purchases from WFA during a baseline year (OMUC 2020 UWMP, p. 6-33). OMUC purchases an additional 2,000 AFY from WFA that is then sold to neighboring water supplier Jurupa Community Services District (JCSD) who does not have an imported water connection.

In 2014, JCSD entered into an agreement with the City to participate in the DYY program (a copy of which is located in Appendix L). During years when MWD makes a "call" for the water in their storage account, OMUC will decrease its purchase of WFA imported water by a combined total of 10,076 AF (8,076 AF plus 2,000 AF) compared to the previous year. To meet its obligation in the DYY program during a "call" year, JCSD will deliver 2,000 AF to OMUC from the Chino Basin Desalter Authority (CDA).3

DYY funds from DWR local assistance grants were used for the construction of three OMUC groundwater wells (Wells 45, 46, and 47) and an ion-exchange facility located at John Galvin Park to treat water extracted from Wells 44 and 52. When MWD makes a "call" for its stored water, OMUC can operate these facilities to meet its shift obligation. MWD will then pay for the cost of operations and OMUC would pay MWD (through IEUA) the full-service water rate. OMUC can use the DYY facilities to meet its normal water demands during other periods, but OMUC is responsible for the well operation and maintenance costs (OMUC 2020 UWMP, p. 6-33).

<sup>&</sup>lt;sup>3</sup> Assuming JCSD's imported water baseline is 2,000 AFY (JCSD 2014).

The additional groundwater capacity provided by this program allows OMUC to increase the percentage supply used to meet peak demands and allow OMUC to be less reliant upon imported water supplies (OMUC 2020 UWMP, p. 6-33).

#### 3.2. Documenting Water Supplies

The 2020 UWMP states approximately 46 percent of OMUC's water supply comes from groundwater, 34 percent from imported water, and 20 percent of supply is from recycled water (OMUC 2020 UWMP, p. 6-37).

The recorded water supplies available to OMUC from 2000 through 2022 are provided in **Table 3-2** (next page) and the projected water supplies available to OMUC from 2025-2045 are provided in **Table 3-3**. Each water supply source is identified as a water supply entitlement, water right, or water service contract per SB 610 guidance. Appropriative rights to groundwater are discussed in Chapter 4 – Groundwater Analysis.

Remainder of Page Intentionally Left Blank

Water Supply Analysis

Table 3-2 Recorded OMUC Water Supplies (AFY)

Source	2000 <sup>(a)</sup>	2005 <sup>(b)</sup>	2010 <sup>(c)</sup>	2015 <sup>(d)</sup>	FY 19/20 <sup>(e)</sup>	FY 20/21	CY 2021 <sup>(f)</sup>	FY 21/22	CY 2022 <sup>(f)</sup>	Form of Right	Amount of Right
										Appro-	Varies
Wells	36,862	28,799	20,955	19,544	18,395	20,281	18,009	18,628	18,967	priative	(see Sec. 4)
											25 mgd
Purchased											(31.4% of
										Capacity	plant
WFA	9,258	13,406	8,923	6,413	6,513	5,851	6,830	5,687	4,235	Ownership	capacity)
										Capacity	
CDA	-	-	5,000	3,543	6,636	7,337	8,009	8,927	9,083	Ownership	8,533 AFY
										Share-	
										holder	
SAWCo	-	-	-	443	565	500	472	430	376	Entitlement	600 AFY
Subtotal											
Potable	46,120	42,205	34,878	29,943	32,109	33,969	33,320	33,672	32,660		
											Ontario's
Recycled											share of
Water											sewage
	700 <sup>(g)</sup>	-	1,547	3,859 <sup>(h)</sup>	7,812 <sup>(i)</sup>	8,557 <sup>(J)</sup>	9,109 <sup>(L)</sup>	9,593 <sup>(k)</sup>	10,066	Contract	flows.
Total											
Supply	46,820	42,205	36,425	33,802	39,921	42,526	42,429	43,264	42,727		

Notes: WFA = Water Facilities Authority; CDA = Chino Basin Desalter Authority; SAWCo = San Antonio Water Company; FY = fiscal year; AFY = acre-feet per year; mgd = million gallons per day.

- (a) Webb 2004, p. 21.
- (b) AKM 2011, pp. 3-8 and 5-12.
- (c) AKM 2011, p. 4-2.
- (d) OMUC UWMP 2016, p. 6-16.
- (e) OMUC 2020 UWMP, Table 6-8.
- (f) OMUC, 2023.
- (g) Webb 2004, p. 29.
- (h) Does not include recycled water for agriculture deliveries (3,349 AF).
- (i) The City's share of sewerage flows delivered to treatment plants in FY19/20 was approximately 12,645 AF (OMUC 2020 UWMP, p. 6-24).
- (J) The City's share of sewerage flows delivered to treatment plants in FY20/21 was approximately 12,854 AF (OMUC(b), 2022).
- (k) The City's share of sewerage flows delivered to treatment plants in FY21/22 was approximately 13,199 AF (OMUC, 2023).
- (L) The City's share of sewerage flows delivered to treatment plants in CY 2021 was approximately 12,961 AF (OMUC, 2023). CY2022 flows are unavailable at this time.

**Table 3-3** Projected OMUC Water Supplies (AFY)

Source	2025	2030	2035	2040	2045	Form of Right	Amount of Right
							Varies
Wells	20,249	22,915	24,943	31,476	31,476	Appropriative	(see Sec. 4)
Purchased							25 mgd
							(31.4% of
						Capacity	plant
WFA	11,000	13,000	15,000	17,000	17,000	ownership	capacity)
						Capacity	
CDA	8,533	8,533	8,533	8,533	8,533	Ownership	8,533 AFY
						Shareholder	
SAWCo <sup>(a)</sup>	600	600	600	600	600	entitlement	600 AFY
Subtotal							
Potable	40,382	45,048	49,076	57,609	57,609		
							Ontario's
							share of
							sewage
Recycled	12,168	13,465	14,762	16,059	16,059	Contract	flow.
Total							
Supply	52,550	58,513	63,838	73,668	73,668		-

Note: AFY = acre feet per year; FY = fiscal year; mgd = million gallons per day.

Source: OMUC 2020 UWMP, Table 6-9, p. 6-38.

OMUC anticipates increasing its total water supply by pursuing: 1) full utilization of OMUC's groundwater rights in the Chino Basin allowed under the Chino Basin Groundwater Adjudication Judgment (including increased groundwater recharge with stormwater and recycled water described in Section 4); 2) expanding use of recycled water; and 3) expanding use of desalter water (OMUC 2020 UWMP, p. 6-38).

## Water Supply Capacities

The capacity of each source of supply available to OMUC is provided in the 2020 Ontario Water Master Plan (AKM 2020), which is provided in Appendix B. The capacity of the supply system refers to the maximum production or conveyance rate based on the pumps and infrastructure. For example, the capacity of groundwater wells refers to a pumping rate based on running the pumps at full utilization, 24-hours a day, 7 days a week. Although this maximum rate of pumping is assumed in terms of comparing capacities, pumps are rarely used at more than two-thirds capacity. Knowing the

<sup>(</sup>a) According to SAWCo's 2020 UWMP, the estimated projected annual water demands for OMUC for 2025 through 2045 is 601 AFY.

system capacity is important to ensure OMUC can meet all demands imposed upon the system, specifically meeting "average day demand" and "maximum day demand." Demand can be met with multiple supply sources, storage, or a combination of both. OMUC's reservoirs are not discussed in this Assessment, however, according to the master plan reservoirs are used to regulate hourly fluctuations in demand, provide fire flow, and supplement supply during an extended outage of a source including emergency storage (AKM 2020, p. 7-3). The City's emergency storage criterion is set at one average day demand (AKM 2020, p. 10-2).

According to the 2020 Water Master Plan, OMUC is required to meet the following water supply criterion from the California Code of Regulations Related to Drinking Water: "a minimum source of supply equal of one maximum day demand of the service area" (AKM 2020, p. 10-1). Further, OMUC has set a design criterion in its 2020 Water Master Plan that "requires a source of supply equal to one average day demand (19,280 gpm) from local sources" (AKM 2020, p. 10-1). As the land uses and population change in OMUC service area, so do the average and maximum day demands. The existing (2020) maximum capacities of existing sources of supply available to OMUC are provided in **Table 3-4**.

Table 3-4 Existing (2020) Supply Capacities

Source	AFY	mgd	gpm
Existing Wells <sup>(a)</sup>	62,269	55.6	38,604
WFA at Aqua de Lejos WTP	17,259	15.4	10,700
CDA from Chino I & II Desalter	8,533	7.62	5,290
Total Existing Capacity(a)	88,061	78.62	54,594

Note: AFY = acre-feet per year; mgd = million gallons per day; gpm = gallons per minute.

Source: Table 10-2 of AKM 2020 (Appendix B). OMUC confirmed for this Assessment that as of 4/12/23, these capacities have not changed.

(a) Assuming wells operate 24 hours per day for 365 days per year.

The maximum capacities of the 'ultimate' sources of supply available to OMUC according to the City's 2020 Water Master Plan, are provided in **Table 3-5**.

Table 3-5 Ultimate Supply Capacities

Source	AFY	mgd	gpm
Existing Wells	62,269	55.6	38,604
Future Wells	48,068	42.9	29,800
Subtotal <sup>(a)</sup>	110,337	99	68,404
WFA at Aqua de Lejos WTP	17,259	15.4	10,700
CDA from Chino I & II Desalter	8,533	7.62	5,291
Total	136,129	121.52	84,395

Note: AFY = acre-feet per year; mgd = million gallons per day; gpm = gallons per minute.

Source: Table 12-2 of AKM, 2020 (Appendix B).

As described in the 2020 Ontario Water Master Plan, the combined ultimate capacity of existing and future wells is approximately 68,404 gpm (Table 3-5), which is about 192% of the future average day demand (35,716 gpm) and therefore meets the City and state supply criterion for average day demand coming from local sources (p. 12-1). OMUC confirmed for this Assessment that the capacities shown in Tables 3-4 and 3-5 have not changed since the 2020 Water Master Plan.

In addition, the ultimate supply capacity is equivalent to 84,395 gpm, which is about 154% of the City's future maximum day demand (54,778 gpm); therefore, the City is capable of providing the full projected maximum day demand (AKM 2020, p. 12-1). However, under ultimate conditions the supply capacity will require additional future wells, as shown in Table 3-5 to meet the water supply criterion for maximum day demand.

### 3.3. Descriptions of All Water Supply Projects

### City Well Production

OMUC currently owns 17 active groundwater wells in the Chino Basin (AKM 2020, p. 6-1). The Chino Basin is one of the largest groundwater basins in southern California,

<sup>(</sup>a) Assuming wells operate 24 hours per day for 365 days per year.

with an estimated 5 million AF,<sup>4</sup> with another 1 million AF in additional storage capacity. OMUC is planning future wells in the 925 Pressure Zone serving Ontario Ranch with a combined additional supply capacity of 29,800 gpm (48,068 AFY) (Table 3-5) (AKM 2020, p. 12-1).

During FY 21/22, OMUC produced 14,390.0 AF from the Chino Basin (CBWM 2022, p. 9.1). OMUC's existing (2020) well capacity is approximately 62,269 AFY (Table 3-4).<sup>5</sup> The recorded extractions from OMUC wells between 2016 and 2022 are shown in **Table 3-6.** 

Table 3-6 Recorded Groundwater Production, 2016-2022 (AFY)

Supply	2016	2017	2018	2019	2020	2021 <sup>(a)</sup>	2022 <sup>(b)</sup>
City wells in Chino Basin	22,751	24,672	26,109	19,604	18,395	17,171.1	14,390.0

Note: AFY = acre feet per year. Data shown are Fiscal Years.

Source (2016-2020): OMUC 2020 UWMP, p. 6-19, Table 6-1 (Appendix A).

As of 2020, approximately 46 percent of OMUC water supply came from groundwater pumped by OMUC wells in the Chino Basin. OMUC strives to maximize local water supplies and minimize the need for imported water from other regions (OMUC 2020 UWMP, p. 1-5). A thorough description of the City's groundwater rights pursuant to SB 610 guidance is provided in Section 4 – Groundwater Analysis.

# Chino Basin Desalter Authority (CDA) Groundwater Production

OMUC is a member of the CDA, a joint exercise of powers agency created on September 25, 2001, along with JCSD, Santa Ana River Water Company, IEUA and the

<sup>(</sup>a) CBWM 2021, p. 9.1.

<sup>(</sup>b) CBWM 2022, p. 9.1

<sup>&</sup>lt;sup>4</sup> The 2020 Safe Yield Recalculation Final Report (May 15, 2020) indicates the estimated total volume of water in storage was 12.6 million AF in July 2018 (WEI 2020, p. 6-15).

<sup>&</sup>lt;sup>5</sup> Assuming wells operate 24 hours per day for 365 days per year.

cities of Chino, Chino Hills, and Norco. Western Municipal Water District joined CDA on April 2, 2009. The goals of the CDA are:

- Achieve hydraulic control of the Chino Basin to prevent contaminated Chino Basin groundwater from entering Santa Ana River;
- Remove contamination (primarily nitrates, as well as TCE, PCE, and TCP) from groundwater in the southern portion of the Chino Basin; and
- Deliver the treated water to member agencies to offset the need for imported water.

CDA provides high-quality drinking water to CDA members through "take or pay" contracts. CDA operates 30 wells and two desalters (salt removers) that treated approximately 35,003 AF of Chino Basin groundwater in 2020 (CDA 2020 UWMP, p. 6-27). In the future, "CDA will pump up to 40,000 AFY of contaminated groundwater from the Chino Basin for water quality management purposes, groundwater cleanup, and hydraulic control required by the Santa Ana Regional Water Quality Control Board. CDA will provide up to 35,200 AFY of treated water to its member agencies" (CDA 2020 UWMP, p. 6-27). Capacity ownership by member agencies is a percentage based on the CDA capacity, of which 40,000 AFY correlates to 8,533 AFY for Ontario; therefore, when CDA's capacity increases (or decreases), OMUC can purchase more (or less) than 8,533 AFY.

The Chino I Desalter, located at 6905 Kimball Avenue in Chino, was completed in 2000 and expanded in August 2005 to its current rated capacity of 14.2 mgd (CDA 2020 UWMP p. 6-8). However, the Chino I Desalter cannot provide this rated capacity due to the high total dissolved solids (TDS) in the raw groundwater supply. The Chino II Desalter was completed in 2006 and is located at 11202 Harrel Street in the City of Jurupa Valley. The current rated capacity of Chino II Desalter is 33 mgd (CDA 2020 UWMP, p. 6-8).

Although Chino Desalter I capacity will not be increased, additional raw water capacity is provided by five new CDA wells in the Chino Creek Well Field. All five wells have been drilled and equipped.

In FY 21/22, OMUC purchased approximately 8,927 AF from CDA (Table 3-2). As shown in Table 3-3, the water supply from CDA to OMUC is projected to stay at the City's current capacity ownership amount of 8,533 AFY. The City's capacity rights to CDA are described in Section 4 – Groundwater Analysis.

## Inland Empire Utilities Agency (IEUA) Recycled Water Supply

OMUC purchases recycled water supplies from IEUA. IEUA treats the City's wastewater at its four regional wastewater reclamation plants. IEUA provides wastewater treatment services to seven Contracting Agencies, including the City of Ontario. OMUC has been using recycled water produced by IEUA since 1972. Currently, recycled water is used in the City for agricultural irrigation, landscape irrigation, golf course irrigation, and industrial purposes.

"Pursuant to the Chino Basin Regional Sewage Service Contract, each Contracting Agency has the right of first purchase of their Base Entitlement. Base Entitlement is defined as the total quantity of sewage delivered into the Regional Sewerage System by the Contracting Agency less normal processing losses resulting from the treatment of sewage" (OMUC 2020 UWMP, p. 6-21). In FY 19/20, this amount was 12,645 AF (OMUC 2020 UWMP, p. 6-24), which increased in FY 20/21 to 12,854 AF (OMUC(a)) and increased again in FY 21/22 to 13,199 AF (OMUC, 2023). OMUC's utilization of the recycled water available to them has increased from roughly 62 percent in FY 19/20 to 73 percent in FY 21/22 (Table 3-2). Recorded and projected supplies of recycled water available to OMUC are listed in **Table 3-7**.

Water Supply Analysis

Table 3-7 Recorded and Future Recycled Water Supply (AFY)

Beneficial Use Type	2020	2025	2030	2035	2040	2045
Agricultural irrigation	2,905	1,704	1,136	568	0	0
Landscape irrigation	3,290	7,088	8,612	10,136	11,659	11,659
Golf course irrigation	631	660	680	700	720	720
Industrial use	986	2,716	3,037	3,358	3,680	3,680
Total	7,812	12,168	13,465	14,762	16,059	16,059

Note: AFY = acre feet per year

Source: OMUC 2020 UWMP, p. 6-28 (Appendix A). Ontario reports in Fiscal Years. Buildout estimated for 2040.

Over the next 20 years, landscape irrigation is projected to have the greatest increase in demand for recycled water followed by industrial use within the OMUC service area. Agricultural properties are expected to convert to more urban land uses, while supplies to golf courses are expected to remain relatively stable. (OMUC 2020 UWMP, p. 6-28).

IEUA has prepared recycled water studies, plans, and strategy documents to bring a regional recycled water delivery system to fruition. OMUC updated their Recycled Water Master Plan in 2020 (located in Appendix C) to fully coordinate with IEUA's recycled water planning efforts.

# San Antonio Water Company (SAWCo) Potable Water Supply

SAWCo is a mutual water company and corporation located in Upland. SAWCo has provided water service to its active shareholders for over 135 years. Although SAWCo does not technically meet the threshold as a retailer or wholesale water agency that needs to prepare an UWMP, they have done so nonetheless in 2020.

SAWCo supplies water based on entitlement only, which is based on the number of shares held. The number of shares is finite and considered a commodity that can be divided or sold. The "entire water of the company" and the current entitlement for

2020 is equivalent to 12,570 AFY, which distributed among the 6,178 shares. The volume per share is subject to change (OMUC 2020 UWMP, p. 6-8).

The City owns 295 shares of SAWCo, which equates to a current entitlement of 600 AFY of potable water to OMUC (OMUC 2020 UWMP, p. 6-8). In FY 21/22, OMUC received an actual volume of 430 AF (Table 3-2). OMUC has forecasted that future available supplies will be 600 AFY from 2025 to 2045 (Table 3-3). The City receives water from SAWCo indirectly through a connection made in 2015 from SAWCo to the WFA.

SAWCo water supplies are a mixture of potable and non-potable water from San Antonio Creek, the San Antonio Tunnel and three groundwater basins: Chino Basin, Cucamonga Basin and Six Basins (OMUC 2020 UWMP, p. 6-9). No new sources of supply are anticipated to be developed by SAWCo over the planning horizon. Actual supply available to SAWCo in 2020 totaled 2,584 AF of potable supply and 13,762 AF of non-potable supply. In their 2020 UWMP, SAWCo estimates for 2025 and 2030 that total reasonably available supplies will be 15,260 AFY (SAWCo 2020 UWMP, p. 5-10).

In terms of future reliability, SAWCo has stated the following in its 2020 UWMP (p. 6-4): "SAWCo expects to meet demands under all water year scenarios with existing supply sources." In addition, SAWCo has future transfer and exchange projects planned to mutually benefit certain shareholders during an emergency, including OMUC. SAWCo has completed projects in 2022 to increase storage and capture all raw water released through the Frankish Tunnel (SAWCo 2020 UWMP, p. 5-7).

# 3.4 Documenting Normal Year Water Supply and Demand

OMUC has assumed in its 2020 UWMP that customer water demand and available water supply are equal during "normal" precipitation years. The normal year water supplies available to OMUC, as well as the normal year water demand projections are compared in **Table 3-8**, which are based on the City's 2020 Water Use Target of 196 GPCD for potable water demands (OMUC 2020 UWMP, p. 7-9). OMUC has estimated

that sufficient supply will be available during any normal year occurring between 2025 and 2045.

Table 3-8 OMUC Projected Normal Year Supply and Demand (AFY)

	2025	2030	2035	2040	2045
Supply	52,550	58,513	63,838	73,668	73,668
Demand	52,550	58,513	63,838	73,668	73,668
Difference	0	0	0	0	0

Note: AFY = acre feet per year

From OMUC 2020 UWMP, p. 7-10 (Appendix A).

## 3.5 Documenting Dry Year Water Supply and Demand

The following assumptions are made in OMUC's 2020 UWMP to estimate future water supplies and demands during a single dry year:

- The ratio of total water supplies (including potable and recycled water supplies) available to the City during a historical normal year in FY 19/20 (39,921 AF) and during a historical single dry year in FY 17/18 (43,346 AF) were used to estimate the City's projected water demands during single dry years (p. 7-9).
- Water losses have been included in the potable water demands as 7 percent of the annual demand.

OMUC has determined that the water demands during single dry years over the next 25 years will be met, as shown in **Table 3-9**.

Water Supply Analysis

Table 3-9 OMUC Projected Single Dry Year Supply and Demand (AFY)

	2025	2030	2035	2040	2045
Supply	57,058	63,534	68,847	79,989	79,989
Demand	57,058	63,534	68,847	79,989	79,989
Difference	0	0	0	0	0

Note: AFY = acre feet per year

From OMUC 2020 UWMP, p. 7-10 (Appendix A).

# 3.6 Documenting Multiple Dry Year Supply and Demand

OMUC has projected that the City can meet water demands during future five consecutive year drought periods, as shown in **Table 3-10** (next page).

Remainder of Page Intentionally Left Blank

Table 3-10 OMUC Projected Multiple Dry Year Supply and Demand (AFY)

		2025	2030	2035	2040	2045
	Supply	56,080	62,445	67,667	78,618	78,618
First Year	Demand	56,080	62,445	67,667	78,618	78,618
	Difference	0	0	0	0	0
	Supply	56,248	62,632	67,870	78,853	78,853
Second Year	Demand	56,248	62,632	67,870	78,853	78,853
	Difference	0	0	0	0	0
	Supply	59,493	66,246	71,786	83,403	83,403
Third Year	Demand	59,493	66,246	71,786	83,403	83,403
	Difference	0	0	0	0	0
	Supply	54,268	60,428	65,481	76,078	76,078
Fourth Year	Demand	54,268	60,428	65,481	76,078	76,078
	Difference	0	0	0	0	0
	Supply	47,436	52,820	57,237	66,500	66,500
Fifth Year	Demand	47,436	52,820	57,237	66,500	66,500
	Difference	0	0	0	0	0

Note: AFY = acre-feet per year

From OMUC 2020 UWMP, p. 7-11, Table 7-4 (Appendix A).

## 3.7 Comparison of Available Water Supply and Demand

As described in Section 2, the annual potable water demand for the proposed Project is estimated at 205 AFY and the recycled water demand for the Project is 135 AFY (Table 2-5). In comparison, the potable and recycled water demands estimated for the previously planned land uses of the same area are 365 AFY and 94 AFY, respectively (Table 2-4). The proposed Project's decrease in potable water demand of 160 AFY and increase in recycled water demand of 41 AFY for an overall net decrease in total water

demand (potable plus recycled) of 119 AFY as compared to the previous land uses indicates the Project's water demand was accounted for in the most recent UWMP.

As shown in Table 3-3 and Table 3-9, the future water supplies available to OMUC are projected to meet the projected water demands for the service area. Further, the future water demands in the 2020 UWMP did account for a potable water demand from the Project site and because of the change in land use designations being proposed by the Project, the water demand of the Project is less than the water demand accounted for in the 2020 UWMP projections.

As of 2020, OMUC can purchase up to 9,915 AFY (8.9 mgd) of imported supply through WFA at Tier 1 rates. Beyond that amount, OMUC could continue to purchase at Tier 2 rates (ultimate capacity for WFA supply is 15.4 mgd [Table 3-5]). In 2020, OMUC purchased about 6,513 AF from the WFA plant (Agua de Lejos WTP), which is well within their conveyance capacity of 15.4 mgd and within their rights of approximately 25 mgd. There is ample availability for OMUC to purchase additional imported water from the WFA that is within their rights to meet the needs of the proposed Project.

In regard to future agricultural water needs, agricultural properties within the OMUC service area are expected to convert to urban land uses, which is consistent with the City's General Plan Land Use Plan. Many agricultural operations in the City are on private wells and/or use recycled water. As shown in Table 3-7, recycled water deliveries for agricultural irrigation are projected to decrease to zero in less than 20 years. In regard to future industrial water needs, industrial land uses (which may include some manufacturing uses) are the third most common type in the City (Table 3-7) and they are planned by the City General Plan to increase (Table 2-3).

Table 3-9 and Table 3-10 show that OMUC projects water supplies during single-dry and multiple-dry years in volumes sufficient enough to meet the demand of the service area over the next 20 years. Section 4 will describe the supply available to OMUC through rights held to Chino Basin groundwater that are greater than the amount

Water Supply Analysis

currently extracted. OMUC can also bank water and pump in excess of their rights in the Chino Basin with payment of a replenishment fee.

Section 4 will discuss the City's water rights in light of this water supply and capacity analysis.

Remainder of this page intentionally left blank

Water Supply Analysis

This Page Intentionally Left Blank

### **SECTION 4 - GROUNDWATER ANALYSIS**

SB 610 requires specific groundwater information to be included in the WSA if groundwater will be a source of water for the proposed project. As discussed in Section 3, groundwater is one of the sources of supply for OMUC and therefore part of the water supply for the proposed Project.

#### Law

### CWC Section 10910:

- (f) If a water supply for a proposed project includes groundwater, the following additional information shall be included in the water supply assessment:
- (1) A review of any information contained in the urban water management plan relevant to the identified water supply for the proposed project.
- (2)(A) A description of any groundwater basin or basins from which the proposed project will be supplied.
- (B) For those basins for which a court or the board has adjudicated the rights to pump groundwater, a copy of the order or decree adopted by the court or the board and a description of the amount of groundwater in the public water system, or the city or county if either is required to comply with this part pursuant to subdivision (b), has the legal right to pump under the order or decree.
- (C) For a basin that has not been adjudicated that is a basin designated as a highor medium- priority pursuant to Section 10722.4, information regarding the following: (i) Whether the department has identified the basin as being subject to critical conditions of overdraft pursuant to Section 12924. (ii) If a groundwater sustainability agency has adopted a groundwater sustainability plan or has an approved alternative, a copy of that alternative or plan.

- (D) For a basin that has not been adjudicated that is a basin designated as low- or very low priority pursuant to Section 10722.4, information as to whether the department has identified the basin or basins as overdrafted or has projected that the basin will become overdrafted if present management conditions continue, in the most current bulletin of the department that characterizes the condition of the groundwater basin, and a detailed description by the public water system, or the city or county if either is required to comply with this part pursuant to subdivision (b), of the efforts being undertaken in the basin or basins to eliminate the long-term overdraft condition.
- (3) A detailed description and analysis of the amount and location of groundwater pumped by the public water system, or the city or county if either is required to comply with this part pursuant to subdivision (b), for the past five years from any groundwater basin from which the proposed project will be supplied. The description and analysis shall be based on information that is reasonably available, including, but not limited to, historic use records.
- (4) A detailed description and analysis of the amount and location of groundwater that is projected to be pumped by the public water system, or the city or county if either is required to comply with this part pursuant to subdivision (b), from any basin from which the proposed project will be supplied. The description and analysis shall be based on information that is reasonably available, including, but not limited to, historic use records.
- (5) An analysis of the sufficiency of the groundwater from the basin or basins from which the proposed project will be supplied to meet the projected water demand associated with the proposed project. A water supply assessment shall not be required to include the information required by this paragraph if the public water system determines, as part of the review required by paragraph (1), that the sufficiency of groundwater necessary to meet the initial and projected water

demand associated with the project was addressed in the description and analysis required by subparagraph D, paragraph (4) of subdivision (b) of Section 10631.

## 4.1 Review of Urban Water Management Plan (CWC Section 10910(f)(1))

The City's 2020 UWMP, prepared by AKM on behalf of the City of Ontario (OMUC) was adopted by City Council Resolution 2021-036 and 2021-037 on June 1, 2021 (located in Appendix A). The UWMP includes information relevant to the identified water supply for the proposed Project and is incorporated herein. Relevant information includes: 1) current and projected water demands (*Water Use Characterization*) through year 2045; 2) a description of the Chino Groundwater Basin (*Water Supply Characterization*); 3) the reliability of the water supply, projected supply and demand comparisons, and water shortage plans (*Water Service Reliability and Drought Risk Assessment and Water Shortage Contingency Plan*); and 4) water demand management efforts (*Demand Management Measures*).<sup>6</sup> The ultimate water demand projections of the 2020 UWMP are based on the findings of the City's 2020 Water Master Plan (AKM 2020) and 2020 Recycled Water Master Plan (Stantec 2020).

## 4.2 Groundwater Basin Descriptions (CWC Section 10910(f)(2))

The Chino Groundwater Basin is the direct source of groundwater for OMUC. Although water supplied to OMUC from SAWCo may include a combination of groundwater from other basins (i.e., San Antonio Tunnel, Cucamonga Basin, and Six Basins), the amount is minimal, and the basins are described in the 2020 SAWCo UWMP (located in Appendix H).

# Chino Groundwater Basin Description

The Chino Basin covers approximately 240 square miles in the upper Santa Ana River Watershed, and underlies parts of Los Angeles, San Bernardino, and Riverside Counties. The state Department of Water Resources (DWR) identifies the Chino Basin as Basin No. 8-002.01, which is a sub-basin of the Upper Santa Ana Valley (Bulletin

<sup>&</sup>lt;sup>6</sup> Words and phrases italicized in parentheses are in reference to chapters so titled in the 2015 UWMP.

118).<sup>7</sup> It is estimated the Chino Basin has approximately 5 million AF of water in storage, and an estimated 1 million AF of additional unused storage capacity.<sup>8</sup> While still considered a single basin for hydrologic purposes, the Chino Basin is divided into five management zones by the California Regional Water Quality Control Board, Santa Ana Region based on similar hydrologic conditions (**Figure 7**). Geographically speaking, the City is located in the approximate center of the Chino Basin. DWR Bulletin 118 (2016 update, p. 1) describes the Chino Basin as follows:

The subbasin [Chino Basin] is bound on the northwest by the San Jose fault, on the north by the Cucamonga fault and impermeable rocks of the San Gabriel Mountains, and on the east by the Rialto-Colton fault. The basin is bound on the southeast by the Jurupa Mountains, Pedley Hills, La Sierra Hills, and the approximate location of the Santa Ana River. The Chino fault and impermeable rocks of the Chino Hills and Puente Hills bound the southwest side of the basin. In some areas, the basin boundary coincides with the Chino Basin (1978) groundwater adjudication boundary.

<sup>&</sup>lt;sup>7</sup> DWR collects, summarizes, and evaluates groundwater data in the "Bulletin 118" series, which present the results of basin evaluations and defines the boundaries of California's 515 alluvial groundwater basins. An update was provided in 2016. In Bulletin 118, DWR identifies each basin and sub-basin with a number code.

<sup>&</sup>lt;sup>8</sup> The 2020 Safe Yield Recalculation Final Report (May 15, 2020) indicates the estimated total volume of water in storage was 12.6 million AF in July 2018 (WEI 2020, p. 6-15).

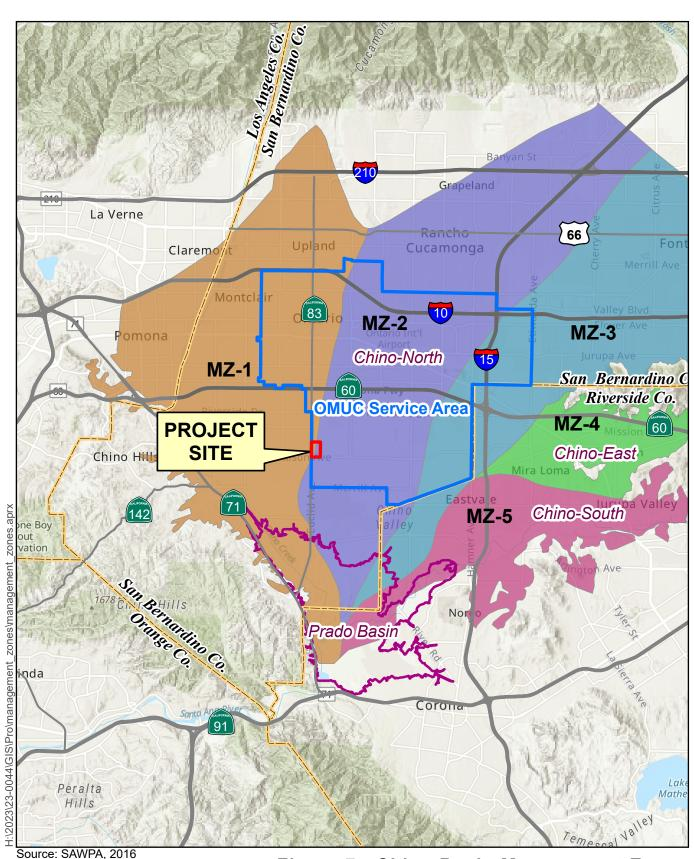


Figure 7 - Chino Basin Management Zones

Euclid Mixed Use Specific Plan Water Supply Assessment





The Chino Basin is an adjudicated basin and has been extensively studied by the court-appointed Chino Basin Watermaster (CBWM), with reports available at <a href="https://www.cbwm.org">www.cbwm.org</a>. The following is an excerpt that describes the Chino Basin geology from the Chino Basin Watermaster's management plan called the "Optimum Basin Management Program" or "OBMP" (1999, p. 2-2):

Chino Basin was formed when eroded sediments from the San Gabriel Mountains, the Chino Hills, Puente Hills, and the San Bernardino Mountains filled a structural depression...The bottom of the Basin – the effective base of the freshwater aquifer – consists of impermeable sedimentary and igneous rocks. The base of the aquifer is overlain by older alluvium of the Pleistocene period followed by younger alluvium of the Holocene period.

The younger alluvium varies in thickness from over 100 feet near the mountains to a just few feet, south of Interstate 10 and generally covers most of the north half of the Basin in undisturbed areas. The younger alluvium is not saturated and thus does not yield water directly to wells. Water percolates readily in the younger alluvium and most of the large spreading basins are located in the younger alluvium.

The older alluvium varies in thickness from about 200 feet thick near the southwestern end of the Basin to over 1,100 feet thick southwest of Fontana, and averages about 500 feet throughout the Basin.

## Legal Right to Pump from the Chino Basin

Water rights to the Chino Basin were adjudicated by the Superior Court of the State of California for the County of San Bernardino in 1978 (a copy of the Judgment and amendments thereto are provided in Appendix M). The court's Judgment declared the Safe Yield of the Chino Basin at 140,000 acre-feet per year (AFY).<sup>9</sup> Withdrawal in

<sup>&</sup>lt;sup>9</sup> Judgment (1978) defines Safe Yield as, "The long-term average annual quantity of groundwater (excluding replenishment or stored water but including return flow to the Basin from use of replenishment or stored water), which can be produced from the basin under cultural conditions of a particular year without causing an undesirable result."

excess of Safe Yield is termed Overdraft. The Chino Basin Watermaster may determine that the Operating Safe Yield (OSY) can be higher from year-to-year depending on factors including favorable precipitation and management efforts that maximize the beneficial use of the groundwater Basin. The Chino Basin Watermaster has undertaken a safe yield redetermination. In July 2020, the court ordered that the safe yield be reduced by 3% and reset to 131,000 AFY for the period of July 1, 2020, to June 30, 2030. The court previously reset the safe yield from its initial 140,000 AFY to 135,000 AFY in 2017 for the period of 2010 to 2020.

The Chino Basin Watermaster is comprised of three stakeholder groups (or "pools"): Overlying Agricultural Pool Committee (representing dairymen, farmers, and the State of California); the Overlying Non-Agricultural Pool Committee (representing businesses and industries); and the Appropriative Pool Committee (representing local cities, public water districts and private water companies). The Chino Basin Watermaster carries out the provisions of the Judgment including monitoring of the Chino Basin and files an annual report on pumping and replenishment.

The City is a member of both the Overlying Non-Agricultural Pool and the Appropriative Pool. The Judgment allocates a portion of the Safe Yield to the Overlying Non-Agricultural Pool and a portion of the OSY to the Appropriative Pool. Pursuant to the Judgment, the City has appropriative rights to 20.742 percent of the OSY allocated to the Appropriative Pool (CBWM 2022, p. 10.1). The City has gained 53.338 percent of the Safe Yield assigned to the Overlying Non-Agricultural Pool (CBWM 2022, p. 4.1). The assigned share of the Safe Yield and OSY change depending on the Safe Yield set by the court.

The Judgment allocates the Safe Yield of the Chino Basin according to the three pools as described above (Appendix M, Paragraph 13). The members of each pool are then enjoined from producing water from the Chino Basin in excess of such allocated

<sup>&</sup>lt;sup>10</sup> Judgment (1978) defines Operating Safe Yield (OSY) as, "The annual amount of groundwater which Watermaster shall determine, pursuant to criteria specified in Exhibit "I", can be produced from Chino Basin by the Appropriative Pool parties free of replenishment obligation under the physical solution herein."

amount "except pursuant to the provisions of the Physical Solution" (Appendix M, Paragraph 13(a)-(c)).

The Physical Solution of the Judgment is described in broad terms by Paragraphs 39 through 57 of the Judgment. Paragraph 45 provides the Chino Basin Watermaster with the authority to levy and collect assessments for the purchase of water necessary to balance the production by any party in excess of that party's allocated share of Safe Yield of the Chino Basin. Paragraphs 49 and 50 then describe the sources of water which are authorized to function as sources of replenishment water and methods by which water can be replenished to the Chino Basin. Exhibit H, Paragraph 7, of the Judgment describes the way in which costs for replenishment water will spread among the members of the Appropriative Pool.

The afore-cited paragraphs of the Judgment evince a clear expectation that parties, including the City/OMUC, would produce water in excess of their adjudicated production rights. The injunction in Paragraph 13 of the Judgment should thus be interpreted to mean that parties are enjoined from producing water in excess of their adjudicated rights except to the extent that they will pay a replenishment assessment.

The ability to produce water from the Chino Basin is accordingly not a matter of availability, as contemplated and sanctioned by the Judgment for the reasons discussed above, but rather a matter of cost. Water produced in excess of production rights will cost more than water produced within a party's production rights. Thus, the quantity and reliability of groundwater supplies under the Judgment for purposes of this Assessment is a matter of cost of the water produced from the Chino Basin rather than limitations on production which may otherwise operate to reduce the sufficiency of the groundwater supply.

In addition to the water supplies described in Section 3, OMUC has rights to groundwater held in the Chino Basin as described below (from Chino Basin Watermaster's (CBWM) *Approved 2022/2023 Assessment Package for Production year 2021/2022*, dated Nov. 17, 2022) and in **Table 4-1**:

- Appropriative Right. The City has appropriative rights to 20.742 percent of the OSY allocated to the Appropriative Pool. As of FY 21/22, the OSY is 40,834 AF; therefore, the City's assigned share is 8,469.8 AF (CBWM 2022, p. 10.1). To supplement the 2017 decrease in safe yield, the City currently receives an additional 1,866.8 AFY transferred from unproduced Agricultural Pool rights ("Safe Yield Reduction") (CBWM 2022, p. 16.1).
- Overlying Non-Agricultural Right. The City has purchased and has rights to 53.338 percent of the Safe Yield assigned to the Overlying Non-Agricultural Pool. The Safe Yield is 7,350.3 AF and as of FY 21/22, the City's assigned share is 3,920.6 AF (CBWM 2022, p. 4.1).
- Land Use Conversions. The City gains rights to additional Chino Basin groundwater as a result of land use conversions from agricultural to non-agricultural uses. This is expected to increase from development of Ontario Ranch; the total of which is adjusted annually by the Watermaster. As of FY 21/22, the City received 5,575.3 AF from land use conversions (CBWM 2022, p. 15.1).
- Annual Early Transfers. The Chino Basin Watermaster can approve an "Early Transfer" of water to the Appropriative Pool equal to the quantity of water not produced by the Overlying Agricultural Pool that is remaining after all land use conversions are satisfied, pursuant to the Peace Agreement. The Early Transfer Water is annually allocated among the Appropriative Pool members in accordance with their pro-rata share of the initial Safe Yield. For the City, this is 20.742 percent of the "early transfer" water that the Watermaster may transfer

<sup>&</sup>lt;sup>11</sup> In 2007, the parties to the Chino Basin Judgement approved the "Peace Agreement" which is a set of measures proposed by Chino Basin Watermaster to supplement the OBMP Implementation Plan. Focus for the measures were placed on achieving hydraulic control (reduction of groundwater discharge from the Chino North Management Zone to the Santa Ana River). To achieve hydraulic control, re-operation (controlled overdraft) of the groundwater basin is proposed. Strategically placed wells would be constructed in the basin and the groundwater would be pumped to the Desalter to improve the long-term reliability of the basin.

from the Overlying Agricultural Pool (OMUC 2020 UWMP, p. 6-10). The amount available for transfer changes from year to year but is projected to increase. In FY 21/22, the City received 4,065.0 AF as its share of Early Transfer (CBWM 2022, p. 16.1).

- Groundwater Recharge Credits. The City is entitled to water rights due to groundwater recharge with stormwater and recycled water in the Chino Basin. The credited amount is based on the volume recharged and therefore varies annually but is projected to increase over time. In FY 2018/2019, 2,544 AF of recycled water was recharged for the City. In FY 19/20 and FY 20/21, no recharge was credited to the City; however, in FY 21/22, 6400.7 AF of recycled water was credited to the City and included as part of the City's local supplemental storage account (OMUC 2020 UWMP, p. 6-11; CBWM 2022, p. 12.1).
- Fontana Recycled Water Rights. The City has a long-term contract to purchase up to 3,000 AFY of recharged recycled water rights from the City of Fontana (a copy of which is in Appendix N). The City of Fontana does not operate a water system. The amount purchased by OMUC each year will vary. In FY 2018/2019, the City purchased 2,157 AF of Fontana's recycled water entitlement. In FY 19/20 and FY 20/21 no recharged water rights were purchased (OMUC 2020 UWMP p. 6-12; CBWM 2021, p. 12.1). However, in FY 21/22, the City purchased 3,000 from City of Fontana and 327.3 AF of recycled water entitlement from the City of Montclair, which are included in the 6400.7 AF in the local supplemental account (OMUC, 2023).
- Groundwater Storage Accounts. The City has rights to store water in the
  Chino Basin (Appropriative and Overlying Non-Agricultural) and has been
  increasing its various storage accounts in recent years. The City holds water in
  both local storage accounts and supplemental accounts. Local storage
  accounts hold un-pumped OSY groundwater rights and stormwater that has

been recharged into the Chino Basin. Supplemental accounts hold both imported water and recycled water that has been recharged into the Chino Basin. As of June 30, 2022, the City has 108,912 AF (47,726.5 + 61,185.5) in storage pursuant to Appropriative rights (CBWM 2022, pp. 11.1, 12.1).

**Table 4-1 Ontario Groundwater Rights Summary** 

Right	Current FY 2021-2022 (AF)	Future (AFY)	Notes
Carryover Beginning Balance	8,469.8	Varies	Varies annually.
Assigned Share of OSY <sup>a</sup>	8,469.8 (20.742% of OSY)	8,470 (20.742% of OSY)	OSY determined by Watermaster.
Safe Yield Reduction	1,866.8	Varies	Part of New Ag Pool Reallocation.
Land Use Conversions	5,575.3	16,602	Varies annually. Part of New Ag Pool Reallocation.
Annual Early Transfer	4,065.0	20.742% of Early Transfer	Subject to change. Part of New Ag Pool Reallocation.
Annual Production Right for Appropriative Pool Subtotal (AFY)	28,446.7	±37,672	
Annual Production Right for Overlying Non- Agricultural Pool (AFY)	3,767.3	At least 3,920.6 (53.338% of SY)	Actual Fiscal Year Production was 1,370.8 AF.
SAWCo (AFY) <sup>(a)</sup>	430 (295 shares)	At least 600	Entitlement. Volume per share subject to change.
Groundwater Storage	47,726.5 (Excess Carry Over Account)	Varies (Excess Carry Over Account)	Dependent on annual availability of un-pumped
Accounts	61,185.5 (Local Supplemental Account)	Varies (Local Supplemental Account)	OSY water, stormwater, imported water, and recharged recycled water.
Total Storage (AF)	108,912	±85,000	

Note: AF = acre-feet; AFY = acre-feet per year; OSY = operating safe yield; SY = safe yield. (a) OMUC 2020 UWMP, p. 6-8.

Source: Chino Basin Watermaster Approved 2022/2023 Assessment Package for Production Year 2021/2022, dated Nov. 17, 2022, pp. 4.1, 10.1,11.1, 15.1, 16.1, 20.1, 21.1 [CBWM 2022].

## 4.3. Recorded Use of Groundwater by City of Ontario (CWC Section 10910 (f)(3))

The City's groundwater supply currently comes from 17 active groundwater wells located throughout the OMUC service area within the Chino Basin. As of FY 21/22, 14,390.0 AF was produced which is a decrease from the prior two years (CBWM, p. 8.1). The recorded groundwater production has generally decreased from 36,842 AFY in 2000, as shown in **Chart 4-1.** 

Chart 4-1 - Annual OMUC Groundwater Production, 2000 - 2022, (AFY)

(Sources: 2000-2009 from the *2012 Ontario Water Master Plan*; 2010 from *OMUC 2010 UWMP*; 2011-2020 from *OMUC 2020 UWMP*, p. 6-3; 2021 from CBWM 2021, p. 8.1; 2022 from CBWM 2022, p. 8.1.)

# 4.4. Projected Use of Groundwater by the City of Ontario (CWC Section 10910(f)(4))

The proposed Project will receive water from a combination of the City's supply sources including groundwater wells, imported water from WFA, treated groundwater from CDA, and recycled water from IEUA.

Projected groundwater use by OMUC will continue as noted in Table 3-3. The use of groundwater will continue to be dependent upon the cost of extracting, treating, and

transporting the water to customers. Groundwater from the Chino Basin will be utilized by OMUC either directly by pumping into its distribution system or by treating the groundwater (Wells 44 and 52) at the John Galvin Ion Exchange Plant and then pumping the treated groundwater into the City distribution system. The current and ultimate production capacity of OMUC wells is sufficient to meet current and ultimate demand (Table 3-4).

As shown in Table 4-1, the amount of water that OMUC expects to withdraw from the Chino Basin is well within appropriate right pursuant to the Chino Basin Adjudication of 1978 (Appendix M). In addition to its well production, OMUC will also purchase treated Chino Basin groundwater from CDA. OMUC has 1,500 AFY capacity rights in the Chino I Desalter and 7,033 AFY capacity rights in the Chino II Desalter. Projected use of groundwater via CDA is projected to remain at 8,533 AFY (OMUC 2020 UWMP, p. 6-6).

## 4.5. Sufficiency of Groundwater Basin (CWC Section 10910(f)(5))

The City's legal right to pump water in an amount necessary to meet all demands as sanctioned and protected by the Judgment as discussed above, is buttressed by several programs and projects directed at ensuring the sufficiency of groundwater supplies from the Chino Basin, particularly during dry years. An adjudicated water right has perhaps the most substantial indicia of reliability of any water right that currently exists in California. An adjudicated right is based upon long-term studies whose purpose it is to protect the long-term functionality of the water source. These rights are coordinated in an established and binding manner with all the other users of the Chino Basin and are overseen by Chino Basin Watermaster which has the authority to mandate and proscribe activities whose purpose is to protect the water source and maximize its long-term beneficial use.

All Chino Basin Watermaster processes are governed by Rules and Regulations and receive active oversight from the Court which, as noted above, retains continuing jurisdiction over the administration of the Judgment. Consequently, the sufficiency of

the groundwater is not only directed by rigorous Chino Basin Watermaster management processes but validated and ensured by continuing Court oversight.

The OBMP for the Chino Basin has guided the Chino Basin Watermaster's activities since its adoption in 1998. Chino Basin Watermaster-led basin management activities to ensure the maximization of safe yield and OSY of the Chino Basin include objectives, projects, and programs identified in the Peace Agreement and the OBMP. Progress is reported in annual reports, biennial, and triennial reports. The key programs include:

- 1) a comprehensive monitoring program.
- 2) a comprehensive recharge program.
- 3) development and implementation of a water supply plan for impaired areas of the Chino Basin.
- development and implementation of a comprehensive groundwater management plan for Management Zone 1.
- 5) development and implementation of a regional supplemental water program.
- 6) development and implementation of cooperative programs with the California Regional Water Quality Control Board – Santa Ana Region and other agencies to improve Basin management.
- 7) development and implementation of a salt management program.
- 8) development and implementation of a groundwater storage program; and
- 9) development and implementation of storage and recovery programs.

As stated, the referenced elements of the OBMP collectively comprise a comprehensive regimen directed to ensuring and maximizing the long-term beneficial use of water in the Chino Basin. In particular, and specific to the location of current and future groundwater production facilities upon which the City relies or will rely to provide water to meet water demands within its service area, OBMP Program Element No. 3, "Develop and Implement Water Supply Plan for the Impaired Areas of the Chino Basin" and Program Element No. 5, "Develop and Implement Regional Supplemental Water

Program", address the sufficiency of groundwater from the Chino Basin. Fundamentally, the goal of Program Elements 3 and 5 is to (2020 OBMP, p. 6):

To maintain and enhance Safe Yield with a groundwater desalting program that is designed to replace declining agricultural groundwater pumping in the southern part of the basin with new pumping to meet increasing municipal water demands in the same area, to minimize groundwater outflow to the Santa River, and to increase Santa Ana River recharge into the basin.

To improve the regional conveyance and availability of imported water and recycled waters throughout the basin.

The achievements from the implementation of the 2000 OBMP for Elements 3 and 5 are summarized below (2020 OBMP, Appendix A, pp. 5 – 6).

Program Element 3 Develop and Implement Water Supply Plan for Impaired Areas (Groundwater Desalting): The objectives of this Program Element are to maintain and enhance the Safe Yield of the basin. The groundwater desalting program was designed to replace declining agricultural groundwater pumping in the southern part of the basin with new groundwater pumping to meet increasing municipal water demands in the same area. The new wells used in the groundwater desalting program were constructed in strategic locations to minimize groundwater outflow to the Santa Ana River and to increase the Santa Ana River recharge into the basin. In 2000, the groundwater desalting program included a 6,000 AFY treatment plant and a series of wells constructed in the southern part of the Chino Basin near the Chino Airport. Under the OBMP, as of 2018, the desalting program has grown to two treatment plants and additional wells that in aggregate pump and treat about 30,000 AFY degraded groundwater, and the program will reach the OBMP objective of 40,000 AFY in 2019. The groundwater desalting program facilities are owned by the Chino Basin Desalter Authority (CDA).

Program Element 5: Develop and Implement Regional Supplemental Water Program (Recycled Water Reuse): The objective of this Program Element is to improve the regional conveyance and availability of imported and recycled waters throughout the basin. Since 2000, the IEUA has constructed and operated a recycled water conveyance system throughout the basin enabling it to provide recycled water to its member agencies. Recycled water deliveries grew from about 3,400 AFY in 2000 to about 34,000 AFY in 2017. The recycled water provided by the IEUA has replaced a like amount of groundwater and imported water that would have been otherwise been used for non-potable purposes. Much of the post-2000 increase in supplemental water storage in the Chino Basin is attributable to the increased availability of recycled water. Recycled water is more reliable than imported water, and thus using it in lieu of imported water has improved the sustainability of the Chino Basin and water supply reliability. Improvements in the regional conveyance and availability of imported water were not achieved.

As indicated in the foregoing OBMP text, the City overlies groundwater supplies in the southern part of the Chino Basin which must be pumped for purposes of meeting new demands, maintaining safe yield, and to protect water quality in the Santa Ana River. As agricultural production in the southern part of the Chino Basin has declined, it is necessary for these reasons to increase production for municipal uses. This is being achieved through CDA's Chino I and Chino II Desalters, of which the City has a contractual right to purchase 8,533 AFY pursuant to the 2001 "Joint Exercise of Powers Agreement Creating the Chino Basin Desalter Authority" and subsequent agreements. Thus, not only was increased Chino Basin water production by the City foreseen in the OBMP but sanctioned and encouraged for purposes of achieving OBMP objectives.

The sufficiency of the groundwater supply that is available to OMUC is assured due to the abundance of groundwater in the central and southern portion of the Chino Basin, OBMP objectives that prioritize and assure production from the southern Chino Basin, coupled with desalting and ion-exchange treatment facilities that enable the use of this abundant supply for municipal (potable) purposes. As indicated in the quoted text of the OBMP, southern basin production, where the City is partially located, is the linchpin of several critical OBMP objectives. Thus, the sufficiency of groundwater is heightened and prioritized by the necessity of continued pumping from the southern Chino Basin under the OBMP which is administered by the Chino Basin Watermaster and ultimately enforced by continuing court jurisdiction over the Judgment.

The other referenced OBMP Program Elements are collectively directed to ensuring the sufficiency of Chino Basin groundwater supplies, particularly during dry years, and comprehensively address water quality and quantity, thus maximizing beneficial use over the long-term. Sufficiency of groundwater from the Chino Basin is further assured for the following reasons:

- IEUA is a member agency of MWD, which provides imported water from the State Water Project for direct use by parties to the Judgment in the Chino Basin and for Chino Basin recharge purposes (when supplies are available). IEUA has also reviewed the sufficiency of supplies for its service territory that includes the Chino Basin in connection with its 2020 UWMP.
- IEUA's UWMP is consistent with, and reiterative of, OBMP projects and programs (see Section 4 of IEUA 2020 UWMP in Appendix E). IEUA anticipates increased limitations for imported water for direct and recharge use while noting reductions during dry years (due to increased reliance on groundwater from the Chino Basin) and in the higher amount otherwise required in the absence of OBMP projects and programs. The UWMP also analyzes the sufficiency of water supplies for single and multiple year drought scenarios and concludes the region is expected to meet 100 percent of its dry year demand under every scenario. Key assumptions included:

- Reliance on assurances provided by MWD in its 2020 UWMP that it could meet 100 percent of projected supplemental full-service water supply demands through 2040;
- Implementation of MWD's Chino Basin DYY Storage Program consistent with the contractual shift obligations of the participating agencies of up to 33,000 AF in a twelve-month period; and
- Sustain per capita water use reductions of 20 percent.

IEUA concluded in its 2020 UWMP that the projected available water supply will meet projected water demand due to diversified water supply and water conservation measures. Based on IEUA water supply projections, there are sufficient water supplies to meet normal year water demands, single dry year and multiple dry year demands (IEUA 2020 UWMP, p. 7-7).

CWC section 10631(j) provides that urban water suppliers that rely upon a wholesale agency for a source of water, such as IEUA, may rely upon water supply information provided by the wholesale agency in fulfilling UWMP informational requirements.

IEUA's independent analysis of contemporary regional water conditions in conjunction with MWD's most recent report, provide additional and reliable assurances concerning the sufficiency of imported water supplies that comprise a portion of overall Chino Basin supply sufficiency.

The City's participation in the DYY Storage Program described in Section 3, along with future water storage and recovery projects will drought-proof the Chino Basin and all other appropriative pool members from imported water shortages. This program is consistent with OBMP Program Element No. 9, "Develop and Implement Storage and Recovery Program." Benefits to the Chino Basin associated with this program include the construction of facilities to enhance imported water deliveries and the production of water from the Chino Basin. Further demonstrating the sufficiency of Chino Basin groundwater is MWD's DYY program to use the Chino Basin for dry year supply purposes, thus underscoring that sufficient Chino Basin groundwater is available during

dry years not only for local use by agencies such as the City but also in connection with MWD's regional reliability programs.

The sufficiency of groundwater supplies available to OMUC is assured because of the OBMP programs overseen by the Chino Basin Watermaster and conducted under the auspices of continuing Court jurisdiction that specifically direct and assure the long-term production of water pursuant to the City's legal rights to produce such water necessary to meet ultimate water demands.

#### **Conclusion**

The City's total annual groundwater production has held relatively stable over the past 10 years at roughly 20,000 AFY (OMUC 2020 UWMP, p. 6-3). Production capacity meets current demands and is projected to increase to meet ultimate demand. The current (FY 21/22) water supply utilized by the City totals approximately 33,672 AFY (potable) and 9,593 AFY (recycled water) (Table 3-2). Currently, the City's water rights in the Chino Basin as recorded by the Chino Basin Watermaster total approximately 32,214 AF (Annual Production Rights for Non-Ag Pool plus Appropriative Pool), with an additional 108,912 AF in storage (Table 4-1). Although annual fluctuations will occur, the City's rights are projected to increase over the next 20 years due to more land use conversions and credits from recharge.

The water supplies available to OMUC currently meet and exceed citywide water demands. Groundwater production by OMUC is currently less than their existing rights and within their production capacity. Regardless, OMUC has the means and right to exceed their groundwater allocation in the Chino Basin when required to meet demand pursuant to the Judgment. Further, OMUC has rights to water held in storage that would supply all City demands for more than two years. In addition to groundwater, OMUC can supply water to the Project purchased from the WFA that is within their existing entitlements and capacities.

Groundwater Analysis

This Page Intentionally Left Blank

### **SECTION 5 - PRIMARY ISSUE FOR ASSESSMENT**

The lead agency for a proposed project ...shall determine, based on the entire record, whether projected water supplies will be sufficient to satisfy demands of the project, in addition to existing and planned future uses (CWC section 10911). The lead agency is expected to approve or disapprove the project based on several factors, including but not limited to the WSA.

#### Law

#### CWC Section 10910:

- (g) (1) Subject to paragraph (2), the governing body of each public water system shall submit the assessment to the city or county not later than 90 days from the date on which the request was received. The governing body of each public water system, or the city or county if either is required to comply with this act pursuant to subdivision (b), shall approve the assessment prepared pursuant to this section at a regular or special meeting.
- (2) Prior to the expiration of the 90-day period, if the public water system intends to request an extension of time to prepare and adopt the assessment, the public water system shall meet with the city or county to request an extension of time, which shall not exceed 30 days, to prepare and adopt the assessment.
- (3) If the public water system fails to request an extension of time, or fails to submit the assessment notwithstanding the extension of time granted pursuant to paragraph (2), the city or county may seek a writ of mandamus to compel the governing body of the public water system to comply with the requirements of this part relating to the submission of the water supply assessment.

#### CWC Section 10911:

(b) The city or county shall include the water assessment provided pursuant to Section 10910, and any information provided pursuant to subdivision (a), in any

environmental document prepared for the project pursuant to Division 13 (commencing with Section 21000) of the Public Resources Code.

(c) The city or county may include in any environmental document an evaluation of any information included in that environmental document provided pursuant to subdivision (b). The city or county shall determine, based on the entire record, whether projected water supplies will be sufficient to satisfy the demands of the project, in addition to existing and planned future uses. If the city or county determines that water supplies will not be sufficient, the city or county shall include that determination in its findings for the project.

The lead agency is expected to review the WSA and decide whether additional water supply information is needed for its consideration of the proposed Project.

## 5.1 Findings

#### Whereas:

- 1. The City of Ontario Municipal Utilities Company (OMUC) has been identified as the water supplier for the proposed *Euclid Mixed Use Specific Plan* ("Project"). The proposed Project will develop a former agricultural property into a combination of 53.06 acres of Business Park with a maximum building square footage of 1,386,776 sf; 19.03 acres of Mixed Use Retail and Office, and Mixed Use High Density Residential with a maximum of 466 dwelling units; and 12.01 acres of Open Space-Non Recreational.
- A previous WSA/WV was prepared in 2004 for the 8,200-acre New Model
  Colony (now called Ontario Ranch) that includes the Project site; however, the
  City and OMUC no longer consider it valid.
- 3. The estimated potable water demand for the proposed Project is 205 AFY and the recycled water demand is 135 AFY for a total water demand of 340 AFY.
- 4. The City's 2020 Water Master Plan included in its projections the water demand of the property according to the City General Plan land use plan, which this

report estimates as 365 AFY of potable water and 94 AFY of recycled water for a total demand of 459 AFY. The water demand projections in the 2020 UWMP are consistent with the water demand projections in the 2020 Water Master Plan.

- 5. Because the water demand of the Project is less than the water demand according to the City's prior land use designations for the site, it can be assumed the Project was accounted for in the 2020 UWMP dated July 2021 and adopted by the Ontario City Council by Resolution 2021-059 on June 15, 2021 (Appendix A).
- 6. Furthermore, as a result of the land use conversion of the Project site from agricultural to non-agricultural, the City will receive a credit to its water supply portfolio from the Chino Basin Watermaster of 2.0 acre-feet per acre converted for a total of 168.2 acre-feet per year (84.1 acres x 2.0 AFY) of groundwater rights.
- 7. OMUC has an Annual Production Right of 28,446.7 AF currently in the Chino Groundwater Basin as a member of the Appropriative Pool, as well as groundwater storage accounts that total 108,912 AF (Table 4-1). The water supply production capacity from City wells is currently 62,269 AFY, 12 which is projected to increase to 110,337 AFY to meet demand (Table 3-4 and 3-5). OMUC produced 18,628 AF of groundwater in FY 21/22 (Table 3-2).
- 8. In addition to Chino Basin production rights, OMUC holds shareholder entitlements to potable water from SAWCo in the amount of 600 AFY, and capacity rights to imported water from the WFA in the amount of approximately 28,000 AFY. OMUC also has capacity rights to potable water from the CDA in the amount of 8,533 AFY (Table 3-2 and 3-4). In FY 21/22, OMUC purchased 430 AF from SAWCo, 5,687 AF from WFA, and 8,927 AF from CDA (Table 3-2).

<sup>&</sup>lt;sup>12</sup> Assuming wells operate 24 hours per day for 365 days per year.

- 9. OMUC is entitled to the recycled water generated by IEUA from the City's annual share of sewer flows. In FY 21/22, the City delivered 13,199 AF to IEUA wastewater treatment plants, of which 9,593 AF was put to non-potable direct recycled water use (Table 3-2).
- 10. As of CY 2022, citywide potable water demands were down from the prior year at approximately 31,130 AF and recycled water demand increased from the prior year to 10,066 AF, respectively (Table 2-2); ultimate potable and recycled water demands are projected to be 57,609 AFY and 16,059 AFY, respectively (Table 2-3).
- 11. The current production capacities are greater than needed to meet the average day demands under citywide buildout conditions. Additional wells are planned to supply the anticipated ultimate maximum day demand.
- 12.OMUC has forecasted excess water supplies will be available to meet citywide demand during single-dry and multiple dry water years over the next 20 years (Table 3-9 and Table 3-10).
- 13. Water demands for agricultural land uses in Ontario Ranch are planned to reduce to zero by 2040 with land use conversions and water demands for industrial uses in Ontario Ranch, which may include some manufacturing are expected to increase and partly replace former agricultural uses.
- 14. Based on the evidence provided herein, the total projected potable and recycled water supplies available to the OMUC during normal, single dry, and multiple dry water years over a 20-year projection will be sufficient to meet the projected water demand associated with the proposed Project in addition to the water supplier's existing and planned future uses, including agricultural and manufacturing uses.

# **SECTION 6 - REFERENCES**

AKM 2011	AKM Consulting Engineers, City of Ontario 2010 Urban Water Management Plan. April 2011.						
AKM 2020	AKM Consulting Engineers, City of Ontario 2020 Water Master Plan Update. June 2020.						
CBWM 2021	Chino Basin Watermaster, <i>Approved 2021/2022 Assessment Package (Production Year 2020/2021)</i> , Nov. 18, 2021.						
CBWM 2022	Chino Basin Watermaster, <i>Approved 2022/2023 Assessment Package (Product Year 2021/2022)</i> , Nov. 17, 2022.						
CBWM 44 <sup>th</sup> Annual Report	Chino Basin Watermaster, 44 <sup>th</sup> Annual Report, Fiscal Year 2020-2021.						
CBWM 45 <sup>th</sup> Annual Report	Chino Basin Watermaster, 45 <sup>th</sup> Annual Report, Fiscal Year 2022-2022.						
CDA 2020	Stetson Engineers, Inc. Chino Basin Desalter Authority 2020 Urban Water Management Plan. June 2021. (Appendix G)						
DWR 2003	California Department of Water Resources, Guidebook for Implementation of Senate Bill 610 and Senate Bill 221 of 2001 to assist water suppliers, cities, and counties in integrating water and land use planning. October 8, 2003.						
DWR Bulletin 118	Department of Water Resources. 8-002.01 Upper Santa Ana Valley - Chino Bulletin 118 Basin Boundaries. Dated March 5, 2018.						
DYY 2014	Amendment No. 8 to Groundwater Storage Program Funding Agreement No. 49960 By and Among The Metropolitan Water District of Southern California and Inland Empire Utilities Agency and Chino Basin Watermaster. September 17, 2014. (Appendix J)						
EMUSP	City of Ontario. Draft Euclid Mixed Use Specific Plan, December 2021.						
Fontana 2008	Agreement by and between the City of Ontario and the City of Fontana regarding transfer of right of first purchase of recharged reclaimed water. Dated Jan. 15, 2008. (Appendix N)						
IEUA 2016 IRWP	Inland Empire Utilities Agency. <i>Integrated Water Resources Plan: Water Supply &amp; Climate Change Impacts 2015-2040</i> . Dated 2016. (Located in Appendix B to the IEUA 2020 UWMP.)						
IEUA/WFA 2015	Arcadis. Inland Empire Utilities Agency and Water Facilities Authority 2015 Urban Water Management Plan Final. June 2016. (Appendix C)						
IEUA 2020	Kennedy Jenks. <i>Inland Empire Utilities Agency 2020 Urban Water Management Plan</i> . June 2021 (Appendix C)						
IEUA Resolution No. 2014-12-1	Purchase Order for System Water to be Provided by The Metropolitan Water District of Southern California (Purchaser: Inland Empire Utilities Agency) and IEUA Resolution No. 2014-12-1. Effective January 1, 2015. (Appendix F)						
JCSD 2014	Amendment Number 1 to Agreement by and between City of Ontario and Jurupa Community Services District Establishing an Operational Plan for Metropolitan Water District/Chino Basin Groundwater Storage Program, Providing for Water Supply to Ontario's New Model Colony and Interconnection to Increase Water Supply Reliability. November 21, 2014. (Appendix L)						

Judgment	Judgment, <i>Chino Basin Municipal Water District v. City of Chino, et al.,</i> San Bernardino Ct. No. 164327 (filed Jan. 30, 1978). Includes amendments thereto. (Appendix M)						
MWD	The Metropolitan Water District of Southern California, 2020 Urban Water Management Plan. June 2021. (Appendix D)						
OBMP 1999 Wildermuth Environmental, Optimum Basin Management Program Ph prepared for Chino Basin Watermaster. August 19, 1999.							
OBMP 2020	Wildermuth Environmental, 2020 Optimum Basin Management Program Update Report, January 2020.						
OMUC 2020 Stetson Engineers, City of Ontario 2020 Urban Water Management Plan (A)							
OMUC(a)	Ontario Municipal Utility Company. Personal communication with Christopher Quach, P.E., Senior Associate Engineer, information from "FY 20/21 Production Spreadsheet". May 2, 2022.						
OMUC(b)	Ontario Municipal Utility Company. Personal communication with Christopher Quach, P.E., Senior Associate Engineer, information from "FY 20/21 IEUA RW Reconciliation Spreadsheet". May 2, 2022.						
OMUC 2023	Ontario Municipal Utility Company. Personal communication with Alexis Mascarinas, EIT, Associate Engineer, information from "OMUC 2022 Internal Billing System Data and internal IEUA recycled water reconciliation document". March 15, 2023.						
Ord. 2689	Ontario Municipal Code, Chapter 8C: Recycled Water Use, effective Jun. 17, 1999.						
Ord. 3027	Ontario Municipal Code, Chapter 8A: Water Conservation Plan, effective Oct. 1, 2015.						
Ord. 99-07-02	Ordinance No. 99-07-02 Ordinance of the Water Facilities Authority-JPA Repealing Ordinance 96-09-01. (Appendix H)						
SAWCO 2021	Water Systems Consulting. San Antonio Water Company 2020 Urban Water Management Plan. September 2021. (Appendix H)						
Stantec	Stantec Consulting Services, Inc. Recycled Water Master Plan Update for City of Ontario Municipal Water Utilities Company. Final June 22, 2020.						
WEBB 2004	Albert A. Webb Associates, Water Supply Assessment and Written Verification of Sufficient Water Supply for the New Model Colony. October 27, 2004.						
WEI 2020	Wildermuth Environmental, Inc. 2020 Safe Yield Recalculation Final Report prepared for the Chino Basin Watermaster. May 15, 2020.						
WFA 1985	Installment Purchase Agreement Relating to Water Facilities Authority Water Treatment Plant by and between Water Facilities Authority, as Seller and City of Ontario, as Purchaser. Dated as of October 1, 1985. (Appendix J)						
WFA 2020	Stetson Engineers. 2020 Urban Water Management Plan for Water Facilities Authority. June 2021 (Appendix F)						

# **SECTION 7 - SPREADSHEETS**

Policy Plan Used for Demand Projec		Current Water De	emand Factors <sup>(2)</sup>		Potable and Recycled Water Demands (GPD and AFY)					
Land Use Designation	Acres (AC)	Corresponding TOP Land Use	Potable Water Demand Factor (GPD/AC)	Recycled Water Demand Factor (GPD/AC)	Potable Water Demand (GPD)	Potable Water Demand (AFY)	Recycled Water Demand (GPD)	Recycled Water Demand (AFY)	Total Water Demand (AFY)	
Office Commercial (0.75 FAR)	40.00	Office Commercial (w/ RW)	2,500	1,500	100,000	112.01	60,000	67.21	179.22	
Medium Density Residential (11.1 - 25 du/ac)	32.00	Medium Density Residential (w/	6,690		·				266.68	
Open Space-Non Recreational	12.01	Open Space Non-Recreational (w/RW)	1,000	0	12,010	13.45	0	0.00	13.45	
Total Business Park	84.01	-	-	-	326,090	365.27	84,000	94.09	459	

FAR = floor to area ratio.

UWMP = Urban Water Management Plan; WMP = Water Master Plan; TOP = The Ontario Plan; DU = dwelling unit; AC = acre; gpd = gallons per day; AFY = acre-feet per year.

<sup>1.</sup> Source: "Figure 1.5 Existing and Proposed Policy Plan Land Use Designation" from page 8 of "City of Ontario Request for Proposals for Preparation of an Environmental Impact Report for the Euclid Mixed Use Specific Plan"

<sup>&</sup>lt;sup>2</sup> Source is Appendix E and Appendix K of 2020 Ontario UWMP ("City of Ontario Water Master Plan Update" (AKM), June 2020, pp. 4-10-4-11; "Recycled Water Master Plan Update" (Stantec), June 22, 2020, p. 5.26.)

Planning Area (PA)	Proposed Land Use <sup>(8)</sup>	Proposed Maximum Dwelling Units (DU)	Proposed Acres (AC)	Proposed Maximum Square Footage (SF)	Proposed Density (DU/AC)	Corresponding TOP Land Use	TOP Max Density (DU/AC)	Potable Water Demand Factor (GPD/AC)	Recycled Water Demand Factor (GPD/AC)	Potable Water Demand (GPD)	Potable Water Demand (AFY)	Recycled Water Demand (GPD)	Recycled Water Demand (AFY)	Total Water Demand (AFY)
1	Business Park	-	24.60	642,946	-	Business Park (w/ RW)	-	1,800	1,200	44,280	49.60	29,520	33.07	82.67
2	Business Park		28.46	743,831	-	Business Park (w/ RW)	-	1,800	1,200	51,228	57.38	34,152	38.26	95.64
	Total Business Park	-	53.06	1,386,777	-	-	-	-	-	95,508	107	63,672	71	178
	Mixed Use <sup>(4) (5) (6)</sup>	Office	1.90	124,146	-	MU-Office (w/ RW)	-	2,500	1,500	4,750	5.32	2,850	3.19	8.51
3		Retail	3.81	165,964		MU-Non-Office (w/ RW)	-	1,800	1,500	6,858	7.68	5,715	6.40	14.08
		Residential	13.32	-	35	MU-High Density Residential (w/RW)	40	4,800	1,500	63,936	71.62	19,980	22.38	94.00
	Total Mixed Use	466	19.03	290,110	-	-	-	-	-	75,544	85	28,545	32	117
4	Open Space-Non Recreational <sup>(7)</sup>	-	6.28	-	-	Open Space Recreational (w/ RW)	-	1,000	2,350	6,280	7.03	14,758	16.53	23.57
5	Open Space-Non Recreational(7)		5.73	-	-	Open Space Recreational (w/ RW)	-	1,000	2,350	5,730	6.42	13,466	15.08	21.50
Total Open	Space-Non Recreational		12.01	-	-	-	-	-	-	12,010	13	28,224	32	45
•	TOTAL	466	84.10	1,676,887	-	-	-	-	-	183,062	205.06	120,441	134.91	340

w/RW = with recycled water; UWMP = Urban Water Management Plan; WMP = Water Master Plan; TOP = The Ontario Plan; DU = dwelling unit; AC = acre; gpd = gallons per day; AFY = acre-feet per year.

Source: "Euclid Mixed Use Specific Plan Land Use Development Table" page 3-3 of the DRAFT "Euclid Mixed Use Specific Plan". Potable water demand is included for OS-NR planning areas as conservative assumption.

Source is Appendix E and Appendix K of 2020 Ontario UWMP ("City of Ontario Water Master Plan Update" (AKM), June 2020, pp. 4-10-4-11; "Recycled Water Master Plan Update" (Stantec), June 22, 2020, p. 5.26.)

<sup>3.</sup> Allowable Floor-to-Area Ratios (FAR): 0.6 for Business Park; 1.5 for Office; and 1.0 for Retail (EMUSP, p. 3-3)

<sup>4</sup> PA 3 allows a combination of Office, Retail, and High Density Residential Development. Traffic calculations have assumed 10% Office, 20% Retail, and 70% Residential. Assume a maximum of 124,146 SF office, 165,964 SF retail, and 466 dwelling units. (EMUSP, p. 3-3)

<sup>5.</sup> Specific Plan proposes a minimum of 20,000 SF of Retail within PA 3. (EMUSP, p. 3-3)

<sup>5</sup> Maximum density allowed may exceed 35 du/ac on any parcel as long as a maximum of 466 du is not exceeded within the Specific Plan area. (EMUSP, p. 3-3)

<sup>&</sup>lt;sup>7</sup>. The OS-Non Recreational land uses are calculated using the OS-Recreational unit water demand factors to conservatively plan the water use in these areas.

# WRITTEN VERIFICATION OF SUFFICIENT WATER SUPPLY

FOR EUCLID MIXED USE SPECIFIC PLAN

## **TABLE OF CONTENTS**

1.1	Introduction	1
1.2	Purpose	1
1.3	Project Description and Water Demand	2
1.4	Verification of Sufficient Water Supply	3
	20-Year Water Supply Availability	3
	Urban Water Shortage Contingency Analysis (Plan)	4
	Supply Reduction for Specific Water Use Sector	4
	Amount of Water That Can Be Reasonably Relied Upon from Specific Supply Project(s)	5
1.5	Substantial Evidence of Verification of Sufficient Water Supply	5
1.6	Impacts to Agricultural and Industrial Users	5
1.7	Priority to Proposed Lower Income Housing Projects	7
1.8	Verification That Relies on Groundwater	9
1.9	Finding of Sufficient Water Supply	9

# **SB 221 Written Verification of Sufficient Water Supply**

#### 1.1 Introduction

Senate Bill 221 (SB 221) was enacted in 2001 and became effective as of January 1, 2002. SB 221 establishes the relationship between the Water Supply Assessment (WSA) prepared for a project pursuant to Senate Bill 610 (SB 610), and the project approval under the Subdivision Map Act. SB 221 amends Section 11010 of the Business and Professional Code, and amends Section 65867.5 to add Sections 66455.3 and 66473.7 to the California Government Code.

Pursuant to Government Code Section 66473.7, the public water supplier must provide a written verification of sufficient water supply (WV) prior to the approval of a tentative subdivision map, or a parcel map for which a tentative map was not required, or a development agreement for a subdivision of property of more than 500 dwelling units, except as specified, including the design of the subdivision or similar type of improvement.

### 1.2 Purpose

The purpose of the WV is to provide the legislative body of a city, county, or the designated advisory agency with written verification from the applicable public water supplier that a sufficient water supply is available, or, in addition, a specified finding is made by the local agency that sufficient water supplies are, or will be, available prior to completion of the project.

The WV shall be supported by substantial evidence, which may include relevant portions of an applicable Urban Water Management Plan (UWMP) or a WSA prepared per SB 610. Many of the requirements for SB 610 compliance will satisfy the requirements of SB 221. There are four factors to be considered in a WV which are not

1

required in a WSA as specified by Government Code Section 66473.7. Those four factors, which are specifically addressed in this WV are as follows:

- 1. Historical water supplies for at least 20 years;
- 2. Urban Water Shortage Contingency Analysis prepared for the water supplier's UWMP;
- Supply reduction for "specific water use sector" per water supplier's resolution, ordinance, or contract; and
- 4. Amount of water that can be reasonably relied upon from specific supply projects, subject to the determinations outlined in Government Code Section 66473.7.

## 1.3 Project Description and Water Demand

This WV has been prepared in conjunction with a WSA for the *Euclid Mixed Use Specific Plan* ("Project"). The Project encompasses 84.1 acres within the City of Ontario's 8,200-acre Ontario Ranch. *Annexed in 1999, the presently agricultural Ontario Ranch is planned to be developed into residential, commercial, industrial, and public uses* (UWMP, p. 3-1). The proposed Project will redevelop the former agricultural property into a combination of Business Park, Open Space-Non Recreational, and Mixed Use Retail, Office, and High Density Residential with up to 466 dwelling units (see WSA Figure 3 – Proposed Land Use Plan).

The City of Ontario Municipal Utilities Company (OMUC)<sup>1</sup> is the water supplier for the Project and for the City. OMUC commissioned a WSA and WV from Albert A. Webb Associates (WEBB) on February 28, 2023. The purpose of preparing this WV for the Project is to preclude the need for individual "Written Verification" letters being prepared for the individual residential development projects that will qualify for a WV within the Project area. Because the Project has less than 500 units, which is the

<sup>&</sup>lt;sup>1</sup> OMUC is a department of the City of Ontario and the terms may be used interchangeably herein.

criteria set in Section 66473.7(a), a WV per SB 221 is not required; however, OMUC has opted to prepare one nonetheless since the margin for triggering a WV is so small in this instance (34 units).

The key question for this WV to address per SB 221 is whether the water supplier is able to provide a sufficient water supply based upon an analysis as to whether water supplies available during normal, single-dry, and multiple-dry years within a 20-year projection will meet the projected demand associated with the proposed subdivision(s), in addition to existing and planned future uses, including, but not limited to, agriculture and industrial uses (DWR 2003).

## 1.4 Verification of Sufficient Water Supply

A detailed evaluation of OMUC's water supply was performed under the attached WSA for the Project. Attached to the WSA is the adopted City of Ontario 2020 UWMP which addresses normal, single dry, and multiple dry year conditions over the 20-year period from 2020 through 2040 (WSA Appendix A). The 2020 UWMP determined that sufficient water supply exists to support the demands of the OMUC service area. The WSA determined that the water demand of the Project is less than the water demand for the same site that was assumed in the 2020 UWMP; therefore, the water demand for the Project was accounted for in the 2020 UWMP and the WSA concludes that sufficient water supply exists to support the Project.

### 20-Year Water Supply Availability

OMUC has been able to meet all water demands with its available water supplies for the past 20 years. Table 3-2 of the attached WSA shows the recorded water supplies from 2000-2022 that were utilized to meet the demand within OMUC's service area. A supply source that is available to OMUC but is not included in Table 3-2 are the groundwater storage accounts to which OMUC has rights to store water in the Chino Basin. As of FY 21/22, the City has approximately 108,912 AF held in storage (CBWM, pp. 11.1, 12.1).

### **Urban Water Shortage Contingency Analysis (Plan)**

The urban water shortage contingency analysis (aka Water Shortage Contingency Plan [WSCP]) prepared for the most recent UWMP is contained within Chapter 8 of Ontario's 2020 UWMP (Appendix A). The WSCP is based on a draft Water Conservation Plan located in Appendix N of the 2020 UWMP that is an update of the City's Ordinance No. 3027. The WSCP includes stages of action, prohibitions on end uses, penalties and enforcement measures, determination of water shortage reductions, revenue and expenditure impacts, and catastrophic supply interruption.

The 2020 WSCP and draft Water Conservation Plan are consistent with the stringent emergency conservation regulations mandated by the State Water Resources Control Board in response to statewide drought conditions. The purpose of the ordinance and the Water Conservation Plan are to minimize the potential for a water shortage through the practice of water conservation, and to minimize the effect of a shortage of water supplies on the water customers of the City. In addition, it is the intent of the ordinance and the Water Conservation Plan to adopt provisions that will significantly reduce the inefficient consumption of water, thereby extending the available water resources necessary for domestic, sanitation, and fire protection of the community to the greatest extent possible (Municipal Code Sec. 6-8.21).

The 2020 WSCP and draft Water Conservation Plan describe the methods to respond to a water supply shortage of more than 50 percent. Six stages of conservation are described (Stages 1-6) with increasing conservation requirements and penalties depending on the severity of the shortage (UWMP, p. 8-8).

### Supply Reduction for Specific Water Use Sector

OMUC's 2020 WSCP and draft Water Conservation Plan establish voluntary and mandatory water conservation requirements which shall take effect upon implementation. During a water shortage crisis, certain mandatory restrictions on water use will be imposed on the public. The voluntary water use prohibitions apply at all times. Stage 1 to 6 prohibitions will be progressively implemented according to the

severity of the water crisis (OMUC 2020 UWMP, Appendix N). The restrictions and prohibitions on end users that correspond to Stages 1 to 6 are outlined in Table 8-2 of the City's 2020 UWMP (p. 8-3). OMUC does not have a water supply allocation plan. No single water use sector is identified in the 2020 WSCP or draft Water Conservation Plan for supply reductions in the event of a water shortage crisis.

# Amount of Water That Can Be Reasonably Relied Upon from Specific Supply Project(s)

This requirement of the WV pertains to projected water supplies that the water supplier can reasonably rely on that are not currently available to the public water system. All projected water supplies are currently available to OMUC but may not be fully utilized to date. Descriptions of the supplies available to OMUC are in Section 3 of the attached WSA.

# 1.5 Substantial Evidence of Verification of Sufficient Water Supply

This WV does not rely on projected water supplies that are not currently available to OMUC. The water supplies that OMUC will continue to rely on that are projected to be sufficient to meet current and future needs are described in Section 3 of the attached WSA. Because projected supply sources are currently available to OMUC, supporting information pursuant to Gov. Code section 66473.7 is not provided herein. This would include written contracts or other proof of valid rights to supplies under development, an adopted capital outlay program to finance delivery of supplies under development, permits to construct supply infrastructure for supplies under development, and regulatory approvals for conveyance or delivery of supplies under development. Copies of the rights, contracts, and other entitlements to water supplies available to OMUC are provided in the appendices to the attached WSA.

### 1.6 Impacts to Agricultural and Industrial Users

Gov. Code section 66473.7 requires this WV to contain a description of reasonably foreseeable impacts of the proposed subdivision on the availability of water resources

for agricultural and industrial uses within the water supplier's service area that are not currently receiving water from the water supplier but are utilizing the same sources of water. Water used by industrial and agricultural users that is not provided to them by OMUC would come from their private wells to access the Chino Groundwater Basin, which OMUC also utilizes. Adverse impacts to such entities as a result of the Project is not anticipated because the Chino Basin is an adjudicated basin with a court appointed Watermaster who monitors and enforces the provisions of the 1978 Judgment and subsequent orders of the court. As discussed in Section 4 of the attached WSA, the Watermaster develops and implements an Optimum Basin Management Program to sustainably manage the basin for all users.

In regard to agricultural use, the *Ontario General Plan Amendment for the New Model Colony* [Ontario Ranch] (1998) projects a nearly 100 percent conversion of existing agricultural land to non-agricultural uses, except for approximately 200 acres of land that are owned by the County of San Bernardino and managed by the Southern California Land Foundation. This does not include the Euclid Mixed Use Specific Plan. As planned for by the City and discussed in the attached WSA, agricultural properties are projected to decrease with the conversion of Ontario Ranch to non-agricultural activities (WSA Figures 5 and 6). Table 3-7 of the attached WSA also forecasts declines in recycled water use by agriculture, reaching zero use by 2040. As of 2020, there are 20 agricultural recycled water irrigation sites (2020 Annual Report to DDW). The proposed subdivision is not anticipated to have adverse impacts on the shared water supply source because the 2020 UWMP has incorporated planned future declines in agricultural use in the water demand projections, which includes declines in private wells and conversion to OMUC supplies.

In regard to industrial uses, they are currently (2020) the third most common land use type in the City (after Agricultural, Multi-Use at 21.2 percent, and Residential at 19.3 percent), making up approximately 5,498 acres or 17.3 percent of the total (AKM 2020, p. 2-5). The ultimate citywide land use plan (*The Ontario Plan 2010*) on which the current water master plan and UWMP are based, plans for an increase of business

parks and industrial uses to cover about 7,818 acres or 24.6 percent at buildout (AKM 2020, p. 2-7). Further, the 2020 UWMP citywide projections in the attached WSA show potable water use by industrial uses increasing from 2,078 AFY in 2020 (WSA Table 2-2) to 3,728 AFY in 2040 (WSA Table 2-3) and industrial use of recycled water is projected to increase from 986 AFY in 2020 to 3,680 AFY in 2045 (WSA Table 3-7). As of 2020, there are three industrial recycled water sites (2020 Annual Report to DDW). The proposed subdivision is not anticipated to have adverse impacts on the shared water supply source because the 2020 UWMP water demand projections have accounted for future increases in potable and recycled water use by industrial uses, in addition to other uses.

For each acre of agricultural land that converts to urban use, the initial Safe Yield of the appropriative pool member serving the converted land is increased by 2 acre-feet. In addition, properties that were on private wells are expected to connect to OMUC infrastructure. Therefore, OMUC's share of the Safe Yield will continue to increase as Ontario Ranch develops, concurrent with a decline in private wells in the Chino Basin.

## 1.7 Priority to Proposed Lower Income Housing Projects

Pursuant to Gov. Code section 65589.7, the determinations made by the WV shall be consistent with the obligation of a public water system to grant a priority for the provision of available and future water resources or services to proposed housing developments that help meet the City's (or County's) share of the regional housing needs for lower income households.

The 2020 UWMP states that the City has considered the demographic factors of severely low-income earners, single-parent families, large families, seniors, people with disabilities, and homeless persons "which can affect the City's water management planning" (p. 3-7). Further, the 2020 UWMP indicates that lower income residential demands are included in water use projections (*ibid*, p. 4-12).

The following excerpt from the *Draft Euclid Mixed Use Specific Plan* section about Consistency with the Ontario Plan that describes the Project's consistency with applicable goals and policies from the City General Plan Housing Element (p. 7-7):

### GOAL H-5:

A full range of housing types and community services that meet the special housing needs for all individuals and families in Ontario, regardless of income level, age, or other status.

## Policy H-5.2 Family Housing

We support the development of larger rental apartments that are appropriate for families with children, including, as feasible, the provision of services, recreation, and other amenities.

The Euclid Mixed Use Specific Plan allows for the development of up to 466 high density attached residential units that are suited for a range of future buyers or renters including families with children.

Future residential development will be required to provide parks at a minimum of 2 acres/1000 residents. The Specific Plan also includes multi-purpose trails along Euclid and Schaefer Avenues and public accessible sidewalks along Euclid, Schaefer and Sultana Avenues and Ontario Ranch Road.

Excerpt from Euclid Mixed Use Specific Plan (pp. 7-7, 7-8)

# Policy CE-1.6 Diversity of Housing

We collaborate with residents, housing providers, and the development community to provide housing opportunities for every stage of life; we plan for a variety of housing types and price points to encourage the development of housing supportive of our efforts to attract business in growing sectors of the community while being respectful of existing viable uses.

The Euclid Mixed Use Specific Plan allows for the development of up to 466 high density attached residential units within the Mixed Use District. This will add to the housing diversity and choices for ownership or rental housing within the Ontario Ranch to accommodate people who live and/or work in the City.

Excerpt from Euclid Mixed Use Specific Plan (pp. 7-13)

### 1.8 Verification That Relies on Groundwater

Law

Gov. Code Sec. 66473.7 (h)

Where a water supply for a proposed subdivision includes groundwater, the public water system serving the proposed subdivision shall evaluate, based on substantial evidence, the extent to which it or the landowner has the right to extract the additional groundwater needed to supply the proposed subdivision. Nothing in this subdivision is intended to modify state law with regard to groundwater rights.

Section 4 of the attached WSA describes OMUC's legal right to extract groundwater from the Chino Basin.

## 1.9 Finding of Sufficient Water Supply

The estimated potable water demand for the proposed Project is 205 AFY and the recycled water demand is 135 AFY for a total demand of 340 AFY. As depicted in Table 3-2 and Table 3-3 of the attached WSA, the City's current (CY 21/22) and ultimate total water supply (43,264 AFY in FY and 73,668 AFY in 2045, respectively) are sufficient to meet the existing and anticipated water demands from its service area including the proposed Project's potable and recycled water demands. Furthermore, the Project will bring 2.0 acre-feet per acre of additional groundwater rights to the City as a result of the land use conversion (i.e., 168.2 AFY). Based on the analysis herein and the attached WSA, OMUC finds that "sufficient water supply" is available to support the projected subdivisions within the Euclid Mixed Use Specific Plan area as it is currently described herein.

# References

AKM 2020	AKM Consulting Engineers, City of Ontario 2020 Water Master Plan Update. June 2020. (WSA Appendix B)
CBWM	Chino Basin Watermaster. <i>Approved 2022/2023 Assessment Package for Production Year 2021-2022</i> . November 17, 2022.
Judgment	Judgment, Chino Basin Municipal Water District v. City of Chino, et al., San Bernardino Ct. No. 164327 (filed Jan. 30, 1978). Includes amendments thereto. (WSA Appendix M)
EMUSP	City of Ontario. Draft Euclid Mixed Use Specific Plan, December 2021.
UWMP	Stetson Engineers. City of Ontario 2020 Urban Water Management Plan. June 2021. (WSA Appendix A)
WSA	Albert A. Webb Associates. Water Supply Assessment for Euclid Mixed Use Specific Plan. April 2023.